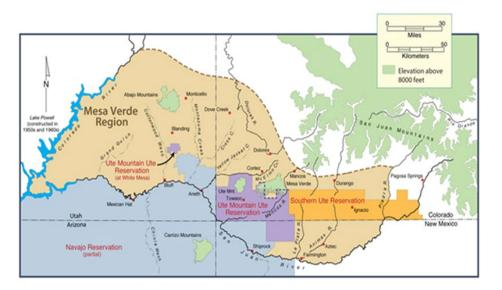



#### Ute Mountain Ute Tribe

- Originally, the Utes were seven Bands in CO and UT
- Weenuche Band is UMUT
- 582,321 Acres of Land
- Land Base in Colorado, New Mexico, Utah
- 7,700 Farm and Ranch Enterprise
- Hotel and Casino
- Weeminuche Construction Authority
- Tribal Park and Tourism



#### Presentation by Bernadette Cuthair | <u>bcuthair@utemountain.org</u> | 970.238.0129




#### Snapshot of the Ute People



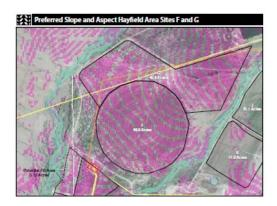
- Originally Hunters and Gatherers
- 2,100 Ute Mountain Ute Tribal Members
- 55 Years of Age, Life Expectancy
- 26 Years of Median Age
- > 37.8% Poverty vs. 12.5% in Colorado
- \$13K Per Capita vs. \$42K in Colorado


Presentation by Bernadette Cuthair | <u>bcuthair@utemountain.org</u> | 970.238.0129



#### **Project Overview**

- High Level Goals & Outcomes:
  - Actualize phase I of 2014 Feasibility Study; deploy 1 MW array.
  - Provide paid job skills training for Tribal members (intern positions) in solar installation, maintenance and repair, and additional Grid Alternatives led training through TERO, Temporary Worker Program, and for volunteers.
  - Off-set both a substantial number of buildings, and substantial percentage of Tribal load (over 25%) with clean solar power, eliminating an estimated 1,515 tons of greenhouse gas emissions annually.
  - Community solar bill credits to be negotiated with utility; estimate at 60% residential, 40% government buildings.
  - Set UMUT on a path to energy independence; save tribe an estimated \$172,200 in energy expenses annually and save an estimated \$3,444,000 over the life of the solar system.
  - Transition tribal energy economy from exclusively fossil fuels to renewable energy revenue (Stepping Stone)





Ute Mountain Ute Tribe community-Scale Solar Feasibil Prepared by Parametrix, inc. in partnership with the Ute Mor Prepared by Parametrix, inc. in partnership with the Ute Mor Prepared by the US Department of Energy Tribal Energy Prog


\$2.164.044

Funding: • DOE • UMUT Match

Leveraged Dollars
Total Budget:

\$973,820 \$973,820 <u>\$216,404</u>

- Complex interconnection
  - Behind the meter(s) of large enterprise loads
  - Currently no single load big enough to allow 1 MW interconnection; coupling a number of loads behind one meter is current strategy- Nuchu1 circuit should suffice
  - Establish a master meter with O&M relationship negotiated with the local utility to handle current underground lines and transformers




#### Start to Finish

- Two+ years to Plan, Design, Negotiate and Construct
- > 6 months to design , custom build and deliver the *transformer*
- Grid Alternatives as partner, EPC
- Limited to 1 MW by Tri-State policy
- Local Electric Cooperative very helpful partner










## Commissioning of 1 MW PV Array

- After a long wait for the delivery and installation of the custom built transformer, the system was brought online in March 2020!!
- It was only at 50% capacity from mid-March through mid-May
  - Curtailment System needed to be tested
  - Then COVID arrived







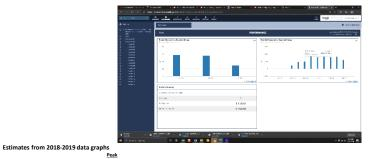
### Passed the Torch



- Grid Alternatives and Circuitous Electrical Solutions deliver all technical manuals, warrantee information in hard copy and electronically
- Curtailment Test completed in May
- System goes to 100% capacity
- SCADA system now online



## Generating Clean Energy and Saving \$



March 2020 – Dec 1, 2020: 1.43

Bill to Casino Casino pays Tribal Government

Cooperative Credit to specified bills

Monthly meter reading

Payment to Electric

GWh

٠

٠

٠

|                  | Gover                                       | nment/Co              | mmercial Customers | Account | Meter     | <u>% of Bill to</u><br><u>Credit</u> | <u>peak</u><br><u>kWh/mon</u><br><u>th Usa</u> | age\$max | <u>minimum</u><br><u>kWh/mon</u><br><u>th Usa</u> | ge \$ Min | demand<br>history<br>estimate<br>(kW) |
|------------------|---|-----------------------|--------------------|---------|-----------|--------------------------------------|--|----------|---|-----------|---------------------------------------|
| GOV-1            |   | 110 W.<br>Mike        |                    |         |           |                                      |  |          |   |           |                                       |
|                  | Public Works Building                       | Wash Rd.              | Towaoc, CO         | 6987003 | 152965083 | 3 100                                | 0 6900 \$                                      | 742.10   | 3500 \$   | 376.43    | 13                                    |
| GOV-8            | Lights (PW)                                 | Mike                  | Towaoc, CO         | 6987143 | 152402300 | ) 10                                 | 0 1200 \$                                      | 129.06   | 850 \$  | 91.42     | 1.9                                   |
| GOV-9            | Bike Path (PW)                              | Wash<br>Road<br>Mike  | Towaoc, CO         | 6987101 | 152402389 | ) 10                                 | 0 430 \$                                       | 46.25    | 225 \$  | 24.20     | 0.95                                  |
| GOV-10           | Bike Path (PW)                              | Wash<br>Road<br>Mike  | Towaoc, CO         | 6987102 | 152402359 | 9 10                                 | D 640 \$                                       | 68.83    | 325 \$  | 34.95     | 1.3                                   |
| GOV-11           | Bike Path (PW)                              | Wash<br>Road<br>Mike  | Towaoc, CO         | 6987103 | 152402357 | 7 10                                 | 0 \$   | -        | 0\$   | -         | 0                                     |
| GOV-12           | Bike Path (PW)                              | Wash<br>Road<br>Mike  | Towaoc, CO         | 6987104 | 152402843 | 3 100                                | ) 845 \$                                       | 90.88    | 420 \$  | 45.17     | 1.5                                   |
| GOV-13           | Bike Path (PW)                              | Wash<br>Road<br>Mike  | Towaoc, CO         | 6987105 | 140787039 | ) 10                                 | ) 400 \$                                       | 43.02    | 220 \$  | 23.66     | 900                                   |
| GOV-14           | Bike Path (PW)                              | Wash<br>Road<br>Mike  | Towaoc, CO         | 6987106 | 152402348 | 3 10                                 | D 380 \$                                       | 40.87    | 200 \$  | 21.51     | 0.7                                   |
| GOV-15           | Bike Path (PW)                              | Wash<br>Road          | Towaoc, CO         | 6987108 | 152402942 | 2 100                                | 945 \$   | 101.63   | 210 \$  | 22.59     | 3.8                                   |
| GOV-16           | Lights (PW)<br>Bear Dance Rd                | ?                     | Towaoc, CO         | 6987090 | 144199069 | ) 10                                 | 940 \$   | 101.10   | 375 \$  | 40.33     | 6.8                                   |
| GOV-17           | (lights?)                                   | N. Bear Da            | ance Rd.           | 3844    | 152404843 | 3 10                                 | 0 800 \$                                       | 86.04    | 25 \$   | 2.69      | 2.5                                   |
| GOV-31           | UMT (PW)                                    | n/a                   | Towaoc, CO         | 6987152 | 152402924 | 100                                  | 500 \$   | 53.78    | 1200 \$   | 129.06    | 9.5                                   |
| GOV-39           | HAGER / WATER (PW)                          |                       | Towaoc, CO         | 6987076 | 140784755 | 5 10                                 | 39.9 \$  | 4.29     | 12 \$   | 1.29      | 160                                   |
| GOV-40           | WATER TREATMENT P                           | WATER TREATMENT PLANT |                    | 6987040 | 152402887 | 7 100                                | 440 \$   | 47.32    | 0\$   | -         | 0.99                                  |
| GOV-41           | WATER DEPT                                  |                       | Towaoc, CO         | 6987075 | 152402888 | 3 10                                 | 0 170 \$                                       | 18.28    | 10 \$   | 1.08      | 0.2                                   |
| GOV-42           | WATER DEPT 36-44-36<br>Mountain Sage Rd.    | 5-30                  |                    | 6987073 | 146757154 | 100                                  | 0 160 \$                                       | 17.21    | 10 \$   | 1.08      | 0.2                                   |
| GOV-43           | (lights?)                                   | Mountain              | Sage Rd            | 6987074 | 152402376 | 5 10                                 | 3400 \$  | 365.67   | 200 \$  | 21.51     | 4                                     |
| GOV-44<br>GOV-51 | WATER DEPT (PW)                             |                       |                    | 6987050 | 152405294 |                                      |  | 139.82   | 600 \$  | 64.53     | 6.2                                   |
| GOV-51           | Sunset Blvd Cable (PW                       | ·                     |                    | 1949    | 152402963 |                                      |  | 215.10   | 200 \$  | 21.51     | 7.5                                   |
| GOV-52           | Hwy 491- Cable TV Bo<br>199 Buckskin Turn - |                       |                    | 6987149 | 144199070 |                                      |  | 58.08    |   | 29.58     | 748                                   |
| 201-33           | Cable                                       | Buckskin 1            | Furn               | 6987042 | 151348979 | ) 10                                 | ) 900 \$                                       | 96.80    | 50 \$   | 5.38      | 3                                     |

|                | Residential Bill Credits |           |                  |           |                  |          |           |  |  |  |  |  |  |
|----------------|--------------------------|-----------|------------------|-----------|------------------|----------|-----------|--|--|--|--|--|--|
| - <del>1</del> | Last                     | First     | Service          | City,     | Phone            | Account  | Meter     |  |  |  |  |  |  |
|                | Name                     | Name      | Address          | State     | Numbers          | Number   | Number    |  |  |  |  |  |  |
| 1              |                          |           | 355 Sky          | Towaoc,   | 970.564.8        |          |           |  |  |  |  |  |  |
| -              | Hatch                    | Jane      | Rd               | со        | 284              | 51625001 | 35483     |  |  |  |  |  |  |
|                |                          |           | 1133             |           |                  |          |           |  |  |  |  |  |  |
| 2              |                          |           | Green            | Towaoc,   | 970.739.3        |          |           |  |  |  |  |  |  |
|                | Alire                    | Michela   | Cedars ST        | CO        | 826              | 1619     | 35511     |  |  |  |  |  |  |
| -              |                          |           | 1165             | _         |                  |          |           |  |  |  |  |  |  |
| 3              |                          | c. c .    |                  | ,         | 970.739.1        | 50074000 | 05750     |  |  |  |  |  |  |
|                | Box                      | Stefanie  | Sage CT<br>S/L   | CO        | 519              | 58071002 | 35752     |  |  |  |  |  |  |
|                |                          |           | S/L<br>Lafayette |           |                  |          |           |  |  |  |  |  |  |
| 4              |                          |           | Head             |           |                  |          |           |  |  |  |  |  |  |
|                | Collins                  | Leona     | BLVD             | Towaoc, C | 0                | 47688001 | 35774     |  |  |  |  |  |  |
| _              |                          |           | 537 N Star       | ,         |                  |          |           |  |  |  |  |  |  |
| 5              | King                     | Rita      | Lane Towaoc, CO  |           |                  | 8221     | 35845     |  |  |  |  |  |  |
| 6              |                          | Charlesto | 435 Fox          | Towaoc,   | 970.570.9        |          |           |  |  |  |  |  |  |
| 0              | Lang                     | n         | Ave              | CO        | 201              | 5043     | 36031     |  |  |  |  |  |  |
| 7              |                          |           |                  | Towaoc,   | 970.739.8        |          |           |  |  |  |  |  |  |
|                | Talk                     | Annabelle |                  | CO        | 426              | 34634001 | 36081     |  |  |  |  |  |  |
| 8              |                          |           |                  | Towaoc,   | 970.560.8        |          |           |  |  |  |  |  |  |
|                | Ute                      | Zelda     | Rd               | CO        | 203              | 62754003 | 36097     |  |  |  |  |  |  |
| 9              |                          |           | 521<br>Rustling  | Towaoc,   | 970.529.0        |          |           |  |  |  |  |  |  |
| 9              | Wing                     | Matthew   | 0                | CO        | 970.529.0<br>800 | 65064001 | 140782123 |  |  |  |  |  |  |
|                | wing                     | Watthew   | 664              | 0         | 800              | 00004001 | 140702125 |  |  |  |  |  |  |
| 10             |                          |           |                  | Towaoc,   | 970.529.0        |          |           |  |  |  |  |  |  |
|                | Mills                    | ReeAnna   | Sage CT          | CO ,      | 540              | 7939     | 140783400 |  |  |  |  |  |  |
|                |                          |           | 521 N Star       | Towaoc,   | 970.739.1        |          |           |  |  |  |  |  |  |
| 11             | Summa                    | Kathryrn  | Lane             | CO        | 680              | 28392002 |           |  |  |  |  |  |  |
|                |                          |           | 1256             |           |                  |          |           |  |  |  |  |  |  |
| 12             |                          |           | Green            | Towaoc,   | 970.570.5        |          |           |  |  |  |  |  |  |
|                | House                    | Darlene   | Cedar            | CO        | 946              | 60667001 |           |  |  |  |  |  |  |



# Wrapping it Up

- Test Phase to be finished in March 2021
- Final Reporting
- Next stop White Mesa, UT





