

Offshore Wind Turbine Radar Interference Mitigation (WTRIM) Webinar

#2 of a Series of Technical Interchange Meetings (TIMs)

Patrick Gilman, DOE Wind Energy Technologies Office

May 18, 2020



OSW Turbine Radar Interference Mitigation Webinar Series

Objective

- Building relationships between key industry stakeholders and federal agencies
- Sharing perspectives on potential impacts of wind turbine induced radar interference on critical radar missions and offshore wind development
- Identifying research and development (R&D) needs to address these impacts

Webinar attendees will

- Achieve a better understanding of agency perspectives on potential impacts of offshore wind on radar missions and industry perspectives on offshore wind development
- Hear about government and industry-led wind-radar interference research, including potential impacts of offshore wind on radar missions and technical mitigation options
- Share perspectives on the strengths and weaknesses of the current state of knowledge of potential technical impacts and mitigations
- Help identify research needs for offshore wind-radar mitigation and assist in identifying a pathway forward for future government-industry collaboration
- Network with professionals representing domestic and European offshore wind developers, OEMs, radar vendors, the WTRIM Working Group, and technical radar experts.

Agenda

Monday, May 18, 2020					
11:00 a.m.	Welcome, Meeting Objectives Speaker: Patrick Gilman U.S. Department of Energy's Wind Energy Technologies Office (WETO)				
11:10 a.m.	Bureau of Ocean Energy Management: Offshore Wind Project Review and Approval Process in the U.S. Jim Bennett Bureau of Ocean Energy Management (BOEM)				
11:25 a.m.	Wind Turbine Radar Interference Mitigation Perspectives: U.S. Offshore Wind Project Review Process and Implementing Mitigation Solutions Moderator: Patrick Gilman WETO Panelists: Jennifer Miller BOEM Steve Sample Department of Defense, Military Aviation and Installation Assurance Siting Clearinghouse George Detweiler U.S. Coast Guard, Customs and Border Protection Tom Vinson American Wind Energy Association Derrick Snowden National Oceanic and Atmospheric Administration, U.S. Integrated Ocean Observing System				
12:55 p.m.	Closing and Information for Next Webinar Patrick Gilman WETO				

Tentative Future Webinar Agenda & Information

June 29, 2020 (Webinar #3)

State of Understanding of U.S. Offshore WTRIM Issues from an Agency Perspective

- Key radar systems most likely to be impacted
- Technical and operational issues regarding each system in an OSW environment

July, 2020 (Webinar #4)

State of Understanding of U.S. Offshore WTRIM Issues from an Agency Perspective Part 2 / Civil Perspective

- Key radar systems most likely to be impacted
- Technical and operational issues regarding each system in an OSW environment

TBD, Fall, 2020 (TBD)

Forward Looking Research & Collaboration and Government/Industry Roundtable

Submit Your Input

We are taking feedback and future webinar topic suggestions

Lillie.Ghobrial@ee.doe.gov



U.S. Outer Continental Shelf Renewable Energy

James Bennett

Office of Renewable Energy Program Manager



Outer Continental Shelf (OCS) Energy

OCS Lands Act: "... vital national resource ... expeditious and orderly development ... environmental safeguards"

Energy Policy Act of 2005: "... energy from sources other than oil and gas ..."





Outer Continental Shelf (OCS) Energy

OCS Lands Act: "... vital national resource ... expeditious and orderly development ... environmental safeguards"

Energy Policy Act of 2005: "... energy from sources other than oil and gas ..."

Alaska OCS



Pacific OCS

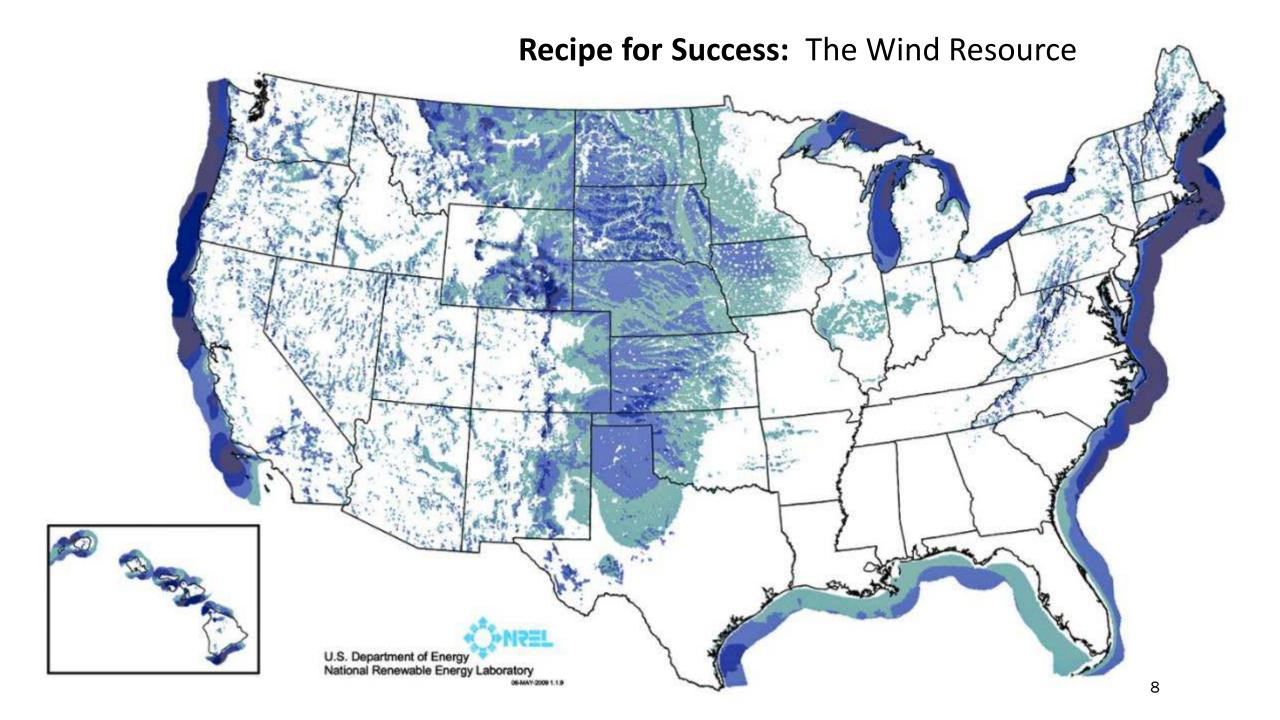


Gulf of Mexico OCS




Atlantic OCS













Atlantic OCS Renewable Energy: State Leadership



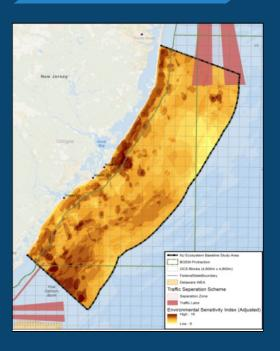


Atlantic OCS Renewable Energy: State Leadership



OCS Renewable Energy Authorization Process

Planning & Analysis



Leasing



Site Assessment



Construction & Operations



OCS Renewable Energy Authorization Process

Planning & Analysis

2 YEARS

Intergovernmental Task Force

Call for Information & Nominations (Call)

Area Identification

Environmental Reviews

Leasing

1-2 YEARS

Proposed Sale Notice (PSN)

Final Sale Notice (FSN)

Auction

Issue Lease(s)

Site Assessment

5 YEARS

Site Characterization

(i.e. Geophysical & Geological Surveys, Biological Surveys, etc.)

Site Assessment Plan (SAP)

(i.e. Meteorological buoy or tower)

Construction & Operations

2 YEARS (+25)

Construction & Operations Plan (COP)

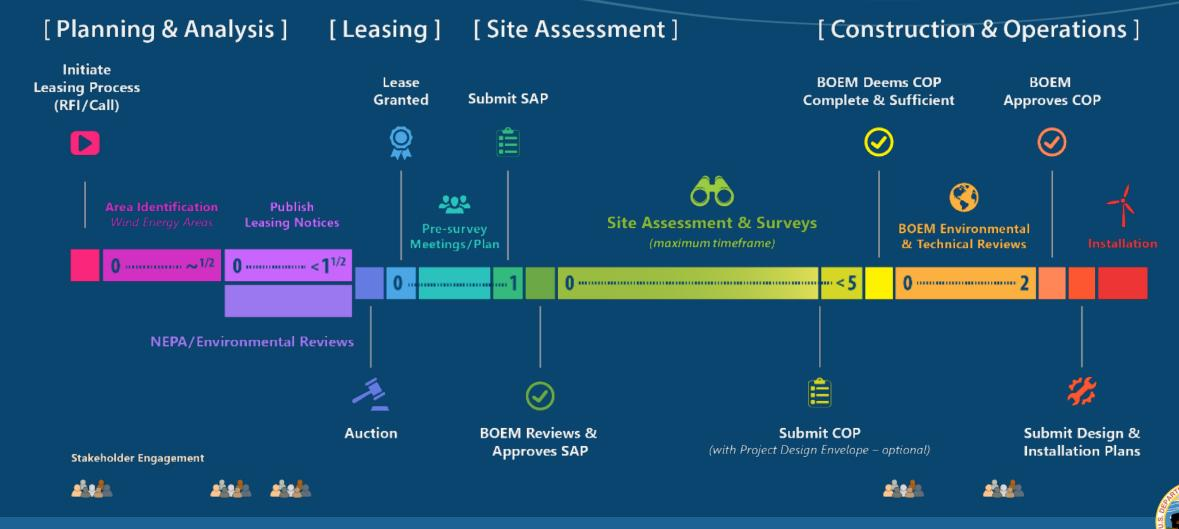
Facility Design Report (FDR)

Fabrication and Installation Report (FIR)

Decommissioning



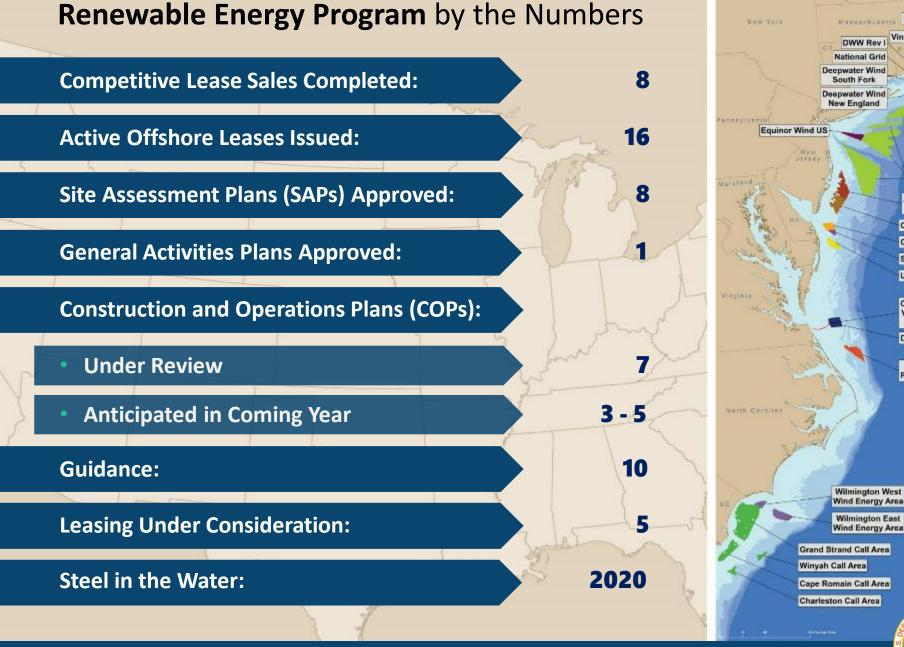
OCS Renewable Energy Authorization Process Timeline



Atlantic OCS Renewable Energy: "Projects in the Pipeline"







New York Bight Call Areas

Ocean Wind GSOE I (Garden State)

Skipjack US Wind

Dominion

Avangrid Renewables

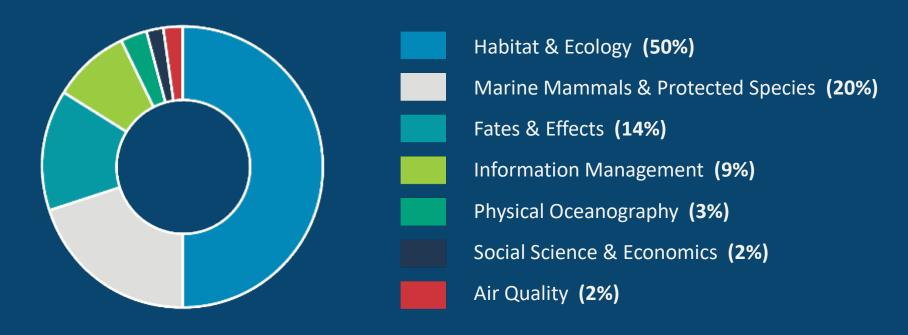
Issues & Opportunities

- Employment
- Industrial Synergies
- Technology
- Commercial and Recreational Fishing
- Viewshed/Visual impact
- Navigation and Safety
- Wildlife
- Transmission



Environmental Studies

Funds for Renewable Energy Information Needs | FY 2011-18 Cumulative (~\$47M)



Includes obligations for all regions supporting environmental information needs for renewable energy, totaling \$47.3 million



BOEM Radar Studies

BOEM Atlantic Lease Areas Interference and Mitigation Study:

- BOEM Lease Areas within Radar Line of Sight (LOS)
- Mitigations: Infill/Curtailment
- Developer/Radar Operator Coordination
- Ducting

MANIA FARMA	NUMBER OF RADAR SYSTEMS WITHIN LOS				
WIND FARM	ARSR-4	ASR-8/9	NEXRAD	SeaSonde	Totals
Skipjack	0	1	1	5	7
South Fork	0	1	0	8	9
Grand Strand	0	0	0	2	2
Mayflower	0	2	0	6	8
Vineyard Wind	0	2	0	6	8
Bay State Wind	0	3	0	7	10
Ocean Wind	1	1	0	9	11
Empire Wind	1	2	2	8	13
RI/MA Cumulative	0	3	0	10	13
TOTAL AFFECTED*	2	6	3	25	36

^{*}Total radars affected per radar type may not equal the sum of each column because a single radar can be within LOS of multiple wind farms

High Frequency Coastal Radar:

Impact Assessment and Mitigation of Offshore Wind Turbines on High Frequency Coastal Oceanographic Radar (*Phase 1: mitigation possible, 2018; Phase 2: developing an algorithm, ongoing*)



BOEM

Bureau of Ocean Energy Management U.S. Department of the Interior

BOEM.gov





James Bennett | james.bennett@boem.gov | 703-787-1660



Panel Session: Wind Turbine Radar Interference Mitigation Perspectives: U.S. Offshore Wind Project Review Process and Implementing Solutions



Patrick Gilman

DOE Wind Energy

Technologies Office



Derrick Snowden
National Oceanic and
Atmospheric
Administration, U.S.
Integrated Ocean
Observing System



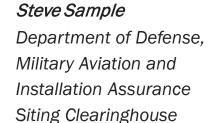
Jim Bennett
Bureau of Ocean Energy
Management, BOEM



George Detweiler
U.S. Coast Guard,
Customs and Border
Protection
Representative



*Tom Vinson*American Wind Energy Association





Introduction to DoD Siting Clearinghouse (SCH) & Functions

Energy, Installations and Environment

Established in 2011 by NDAA Section 358

A Single DoD Voice

- Parallel multi-service review of energy projects
- Timely, repeatable, predictable process
- Support renewable energy where compatible with military missions
- Oversight and coordination of mitigation negotiation
- Decisions based on empirical data and rigorous science
- Outreach and early consultation with industry, local, state, and Federal stakeholders

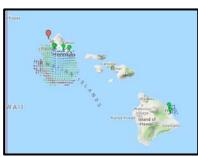
Functions

- Mission Compatibility Evaluation Process
 - · Formal & Informal Reviews
- Notice of Presumed Risk and identification of mitigation options
- Finding of Unacceptable Risk
 - Limited authority to object to projects
- Ability to accept voluntary developer contributions for mitigation
- Mitigate adverse impacts on acquisitions of new systems
- Conduct early outreach to energy developers
- Identify geographic areas of concern and request public comment
- Support Research and Development projects to mitigate impacts to military operations and readiness.

5/22/2020

National HF Radar Network











U.S. Coast Guard and DASA: Offshore Wind Turbine Equities

US COAST GUARD

- Protection of all mariners, property (wind farms), environment
- Promote/maintain the marine transportation system (MTS) and ensure safe/efficient navigation routes to/from us major ports
- Coop agency w/ BOEM for NEPA purposes: Provide recommendations:
 - On safety of navigation for the maritime community,
 - The traditional uses of the particular waterway (MTS),
 - Other Coast Guard missions (SAR, MEP, Security)
- Structures impact radars by producing radar reflections, blind spots, shadow areas

DOMAIN AWARENESS STANDARDS & ANALYSIS (DASA)

- Formerly Long Range Radar Joint Program Office (LRR JPO)
 - Performs evaluations and vetting of wind turbine applications, ensuring the protection of DHS's air domain awareness equities
 - Persistent wide area surveillance down to 100' ft. AGL
- CBP-USCG collaborate on impacts to maritime domain awareness
- CBP is expanding persistent maritime wide area surveillance capabilities
 - Great Lakes, GOM, Caribbean, East & West coasts

Panel Q & A



Patrick Gilman

DOE Wind Energy
Technologies
Office



Steve Sample
Department of Defense,
Military Aviation and
Installation Assurance
Siting Clearinghouse



Derrick Snowden
National Oceanic and
Atmospheric
Administration, U.S.
Integrated Ocean
Observing System



Jim Bennett
Bureau of Ocean Energy
Management, BOEM



George Detweiler
U.S. Coast Guard,
Customs and Border
Protection
Representative



*Tom Vinson*American Wind Energy Association

Tentative Future Webinar Agenda & Information

June 29, 2020 (Webinar #3)

State of Understanding of U.S. Offshore WTRIM Issues from an Agency Perspective

- Key radar systems most likely to be impacted
- Technical and operational issues regarding each system in an OSW environment

July, 2020 (Webinar #4)

State of Understanding of U.S. Offshore WTRIM Issues from an Agency Perspective Part 2 / Civil Perspective

- Key radar systems most likely to be impacted
- Technical and operational issues regarding each system in an OSW environment

TBD, Fall, 2020 (TBD)

Forward Looking Research & Collaboration and Government/Industry Roundtable

Submit Your Input

We are taking feedback and future webinar topic suggestions

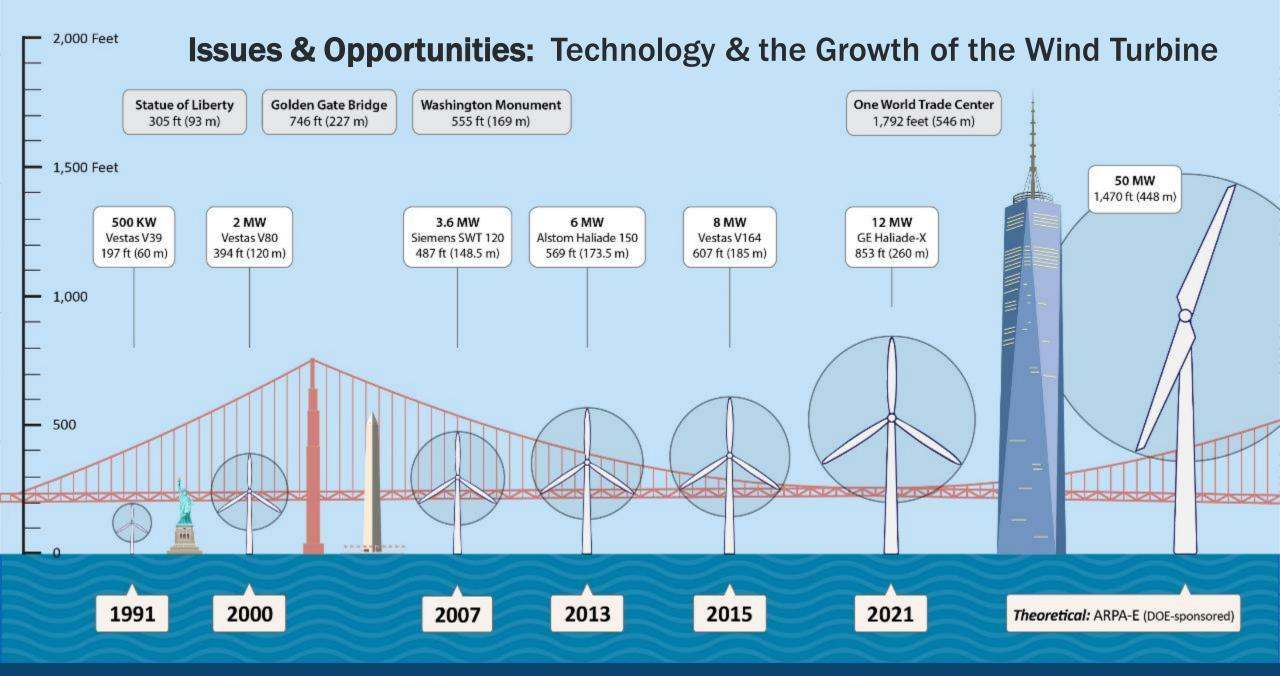
Lillie.Ghobrial@ee.doe.gov

Questions or Comments?



Send additional questions to: Lillie.Ghobrial@ee.doe.gov

Backup Slides



Offshore Wind Technologies Market Report: Summary

- The U.S. offshore wind energy project development and operational pipeline grew to an estimated potential generating capacity of 25,824 megawatts (MW), with 21,225 MW under exclusive site control
- Four U.S. regions experienced significant development and regulatory activities
- State-level policy commitments accelerated, driving increased market interest
- Increased U.S. market interest spurred strong competition at offshore wind lease auctions
- Several U.S. projects advanced in the development process
- Industry forecasts suggest U.S. offshore wind capacity could grow to 11–16 gigawatts by 2030
- Offshore wind interest accelerated in California
- New national R&D consortium aims to spur innovation
- Global offshore wind annual generating capacity installed in 2018 set a new record of 5,652 MW
- Industry is seeking cost reductions through larger turbines with rated capacities of 10 MW and beyond
- Floating offshore wind pilot projects are advancing
- 2018 Offshore Wind Technologies Market Report.

LCOE forecasts for offshore wind indicate fixed bottom wind may be near \$50/MWh and floating wind may be as low as \$60 MWh by 2032 (COD)

Additional Resources

2018 Wind Market Reports

- 2018 Offshore Wind Market Report
- 2018 Wind Technologies Market Report

WINDExchange Wind Turbine Radar Interference

- Wind Turbine Radar Interference Mitigation Fact Sheet
- All public OSW-Radar Summaries
- Federal Interagency Wind Turbine Radar Interference Mitigation Strategy

American Wind Energy Association

Bureau of Ocean Energy Management Renewable Energy Fact Sheet