

# Hurricane Harvey Event Report (Update #2)

REPORT TIME & DATE:	4:00 PM EDT   Saturday, August 26, 2017		
INCIDENT START DATE:	Friday, August 25, 2017		
PRIMARY LOCATION(S):	Gulf Coast (Texas and Louisiana)		
REPORT DISTRIBUTION:	Public		

# **EXECUTIVE SUMMARY**

As of 2:00pm EDT, Harvey was downgraded to a tropical storm with maximum sustained winds of 70 MPH. Harvey made landfall around 11:00 PM EDT on August 25, 2017 between Port Aransas and Port O'Connor, Texas as a category 4 hurricane. Harvey was the strongest hurricane to impact Texas since 1961 and the first category 4 storm to make landfall in the United States since Hurricane Charley impacted Florida in 2004.

As of 3:00 PM EDT, there were 278,182 customer power outages across Texas and no significant power outages in Louisiana. Impacted utilities have issued statements that they are expecting power outages to last several days. Restoration efforts cannot begin until weather conditions are safe. High rainfall total and flooding could extend restoration times in many affected areas. Before equipment in flooded areas can be reenergized, waters will need to recede and equipment at substations will need to dry out and be inspected for damage.

As of Saturday 24.5% of the oil production 25.9% of the natural gas production in Gulf of Mexico are shut-in as a precaution and most refineries were shutdown. Retail gas station outages have been reported in the impacted region; however, overall stocks of gasoline and distillate in the region are at or above the top-end of the 5-year range. DOE is working closely with the Energy Information Administration to further assess potential impacts at both a regional and national level.

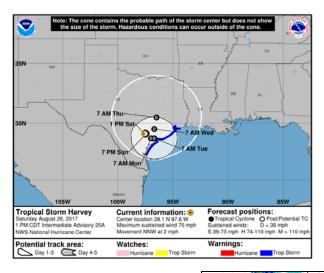
A federal major disaster declaration was approved for Texas on August 25. The U.S. Environmental Protection Agency (EPA), in consultation with DOE approved a request made by Texas to waive requirements for reformulated gasoline, Reid vapor pressure, and Texas Low Emission Diesel for select counties covered by the Governor's disaster proclamation to help alleviate constraints on gasoline for retail stations due to the storm.

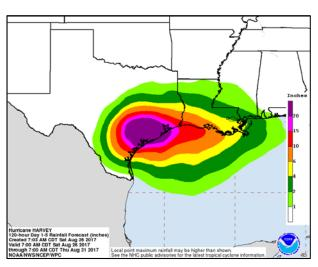
## INCIDENT OVERVIEW

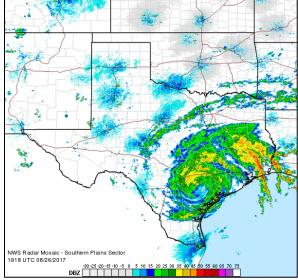
As of 2:00pm EDT, Harvey had been downgraded to a tropical storm. Harvey made landfall on Friday, August 26 around 11:00 PM EDT between Port Aransas and Port O'Connor, Texas as a category 4 hurricane. As of 2:00pm EDT, Harvey was 45 miles west-southwest of Victoria, Texas moving north-northwest at 2 MPH, with maximum sustained winds of 70 MPH (tropical storm). Tropical-storm-force winds extend outward up to 140 miles and Harvey is forecast to meander over southeastern Texas through the middle of next week.

Harvey is expected to produce total rain accumulation of 15 to 30 inches, with isolate maximums of 40 inches, over the middle and upper Texas coast through next Wednesday. During the same period Harvey is expected to produce total rain accumulation of 5 to 15 inches in far south Texas and the Texas Hill Country eastward through central and southwest Louisiana. Strom surge of 2 to 7 feet is still possible throughout the tropical storm warning area.

A tropical storm warnings currently extend from Baffin Bay to High Island, Texas and flood warnings and watches are in effect throughout the region.







## **ELECTRICITY SECTOR**

# **OVERVIEW**

Impacted utilities, including Entergy, AEP Texas, and CenterPoint Energy have issued statements and are expecting power outages to last several days. Restoration efforts cannot begin until weather conditions are safe for workers. Sustained wind conditions must be below 34 miles per hour before bucket trucks can be deployed. High rainfall total and flooding could extend restoration times in many affected areas. Before equipment in flooded areas can be reenergized, waters will need to recede and equipment at substations will need to dry out and be inspected for damage. There are no unmet needs by any electric utility at this time. The Southeastern Electric Exchange and the Midwest Mutual Assistance Group are actively monitoring the need for mutual assistance and crew deployments to respond to power outages in Texas and Louisiana. A federal major disaster declaration was approved on August 25, 2017.

ELECTRICITY OUTAGES AS OF 3:00 PM EDT 08/26/2017				
Impacted State	Current Confirmed Customer Outages	Percent of Confirmed State Customers without Power	24-hr Peak Customer Outages	
Louisiana	780	<1%	2,098	
Texas	278,182	2.4%	287,760	
Total	258,257		*	

<sup>\*</sup>There is no sum of the Peak Customer Outage column because peaks for individual utilities occur at different times; a total would not reflect peak outages.

# Louisiana

- As of 3:00 PM EDT, August 26, the State of Louisiana has 1,056 customer outages. This represents <1% of customers in the state.</li>
  - Entergy Louisiana has 633 customer outages.
  - Southwest Louisiana Electric Membership Corp. has 111 customer outages.
  - Southwestern Electric Power Co (SWEPCO) has 27 customer outages.
- o Entergy Louisiana is monitoring the storm and will respond as needed.
- SWEPCO is sending 187 personnel to assist in AEP Texas restoration efforts.
- Cleco Cooperative crews, along with contractor crews, are currently on stand-by and prepared to restore service, if necessary. Cleco is monitoring the storm.
- o The Governor of Louisiana has declared a state of emergency.
- The Louisiana Governor's Office of Homeland Security and Emergency Preparedness (GOHSEP) has deployed two Emergency Management Assistance Compact (EMAC) Advance Team personnel to Texas in response to the storm. Texas made the request for personnel through the EMAC.

# Texas

- As of 3:00 PM EDT, August 26, the State of Texas has 278,182 customer outages. This
  represents 2.4% of customers in the state.
  - AEP Texas has 216,993 customer outages.
  - CenterPoint Energy has 23,589 customer outages.
  - Guadalupe Valley Electric Corp. has 16,406 customer outages.
  - Oncor has 4,782 customer outages.
- AEP Texas, via a news release, indicated that approximately 2,000 personnel have either arrived or shortly will arrive at locations to safely wait out the storm and then begin the restoration process. These personnel include distribution and transmission line crews, forestry teams, and support staff. AEP Texas's sister company, SWEPCO, is sending 187 personnel to assist in restoration efforts.
- o As of 8:30 AM EDT Saturday, CenterPoint Energy has restored over 140,000 customers in the previous 24 hours. Approximately 3% of those affected still remain without power.
- Guadalupe Valley Electric Cooperative has suspended outage restoration in DeWitt County due to unsafe working conditions.
- Nueces Electric Cooperative (NEC), which serves Corpus Christi and surrounding areas, announced via their website that they cannot begin damage assessment or restoration until after the storm has passed. NEC expects prolonged outages that could last for several days for some customers.
- Texas-New Mexico Power has begun damage assessment in their service territory. TNMP is estimating all customers will be restored by Monday at 7:00 PM EDT.
- o Entergy Texas is monitoring the storm and preparing for the potential impact to its service territory early the week of August 27.
- o The Governor of Texas has declared a state of emergency for 30 counties near the coast.

## OIL AND GAS SECTOR

## OFFSHORE PRODUCTION

As of 12:30 PM EDT, August 26, 428,568 b/d (24.49%) of the oil production and 835 MMcf/d (25.93%) of the natural gas production in the federally administered areas of the U.S. Gulf of Mexico are shut-in, according to estimates by the Bureau of Safety and Environmental Enforcement (BSEE).

U.S. Gulf of Mexico Oil & Gas Production Status  as of 12:30 PM EDT 08/25/2017				
Production	Pre-Event	Shut-In (08/25)	Shut-In (08/26)	
Crude Oil (b/d)	1,750,000	377,177	428,568	
Natural Gas (MMcf/d)	3,220	748	835	
Infrastructure	Pre-Event Count	Evacuated (08/25)	Evacuated (08/26)	
Manned Platforms	737	86	112	
Rigs	31	5	6	

Source: BSEE

## **PETROLEUM REFINERIES**

• As of 03:00 PM EDT, August 26, all six refineries in the Corpus Christi area have been or were in the process of shutting down, according to public reports. These refineries have a combined refining capacity of 924,720 b/d, equal to 18.4% of total Gulf Coast refining capacity. In addition, three refineries in the Houston/Galveston region area were operating at reduced rates.

## **PORTS**

- The U.S. Coast Guard has set the following conditions for ports and waterways in the U.S. Gulf Coast region as a result of Harvey.
- In addition, Louisiana Offshore Oil Port (LOOP) facilities are currently reporting normal operations. LOOP is executing its Inclement Weather Plan and will update Shippers accordingly.

Status of Texas and Louisiana Gulf Coast Ports as of 3:00 PM EDT 08/26/2017				
Port	Status	Date Stamp		
Sector Corpus Chris	Sector Corpus Christi			
Brownsville	Port Condition Zulu. Closed.	08/25/2017		
Corpus Christi	Port Condition Zulu. Closed.	08/25/2017		
Sector Houston and	Galveston			
Freeport	Port Condition Zulu. Closed.	08/25/2017		
Galveston	Port Condition Zulu. Closed.	08/25/2017		
Houston	Port Condition Zulu. Closed.	08/25/2017		
Texas City	Port Condition Zulu. Closed.	08/25/2017		
Sector Port Arthur and Lake Charles				
Beaumont	Port Condition X-Ray. Open with restrictions.	08/25/2017		
Lake Charles	Port Condition X-Ray. Open with restrictions.	08/25/2017		
Orange	Port Condition X-Ray. Open with restrictions.	08/25/2017		
Port Arthur	Port Condition X-Ray. Open with restrictions.	08/25/2017		
Sabine Pass	Port Condition X-Ray. Open with restrictions.	08/25/2017		

Source: U.S. Coast Guard

# **WAIVERS**

• The U.S. Environmental Protection Agency (EPA) has approved a request made by the Texas Commission on Environmental Quality (TCEQ) to waive requirements for reformulated gasoline (RFG), Reid vapor pressure (RVP), and Texas Low Emission Diesel (TxLED) that apply in some counties covered by the Governor's Disaster Proclamation. The waiver was issued after consultation with DOE to address a fuel supply emergency caused by refinery shutdowns and evacuations associated with Hurricane Harvey.

State Fuel Specification Waivers as of 08:00 AM EDT 08/25/2017				
State	Waived Requirement	Effective Dates		Status
	waived kequirement	Start	End	Status
Texas	RFG requirement waived in Houston-Galveston-	08/26/17	09/15/17	Active
	Brazoria areas. Allows the sale or distribution of			
	conventional gasoline.			
Texas	<b>7.8 psi RVP</b> standard waived for gasoline sold in 20	08/26/17	09/15/17	Active
	counties where low-RVP gasoline is required and are			
	also under the Governor's Disaster Declaration.			
Texas	TxLED requirement waived in 29 counties that	08/26/17	09/15/17	Active
	require TxLED and are also under the Governor's			
	Disaster Declaration.			

Source: U.S. Environmental Protection Agency

- In response to Harvey, the Federal Motor Carrier Safety Administration (FMCSA) declared that
  an emergency exists that warrants issuance of a Regional Emergency Declaration in the States
  of Texas and Louisiana and an exemption from certain Federal Motor Carrier Safety Regulations
  (FMCSRs), including hours-of-service (HOS) regulations, to addresses possible emergency
  conditions creating a need for immediate transportation of supplies, equipment and persons
  into and from those States.
- Texas and Louisiana have declared state emergencies due to Harvey. These declarations
  automatically waive select FMCSRs, including hours-of-service (HOS) regulations, for motor
  carriers hauling resources to aid in restoration efforts. The declarations exempt FCMSR in every
  state along the motor carrier's route as long as the final destination is with the declared
  disaster areas in Texas or Louisiana.

State Emergency Declarations and HOS Waivers as of 03:00 PM EDT 08/26/2017				
State	Details	Effective Dates		Status
State		Start	End	Status
Regional	Regional Emergency Declaration and FMCSR	8/25/17	10/26/17	Active
(Texas &	waiver issued by FMCSA.			
Louisiana)				
Texas	State of Disaster declared for Aransas, Austin,	8/23/17	TBD	Active
	Bee, Calhoun, Chambers, Colorado, Brazoria,			
	DeWitt, Fayette, Fort Bend, Galveston, Goliad,			
	Gonzales, Harris, Jackson, Jefferson, Jim Wells,			
	Karnes, Kleberg, Lavaca, Liberty, Live Oak,			
	Matagorda, Nueces, Refugio, San Patricio,			
	Victoria, Waller, Wharton, and Wilson counties.		_	
Louisiana	State of Emergency declared.	8/23/17	TBD	Active

 $Sources: \underline{\textit{U.S. Department of Transportation}}; Governor\ Office\ Websites;\ NOLA.com;\ Houston\ Chronicle$