13. COMMENTS AND RESPONSES ON THE DRAFT EIS

13.1 INTRODUCTION

The U.S. Department of Energy (DOE) announced the availability of the Draft Environmental Impact Statement (EIS) in a Notice of Availability published in the *Federal Register* on June 1, 2007 (see Appendix G). During the comment period (June 1, 2007 to July 16, 2007), DOE held four public hearings for the FutureGen Project Draft EIS. This report provides a summary of the public hearings, explains the methodology for receiving and coding comment documents (defined in Section 13.3), and responds to comments received. Section 13.2 includes a summary of the public hearings; Section 13.3 presents the methodology for receiving and responding to comments; Section 13.4 provides a brief summary of the types of comments received; and Section 13.5 includes the comment documents and responses.

13.2 PUBLIC HEARINGS

DOE held four public hearings for the FutureGen Project Draft EIS in June 2007; the dates and locations of these hearings are shown in Table 1. The hearing locations were selected based on their proximity to the alternative site locations in Texas and Illinois. Three of the four hearings were in the same locations as the scoping meetings. The public hearings were announced in the June 1, 2007, *Federal Register* notice. In addition, DOE published notices in local newspapers during the weeks of June 11, 18, and 25, 2007, as shown in Table 2 (see Appendix H).

LocationDateOdessa (Midland), Texas
Center for Energy and Economic Diversification (CEED) Building, Midland, TexasJune 19, 2007Jewett (Buffalo), Texas
Buffalo Civic Center, Buffalo, TexasJune 21, 2007Mattoon, Illinois
Riddle Elementary School, Mattoon, IllinoisJune 26, 2007Tuscola, Illinois
Tuscola Community Building, Tuscola, IllinoisJune 28, 2007

Table 13-1. Public Hearing Locations and Dates

Comments on the Draft EIS were received during the comment period via telephone, fax, email, and mail. In addition, comment forms were completed and given to DOE during the public hearings. Oral comments were also given and transcribed at each of the public hearings.

Each public hearing began with an informal open house from 4:00 to 7:00 pm (Daylight Saving Time) during which time attendees were given information packages about the project and were able to view project related posters. The agenda for each public hearing is provided in Appendix I. DOE FutureGen Project personnel were available to answer questions. Representatives of the FutureGen Alliance, Inc. and local representatives were also available at displays illustrating various features of the proposed project and proposed sites.

Meeting Location/Newspaper	Dates Advertisement Appeared in Newspaper		
Odessa (Midland), TX (June 19, 2007)			
Midland Reporter-Telegram	June 14, 17, and 19		
Andrews County News	June 14 and 17		
The Fort Stockton Pioneer	June 14		
Odessa American	June 14, 17, and 19		
El Seminario	June 14		
Jewett (Buffalo), TX (June 21, 2007)			
The Bryan-College Station Eagle	June 14, 17, 19, and 21		
Waco Tribune-Herald	June 14, 17, 19, and 21		
Jewett Messenger	June 14 and 21		
Fairfield Recorder	June 14 and 21		
Mattoon, IL	(June 26, 2007)		
Mattoon Journal Gazette	June 20, 22, 24, and 26		
Charleston Times Courier	June 20, 22, 24, and 26		
Decatur Herald and Review	June 20, 22, 24, and 26		
Tuscola, IL	(June 28, 2007)		
The Tuscola Review	June 26		
The Regional	June 22		
The Tuscola Journal	June 19 and 26		
Tri-County Journal	June 21 and 28		
The News-Gazette	June 21, 23, 26, and 28		

The informal open house was followed by a formal DOE presentation and the formal public hearing. Collectively, 554 individuals attended the public hearings; a few individuals attended more than one meeting.

Meeting Location	Number of People in Attendance ¹
Odessa (Midland), Texas	76
Jewett (Buffalo), Texas	124
Mattoon, Illinois	151
Tuscola, Illinois	203
Total	554

Table 13-3. Number of People in Attendance at Public Hearings

All attendees were invited to provide comments, either written or spoken, on the proposed project. Those attendees wishing to speak were given an opportunity to sign up to do so (see Appendix J). Comment sheets were made available for all attendees wishing to provide written comments.

DOE led the presentations and presided over the four formal meetings. A court reporter was present at each meeting to ensure that all oral comments were recorded and legally transcribed (see Appendix K). A total of 58 individuals presented oral comments. In addition, individuals could request to receive the Draft EIS, Final EIS, or Summary (either a hard copy or a hard copy Summary plus a CD containing the entire EIS).

Meeting Location	Number of People that Gave Oral Comments ¹
Odessa (Midland), Texas	12
Jewett (Buffalo), Texas	14
Mattoon, Illinois	12
Tuscola, Illinois	20
Total	58

¹ Based on transcripts for each meeting.

Anyone who wished to provide comments in writing was invited to do so by completing a comment card at the public hearing and giving it to a DOE FutureGen Project Team member at the meeting or mailing in a postcard format comment card at a later date. DOE also provided an e-mail address for members of the public who preferred to submit their comments electronically, a postal address for those who preferred to mail their comments, a telephone fax number for those who preferred to fax their comments, and a toll-free telephone number for those who preferred to provide spoken comments.

Most of the comments discussed at the public hearings amongst the FutureGen Team and attendees were comments from individuals who seemingly had not read the entire Draft EIS. Team members would provide responses and point out where in the Draft EIS the information was located. This approach addressed the majority of concerns and comments, however, all attendees were encouraged to provide an oral comment, complete a comment card, or mail a comment postcard. Therefore, the general comments were either addressed one-on-one at the public hearing and, where oral or written comments were provided, were addressed in this

¹Based on individuals who signed the attendance sign-in sheets.

comment and response document. The DOE FutureGen Project Team also conducted a debrief with local representatives following each public hearing to review comments received during discussions with the public hearing attendees.

13.3 METHODOLOGY

In preparing the Final EIS, DOE considered all comments. An identification number was assigned to each originator of comments (i.e., per commentor), including those orally expressed at the public hearings. After reviewing the comment documents received, a list of general comments and topics was developed (see Table 5). A list of general terms used for the comment-response process is provided in Table 6. A listing of the commentors names, their affiliation and assigned identification number, issues raised by each commentor, and the location of the corresponding comment document are provided in Table 7. A flow chart illustrating the comment-response process is provided in Appendix L.

Table 13-5. General Comments from Public Hearings

Aesthetics: Concerns were expressed regarding the design of the plant. Comments were received requesting that the FutureGen Plant be aesthetically pleasing.

CO₂ Sequestration: Concerns were expressed regarding the sequestration of CO₂. Specifically:

- Potential for long-term effects of injected CO₂ in the subsurface-mingling of CO₂ with deep subsurface gasses;
- The manner in which CO₂ stays underground;
- Potential for well leaks and pipeline leaks;
- Hazardous properties of CO₂ (in the pipelines and wells);
- Impacts of CO₂ on coal mining; and
- Short-term fate, ultimate fate, plume growth and movement and potential for earthquakes to either affect the storage or to be generated by the storage of CO₂.

Economy, Employment, and Income: Individuals questioned whether there would be compensation for CO₂ storage under their property. They also expressed concern about property devaluation, crop reduction, and impacts to taxpayers. Individuals asked about potential employment opportunities at the FutureGen plant.

Farming: Concerns were expressed regarding impacts to farming and whether farmers will be compensated for their losses (e.g., field tiles or fertilizer).

Groundwater: Concerns were expressed regarding the sources of and impacts to groundwater.

Noise: Individuals expressed concern about noise from traffic and operations.

Public Outreach: Individuals requested access to DOE-sponsored animations or model demonstrations of geologic sequestration. Individuals would like further educational outreach on the topic of geologic sequestration.

Risk Assessment: Individuals living close to the proposed site locations expressed concern about the risks of leakage, the routes of leakage, and health effects. Individuals also questioned why Mattoon has higher risks under the accident and terrorism scenarios.

Surface Water: Individuals expressed concerns about controlling runoff from the power plant site and how rainfall runoff and downstream flooding will be mitigated.

Technology: People expressed concern that the technology associated with FutureGen will be outdated by the time the plant is constructed.

Waste disposal: Individuals expressed concern regarding the handling and disposal of waste such as ash, slag, mercury, arsenic and hazardous wastes.

Table 13-6. General Terms on the Comment-Response Process

The following terms provided in DOE's, *The EIS Comment-Response Process* (October 2004) are used within this comment-response document and are defined as follows:

Administrative Record – All materials (paper or electronic) that DOE will use or has used to make a decision as part of the NEPA process, compiled by the NEPA Document Manager during preparation of an EIS and kept as part of Program or Field office records.

Comment – a distinct statement or question about a particular topic (issue) such as:

- DOE's purpose and need for action
- The merits of the Proposed Action or any of the alternatives discussed in the Draft FIS
- Any aspect of potential environmental impacts arising from the Proposed Action or alternatives
- DOE's use of facts, methodologies, or analyses in the EIS
- DOE's implementation of the NEPA process
- The broad context for the proposed action, such as environmental quality, technologies, DOE credibility, or government policy
- Matters outside the scope of the EIS.

Comment Document – Written version of comments submitted by a commentor (e.g., a letter, postcard, e-mail, or transcript of oral comments at a public hearing or in a telephone message). A comment document can contain any number of comments.

Comment Category – The topic (e.g., the NEPA process, the affected environment section of the EIS, air quality impacts) to which a comment is addressed.

Comment Index – An alphabetized list of commentors' names (individuals and organizations) or comment topics with information on where to find the comment document and DOE responses to the comments(s) therein.

Commentor – Individual or organization making one or more comments.

Duplicate Comment Document – A comment document that is exactly the same in wording (or so similar as to be virtually the same) as another comment document. Examples are (1) a postcard or e-mail submitted as part of an organized campaign to encourage people to comment on the Draft EIS, and (2) a petition through which more than one individual indicates agreement with the same comment.

Theme – A topic or issue addressed in many comment documents; can be an area of concern, controversy, or misunderstanding. A summary of a theme should reflect the range of ideas and perspective presented in the comments.

In some instances commentors may have submitted comments more than once (e.g., orally at a public hearing and in writing). Therefore, there is a possibility for double-counting. Furthermore, there is no process to verify signatures on a signed petition and there is no restriction on one person sending multiple faxes, e-mail messages, or postcards. To the extent practicable DOE ensured all commentor names are spelled correctly; however, in some instances written names may not have been legible.

Based on the comments received on the Draft EIS, DOE prepared responses and modified the EIS (Summary, Volume I and Volume II), where appropriate. The EIS was also revised based on DOE's internal technical and editorial review of the Draft EIS (i.e., changes made to the EIS that were not in response to a comment received).

Transcripts of each public hearing as well as scanned images of the original comment documents in chronological order as they were received by DOE are included in their entirety in Section 5 of this document. All comment documents on the Draft EIS, as included in this

comment-response document, will be included in the Administrative Record for this EIS. The commentors and their comments are identified and labeled on each comment document image, including the public hearing transcripts. Individual responses and issue code(s) for each comment are provided on the right-side of the same page where the comment originates.

If in response to a comment a change was necessary in the Final EIS, the section number where the change appears in the Final EIS is provided in the comment response. To easily locate changes in the Final EIS (including those resulting from DOE's internal review), new text is highlighted in bold and italicized and a vertical bar is provided in the left hand margin. Where text has been deleted, a vertical bar appears in the left hand margin; the deleted text is not shown.

13.4 DESCRIPTION OF COMMENTS RECEIVED

A total of 175 individuals and organizations provided comments on the Draft EIS. Out of the comments received, a majority (135 commentors) stated support for the project. Table 7 provides a list of the commentors, their affiliation, the assigned identification number, the resource area addressed (e.g., air quality, wetlands, etc.) per commentor, and the unique comment numbers assigned to identify individual comments.

Table 13-7. Commentors, Comment Numbers and Resource Areas^{1,2}

Commentor #	Name	Affiliation / Organization	Comment #	Resource Area	
General	General				
G1	Adams, T.L	Kentucky Division of Air Quality	G1-1	General	
			G2-1	General	
			G2-2	Air	
			G2-3	Surface Water	
			G2-4	Surface Water	
			G2-5	Wetlands	
			G2-6	Wetlands	
G2	Chezik, Michael T	U.S. Department of the Interior	G2-7	Wetlands	
G2	Chezik, Michael I	0.5. Department of the interior	G2-8	Biological	
			G2-9	Clarification/Correction	
			G2-10	Biological	
			G2-11	Biological	
			G2-12	Clarification/Correction	
			G2-13	Clarification/Correction	
			G2-14	Clarification/Correction	
G3	Wickey, Kevin	U.S. Department of Agriculture - Natural Resources Conservation Service	G3-1	No Comments	
			G4-1	Risk Assessment	
			G4-2	Risk Assessment	
			G4-3	Risk Assessment	
			G4-4	Risk Assessment	
			G4-5	Risk Assessment	
G4	Crookshank, Steven	API	G4-6	Risk Assessment	
G4	Grookshank, Steven	AFI	G4-7	Risk Assessment, CO ₂ Capture & Storage	
			G4-8	Air, Purpose & Need	
			G4-9	Risk Assessment, CO ₂ Capture & Storage	
			G4-10	Risk Assessment	
G5	Anderson, A. Scott and Peridas, George	Environmental Defense – Natural Resources Defense Council	G5-1	CO ₂ Capture & Storage, Geology & Sequestration Site	

Table 13-7. Commentors, Comment Numbers and Resource Areas 1,2

Commentor #	Name	Affiliation / Organization	Comment #	Resource Area
			G5-2	CO ₂ Capture & Storage, Geology & Sequestration Site
			G5-3	Technology, Air
			G5-4	CO ₂ Capture & Storage
			G5-5	Technology, Air
G6	Elm, Kevin L.	Private Citizen	G6-1	Public Outreach
G7	Scott, John T.	Private Citizen	G7-1	Technology, Purpose & Need, Socioeconomics, CO ₂ Capture & Storage
			G8-1	Air
			G8-2	CO ₂ Capture & Storage
			G8-3	Odors
			G8-4	Floodplains
			G8-5	Risk Assessment
			G8-6	Risk Assessment
00	Swager, Ronald -	Fishing Can Illinois To and	G8-7	Risk Assessment
G8	Patrick Engineering	FutureGen Illinois Team	G8-8	Monitoring
			G8-9	Odors
			G8-10	CO ₂ Capture & Storage, Risk Assessment
			G8-11	Clarification/Correction
			G8-12	Clarification/Correction, Risk Assessment
			G8-13	Risk Assessment
			G9-1	Air, Biological
			G9-2	Air, Regulatory Requirements
			G9-3	Air, Regulatory Requirements
			G9-4	Air, Regulatory Requirements
			G9-5	Air, Regulatory Requirements
			G9-6	Air, Regulatory Requirements
			G9-7	Air, Regulatory Requirements
			G9-8	Air, Regulatory Requirements
G9	Reed, Michael T.	Illinois EPA	G9-9	Air, Regulatory Requirements
	,		G9-10	Air, Regulatory Requirements
			G9-11	Biological
			G9-12	Biological
			G9-13	Geology & Sequestration Site
			G9-14	Geology & Sequestration Site, Monitoring
			G9-15	Regulatory Requirements
			G9-16	Air
			G9-17	Air
			G9-18	Air
			G9-19	Air, Regulatory Requirements
			G9-20	Odor
			G9-21	Air
			G9-22	Air

Table 13-7. Commentors, Comment Numbers and Resource Areas 1,2

Commentor #	Name	Affiliation / Organization	Comment #	Resource Area
			G10-1	Monitoring
G10			G10-2	Surface Water, Regulatory Requirements
	Walden, Steven –	FutureGen Texas Team	G10-3	Air, Regulatory Requirements
G10	Walden Consulting	Tatureden Texas Team	G10-4	Air, Regulatory Requirements
			G10-5	Air, Regulatory Requirements
			G10-6	Risk Assessment
			G11-1	CO ₂ Capture & Storage
G11	Miller, Anne Norton	U.S. Environmental Protection Agency	G11-2	Surface Water, Groundwater
		Agency	G11-3	Groundwater
			G11-4	Wetlands
Mattoon, I			1	
M1	Ashworth, Larry	Private Citizen	M1-1	None
M2	Donnell, Tom	Private Citizen	M2-1 ³	Support, Land Use
M3	Lilly, Larry D.	Mattoon Schools	M3-1 ³	Support
			M4-1	Noise, Odor, Risk Assessment
			M4-2	Risk Assessment
			M4-3	Air
			M4-4	Air
M4	Daily, Bruce	Private Citizen	M4-5	Air
IVI4	Daily, Dluce	Frivate Citizeri	M4-6	Air
			M4-7	Odors
			M4-8	Risk Assessment
			M4-9	Noise
			M4-10	Land Use
			M4-11	Risk Assessment
M5	Dwiggins, Mark	Upchurch Group	M5-1	Materials & Waste Handling
M6	Gire, Jim	Private Citizen	M6-1	Risk Assessment, Materials & Waste Handling
M7	Freeland, D.	Private Citizen	M7-1	Liability
M8	Roytek, Phyllis Rita	Private Citizen	M8-1	Support
M9	Strader, Mitch	Mattoon Fire Department	M9-1	Support
M10	Thompson, Kyle	Crossroads Workforce Investment Board	M10-1	Support
M11	Bloomer, Phil	U.S. Representative Timothy Johnson	M11-1 ³	Support
M12	Lavin, Jack	Illinois Department of Commerce and Economic Opportunity	M12-1 ³	Support
M13	Rose, Chapin	Illinois State House of Representatives	M13-1 ³	Support
M14	Short, Ann	City of Sullivan	M14-1 ³	Support
M15	Griffin, Angela	Coles Together	M15-1 ³	None
			M16-1 ³	Meteorology, Support
			M16-2 ³	Aesthetics
			M16-3 ³	Noise
M16	Metzger, Kent	Private Citizen	M16-4 ³	Aesthetics
			M16-5 ³	Traffic & Transportation
			M16-6 ³	Risk Assessment
			M16-7 ³	Materials & Waste Handling
M17	McShane, Jim	Crossroads Workforce Investment Board	M17-1 ³	Support
M18	Gonet, Phil	Illinois Coal Association	M18-1 ³	Support

Table 13-7. Commentors, Comment Numbers and Resource Areas 1,2

Commentor #	Name	Affiliation / Organization	Comment #	Resource Area
M19	Taylor, John	International Brotherhood of Electrical Workers Local 146	M19-1 ³	Support
M20	Bell, Jim	Private Citizen	M20-1 ³	General, Risk Assessment, Aesthetics
			M21-1	Proposed Action
			M21-2	Proposed Action, Surface Water
			M21-3	Wetlands
			M21-4	Wetlands, Clarification/Correction
			M21-5	Biological
			M21-6	Proposed Action
M21	Swager, Ronald -	FutureGen Illinois Team	M21-7	Surface Water
IVI∠I	Patrick Engineering	Futureden minois ream	M21-8	Proposed Action, Surface Water
			M21-9	Air
			M21-10	Risk Assessment
			M21-11	Surface Water
			M21-12	Land Use
			M21-13	Land Use
			M21-14	Land Use
			M21-15	Traffic & Transportation
Tuscola	a, IL		· ·	,
T1	Burnes, Kennett	Cabot Corporation	T1-1	Support
T2	Hettinger, Steve L	Tuscola Fire Department	T2-1	Support
Т3	,	GE Service	T3-1	Support
T4	Landeck, Judy	Private Citizen	T4-1	Support
T5	Patterson, William	Private Citizen	T5-1	Air, Noise, Vibration, Traffic & Transportation, Risk Assessment
T6	Patterson, Marilyn Sue	Private Citizen	T6-1	Air, Noise, Vibration, Traffic & Transportation, Surface Water, Groundwater
T7	Robinson, Chris	BRH Properties	T7-1	Support
T8	Hardwick, C. T	Property Management	T8-1	Support
T9	McDaniel, Curt	Private Citizen	T9-1	Support
		· ····································	T10-1	Purpose & Need
			T10-2	Purpose & Need, Air, Risk Assessment
			T10-3	Risk Assessment, Liability
T10	Edmiston, Catherine	Private Citizen	T10-4	Risk Assessment, Surface Water, Groundwater
			T10-5	Socioeconomics, CO ₂ Capture & Storage
			T10-6	CO₂ Capture & Storage, Risk Assessment
T11	Jones, Matthew	U.S. Representative Timothy Johnson	T11-1 ³	Support
T12	Ribley, Warren	Illinois Department of Commerce and Economic Opportunity	T12-1 ³	Support
T13	Burgess, Joe	Tuscola School System	T13-1 ³	Support
T14	Knapp, Vernon	Illinois Department of Natural Resources – Illinois State Water Survey	T14-1 ³	Support
T15	Cook, David	Carle Foundation Hospital	T15-1 ³	Support
T16	Sapp, Larry	Arrow Carle Ambulance, Air Life, Air Medical Transport and Carle Regional EMS Systems	T16-1 ³	Support
T17	Guffey, Anita	Carle Foundation Hospital	T17-1 ³	Support
T18	Looby, William	Private Citizen	T18-1 ³	Support, Socioeconomics

Table 13-7. Commentors, Comment Numbers and Resource Areas 1,2

Commentor #	Name	Affiliation / Organization	Comment #	Resource Area
T19	Matchett, Barry	Environmental Law and Policy Center	T19-1 ³	Support
T20	Shoemaker, Alan	Tuscola Stone Company	T20-1 ³	Support
T21	Kleiss, Dan	Cabot Corporation	T21-1 ³	Support
T22	Clinton, Reggie	Private Citizen	T22-1 ³	Support
T23	Moody, Brian	Tuscola Economic Development, Inc.	T23-1 ³	Support
T24	Livingston, Tom	CSX Transportation	T24-1 ³	Support
T25	Wineland, George	Assistant Chief, Tuscola Fire Department	T25-1 ³	Support
T26	Yoakum, James	Ambitec Engineering	T26-1 ³	Support
T27	Kennedy, John	Private Citizen	T27-1 ³	Support
T28	Hanner, Dennis	Private Citizen	T28-1 ³	Support
T29	Robertson, Ann	Private Citizen	T29-1 ³	Purpose & Need, Air, Risk
		Illinois State House of		Assessment
T30	Rose, Chapin	Representatives	T30-1 ³	Support
T31	Schumann, Robert	Private Citizen	T31-1	No Comment
			T32-1	Surface Water, Groundwater
			T32-2	Noise
			T32-3	Surface Water
			T32-4	Surface Water, Groundwater
			T32-5	Air
			T32-6	Site Description
T32	T32 Swager, Ronald – Patrick Engineering	FutureGen Illinois Team	T32-7	Geology & Sequestration Site
			T32-8	Geology & Sequestration Site
			T32-9	Geology & Sequestration Site
			T32-10	Geology & Sequestration Site
			T32-11	Groundwater
			T32-12	CO ₂ Capture & Storage
			T32-13	Cultural Resources
Illino	is – Both			
			IL1-1	Wetlands
			IL1-2	Aesthetics
			IL1-3	Geology & Sequestration Site
			IL1-4	Geology & Sequestration Site
			IL1-5	Geology & Sequestration Site
IL1	Swager, Ronald – Patrick Engineering	FutureGen Illinois Team	IL1-6	Geology & Sequestration Site, CO ₂ Capture & Storage
			IL1-7	Geology & Sequestration Site, CO ₂ Capture & Storage
			IL1-8	Groundwater, Risk Assessment
			IL1-9	Wetlands, Clarification/Correction
			IL1-10	Wetlands
IL2	March, Linda	Red Barn Vet Service	IL2-1	Support
IL3	Lange, John J.	City of Effingham	IL3-1	Support
IL4	Tuttle, Albert D.	Private Citizen	IL4-1	Support, Purpose & Need
IL5	Hughes, Polly	Private Citizen	IL5-1	Support
IL6	Nuding, Elaine	Private Citizen	IL6-1	Support

Table 13-7. Commentors, Comment Numbers and Resource Areas 1,2

Commentor #	Name	Affiliation / Organization	Comment #	Resource Area
IL7	French, Tamra	Private Citizen	IL7-1	Support
IL8	Stephenson, Bob	Crossroads Workforce Center	IL8-1	Support
IL9	Hickox, Don	Private Citizen	IL9-1	Support
IL10	Waldhoff, Leonard	Effingham County Board	IL10-1	Support
IL11	Corley, Glenna J.	Private Citizen	IL11-1	Risk Assessment, Noise, Vibration, Traffic & Transportation, Socioeconomics
IL12	Gillespie, Charles E.	Lawerence County Board	IL12-1	Support
		·	IL13-1	Risk Assessment, Surface Water, Groundwater
IL13	Scott, Barbara Attebery	Private Citizen	IL13-2	Surface Water, Groundwater
			IL13-3	Risk Assessment
			IL13-4	Purpose & Need
Jewett, TX				
J1	Darden, Mary Landon	Private Citizen	J1-1	General, Purpose & Need
J2	Darden, Robert	Private Citizen	J2-1	General, Air
J3	Wilkerson, Tom	Brazos Valley Council of Governments	J3-1 ³	Support
J4	Allen, Jerry A.	Willis and Allen Construction	J4-1	Support
J5	Wilson, Dennis D	Limestone County Sheriff	J5-1	Support
J6	Williams, Michael	Commissioner, Railroad Commission of Texas	J6-1 ³	Support
J7	Ryder, Byron	Leon County Judge	J7-1 ³	Support
J8	Burkeen, Daniel	Private Citizen	J8-1 ³	Support
J9	Jackson Jr., Ivan	Private Citizen	J9-1 ³	Support
J10	Benedict, Kevin	Private Citizen	J10-1 ³	Support
J11	Milberger, Lionel J.	Private Citizen	J11-1 ³	Air
J12	Mechler, Gary J.	Limestone Power Plant	J12-1 ³	Support
J13	Hill, Roy	Mayor, City of Fairfield	J13-1 ³	Support
J14	Kirgan, William P.	Limestone Commissioner	J14-1 ³	Support
J15	Grant, Linda	Private Citizen	J15-1 ³	Support
J16	Brenner, Juanita	City of Mexia	J16-1 ³	Support
J17	Abernathy, Jan	Private Citizen	J17-1 ³	Support
J18	Ryder, Diane	Brazos Valley Seven County Regional Workforce Development Board	J18-1 ³	Support
J19	Walden, Steven -	FutureGen Texas Team	J19-1	Site Description
	Walden Consulting		J19-2	Site Description
			J19-3	Physiography & Soils
			J19-4	Biological
			J19-5	Reasonably Foreseeable Projects
			J19-6	Surface Water
			J19-7	Geology
			J19-8	Site Description
			J19-9	None
			J19-10	Physiography & Soils
			J19-11	Reasonably Foreseeable Projects
			J19-12	Reasonably Foreseeable Projects
			J19-13	Air Reasonably Foreseeable
			J19-14	Projects
			J19-15	Air
			J19-16	Air
			J19-17	Air
			J19-18	Air
			J19-19	Air

Table 13-7. Commentors, Comment Numbers and Resource Areas 1,2

Commentor #	Name	Affiliation / Organization	Comment #	Resource Area
			J19-20	Air
			J19-21	Clarification/Correction
			J19-22	Clarification/Correction
			J19-23	Geology & Sequestration Site
			J19-24	Site Description
			J19-25	Site Description
			J19-26	Air
			J19-27	Meteorology
			J19-28	
			J19-20	Meteorology Geology & Sequestration
			J19-29	Site
			J19-30	CO ₂ Capture & Storage
			J19-31	Geology & Sequestration Site
			J19-32	Geology & Sequestration Site
			J19-33	Geology & Sequestration Site, Groundwater
			J19-34	Geology & Sequestration Site
			J19-35	Geology & Sequestration Site
			J19-36	Geology & Sequestration Site
			J19-37	Geology & Sequestration Site
			J19-38	Geology & Sequestration Site
			J19-39	Geology & Sequestration Site
			J19-40	Geology & Sequestration Site
			J19-41	Physiography & Soils
			J19-42	Clarification/Correction
J20	Francis, Denise S.	Office of the Governor – Texas	J20-1	No Comments
J21	Lilley, John M.	Baylor University	J21-1	Support
Odessa,	, TX			
			01-1	Air, Supprt
O1	Brown, Jim	Private Citizen	01-2	Geology, Support
Oi	Biowii, Jiiii	Frivate Oitizeri	O1-3	Water Resources
			01-4	Groundwater
			O2-1	Air
O2	Van Deventer, Gil	Trident Environmental	O2-2 ³	Support
	,		O2-3	Support
			O3-1	Support, Socioeconomics
			O3-2	Support, Geology
			O3-3	Support, Socioeconomics
			O3-4	Support, Geology
О3	LaGrone, Scott	Clean Coal Technology Council	O3-5	Support, Socioeconomics
		l land land to the	O3-6	Support, Socioeconomics
			O3-7	Research & Technology
			O3-7	Research & Technology
			O3-9 ³	Support
O4	Edwards, Kirk	Private Citizen	O3-9 O4-1	Support
O5	Rankin, Kay	Ward County Teachers Credit	O4-1 O5-1	Support
O6	Watts, David	Union University of Texas of the	O6-1	Support
		Permian Basin		
07	Woltz, Jeff	Private Citizen	07-1	Support
O8	Gore, Jesse W	Private Citizen	O8-1	Support

Table 13-7. Commentors, Comment Numbers and Resource Areas 1,2

Commentor #	Name	Affiliation / Organization	Comment #	Resource Area
О9	Bodiford, Royce	Odessa Council Member, District 3	O9-1	Support
			O10-1	Support
O10	Boswell, John	Private Citizen	O10-2 ³	Support
			O10-3 ³	Support
011	McCulloch, Michael J.	Private Citizen	O11-1	Support, Groundwater, Surface Water
012	Jones, Carolyn	Complex Community Federal Credit Union	O12-1	Support
O13	Montoya, Grace	Complex Community Federal Credit Union	O13-1	Support
O14	Rook, Tom	Complex Community Federal Credit Union	O14-1	Support
O15	Jimenz, Mayra	Complex Community Federal Credit Union	O15-1	Support
O16	Henry, Beth	Complex Community Federal Credit Union	O16-1	Support
O17	Till, Justin	Private Citizen	O17-1	Support
O18	Till, Jarred	Private Citizen	O18-1	Support
O19	DeFranco, Tino	Best Made Designs	O19-1	Support
O20	Brown, Gene	Best Made Designs	O20-1	Support
O21	Garcia, Connie	Best Made Designs	O21-1	Support
O22	Caulder, KC	Best Made Designs	O22-1	Support
O23	Shropshire, Catherine	Private Citizen	O23-1	Support
O24	Till, Donna	Private Citizen	O24-1	Support
O25	Till, Lynn	Private Citizen	O25-1	Support
O26	Cobos, Cynthia	Private Citizen	O26-1	Support
O27	Oyerbides, Patricia	Ward County	O27-1	Support
O28	Hanna, Larry J.	Ward County Commissioner, Precinct 2	O28-1	Support
O29	Walker, Paula	Monahans Main Street Association	O29-1	Support
O30	Hunt, Todd	First National Bank	O30-1	Support
O31	Almanza, Rosie	First National Bank	O31-1	Support
O32	Fredericks, Jim	First National Bank	O32-1	Support
O33	Johnson, Sheran	West Texas State Bank	O33-1	Support
O34	Wells, Robert	West Texas State Bank	O34-1	Support
O35	Heslin, Frank	West Texas State Bank	O35-1	Support
O36	Richardson, Keith	Monahans-Wickett-Pyote Independent School District	O36-1	Support
O37	Cutbirth, David	Monahans Office of the Mayor	O37-1	Support
O38	Garica, Mary	City of Monahans	O38-1	Support
O39	Wilson, Jeppie S	City of Monahans	O39-1	Support
O40	Benad, Ken	City of Monahans	O40-1	Support
O41	Ward, Ted	City of Monahans	O41-1	Support
O42	Hawkins, Richard	City of Monahans	O42-1	Support
O43	Mills, David	City of Monahans	O43-1	Support
O44	Marquez, Lorena	City of Monahans	O44-1	Support
O45	Haynes, Morse	Monahans Economic Development Corporation	O45-1 O45-2 ³	Support Support
O46	Williams, Michael	Commissioner, Texas Railroad	O46-1	Support
O47	Wright, Ricky	U.S. Representative Mike Conaway	O47-1	Support
O48	Perkins, Denise	Texas State Senator Kel Seliger	O48-1	Support
O49	George, Mike	Odessa Chamber of Commerce	O49-1	Support
O50	Heard, Beatrice	Private Citizen	O50-1	Support
O51	Mayberry, Michelle	Private Citizen	O51-1	Support
O52	Sparkman, Jessica	Private Citizen	O52-1	Support
O53	Walden, Steven –	FutureGen Texas Team	O53-1	None
230	Walden Consulting		O53-2	Geology & Sequestration Site

Table 13-7. Commentors, Comment Numbers and Resource Areas 1,2

Commentor #	Name	Affiliation / Organization	Comment #	Resource Area
			O53-3	Site Description
			O53-4	Surface Water
			O53-5	Biological
			O53-6	Geology & Sequestration Site
			O53-7	None
			O53-8	Geology & Sequestration Site, Carbon Capture & Storage
			O53-9	Geology & Sequestration Site
			O53-10	Surface Water
			O53-11	Geology & Sequestration Site
			O53-12	Proposed Action, Surface Water
			O53-13	Air
			O53-14	Air
			O53-15	Air
			O53-16	Geology & Sequestration Site
			O53-17	None
			O53-18	Geology & Sequestration Site, Carbon Capture & Storage
			O53-19	Site Description
			O53-20	Air
			O53-21	Meteorology
			O53-22	Meteorology
			O53-23	Geology & Sequestration Site
			O53-24	Geology & Sequestration Site
			O53-25	Carbon Capture & Storag
			O53-26	Wetlands
			O53-27	Meteorology
			O53-28	Site Description
			O53-29	Site Description, Risk Assessment
O54	Swager, Ronald – Patrick Engineering	FutureGen Illinois Team	O54-1	Climatology
O55	Read, Bill	City of Coahoma	O55-1	Support
O56	Sivalls, C. Richard	Sivalls, Inc.	O56-1	Support
O57	McCall, Peggy	Raymond James Financial Services, Inc.	O57-1	Support
O58	Neighbors, Phil	San Angelo Chamber of Commerce	O58-1	Support
O59	Williams, Gregory D.	Odessa College	O59-1	Support
		Samaritan Counseling Center of	O60-1	Support
O60	Jones, Margaret T.	West Texas, Inc.	O60-2	Community Services
O61	Burkholder, Mike A.	Pecos Economic Development Corp.	O61-1	Support
O62	Sollis, Wendell	Ector County Independent School District	O62-1	Support
O63	Bradley, Hugh	City of Levelland	O63-1	Support
O64	Rodman, Thomas E.	Meteor Crater Friends, Inc.	O64-1	Support
O65	Spears, Bernadine H.	City of Odessa Housing Authority	O65-1	Support
O66	McMinn, Tom	McMinn's Furniture	O66-1	Support
O67	Leck, Bonnie	Office of the County Judge	O67-1	Support
O68	Solla, Gino	Ector County Health Department	O68-1	Support

Table 13-7. Commentors, Comment Numbers and Resource Areas^{1,2}

Commentor #	Name	Affiliation / Organization	Comment #	Resource Area
_			O69-2	Community Services
Texas -	Both		T = 1/4 /	T
T)//	T : E"	B :	TX1-1	Air
TX1	Trainor, Eileen	Private Citizen	TX1-2	Air
			TX1-3	Purpose & Need
TX2	Wilson, Diane	Calhoun County Resource Watch	TX2-1	Air, Purpose & Need, Surface Water
TX3	Sembritzky, David	Private Citizen	TX3-1	Purpose & Need
TX4	Barta Jr., James P.	Texas Department of Transportation	TX4-1	Traffic & Transportation, Regulatory Requirements
			TX5-1	Geology & Sequestration Site, CO ₂ Capture & Storage
			TX5-2	Air
			TX5-3	Air
			TX5-4	Proposed Action
			TX5-5	Monitoring
			TX5-6	None
			TX5-7	Air
TX5	Walden, Steven – Walden Consulting	FutureGen Texas Team	TX5-8	Air, Regulatory Requirements
			TX5-9	Surface Water, Regulatory Requirements
			TX5-10	Surface Water, Regulatory Requirements
			TX5-11	Material & Waste Handling, Regulatory Requirements
			TX5-12	Clarification/Correction
			TX5-13	Air
			TX5-14	Meteorology
TX6	Carrigan, Michael T.	Illinois State Federation of Labor and Congress of Industrial Organizations	TX6-1	Support, Socioeconomics
TV7	Swager, Ronald – Patrick Engineering	FutureGen Illinois Team	TX7-1	Monitoring
TX7			TX7-2	Socioeconomics
	Weber, Thomas W.		TX8-1	Air
TX8		Texas Commission on Environmental Quality	TX8-2	Materials, Waste Handling, Surfacewater, Groundwater
			TX8-3	Floodplains

¹ All comment documents submitted to DOE for the Draft EIS (as shown in Section 5 of this volume) will be included in the Administrative Record for this EIS.

13.5 COMMENT DOCUMENTS AND RESPONSES

Scanned images of the comment documents and DOE's individual responses to the comments are provided as follows.

² Comment documents with more than one comment are given comment numbers (e.g., Commentor G2 comment document contained 14 comments identified as comments G2-1 through G2-14 for this commentor).

³ Oral comments provided at one of the public hearings held in June 2007 for the Draft EIS.

INTENTIONALLY LEFT BLANK

General Table of Comments

G1.	Kentucky Division of Air Quality (Adams, T.L.)	13-19
G2.	U.S. Department of the Interior (Chezik, Michael T.)	13-21
G3.	U.S. Department of Agriculture - Natural Resources Conservation Service	
	(Wickey, Kevin)	13-32
G4.	API (Crookshank, Steven)	
G5.	Environmental Defense – Natural Resources Defense Council (Anderson, A. Scott and	
	Peridas, George)	13-42
G6.	ConocoPhillips (Elm, Kevin L.)	13-51
G7.	Scott, John T.	13-53
G8.	FutureGen Illinois Team (Swager, Ronald – Patrick Engineering)	13-55
G9.	Illinois EPA (Reed, Michael T.)	
G10.	FutureGen Texas Team (Walden, Steven – Walden Consulting)	
G11.	U.S. Environmental Protection Agency (Anne Norton Miller)	

Commentor (Alphabetical)	Commentor #
API (Crookshank, Steven)	G4
ConocoPhilips (Elm, Kevin L.)	G6
Environmental Defense – Natural Resources Defense Council	
(Anderson, A. Scott and Peridas, George)	G5
FutureGen Illinois Team (Swager, Ronald – Patrick Engineering)	G8
FutureGen Texas Team (Walden, Steven – Walden Consulting)	G10
Illinois EPA (Reed, Michael T.)	G9
Kentucky Division of Air Quality (Adams, T.L.)	G1
Scott, John T.	G7
U.S. Department of Agriculture - Natural Resources Conservation Service	
(Wickey, Kevin)	G3
U.S. Department of the Interior (Chezik, Michael T.)	G2
U.S. Environmental Protection Agency (Anne Norton Miller)	G11

INTENTIONALLY LEFT BLANK

G1. Kentucky Division of Air Quality (Adams, T.L.)

From: Adams, Tom (EPPC DEP DAQ) [Tom.Adams@ky.gov]

Sent: Friday, May 25, 2007 2:18 PM
To: FutureGen.EIS@netl.doe.gov
Subject: PSD permitting for an IGCC

The commonwealth of Kentucky has had recent experience on permitting an IGCC unit. During our investigation, several minor concerns were noticed that might not be included in your draft EIS. If possible, we could certainly pass on our observations on an informal basis.

T.L. Adams Ky Div of Air Quality.

November 2007 13-19

#1

G1. Kentucky Division of Air Quality (Adams, T.L.)

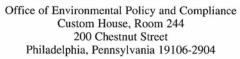
Response to Comment #1:

DOE contacted the Commentor to discuss recent experience of the commonwealth of Kentucky with regards to permitting an IGCC unit. It was determined that DOE would coordinate with the Kentucky Division of Air Quality during the site characterization and permitting phase.

SINCH 3. 188

United States Department of the Interior

OFFICE OF THE SECRETARY





IN REPLY REFER TO:

July 11, 2007

ER 07/465

Mr. Mark L. McKoy, NEPA Document Manager U.S. Department of Energy National Energy Technology Laboratory P.O. Box 880, Morgantown, West Virginia 26507–0880

Attn: FutureGen Project EIS (DOE/EIS-0394D)

Dear Mr. McKoy:

The Department of the Interior (Department) has reviewed the May 2007 Draft Environmental Impact Statement (DEIS) for the FutureGen Project. The EIS provides information about the potential environmental impacts of the U.S. Department of Energy's (DOE's) proposal to provide federal funding to the FutureGen Alliance, Inc. (Alliance) for the FutureGen Project. The project would include the planning, design, construction, and operation by the Alliance of a coal-fueled electric power and hydrogen gas production plant integrated with carbon dioxide (CO2) capture and geologic sequestration of the captured gas. Four sites have been identified as reasonable alternatives and are considered in the EIS: (1) Mattoon, Illinois; (2) Tuscola, Illinois; (3) Jewett, Texas; and (4) Odessa, Texas. The Department offers the following comments and recommendations for your consideration.

GENERAL COMMENTS

The DEIS is well written and provides a detailed evaluation of the four alternative sites and the environmental consequences of the proposed action. While we do not specifically recommend the selection of any particular site, we do recommend that full consideration be given to the site that would result in the least environmental damage. Where appropriate, DOE should require implementation of the possible mitigation measures discussed in the DEIS to avoid, minimize, and offset environmental harm.

Air Quality

Mattoon and Tuscola, Illinois, Sites

According to information in the DEIS, the air emissions from the FutureGen power plant will be extremely minimal during normal operations compared to the existing background concentrations of various pollutants. The power plant's emissions will be well below screening

#1

Mr. Mark L. McKoy

2

concentrations developed by the U.S. Environmental Protection Agency (USEPA) for vegetation. While screening concentration data were not provided for animal species, the DEIS indicates that the maximum air emissions when added to the ambient background concentrations are below USEPA's secondary National Ambient Air Quality Standards which are developed to protect against harm to animals. Based on this information, it is unlikely that the air emissions from the proposed facility as a result of both construction and operation will have any significant, adverse impacts to fish and wildlife resources in the project vicinity. The proposed project will require obtaining various air quality permits from the Illinois EPA and/or the USEPA. The U.S. Fish and Wildlife Service (FWS) will provide further technical assistance to those agencies during their review process when requested.

Surface Water

Mattoon, Illinois, Site

The DEIS indicates that no surface water resources occur on the power plant and sequestration site. However, surface water from the site drains primarily into the Kaskaskia River and Lake Shelbyville, and to a minor degree into the Little Wabash River. Additionally, utility construction will cross several tributary creeks that eventually flow into the Embarras River. These river systems are important to fish and wildlife resources in the region and within the state. Additionally, Lake Shelbyville is known to be an important stopover for migrating waterfowl and shorebirds. To minimize impacts to these and other surface waters, we recommend the DOE require stringent stormwater control measures and best management practices to ensure surface water resources, and the species that depend upon them, are protected from harm. Additionally, we recommend that all utility corridor construction utilize directional drilling for stream crossings in order to minimize impacts to water quality. Finally, hydrostatic test water should only be obtained from bodies of water with sufficient volume and flow to supply the required volumes without significantly affecting downstream flow.

Tuscola, Illinois, Site

The DEIS indicates that no surface water resources occur on either the power plant or sequestration sites. Surface water from the power plant site and most of the utility corridors ultimately drain into the Embarras River. Surface water from the sequestration site, the proposed process water line corridor, and the proposed injection line corridor drains into the Kaskaskia River. As noted above, these river systems are important to fish and wildlife resources in the region and within the state. The recommended mitigation measures identified above for the Mattoon Site are also applicable to this location.

Wetlands and Floodplains

Mattoon, Illinois, Site

#3

#4

#2

November 2007

13-22

Mr. Mark L. McKoy

3

According to information in the DEIS, up to 29.25 acres of wetlands could be impacted as a result of the proposed project at this site, primarily as a result of utilities construction. These wetlands are primarily identified as forested wetlands. A large forested wetland is located near the sequestration site but not within the Region of Influence for the project; therefore, this area is not anticipated to be impacted. Wetlands serve valuable functions, including providing habitat to numerous species of migratory birds. We recommend impacts to wetland resources be avoided and minimized to the greatest extent practical. A mitigation plan should be developed to fully compensate for any unavoidable wetland impacts. The FWS will provide technical assistance to the U.S. Army Corps of Engineers and the project proponent in development of a plan to fully offset project impacts to wetlands should wetland impacts be unavoidable.

Tuscola, Illinois, Site

The DEIS does not fully identify the maximum amount of wetlands that may be impacted by construction at the Tuscola site. This is because the acreage depends upon future corridor construction. However, the DEIS does indicate that approximately 4.3 acres of wetlands could be impacted, including 2.0 acres of forested wetland. As stated above, wetlands serve valuable functions, including providing habitat to numerous species of migratory birds. Impacts to these resources should be avoided and minimized and a mitigation plan developed to fully offset any unavoidable adverse impacts.

All Sites

Section C.2 of Appendix C of the EIS provides brief descriptions of the Executive Orders with which the FutureGen project must comply, including Executive Order 11990, "Protection of Wetlands." This EO is also mentioned in sections 4.8, 5.8, 6.8, and 7.8, which discuss wetlands and floodplains that may be affected by the construction and operation of the proposed power plant and sequestration site and related corridors for the Mattoon, Tuscola, Jewett, and Odessa sites, respectively. The EO requires federal agencies to avoid short and long term impacts to wetlands if a practical alternative exists. The EO applies to all wetlands, not just those considered jurisdictional under Federal or state statutes. However, the discussions of wetland impacts provided in sections 4.8, 5.8, 6.8, and 7.8 appear to deal almost exclusively with jurisdictional wetlands. We recommend that these sections in the Final EIS be revised to clearly indicate that the EO applies to all wetlands. Each section should also be revised to include discussion of any non-jurisdictional wetlands that could potentially be impacted and whether there are practicable alternatives to avoid such impacts.

Biological Resources

Mattoon and Tuscola, Illinois, Sites

The FWS was initially involved in pre-screening of the sites proposed for consideration in

November 2007 13-23

#6

#5

#7

Mr. Mark L. McKoy

4

proposed for the plant site. This pre-screening did not consider the potential impacts associated with utility construction as that information was not provided at that time. Additionally, the information provided in 2006 did not identify that the sequestration site in the Tuscola area would be located some distance from the proposed plant site.

However, as identified in FWS letters dated April 14, 2006, the endangered Indiana bat (*Myotis sodalis*) is the only federally listed species which potentially could occur in the vicinity of either project site (see Appendix A of EIS). While construction at either plant site is not likely to affect this species, the utility construction proposed is likely to impacted forested habitat that may be utilized by this species. The DEIS (page 4.9-6) identifies that construction outside the Indiana bat breeding season would not likely affect the Indiana bat. The breeding season identified in the DEIS is April 1 to September 15. The breeding season (e.g., maternity season) in Illinois is considered to occur from April 1 to September 30. In general, the FWS would concur that tree clearing activities occurring outside of this timeframe are not likely to impact the Indiana bat. Should it be necessary to clear trees during this timeframe, a mist net survey may be required. We recommend contacting the FWS's Marion, Illinois, Ecological Services Office for additional information and guidance prior to initiating any survey activities.

The discussion of Biological Resources did not include any discussion of migratory birds within the project area or Region of Influence for either the Mattoon or Tuscola Sites. While habitat for migratory birds is sparse within the plant sequestration sites, various types of habitats for these species occur within the proposed locations of the utilities (e.g., wetlands, forest, riparian corridors). As such, nesting migratory birds may be impacted as a result of land clearing activities. The Migratory Bird Treaty Act prohibits take of any migratory bird without authorization from the FWS. Birds protected under the Act include all birds with the exception of non-migratory upland game birds (e.g., quail, grouse, pheasant, turkey, etc.) and non-native birds (e.g., European starlings, pigeons, English house sparrows, etc.).

Further, Executive Order (EO) 13186, "Responsibilities of Federal Agencies to Protect Migratory Birds," defines the responsibility of federal agencies to protect migratory birds and their habitats. The intent of the EO is to strengthen migratory bird conservation by identifying and implementing strategies that promote conservation and minimize the take of migratory birds through consideration in land use decisions and collaboration with the FWS. The EO requires federal agencies to ensure that the environmental analyses of their actions evaluate the effects of such actions and agency plans on migratory birds, with emphasis on species of concern.

The Final EIS should include discussion of migratory birds utilizing the area and various measures to be implemented to minimize impacts. We recommend land clearing activities be avoided during the peak nesting season in order to ensure migratory birds are not killed. In the project area, the nesting season would be generally from April 1 to July 31. Some raptor species are known to nest earlier in the year. Surveys for raptor nests are recommended, and this information should be utilized to help determine the construction corridor for utilities.

November 2007

#8

13-24

Mr. Mark L. McKoy

5

#8

Some species of migratory birds are further protected by the Bald and Golden Eagle Protection Act and the Endangered Species Act of 1973, as amended. However, bird species protected by these regulations are not known to occur within these two project sites or the Region of Influence associated with the project.

SPECIFIC COMMENTS

Chapter 3: Summary of Environmental Consequences, Section 3.1.9, pages 3-12 and 3-13

#9

<u>1st paragraph</u>: The DEIS states that "Federal and state agencies were contacted to determine the potential for threatened and endangered species to occur within the proposed construction areas at all four sites." It may be worthwhile to include a sentence at the end of this paragraph in the Final EIS informing the reader that copies of the agency letters providing information on threatened and endangered species are included in Appendix A of the EIS.

#10

4th paragraph: The DEIS incorrectly refers to the eastern sand darter as a federally listed species. This species is a state-listed threatened species in Illinois but it is not a Federal endangered, threatened, or candidate species.

2nd, 3rd, 4th, and 5th paragraphs: The Final EIS should provide references and further discussion to support the following statements in these paragraphs:

"There are no unique or rare aquatic or terrestrial habitats present at any of the alternative sites or corridors. Therefore, no direct impacts to these resources are expected." (2nd paragraph)

#11

"...the potential for resident wildlife populations at these sites is low. Therefore, impacts related to the displacement of wildlife communities for these sites would be minimal. The Jewett and Odessa sites provide a greater opportunity for wildlife to be present due to the lack of current intrusive human activities. As a result, resident wildlife populations within the areas to be used by the FutureGen Project would be lost or permanently displaced. Displaced wildlife would likely relocate to similar adjacent habitats that are prevalent in the respective regions of the Jewett and Odessa sites." (3rd paragraph)

"Aquatic habitats and species may be lost through construction; however, this impact would be minimal as none of these features is known to contain any habitat or species that are not plentiful in this area of Texas." (4th paragraph)

"Although considered unlikely, if listed species were to occur within construction areas, they could be directly impacted through temporary loss of habitat or through casualties." (5th paragraph)

Chapter 4- section 4.21 References- 4.4 Geology, page 4.21-3

Mr. Mark L. McKoy

6

Bookmarks for the following references have changed and need to be updated in the report:

Illinois State Geological Survey (ISGS), 1995a, Earthquake Occurrence in Illinois. Accessed October 5, 2006 at http://www.isgs.uiuc.edu/earthquakes/Articles/qk-fct-occur.pdf (last updated November 30, 1999).

ISGS, 1995b, Damaging Earthquakes in Illinois. Accessed October 5, 2006 at http://www.isgs.uiuc.edu/earthquakes/Articles/qk-fct-damag.pdf (last updated November 30, 1999).

Chapter 5-section 5.21 References- 5.4 Geology, page 5.21-3

Bookmarks for the following references have changed and need to be updated in the report:

Illinois State Geological Survey (ISGS), 1968, Geology and Oil Production in the Tuscola Area, Illinois. Illinois State Geological Survey Circular 424. Accessed October 5, 2006 at http://www.isgs.uiuc.edu/oilgas/Circulars/ Cir424 Geology and Oil Production in the Tusc ola Area Illinois.pdf (last updated January 13, 2005).

#13

#12

ISGS, 1995a, Earthquake Occurrence in Illinois. Accessed October 5, 2006 at http://www.isgs.uiuc.edu/earthquakes/Articles/qk-fct-occur.pdf (last updated November 30, 1999).

ISGS, 1995b, Damaging Earthquakes in Illinois. Accessed October 5, 2006 at http://www.isgs.uiuc.edu/earthquakes/Articles/qk-fct-damag.pdf (last updated November 30, 1999).

Chapter 6-section 6.21 References-6.4 Geology, page 6.21-3

The bookmark for the following reference has changed and needs to be updated in the report:

#14 Illinois State Geological Survey (ISGS), 1995, Damaging Earthquakes in Illinois. Accessed October 5, 2006 at http://www.isgs.uiuc.edu/earthquakes/Articles/qk-fct-damag.pdf (last updated November 30, 1999).

The Department has a continuing interest in working with DOE to ensure that project impacts to resources of concern to the Department are adequately addressed. For matters related to fish and wildlife resources and federally listed threatened and endangered species, please continue to coordinate with the appropriate FWS field office.

Mr. Mark L. McKoy

7

Sincerely,

Michael T. Chezik

Regional Environmental Officer

cc:

L. MacLean, FWS, Fort Snelling, MN

J. Devine, GS, Reston, VA

U.S. Department of the Interior (Chezik, Michael T.) **G2.** Response to Comment #1: DOE will consider whether the proposed project at each of the proposed sites would present such potential environmental impacts or such risks of harm that DOE would not want to fund the project at that particular site. Assuming the FutureGen Alliance selects a host site from among more than one site approved by DOE, it is expected that the Alliance will apply a full range of business considerations, including environmental considerations raised in this EIS, in the site selection process. The Alliance is expected to review this EIS and to use the contents of this EIS, including comments submitted, in their planning and design efforts. DOE will consider whether to impose specific requirements, such as a mitigation plan (in the Record of Decision) for the project. Response to Comment #2: Comment noted and will be included in the Administrative Record of the EIS. Response to Comment #3: The FutureGen Project would implement best management practices to reduce potential impacts, as expressed in these comments. Also, in the Record of Decision, DOE may require the Alliance to make commitments to complete specific actions (such as mitigation for specific impacts) as a condition to receive government funding. Response to Comment #4: The FutureGen Project will implement best management practices to reduce potential impacts, as expressed in these comments. Also, in the Record of Decision, DOE may require the Alliance to make commitments to complete specific actions (such as mitigation for specific impacts) as a condition to receive government funding. **Response to Comment #5:** The FutureGen Project will implement best management practices to reduce potential impacts, as expressed in these comments. Also, in the Record of Decision, DOE may require the Alliance to make commitments to complete specific actions (such as mitigation for specific impacts) as a condition to receive government funding. Response to Comment #6: The FutureGen Project will implement best management practices to reduce potential impacts, as expressed in these comments. Also, in the Record of Decision, DOE may require the Alliance to make commitments to complete

November 2007 13-28

receive government funding.

specific actions (such as mitigation for specific impacts) as a condition to

Response to Comment #7:

Text has been added in Sections 4.8.2.1; 5.8.2.1; 6.8.2.1; and 7.8.2.1 to address Executive Order 11990, which requires federal agencies to avoid short and long term impacts to wetlands (including isolated wetlands) if no practicable alternative exists. Regarding site specific discussions of non-jurisdictional wetlands, the Illinois sites do consider non-jurisdictional wetlands as indicated by the following statements in Sections 4.8.2.1 and 5.8.2.1: "IDNR has the authority to regulate wetlands under the Interagency Wetland Policy Act of 1989 (IWPA) for projects that receive funding or technical assistance from the state. The IWPA defines federal money that passes through a state agency as state funding. Isolated, farmed and U.S. Army Corps of Engineers (USACE) jurisdictional wetlands are state jurisdictional wetlands under the IWPA." The wetland delineations conducted for the Illinois sites included non-jurisdictional wetlands as indicated by the following text in Section 4.8.2.1: "Based on the IDNR site survey and a review of available resources, several wetland areas subject to Section 404 and IWPA jurisdiction exist..."

Regarding the Texas sites, a formal wetland delineation has not been conducted to determine 404 jurisdiction; therefore, the text in Sections 6.8.2.1, and 7.8.2.1 has been revised to eliminate emphasis on jurisdictional wetlands as no official 404 determination has been made. Regarding practicable alternatives to avoid wetland impacts, the reader is referred to the Mitigation and Best Management Practices Section where these measures are discussed. Text has been added in Sections 4.8.3.1; 5.8.3.1; 6.8.3.1; and 7.8.3.1 under Construction Impacts, "Tables 3-13 and 3-14 in Section 3.4 provide potential mitigation measures and best management practices to avoid, minimize, and offset impacts to wetlands."

Additionally, after site selection, non-jurisdictional wetlands will be identified and mapped in Texas if one of the Texas sites is selected. Wetlands in Illinois have already been delineated and mapped as discussed in Sections 4.8.2.1 and 5.8.2.1. Appropriate mitigation and alternatives to avoid such wetlands can be addressed at that time. Development of the EIS has not revealed quantities of non-jurisdictional wetlands that would materially affect the selection of a site for the FutureGen Project or the DOE decision(s) that might be published in a Record of Decision.

Response to Comment #8:

The text has been revised in Section 4.9.3.1 to accurately reflect April 1 to September 30 breeding season for the endangered Indiana Bat.

Text regarding migratory birds has been added to Sections 4.9.2.4; 5.9.2.4; 6.9.2.4; and 7.9.2.4 under "Other Protected Species." For example, for Mattoon the following text has been added, "Coordination with the USFWS and IDNR did not identify any migratory bird populations that could be affected by the project. However, habitat (i.e., wetlands, forests, riparian corridors) for these populations is present. Therefore, a likelihood exists that migratory birds could use habitat within the areas as stopovers during migration".

Discussion of impacts to these populations was also added to Sections 4.9.3.1; 5.9.3.1; 6.9.3.1; and 7.9.3.1. For example, for Mattoon the following text has been added under Utility Corridors, "Construction of the utility corridors could result in temporary impacts to aquatic habitat utilized by migratory birds. Clearing of forests to accommodate utilities would result in a permanent loss of forested terrestrial habitat utilized by migratory birds. This permanent loss of forested habitat would have a minimal effect on migratory bird species as comparable habitat is available in the overall region. If land clearing were to occur during the nesting season, individual bird species could be lost." Regarding timing of land clearing activities, the following has been added to Table 3-14, "Land clearing activities would be avoided during the peak nesting season (April 1 to July 31) in order to avoid impacts to migratory birds. Additionally, surveys for raptors would be conducted if determined necessary."

Response to Comment #9:

Text was revised as follows: "Federal and state agencies were contacted to determine the potential for threatened and endangered species to occur within the proposed construction areas at all four sites (correspondence is provided in Appendix A)."

Response to Comment #10:

Text was revised to read, "...the state listed Eastern sand darter...."

Response to Comment #11:

These statements highlight conclusions made during the analysis of each specific site in Chapters 4 to 7. The following sentences have been clarified and refer the reader to the appropriate section in the document for further reference: "There are no known unique or rare aquatic terrestrial habitats present at any of the alternative sites or corridors. Therefore, no direct impacts to these resources are expected (see Sections 4.9, 5.9, 6.9, 7.9 and Appendix A)." "...the potential for resident wildlife populations at these sites is low (see Sections 4.9 and 5.9)." "The Jewett and Odessa sites provide a greater opportunity for wildlife to be present due to the lack of current intrusive human activities (see Sections 6.9 and 7.9)." "Aquatic habitats and species may be lost through construction....none of these features is known to contain any habitat or species that are not plentiful in this area of Texas (see Section 6.9)." "If listed species were discovered to occur within construction areas...."

Response to Comment #12:

Text was revised for the bookmark for Earthquake Occurrence in Illinois to -- http://www.isgs.uiuc.edu/research/earthquake-hazards/pdf-files/qk-fct-occur.pdf. Text was revised for the bookmark for Damaging Earthquakes in Illinois to -- http://crystal.isgs.uiuc.edu/research/earthquake-hazards/pdf-files/qk-fct-damag.pdf (Both accessed July 18, 2007).

Response to Comment #13: Text was revised for the bookmark for Geology and Oil Production in the

Tuscola Area to -- http://www.isgs.uiuc.edu/sections/oil-

gas/Circulars/Cir424_Geology_and_Oil_Production_in_the_Tuscola_Area_Illi nois.pdf. Text was revised for the bookmark for Earthquake Occurrence in Illinois to -- http://www.isgs.uiuc.edu/research/earthquake-hazards/pdf-files/qk-fct-occur.pdf Text was revised for bookmark for Damaging Earthquakes in Illinois to -- http://crystal.isgs.uiuc.edu/research/earthquake-hazards/pdf-

files/qk-fct-damag.pdf (All accessed July 18, 2007).

Response to Comment #14:Text was revised for the bookmark for Damaging Earthquakes in Illinois to -- http://crystal.isgs.uiuc.edu/research/earthquake-hazards/pdf-files/qk-fct-

damag.pdf (Accessed July 18, 2007).

G3. U.S. Department of Agriculture - Natural Resources Conservation Service (Wickey, Kevin) United States Department of Agriculture



Natural Resources Conservation Service 75 High Street, Room 301 Morgantown, WV 26505 (304) 284-7540 (Phone) (304) 284-4839 (Fax)

July 10, 2007

Mark L. McKoy National Energy Technology Laboratory P. O. Box 880, MS N03 Morgantown, WV 26507-0880

SUBJECT: ECS – Review of Draft Environmental Impact Statement. NRCS Environmental Document Number 3329.

Dear Mr. McKoy:

The Draft Environmental Impact Statement prepared by the U. S. Department of Energy for the proposed FutureGen Project has been received.

The Natural Resources Conservation Service has no comments at this time. Thank you for the opportunity to review this document.

Sincerely,

KEVIN WICKEY State Conservationist

cc: Diane E. Gelburd, Director, Ecological Sciences Division, NRCS, Washington, DC Ron Wigal, Acting Environmental Specialist, NRCS, Morgantown, WV

Helping People Help the Land

An Equal Opportunity Provider and Employer

#1

G3. U.S. Department of Agriculture - Natural Resources Conservation Service (Wickey, Kevin)

Response to Comment #1:

Comment noted and will be included in the Administrative Record of the EIS.

G4. API (Crookshank, Steven)



Steven Crookshank

Senior Economis Policy Analysis

1220 L Street, NW
Washington, DC 20005-4070
USA
Telephone 202-682-8542
Fax 202-682-8408
Email crookshanks@api.org

July16, 2007

Mark McKoy, Document Manager U.S. Department of Energy National Energy Technology Laboratory 3610 Collins Ferry Road P.O. Box 880 Morgantown, WV 26507-0880

Re: "EIS No. 20070213, Draft EIS, DOE, 00, FutureGen Project, Federal Register Vol. 72, No. 105, Friday, June 1, 2007.

To Whom It May Concern:

The American Petroleum Institute (API) appreciates the opportunity to comment on the Department of Energy's (DOE) FutureGen draft Environmental Impact Statement. API is a nationwide, not-for-profit trade association representing nearly 400 member companies engaged in all aspects of the oil and gas industry, including exploration and production, transportation, refining, distribution and marketing. API's member companies are interested in - and in some cases actively pursuing or participating in - carbon capture and storage projects. Given that the final EIS could set precedents for reviews of future projects, API and its members have a strong interest in the DEIS. We offer the following comments on the Draft Environmental Impact Statement (DEIS).

OVERALL COMMENTS

The methodology used in and conclusions resulting from the risk assessment are sound. The methodology described in the Risk Assessment Report effectively and appropriately builds upon the best existing information and state-of-knowledge, uses the best available results from ongoing and recent research, and was subjected to review by a diverse group of qualified experts. The report offers a balanced representation of both the nature of the risks posed and the magnitude of impacts should leaks or other upsets occur, demonstrating that in the "grand scheme," the risks corresponding to CO₂ capture and storage associated with the FutureGen project are small and quite manageable.

However, many aspects of the risk assessment were based on uncertain information or data that are not yet readily available. Because of this, a conservative, cautious approach was taken in the assumptions feeding into the assessment, inevitably leading to estimates of greater impacts/risks than will most likely be the case. Data gathered over the course of the FutureGen project will serve to reduce this uncertainty. Consequently, it will likely be prudent to re-assess some of the risks and impacts as these data become available.

Moreover, since the EIS process under the National Environmental Policy Act (NEPA) requires that all potential impacts and risks be examined, it is somewhat difficult to prioritize risks and impacts in the

An equal opportunity employer

#1

#2

#2

#3

#4

G4. API (Crookshank, Steven)

Risk Assessment Report and the EIS. In addition, it can be difficult to evaluate these risks and impacts in an appropriate context. We recommend that greater efforts be deployed to communicate more clearly the most significant risks to be posed by the FutureGen project, along with the characterization of the uncertainties and the continuing need for data as the Project proceeds to reduce these uncertainties. In addition, we recommend that future risk assessments more comprehensively discuss actions to be taken to minimize and mitigate these risks and impacts, and to put these risks and impacts into proper context relative to other fossil fuel-derived energy sources, and, in particular, the risks posed by potential global climate change.

SPECIFIC COMMENTS

Our specific comments focus more on context and perspective, rather than the methodology and/or conclusions of the risk assessment and EIS. Our specific comments address actions and revisions that would further clarify and put into context the various risks associated with the FutureGen project. As such, we recommend including in the report, at a minimum, a qualitative discussion of how the various risks associated with CO₂ capture and storage compare with each other, and how these risks compare with those from alternative methods for power generation. Moreover, and importantly, the risks associated with the FutureGen project need to be compared to the risks and impacts of global climate change -- the larger risk that the FutureGen project is intended to address.

Moreover, this context must include a clear characterization of the actions to be taken to minimize risks, and to mitigate impacts if necessary. This context will be critical in providing the public with accurate, transparent, and understandable information associated with the risks associated with the FutureGen project and the technologies and processes to be considered as part of the project.

Our comments are summarized in the paragraphs below.

Most significant conclusion: The largest risks are associated with upsets and/or malfunctions of surface equipment, not leakage of sequestered CO₂ from subsurface formations. By far the largest risks identified in the EIS and the Risk Assessment Report are those associated with accidental releases resulting from pipeline ruptures or punctures and injection wellhead leaks, not slow leaks from the subsurface of sequestered gases through wells, faults, or caprock. In other words, the largest risks are related to surface facility operations prior to injection. These are characteristic of risks common to normal industrial operations, such as gas processing plants, that are routinely monitored, managed, minimized, and mitigated. Moreover, it is important to note that the likelihood of a pipeline rupture happening was characterized, depending on location, as either "unlikely" (one occurrence in 100 to 10,000 years) or "extremely unlikely" (one occurrence in 10,000 to 1 million years). Similarly, the likelihood of a puncture happening was characterized, again depending on location, as either "likely" (≥1 occurrence in 100 years) or "extremely unlikely" (one or more occurrences in 10,000 to 1 million years).

In addition, an important set of analog data presented in the Risk Assessment Report (Section 5.2) shows that the CO₂ flux from natural accumulation and industrial operations (CO₂ EOR) are all: (1) within the range of natural soil respiration of CO₂ from plant decay and other near-surface phenomena; and, (2) up to three orders of magnitude lower than CO₂ releases from natural volcanic, hydrothermal and metamorphic settings.

Another significant conclusion: The largest risks are associated with exposure to H_2S , not CO_2 . Another important conclusion of the Risk Assessment Report is that the largest risks to human health are associated with exposure to H_2S , not CO_2 . Again, these risks relate to releases from pipeline ruptures or punctures, from wellhead failure, or from catastrophic accidents primarily related to terrorism or sabotage (which cannot be predicted). (See Table S-12 in the Summary of the EIS.) None of the sites had irreversible or life-threatening effects associated with CO_2 .

2

November 2007 13-35

#5

#6

#6

G4. API (Crookshank, Steven)

Moreover, it is useful to note that the post-injection, subsurface impact of CO₂/H₂S leakage would diminish once the injected gas is in the reservoir, due to H₂S, mineral, and solubility interactions.

Also, it is important to note that these risks were based on the maximum allowable H_2S concentration (100 ppm), not necessarily what will actually be the concentration in the gas stream to be sequestered. This 100 ppm limit is normally defined as the maximum concentration allowed in CO_2 gas streams input into CO_2 pipelines.

Finally, although potential health effects noted due to H₂S exposure are noted, they are generally minimal (except for catastrophic accidents, primarily related to terrorism or sabotage), relating to mild, transient health effects. Life threatening effects of H₂S exposure are generally associated with exposures over long periods of time, which were not the impacts of concern here. Finally, exposure to H₂S can be easily detected, and thus managed and avoided.

Based on the fact that the largest risks are associated with H₂S exposure resulting from releases from surface facilities, on p. S-58 of the Summary of the EIS it is noted that:

"Given the results of these screening level assessments, the Alliance would undertake design modifications and employ engineering controls to reduce potential risk and associated consequences..."

Based on this conclusion, it may be useful to reassess these risks and update their characterization after the implementation of such design modifications and engineering controls, and make these results public as they become available.

One result of the FutureGen project is reduction of uncertainties associated with such CO₂ capture and storage. Under the National Environmental Policy Act (NEPA), federal agencies must disclose, as part of preparing an EIS, incomplete, unavailable, or uncertain information used in the EIS preparation process. Therefore, in this EIS, much attention was appropriately given to the uncertainties associated with this "first-of-a-kind" project. These uncertainties were characterized in Section 6.3 in the Risk Assessment Report, and in Section S.8.1 in the Summary of the EIS. Given these uncertainties, in many cases, ranges of possible impacts were determined, with particular emphasis on the consideration of upper bounds for estimating potential impacts. This will inevitably lead to estimates of greater impacts/risks than will most likely be the case.

Therefore, it is important to note that the FutureGen project itself, at least in part, is intended to acquire and disseminate information to reduce many of these uncertainties. This point should be emphasized more in the EIS. Moreover, over the course of the more detailed site characterizations and project design stages, we recommend that certain impacts be reassessed, and presented to the public, based on the more up-to-date information acquired during the course of the project.

Risks of the FutureGen project should be compared to risks from global climate change and to other energy supply alternatives. While, as documented in the Risk Assessment Report and the EIS, the FutureGen project poses some, albeit small, risks, the purpose of the project is, in fact, to address the problem of global climate change, a significantly larger environmental risk. Moreover, the technologies to be demonstrated as part of the FutureGen project will, collectively, result in environmental impacts that are substantially less than most other fossil fuel alternatives. This context should not be lost, and appropriately be noted, in the overall EIS. Although such comparison will necessarily be qualitative because the FutureGen project is one project in the context of global climate change, this context is important to illustrate the benefits of such technologies in the longer term to reduce CO₂ emissions to the atmosphere.

More attention should be given to the various actions likely to be pursued to ensure risks are minimized or mitigated. The Risk Assessment Report and the EIS concludes that the inherent risks associated with storing CO₂ in rigorously selected geological formations will be minimal, and that the greatest risks are associated with surface equipment operations where risks can be minimized with

November 2007 13-36

#8

#9

3

#10

G4. API (Crookshank, Steven)

appropriate engineering designs, attentive operations, and where impacts can be mitigated if leakage does occur.

A series of actions are central to preventing and correcting sustained leakage of CO_2 from geological formations, namely -- rigorous site selection, assured well integrity, long-term modeling of the CO_2 plume, monitoring of the injected CO_2 (including early identification of leakage), and prompt remediation actions should significant CO_2 leakage occur. These actions, appropriately pursued, can substantially reduce the risks associated with CO_2 capture and storage projects. Moreover, and perhaps most importantly, the largest impacts identified in the EIS can, in most cases, be easily and quickly mitigated.

This point needs to be made as part of the EIS, and, importantly, in communicating the results to various stakeholders and the general public.

The methodology used in the Risk Assessment Report should be better documented. Increased emphasis should be given to documenting the methodology (protocol) used for conducting the risk assessment. The Risk Assessment Report notes that the methodology followed is similar to the approach used by Australia's CO2CRC. API's understands that Australia's CO2CRC employed the URS RISQUE approach, which was developed for civil engineering projects (particularly for assessing the risks of dams). It would be valuable to document how the risk assessment methodology has been modified for the FutureGen assessment.

We appreciate the opportunity to comment on this draft Environmental Impact Statement. If you have any questions or need additional information, please contact me at 202-682-8542.

Sincerely.

Steven L Crookshank

ver L Carolishank

4

Response to Comment #1:

DOE expects the data and lessons-learned from the sequestration part of the project, especially from the monitoring of the sequestration, will be subjected to extensive review and analysis, with reports being made available to the public. As a research and development project, risks and potential impacts are expected to be reviewed and reassessed, if appropriate, as the project progresses.

Response to Comment #2:

DOE believes that this EIS does communicate clearly the most significant risks that could be posed by the FutureGen Project, as well as the assumptions and uncertainties involved in the assessment of risks. Furthermore, DOE has made available the Risk Assessment Report upon which the risks presented in the EIS are based. DOE believes that this EIS and the Risk Assessment Report provide the facts to enable the reader to understand the risks and potential impacts in context. DOE has evaluated the most reasonable risk scenarios associated with the Project and has presented these results both in the body of the EIS and also in a more distilled manner within the EIS Summary, Section S.9 (Environmental Consequences), which highlights potential risk areas. DOE believes that the presentation of risks and potential impacts allows both the public and decision-makers to understand the hazards of the project. DOE decision-makers may further consider in the Record of Decision and at subsequent decision points the methods by which risks and impacts could be reduced or mitigated.

The purpose and need for this project is to establish the technical and economic feasibility of co-producing electricity and H_2 from coal, while capturing and sequestering the CO_2 and greatly reducing the emissions of pollutants generated in the process. This purpose and need is entirely consistent with the President's Hydrogen Fuel Initiative and National Climate Change Technology Initiative, and the National Energy Policy (see Section 1.3). Therefore, comparison of FutureGen Project risks with those from alternate methods of power generation (e.g., wind turbines, solar panel arrays, wave power, tidal flow power, etc.) is outside the scope of this EIS. As a research and development platform, FutureGen aims to foster technology improvements at future coal-fueled power plants over the next decade that would reduce pollutants and GHG emissions over the longer term.

DOE recognizes the importance of climate change and intends that FutureGen will demonstrate capture and sequester the greenhouse gas CO_2 as stated in this EIS (see page 1-1). Furthermore, DOE recognizes that, as recently set forth in the report of the Intergovernmental Panel on Climate Change (IPCC, 2007), the issue of climate change is large and complex. There is no need for this EIS to restate the IPCC's analyses or restate their conclusions and recommendations. DOE does believe that the risks associated with the capture and geologic sequestration of CO_2 are less than the risks associated with unabated, ever increasing emissions of greenhouse gases and the consequent impacts. For more information on the risks posed by potential global climate change, please see the reports of the IPCC listed in the Reference section of the Final EIS. FutureGen's contributions to emissions of CO_2 , in the context of global climate change, are discussed in newly added text in Section 3.3.1.2.

Response to Comment #3:

DOE believes that this EIS comprehensively presents the risks associated with possible release scenarios for both pre-injection and post-injection operations, based on conceptual plant design. A qualitative discussion of how risks associated with CO₂ capture and storage compare with each other is presented in the Summary, Section S.9 (Environmental Consequences), which highlights the potential impacts and risks. Comparison of these risks with those from alternative methods of power generation is beyond the scope of this EIS. Furthermore, it is beyond the scope of this EIS to compare the risks associated with the FutureGen Project with the risks and potential impacts of global climate change for the reasons stated in the Response to Comment #2. In general, given the preliminary and somewhat unsettled nature of the predictions regarding global climate change, DOE is not prepared to compare, in a programmatic sense, the potential risks and impacts (both good and bad) associated with CO₂ capture and geologic sequestration versus global climate change. DOE does believe that the risks associated with geologic sequestration of CO₂ are less than the risks associated with unabated, ever increasing, emissions of greenhouse gases from the combustion of fossil fuels, both in the U.S. and world-wide. DOE further believes that widespread and intense public interest in these subjects will drive such assessments and comparisons when data become available from projects like FutureGen.

Response to Comment #4:

DOE expects the project as a whole to help establish the nature of the risks, effective monitoring and mitigation strategies, and cost effective engineering approaches to CO₂ capture from power plants and to geologic sequestration. Furthermore, DOE expects that the site selection effort, planning, engineering, construction practices, operational practices, and monitoring efforts would minimize health and safety risks to the public. Mitigation action plans for various contingencies would be developed based on the detailed site characterization data and the site-specific design work.

Response to Comment #5:

DOE agrees with the comment which reflects a major conclusion in the EIS.

Response to Comment #6:

The findings of the risk assessment for the project are that H_2S and SO_2 gases that could be released from various types of events and accidents would likely create greater risks of harm than releases of CO_2 . Following site selection, the Alliance would complete a detailed site characterization and preliminary designs for all the facilities. DOE would then reassess, as needed, the risks and potential impacts of the proposed project to determine whether they (as perceived at that point in time) would fall within the ranges of impacts expressed in this EIS. The resulting Supplement Analysis would be made available to the public, along with a determination of whether a Supplemental EIS would be required.

Response to Comment #7:

DOE agrees with the idea that the Project would help to reduce uncertainties with CO_2 capture and geologic sequestration by providing an opportunity to gather data and to distribute it to the public. DOE further agrees that the current approach of providing upper bounds for estimating impacts does result in greater impacts/risks than would most likely be the case but has done so in an effort to be conservative and account for design and data uncertainties (discussed in Section 3.2). As stated in previous responses, DOE would reassess potential impacts as more information becomes available during the next phase of the project, and the results would be made available to the public.

Response to Comment #8:

See response to comment G4-2 and G4-3. Along with considering technical feasibility and compliance with the Project's purpose and need, DOE did consider and compare the potential environmental impacts of potential alternative technologies for electric power generation and for CO₂ sequestration, as briefly reported in Section 2.4.7 for alternative technologies dismissed from further consideration.

FutureGen, as a single project, would not emit sufficient CO₂, nor sequester sufficient CO₂, to significantly affect global climate change. FutureGen's relevance to global climate change rests in its significance as a widely deployable prototype of an integrated system of electric power and hydrogen gas generation from fossil fuels with CO₂ capture and permanent CO₂ sequestration. It would provide the design basis, cost basis, and risk information that would enable the electric power industry to begin substantial reductions (more than 85 percent for new power plants) in CO₂ emissions per unit of electricity or hydrogen gas produced. Qualitative discussion of the desire for widespread deployment of this technology, leading to substantial reductions in CO₂ emissions from fossil-fueled power plants, has been added under Cumulative Impacts in Sections 3.3.1.2 and 3.3.1.3. See also the Purpose and Need for Agency Action and the description of the Project provided in Sections 1.3 and 1.4 for brief statements of the intended benefits of the Project. A substantive analysis of the potential reductions in CO₂ emissions from coalfueled power plants would require a number of speculative fundamental assumptions, some of which may or may not occur in the future, especially regarding the timing assumed for events. Rather than engage in unfounded conjecture, DOE believes that it is sufficient to say that deployment of FutureGen-related technologies could reduce CO₂ emissions by at least 85 percent (potentially by more than 90 percent) at new fossil-fueled power plants.

Response to Comment #9:

For the Project as a whole, mitigation measures are discussed in Section S.11, Table S-16; and Section 3.4, Table 3-13; and best management practices in Table 3-14. Additionally, during development and drafting of the Record of Decision, DOE would again consider various actions that either must or should be pursued to help ensure risks are minimized or mitigated. DOE would decide whether a mitigation action plan would be required for this project.

Response to Comment #10:

DOE believes that the Risk Assessment methodology is explained in sufficient detail in the Risk Assessment Report, which was provided on a CD with the EIS and Appendix D, Risk Assessment Methodology of this EIS. In addition to the discussion of both the pre- and post-sequestration approaches in Sections 4 and 5 of the Risk Assessment Report, the report has a series of detailed appendices that describe the methods used in the modeling analyses of pipeline and wellhead releases and the analog database. The part of the FutureGen Risk Assessment that was similar to the Australian sites was the estimation of leakage rates from wells based on industry experience and natural analogs. The actual rates used in the Australian risk assessment for leaks from the CO₂ reservoir at Latrobe Valley were based on reservoir modeling and experience of a panel of experts (Hooper et al, 2005). The Latrobe Valley CO₂ Storage Assessment Report said on Page 76 that the URS RISQUE approach would be used for the other key performance indicators, but not for risk events that relate to CO₂ containment. The application of the RISQUE approach to the four conceptual GEODISCTM storage sites was described in Bowden and Rigg, 2004. The Risk Assessment Report will not be revised in response to this comment.



ENVIRONMENTAL DEFENSE

finding the ways that work



Mark McKoy, Document Manager U.S. Department of Energy National Energy Technology Laboratory 3610 Collins Ferry Road P.O. Box 880 Morgantown, WV 26507-0880

July 16th, 2007

Comments on FutureGen Project Draft Environmental Impact Statement (DOE/EIS-0394D)

Dear Mr. McKoy:

Thank you for the opportunity to comment on the FutureGen Project Draft Environmental Impact Statement (DEIS). FutureGen is a highly visible project that will continue to attract public and scientific attention. With this in mind, we submit the following comments in order to encourage the Department to clarify issues that we consider crucial.

Modeling of CO2 plume

Throughout the DEIS, estimates for the CO₂ plume radius are provided for all four sites. It is assumed that the plume will be symmetrical: any heterogeneity in the injection formations has been ignored. While this may be a reasonable approximation for some sites, heterogeneity is extremely common and could give rise to a significantly different plume shape and dimensions. Although significant refinement of the plume models is not possible without extensive site characterization, we are aware that more detailed simulations that take into account heterogeneity to the extent possible have already been performed as part of the sites' bids.

We request that the assumptions and results of these simulations be included in a Supplemental Environmental Impact Statement in order to enable a more accurate projection of the extent of the CO₂ plumes at the four sites.

November 2007 13-42

#1

Site characterization and selection process

The DEIS explains that detailed site characterization will be carried out once an injection site is chosen, which might include the drilling of test wells and conducting seismic surveys. As such, detailed information on the candidate reservoirs is missing from the DEIS. We recognize that it might not be feasible under a limited budget, or the proposed timetable, to perform site characterization at a detailed level for all four sites. However, we stress that one of the key elements of the FutureGen project is further to confirm the feasibility of injecting large amounts of CO₂ into deep saline geologic formations at a sustained rate for several consecutive years. The most important step in that respect is to choose an excellent site, with suitable capacity, injectivity and effectiveness of seal. We are fully aware that the generic geologic characteristics of all four sites currently under consideration make it likely that any of them are conducive to a sound injection project, but also recognize more information is needed in order to rule out the possibility that site-specific features might render one or more sites clearly inferior or even inadequate.

We therefore request that a Supplemental Environmental Impact Statement describe in detail:

- The scope and specifications of the site characterization work that will be undertaken, including the methods to be used;
- The complete list of criteria that will be used to select a qualified party to carry out the site characterization work;
- The benchmarks, thresholds, methodology and other relevant quantities/methods that will be used to assess whether the results of the site characterization work support or deter the injection of the CO₂ from the FutureGen project; and
- The exact procedure (decision tree) according to which the Alliance and/or the Department of Energy (DOE) might revisit the selection of an injection site should the results of the site characterization work indicate that it might not be suitable.

We urge DOE and the Alliance to clarify that that the FutureGen site selection is only being made on a tentative basis until adequate site characterization has been completed and confirmed the suitability of the site.

NOx Emissions and Selective Catalytic Reduction (SCR) technology

FutureGen is being touted as a "near-zero" emissions facility and the "cleanest" coal-based power generation plant ever built.

The DEIS discusses a NOx target of 0.05 pounds per mmbtu. We do not believe this is appropriate, as it seems to imply that SCR will not be used. Given the degree of sulfur removal planned for the FutureGen project, it should be feasible to deploy SCR. According to the literature, SCR is technically and economically feasible when syngas has a sulfur concentration

#3

#2

of no more than 5 to 12 ppmv¹. The literature further suggests that IGCC using SCR can meet NOx emission targets of between 0.01 and 0.02 pounds per mmbtu. In fact, five IGCC plants (some of which have been cancelled for unrelated reasons) have been proposed in the U.S. to date that would deploy SCR and meet an annual NOx emissions standard of 0.02 pounds per mmbtu or less.

We request that a Supplemental EIS discuss a set of NOx targets also based on the assumption that SCR will be used in the project. Both annual and 30-day targets should be developed.

We recognize that it might be necessary for targets to be higher in the early years of operation than in the later years due to changes in the number of annual restarts. We also recognize that allowances need to be made to reflect the fact that this is a research project rather than a normal commercial operation. Nonetheless, the targets can and should be substantially below 0.05 pounds per mmbtu. We strongly suggest that DOE and the Alliance commit to the use of SCR technology and revise the project's NOx emissions targets accordingly.

CO2 Capture Rate

The Draft EIS states that by 2016 FutureGen will be capturing 90% or more of the CO₂ that would otherwise be emitted from the plant. We believe this is a worthy target. The Draft EIS is not as clear, however, regarding what the capture rate will be in the early years of operation. Would 1.1 million tons per year (the quantity quoted as the minimum capture amount) constitute a 90% capture rate as well, or will the project capture at a lower rate initially and ramp up over time? We encourage DOE to discuss this in a Supplemental EIS and to express annual CO₂ capture targets in terms of:

- Pounds per MWh;
- The percentage of CO₂ captured; and
- The total number of tons to be captured.

Mercury Emissions

The Draft EIS indicates that mercury emissions will be no more than 0.011 tons per year in the first year and 0.0036 tons per year by 2016. We are unsure how these figures relate to FutureGen's stated mercury removal target of "greater than 90%." What is the actual removal rate implied by these quantities? We request that the Supplemental EIS discuss this question and examine whether or not the project's target for percentage removal should be higher than 90%. The discussion should include the option of 99% removal, which the literature suggests is feasible for IGCC using dual carbon beds².

#4

#3

#3 #5

#5

¹ "Technical Issues with SCR in IGCC Applications". Dave Heaven and Brian DeSousa, Fluor, , IChemE European Gasification Conference, May 12, 2004.

² "The Cost of Mercury Removal in an IGCC Plant". Parsons Infrastructure and Technology Group Inc., September 2002.

We appreciate your consideration of these comments and look forward to your response.

Respectfully submitted,

A. Scott Anderson Senior Policy Advisor, Climate and Air Program Environmental Defense 44 East Avenue, Suite 304 Austin, Texas 78701 George Peridas, Ph.D. Science Fellow, Climate Center Natural Resources Defense Council 1200 New York Avenue NW, Suite 400 Washington, DC 20005

Response to Comment #1:

DOE and the Alliance are not aware of other publicly available and materially different detailed simulations that take into account reservoir heterogeneity based on real data. Modeling to predict the size of the projected CO₂ plumes at each site was conducted by the Alliance; this modeling considered vertical heterogeneity through appropriate stratigraphic assignment of physical and chemical properties in the geological model for each site. Results of the modeling are included in the EIS in Table S-1; Table S-2; Table S-3; Table S-4; Section S 7.2.1; Table 2-1; Table 2-2; Table 2-3; Table 2-4; Section 2.5.2.1; Table 4.1-1; Section 4.4.3.2; Section 4.4.3.3; Section 4.6.3.2; Table 5.1-1; Section 5.4.3.2; Section 5.4.3.3; Section 5.6.3.2; 3; Table 6.1-1; Section 6.4.3.2; Section 6.4.3.3; Table 7.1-1; 7.4-10; Section 7.4.3.2; and Section 7.4.3.3. DOE is aware of the importance of considering horizontal heterogeneity and anisotropy in the reservoir. Following site selection, the Alliance will perform reservoir simulations that include or account for lateral heterogeneity and/or anisotropy. These simulations will use information from additional site-specific geologic characterization (including the drilling of one or more exploratory wells, performing well tests, and conducting additional seismic surveys) completed during the detailed site characterization phase.

On September 20, 2007, DOE sought from the authors of the comment letter their knowledge about more detailed reservoir simulations that had been prepared as part of the site offeror's bids. The conclusion of both the comment's authors and the DOE was that, although some simulations had apparently been performed by the site offerors in Texas, the results of these simulations had not been made available to the public and had not been given to either the commentors, the Alliance, or DOE. DOE will review and consider the results of such simulations when this information becomes available.

CEQ regulations implementing the procedural provisions of NEPA state that an agency must prepare a supplement to a Draft or Final EIS if (1) the agency makes substantial changes in the Proposed Action that are relevant to environmental concerns, or (2) there are significant new circumstances or information relevant to environmental concerns and that have bearing on the Proposed Action or its impacts. DOE has not made any substantial changes to the Proposed Action and no new significant information has become available since the issuance of the Draft EIS. Thus, there is no reason to prepare a Supplemental Draft EIS at this time. However, following site selection and additional site-specific characterization, DOE has committed to preparing a Supplement Analysis to determine if the Final EIS should be supplemented (see 10 CFR 1021.314). If as a result of the Supplement Analysis, DOE determines that there are substantial changes or significant new circumstances or information that are relevant to the Proposed Action and impacts, then DOE would prepare a Supplemental EIS.

Response to Comment #2:

Discussions of future NEPA activities are in the EIS in Sections S.1.3; 1.6.3; and 2.6.1.3. The four reasonable alternative sites were selected after a thorough screening process by the Alliance and DOE, including a review by a panel of experts in geologic sequestration. The sites are considered good candidates for sequestration based on their suitable geology (including the presence of seals or confining layers), which is well understood and documented for each site on a regional basis. However, a detailed characterization (that includes exploratory drilling) of all four alternative sequestration sites would be exorbitantly expensive and time consuming and would not necessarily provide information

"essential to a reasoned choice among alternatives" for the purposes of this EIS (40 CFR 1502.22a). A "reasoned" choice does not have to be based on ideal availability of information. The current information is sufficient to support the decisions that should be made in the Record of Decision. And, given the possibility of the Alliance changing their selection if their first choice proved inadequate, it is not "essential" at this point in the process for either DOE or the Alliance to pursue detailed site characterization at all four sites. For example, if a significant leakage pathway could be uncovered now at one of the alternative sites while exploring all four sites, it would also be uncovered later during the detailed site characterization phase, if that site is selected – and the cost of the selection process would have been much less.

Therefore, after selection of the host site, the Alliance would conduct additional site-specific characterization work on the chosen site and would develop a site-specific plant design for the FutureGen Project. Both the additional site information and the site-specific design work would be reviewed by DOE and would support the completion of a Supplement Analysis. Based on the results of the Supplement Analysis, DOE would determine if there were substantial changes in the Proposed Action or significant new circumstances or information relevant to environmental concerns, as discussed in 40 CFR 1502.9(c). If the results of the characterization studies reveal that the chosen site is not acceptable, the Alliance (and, if necessary, DOE) would revisit the list of approved sites and select the next best site for a restart of the characterization phase. Both DOE and the Alliance are aware of this possibility.

A brief discussion of the additional detailed site characterization activities that would be conducted at the selected site is provided in Sections S.8.1.2 and 2.6.1.2. More detailed planning, including items such as those recommended by the Commentor would need to be completed before a Supplement Analysis and a Supplemental EIS would start, so these items would be more appropriate for inclusion in a planning document or in statements of work for the detailed characterization phase. Generally, planning documents (e.g., including any decision tree(s) produced) held by DOE can be provided to the public. Additionally, statements of work that include or incorporate plans could be released to the public (excluding sensitive information, such as patentable matter, financial information, etc.) as part of the solicitation process. The recommendations in these comments will be reviewed and considered when plans are completed for the detailed site characterization phase.

Since the publication of the FutureGen Project Draft EIS, there have been no substantial changes to the Proposed Action and there are no significant new circumstances or information available at this time that would require the production of a supplement to the Draft EIS.

DOE believes that if the electric power generation industry is to adopt carbon capture and geologic sequestration as a means to reduce greenhouse gas emissions, the industry must be able to identify sequestration reservoirs at reasonable costs and within reasonable time periods. The FutureGen Project's approach of evaluating several candidate sites using readily available data and then selecting a site for more detailed investigation is a process that would most likely be employed by the energy sector in the future for similar projects. DOE agrees that if the detailed investigations uncover a problem with the primary and secondary storage reservoirs at a site, then the next best site could be selected and the same investigations would be conducted at that site. The process would continue until an acceptable site (or reservoir) is found. At least

one exploratory well would be drilled and tested to confirm the storage potential of each selected host site.

Response to Comment #3:

A research and development target of the FutureGen Project is to demonstrate the ability to achieve emissions of less than 0.05 lb/MMBtu nitrogen oxides (NOx), as stated in the report to Congress: FutureGen: Integrated Hydrogen Electric Power Production and Carbon Research Initiative (DOE, 2004). For the purpose of the EIS, the emissions envelope was developed based on achieving the stated goal, emitting NOx at a rate slightly below 0.05 lb/MMBtu, equivalent to approximately 15 parts per million volumetric, dry basis (ppmvd) @ 15 percent O₂ dilution. Achieving NOx emissions rates substantially below 0.05 lb/MMBtu would result in a marked decrease in NOx emissions and would result in lower potential impacts. Therefore, evaluating emissions at the upper end of the expected envelope results in a conservative (high) estimate of impact to ambient air quality for purposes of NEPA analysis. FutureGen would employ a utility size combustion turbine firing hydrogen as its primary fuel. Because nearly all fuel-bound nitrogen is removed in the gas cleaning and conditioning units upstream of the turbine, any NO_x formation would be a result of thermal NOx formation resulting from oxidation of nitrogen in compressed air delivered to the combustion chamber of the turbine.

Combustion of hydrogen results in appreciably greater firing temperatures than would result from the combustion of syngas consisting of primarily $\rm H_2$ and CO. There are no commercially available hydrogen-fired turbines of a size suitable for FutureGen. While there is a considerable knowledge base of the NOx formation and control for natural gas and syngas-fired turbines, there is not sufficient knowledge to fully understand the same for hydrogen-fired turbines. DOE currently has a significant turbine development program focused on achieving low NOx emissions from hydrogen-fired turbines. Two goals of the program directly linked to FutureGen are (1) by 2010 – reduce NOx emissions to 2 ppm in the turbine exhaust at 15 percent oxygen when firing syngas and (2) by 2012 – develop emissions control technology capable of reducing NOx emissions to near-zero for hydrogen-fired turbines. Selective Catalytic Reduction (SCR) is a well proven technology for reducing NOx emissions from combustion turbines fired using natural gas. There is limited performance data for SCR from combustion turbines fired using coal-derived syngas.

Many IGCC projects recently proposed have considered SCR, and it is expected that there will be a reasonable amount of data available for syngas-fired turbines when FutureGen goes online in 2012. The conceptual design of FutureGen, as presented in the Initial Conceptual Design Report (ICDR), does in fact consider the application of SCR to achieve NO_X emission levels of approximately 0.02 lb/MMBtu, and at present the design indicates that such levels are likely achievable with satisfactory cost and performance. Design activities are currently underway to evaluate the application of SCR at FutureGen.

- Table S-16 mentions SCR as a possible mitigation measure for NO_X emissions.
- Footnote 3 of Table 2-9 was revised to provide the expected NO_X emissions if SCR is used.
- Sections S.7.5.3 and 2.5.6.4 provide an estimate of the amount of aqueous ammonia that the SCR would use.

Because FutureGen would be designed to gasify a wide variety of coal types (including some high sulfur coals), the plant would not be optimized to fuel type for either efficiency in energy conversion or pollutant minimization, so the optimal minimization of NO_X emissions may not be achieved. Furthermore, because the plant would be designed to accommodate a variety of R&D applications that may be proposed in the future, the plant components would be integrated loosely such that the power plant as a whole may not perform optimally.

As stated in Response to Comments #s 1 and 2, after site selection and the results of the site-specific characterization, DOE will prepare a Supplement Analysis to determine if (1) there are any substantial changes in the Proposed Action that are relevant to environmental concerns, or (2) there are significant new circumstances or information relevant to environmental concerns that have bearing on the Proposed Action or its impacts. If as a result of the Supplement Analysis, DOE determines that there are substantial changes or significant new circumstances or information that are relevant to the Proposed Action and impacts, then DOE would prepare a Supplemental EIS.

Response to Comment #4:

The FutureGen ICDR considered a number of technologies and conceptual technology integration configurations that could meet the FutureGen performance goals. The emissions envelope developed for the EIS does not represent any single technology configuration, and to build conservative estimates the envelope represents the poorest performance of each configuration. Therefore, the ${\rm CO_2}$ emissions and capture rates presented in the EIS are expected to be worse than the performance of the as-built facility.

The 1.1 million tons per year of CO_2 captured is really a goal for the sequestration of CO_2 , as stated in the report to Congress (2004). The value is simply a minimum number by which to judge success of geologic sequestration. DOE acknowledges that the FutureGen power plant will likely have very significant non-operating time during the first year, and this will result in less CO_2 captured and sequestered compared to that which could be captured and sequestered if the plant ran full time. DOE also acknowledges that the initial capture rate could be as low as 85 percent, although the engineering design must be for at least 90 percent capture. It is expected that the annual tonnage captured would be higher than 1.1 million tons per year.

The emissions envelope was developed based on the worst case scenarios for coals. As described above, in the first year of operation, it is assumed that the CO_2 capture rate would be 85 percent, so that 15 percent of the CO_2 generated would be emitted into the atmosphere. This equals 114.21 lbs/MWhr to 243.14 lbs/MWhr of CO_2 emitted and 647.2 lbs/MWhr to 1,377.77 lbs/MWhr of CO_2 captured, depending on plant availability (the quantity captured (or emitted) each year (tons per year) would be a function of the amount of time the plant is running each year). For 2016, when the R&D of the project ends, it is assumed 90 percent of the CO_2 would be captured and 10 percent would be emitted into the atmosphere; therefore, from 76.14 lbs/MWhr to 162.09 lbs/MWhr of CO_2 would be emitted depending on plant availability. At a level of 90 percent capture, this results in 685.3 lbs/MWhr to 1,458.9 lb/MWhr captured.

The Alliance may sell excess CO₂ (that CO₂ captured above the 1.1 million tons per year would be sequestered in a saline aquifer) for enhanced oil recovery

purposes which would ultimately result in the permanent sequestration of a significant amount of the excess CO₂.

For additional information, see Section 3.3.1.2 on Project Emissions.

Response to Comment #5:

A goal of the FutureGen Project is to demonstrate the ability to achieve greater than 90 percent removal of mercury (Hg) from syngas. For the purpose of the EIS, the emissions envelope for Hg emissions was based on a minimum design Hg capture of 90 percent of the Hg in the feed coal. Specifically, steady-state emissions were calculated using an average coal Hg content and a heat input rate of 1,754 MMBtu/hr at 70°F. Based on technologies considered for the conceptual design, Hg emissions are expected to meet design specifications during steady-state operations. As with other emissions of interest, upset Hg emissions were based on best engineering judgment and are included in the annual totals for each year of operation.

Achieving Hg removal substantially greater than 90 percent would result in a marked decrease in Hg emissions and would result in lower potential impacts. Therefore, evaluating emissions at the upper end of the expected envelope results in a conservative (high) estimate of impacts due to Hg emissions for purposes of NEPA analysis. Current technologies to remove Hg from syngas are reasonably well understood in industrial applications. For example, Eastman Chemical Company has employed carbon beds for Hg removal from syngas. Information suggests that properly designed carbon beds can remove 90 – 95 percent of the Hg in coal-derived syngas. Commercial experience in removing Hg from natural gas using carbon beds has indicated that removal levels greater than 99.99 percent have been achieved. However, similar levels have not been demonstrated at coal-based IGCC plants.

The goal to achieve greater than 90 percent Hg removal is to demonstrate an attainable level that would facilitate the deployment of high-efficiency Hg control technologies in IGCC power plants. Higher levels of removal, such as 99 percent, present technical challenges such as an undesirable pressure drop caused by the use of multiple carbon beds in series. Furthermore, emerging technologies to capture Hg at higher temperatures provide significant opportunities to increase overall system efficiencies but are currently not as effective as those that operate at lower temperatures such as carbon beds. These technologies would be integral to achieving near-zero emissions power plants and are likely to be tested at FutureGen. FutureGen would be designed to cost-effectively remove Hg with high capture efficiency and could provide a design basis and test platform for Hg control technologies for the next-generation of FutureGen plants.

G6. ConocoPhillips (Elm, Kevin L.)

From: Elm, Kevin [mailto:Kevin.Elm@conocophillips.com]

Sent: Wednesday, July 18, 2007 3:24 PM

To: FutureGen.EIS@netl.doe.gov

Subject: FutureGen EIS

Mr. McKoy - did DOE open an electronic public docket for the FutureGen projects? I have read the EIS, but I am more interested in any public comments, transcripts of meetings, letters of support, etc. that might be in a docket.

Could you please direct me to the appropriate docket? Thanks very much.

Kevin L. Elm, P.E. kevin.elm@conocophillips.com Global Gas - LNG; ConocoPhillips 600 N Dairy Ashford; Houston, TX 77079

281-293-3217; fax: 281-293-4830

G6. ConocoPhillips (Elm, Kevin L.)

Response to Comment #1:

DOE did not create an electronic public docket. Public comments have been reproduced in this Final EIS, and posted on the DOE website (http://www.netl.doe.gov/technologies/coalpower/futuregen/EIS), and otherwise made available to the public.

G7. Scott, John T.

7-15-2007

Mr. Mark L McKoy Environmental Manager, U.S. Department of Energy National Energy Technology Laboratory P. O. Box 880, Morantown, WV26507-0880

Re: Future Gen

This is nothing but a boondoggle of the taxpayer's money. The process to change coal into liquid fuels is the same unimproved technology developed by German scientists under the Nazis 75 years ago. It uses too much water, too much coal, and supposedly deposits CO2 in the ground – so far an undeveloped technology. The only place CO2 is found underground is in volcanoes where it always eventually spews forth.

A few coal company owners, like Drummond who is accused of assassinating union organizers in Columbia, are getting rich with tax payer subsidies, while ruining our environment. They are destroying our farmland with long wall mining so we can no longer grow corn to turn into ethanol or meat for the hungry.

Autos that use only electricity can operate on 1/3rd the cost of gasoline. The money would be better spent on windmills to generate electricity and leave the environment intact or nuclear power which also does little harm to the environment. This is what France has done and even Japan to a large degree. We developed nuclear power, but haven't had the good sense to use it. How do you explain that?

Some scientists figured out a way to harness the tides for generation of electricity – like in the bay of Funday – over 50 years ago. What happened to that project?

Sincerely, John Ti Scott

John T. Scott, PhD, MAI

G7. Scott, John T.

Response to Comment #1:

FutureGen would neither use the Fischer-Tropsch process as implied by the Commentor nor produce liquid fuels. It will test and demonstrate the sequestration of CO_2 deep underground (more than 2,400 feet deep) in natural reservoirs. This concept of sequestration of CO_2 appears to offer a useful means of reducing emissions of CO_2 from power plants. The fact that this concept is "undeveloped" is justification for the expenditure of public funds to test and demonstrate it. Carbon dioxide is found in some concentration almost everywhere there is pore space and fracture space underground, even dissolved into underground liquids (both water and oil). Most of it has been there for millions of years, proving that it can stay underground and that it does not cause, except in very rare case, serious impacts to the environment at the land surface.

By funding FutureGen, DOE is not subsidizing the coal industry. Nor is DOE subsidizing the electric-power industry, which could continue building power plants that do not capture and sequester the CO₂ they generate. The FutureGen Project is an example of industry and the U.S. government joining together in a partnership to undertake a project that neither would likely undertake *n*or succeed alone. All resources that can be used to produce electricity also create environmental impacts; therefore, DOE advocates a balanced and judicious usage of all resources along with conservation of resources and improved efficiency on both the production and consumption sides.

(Pages S-69 to S-70, Table S-12) and (Pages 3-40 to 3-41, Table 3-3)

IL1-1

Wetlands

Each wetland listed for Mattoon and Tuscola in These tables as well as any other references in the text should have the following reference. *Field verified by wetland delineations conducted August 2006.

(Page S-7, Table 2-1.) and (Page 2-5, Table 2-1.) and (Page 4.1-4, Table 4.1-1) and (Page 4.7-6)

Description of reservoir in process water section.

M21-1

"If a larger reservoir were constructed (approximately 40 acres [16.2 hectares] in size) with a capacity of 200 million gallons (757 million liters), the Mattoon WWTP effluent would be sufficient by itself to supply the proposed plant's process water."

This calculation was based on a minimum process water supply requirement of 3.6MGD. With the increased process water requirement of 4.3MGD, this calculation was redone and resulted in a reservoir size of 310 million gallons and approximately 44 acres. If Charleston WWTP effluent is added, the reservoir may be reduced to 25.5 Acres and 114 million gallons.

(page S-50, Section S.6.5.2)

Air Emissions

#1

"Associated with such unplanned restarts are short-term increases to facility emissions due to the need to flare process gases for a short period, as well as to restart the facility."

Flare releases are not modeled the same as traditional "smokestack" releases. Since "unplanned restarts" result in significant SO2 emissions from the flare, what would be the likely change in modeling results (NAAQS and PSD increment) if flare emissions were truly modeled as a flare following USEPA modeling guidance rather than as the hypothetical HRSG stack emissions?

(Page S-50, Section S.6.5.3)

Toxic and Hazardous Materials

G9-1

"The FutureGen Project would use a variety of process chemicals, primarily for the treatment of process water and maintenance of the cooling towers."

Have the antiscalants, biocides and other chemicals that will be used in the process water, cooling tower water, etc. been evaluated for their potential impact to local biota from cooling water drift air emissions, or any other potential air emission sources?

Tornado frequency

O54-1

"The Odessa region has the lowest historical tornado activity, with one tornado greater than F1 intensity occurring every 200 years."

Section 7.3.2.2 of the EIS reports 7 tornadoes of intensity F1 or greater in Ector county in the last 56 years. That is certainly a higher rate than one every 200 years. Was the same methodology used for all four sites to obtain a predicted tornado frequency?

(Page S-68, Table S-12) and (Page 3-39, Table 3-3)

Surface water impacts

M21-2

Cassell and Kickapoo creek flows reduced by process water withdrawals (3,000 gallons per minute [gpm] [11,356 liters per minute (lpm)]) from Mattoon and possibly Charleston wastewater treatment plants.

This statement may imply that process water is being withdrawn from these streams. Reword as follows to avoid this misconception: "Cassell and Kickapoo creek flows reduced by diversion of effluent discharge water from Mattoon and possibly Charleston wastewater treatment plants to provide process water (3000 gallons per minute [gpm][11,356 liters per minute (lpm)]).

(Page S-100, Section S.9.3.1) and (Pages 5.6-2 and 5.6-3, Section 5.6.2.1) and (Section 5.7.2.2) and (Page 5.7-12, Section 5.7.3.2) and (Page 5.9-10, Section 5.9.3.2) and (Section 5.15.22)

Groundwater impacts.

"At Tuscola, under low-flow periods, the Kaskaskia River water that would serve as the plant's process water could be augmented with water drawn from the Mahomet Aquifer."

"Lyondell-Equistar Chemicals currently draws its raw water supply from an existing intake structure along the Kaskaskia River, and supplements its water supply during low-flow conditions by pumping water from wells near Bondville, Illinois, which are screened in the Mahomet aquifer. This supplemental water is conveyed to the intake structure at Lyondell-Equistar Chemicals via the Kaskaskia River."

It should be noted that an error was recently discovered in the Kaskaskia River stream gauge at Tuscola. New measurements indicate that water flows in the Kaskaskia River have been significantly larger than previously reported – as much as 2.5 times larger. The Illinois State Water Survey is conducting further measurements to complete a new calibration curve for the stream gauge. As a result, it is anticipated that augmenting the river's flow with water drawn from the Mahomet Aquifer will be required even less frequently than predicted.

Ron Expand to show the predicted use and estimated flows.

G8. FutureGen Illinois Team (Swager, Ronald – Patrick Engineering) (Page 2-53 and page 2-55 in Section 2.5.22)

Length of project's active injection period.

"In terms of DOE's research program, the total monitoring timeline is 6 years, including the 1-year of #2 baseline data collection, 3 years of active injection, and 2 years of post-injection monitoring."

'Fluid sampling from various monitoring wells would occur twice each year during the 4-year active injection period (research and development phase of the project)."

Is the active injection period 3 years or 4 years?

(Pages 3-1, 3-4, Section 3.1.2)

Air Ouality

"Impacts related to visibility, regional haze, and nitrogen and sulfur deposition in Class I areas were also considered. DOE also reviewed the applicability of air regulations and regional air quality plans and the potential for impacts from vapor plumes and odors."

"Because of the size of each proposed site, odors of hydrogen sulfide (H2S) and ammonia are expected to be limited to within the facility boundary. There is the potential for solar loss, fogging, icing, or salt deposition because of the vapor plume from the cooling tower and gas turbine exhaust stack(s). However, because of the size of the proposed properties, impacts related to vapor plumes would be limited to within the facility boundary and would not interfere with quality of life in the area of any of the four sites."

The EIS provides virtually nothing in the way of quantitative estimates of odor impacts (for any averaging time). If odor modeling was performed based upon all sources (flare, fugitives, and stack releases) - rather than a hypothetical single source (HRSG stack) as used for the criteria pollutant modeling - and upon instantaneous impacts (3-5 seconds, the length of time to take a breath of air), would the modeling results support the claim that "odors of hydrogen sulfide (H2S) and ammonia are expected to be limited to within the facility boundary (p. 3-4)?

(Page 3-11, Section 3.8.1)

Construction in floodplains.

#4 "The proposed utility corridors for all four proposed sites would involve construction within the 100 year floodplain."

Floodplains at Illinois sites would be impacted only if optional 345KV transmission corridors and optional water supply pipeline were chosen.

NOVEMBER 2007 13-57

#3

(Page 3-11, Section 3.8.1)

Impacted Wetlands

M21-3

"Up to 29.2 acres (11.8 hectares) of wetlands could be impacted along the transmission line and process water corridors."

Since the number of impacted wetlands at Mattoon varies significantly with the choice of transmission corridors and water supply options, we suggest appending, ",depending on the options chosen." to this statement.

(Page 3-11, Section 3.8.1)

Wetlands

"The appropriate type and ratio of wetland mitigation would be determined through the Section 404 permitting process."

The following paragraph from Volume II, Page 4.8-1:

M21-4

"IDNR has the authority to regulate wetlands under the Interagency Wetland Policy Act of 1989 (IWPA) for projects that receive funding or technical assistance from the state. The IWPA defines federal money that passes through a state agency as state funding. Isolated, farmed, and U.S. Army Corps of Engineers (USACE) jurisdictional wetlands are state jurisdictional wetlands under the IWPA. IDNR accepts the procedures outlined in the 1987 USACE Wetland Delineation Manual for delineating wetlands. The IWPA requires mitigation for all adverse impacts regardless of the size of the impacted area or the wetland quality."

Should be also be inserted after the first full paragraph on Page 3-11 in Volume 1.

(Page 3-13, Section 3.1.9)

Biological Resources

"The proposed Mattoon Power Plant and Sequestration Site has potential habitat for the federally-listed Eastern sand darter and the Indiana bat. Habitats for the state-listed Kirtland's snake and the federally-listed Eastern sand darter have been found in the vicinity of the process water supply line corridor.

M21-5

The list reference for the Eastern Sand Darter is incorrect. It is state-listed not federally-listed. Please correct as follows: "The proposed Mattoon Power Plant and Sequestration Site has potential habitat for the state-listed Eastern Sand Darter and the federally-listed Indiana Bat. Habitats for the state-listed Kirtland's Snake and Eastern Sand Darter have been found in the vicinity of the process water supply line corridor."

G8. FutureGen Illinois Team (Swager, Ronald – Patrick Engineering) (Page 3-16, Section 3.11) and (Page 3-24, Section 3.1-15)

Mattoon process water pipeline length

M21-6

"The Mattoon process water pipelines would traverse up to 14.3 miles (23 kilometers)."

The pipeline from the Mattoon WWTP would traverse only 7.5 miles. Adding the optional pipeline to deliver water from the Charleston WWTP would increase this to 14.3 miles. We suggest changing this statement to read, "The Mattoon process water pipelines would traverse 7.5 miles (12 kilometers) or 14.3 miles (23 kilometers) depending on the option chosen."

(Page 3-17, Section 3.1.12), Pages 3-98 and 3-99 (Table 3-13), (Page 4-12.6, section 4.12.3.2) and (Page 5.12-5, Section 5.12.3.2)

Unobstructed views of the powerplant.

"Two residential properties directly adjacent to the proposed power plant site, two residences within 0.25 mile (0.4 kilometer), and approximately 20 residences within a 1-mile (1.6-kilometer) radius of the site would have unobstructed views of the facility."

"Three residences directly adjacent to the site and seven residences within 0.5 mile (0.8 kilometer) of the site would have unobstructed views of the power plant."

IL1-2

The Illinois sites are capable of generating ample available soil (due to reservoir construction) to construct earthen berms, and earthen berms are logical additions to various perimeter locations to screen otherwise unobstructed views of the power plant. Tree planting is also capable of significantly screening the views. For example, for the Mattoon site, depending on the location of the plant, a 16-foot high berm has the potential to screen most of the structures of the power plant from the adjacent residences, and trees will further enhance the screen.

Table 3-14, possible BMPs, does not mention berms as a method to mitigate potential impacts to aesthetics and noise. Berms and vegetation are effective mitigation tools that should be listed in the table.

(Page 3-21, Section 3.1.14)

Noise from train operations.

T32-2

Noise levels for the Tuscola Site during coal unloading would increase by less than 3 dBA at the three closest residential receptors and by up to 12 dBA at 12 other residential receptors within approximately 1 mile (1.6 kilometers) of the site boundary.

The numbers in this statement are reversed. The larger 12dBA increase would be at the closest receptors and the <3dBA increase at the others. Also here and in Sections 4.14 and 5.14, it should be noted that noise impacts at the closest receptors can be mitigated by 5-10 dBA if earthen berms are constructed along the site perimeter. Planting of trees also mitigate noise levels somewhat.

(Page 3-29, Section 3.1.17)

Hazards from SO2/H2S releases

"If sulfuric acid can be produced and sold, the need to produce elemented sulfur and, and therefore, the need for the Claus unit and the risks associated with it would be eliminated."

#5

The option of a sulfuric acid plant vs a Claus unit is not discussed elsewhere. The relative risks of producing acid and producing elemental sulfur were not compared in the Risk Assessment Study. Would there be a significantly reduced risk from accidental releases with a sulfuric acid plant since both systems burn H2S to SO2 in their processes? Wouldn't the additional processing steps required to produce sulfuric acid increase risks?

(Page 3-9, Section 3.1.7)

Description of surface water crossings by utility corridors

M21-7

"Construction of the proposed water supply pipeline at the Mattoon Site would cross five surface waters,"

Only two streams or drainage ditches will be crossed by the Mattoon-only water supply line and 138 kV connection options for the Mattoon project. An additional three crossings would be encountered if the Charleston supplemental water supply pipeline was utilized. We suggest changing this statement to read, "Construction of the proposed water supply pipeline at the Mattoon Site would cross two to five surface waters depending on the options chosen."

(Page 3-9, Section 3.1.7)

Description of surface water crossings by utility corridors.:

"the proposed CO2 pipeline at the Tuscola Site would cross seven surface waters,"

T32-3

Section 5.7.3.1 of the draft EIS, page 5.17-11, says," The proposed CO2 pipeline would cross <u>four</u> surface water bodies: one unnamed tributary to the Tuscola No. 4 drainage ditch, and three unnamed tributaries to the Kaskaskia River." Also, the study of wetland areas associated with the Tuscola site conducted by Hey and Associates found that the CO2 pipeline would cross only <u>one</u> wetland as stated in Section 5.8.3.1 on page 5.8-8. These statements are contradictory. We believe one surface water is the correct number.

(Page 3-38, Table 3.3)

Tuscola groundwater impacts

Operations:

Process water source; treated wastewater primary source, ultimate source is the Kaskaskia River. Shortterm

impacts from supplemental use of groundwater. Aquifer: Mahomet (supplemental only), Aquifer capacity: 16 to 17 million gallons per day (61 to 64 million liters per day)

T32-4

The primary source is an industrial reservoir filled with water from the Kaskaskia River. While the river flow may include quantities of treated waste water and some treated waste water may be returned to the reservoir, the river is the main water source.

Also, the aquifer capacity, stated for the Tuscola site as 16 to 17 million gallons per day (MGD), is too low to be the yield for the entire Mahomet aquifer. The potential yield from the Mahomet and overlying aquifers was estimated to be 445 MGD (Visocky and Schicht, 1969). The 16 to 17 MGD figure may be the total pumping capacity of the wellfield used by the Tuscola chemical company that pumps groundwater from the Mahomet aquifer and discharges to the Kaskaskia River. A well capacity of 12,000 gallons/min converts to 16+ MGD.

(Page 3-39, Table 3.3)

Mattoon surface water impacts

Operations:

Streams affected: Cassell and Kickapoo creek flows reduced by process water withdrawals (3,000 gallons per minute [gpm] [11,356 liters per minute (lpm)]) from Mattoon and possibly Charleston wastewater treatment plants.

M21-8

For the Mattoon site, the proposed FutureGen plant will use wastewater that Mattoon discharges to Kickapoo Creek and that Charleston discharges to Cassell Creek. Cassell Creek flows into the Kickapoo Creek, which flows into the Embarras River downstream of Lake Charleston. The FutureGen plant requires 3,000 gpm of wastewater, which represents 62% of the average effluent discharged from both wastewater treatment plants. This water will be impounded in a reservoir to be built at the Mattoon site. This reservoir should provide flexibility to mitigate any problems associated with low flows in Cassell and Kickapoo Creeks. In addition, the IDNR has provided its opinion that diverting these effluents would positively impact these streams, allowing them to return to a more natural state.

G8. FutureGen Illinois Team (Swager, Ronald – Patrick Engineering) (Page 3-59, Table 3-3) and (Risk Assessment Study, Pages 5-24, 6-17 and 6-18)

Upward migration through wells.

Proposed Action – Human Health, Safety, and Accidents (continued)

Mattoon	Tuscola	Jewett	Odessa
Number of	Number of	Number of individuals	Number of individuals
individuals	individuals	potentially impacted	potentially impacted
potentially impacted	potentially impacted	by slow upward	by slow upward
by slow upward	by slow upward	leakage of H2S from	leakage of H2S from
leakage of H2S from	leakage of H2S from	other existing wells	other existing wells
other existing wells	other existing wells	(risk rated as	(risk rated as
(risk rated as	(risk rated as	extremely unlikely):	extremely unlikely):
extremely unlikely):	extremely unlikely):	Adverse effect: 0.4-26	Adverse effect: 0.3
Adverse effect: 1	Adverse effect: 6		

If, as stated in the Risk Assessment, the leakage risk is proportional to the # of wells, how are the adverse effects greater at Mattoon and Tuscola? Jewett and Odessa have up to 57 and 16 wells respectively penetrating the caprock, while the Illinois sites have none. Pages 6-17 and 6-18 show a probability of failure for the Illinois sites as zero which would imply a zero adverse effect.

(Page 3-66, Section 3.2.3.3)

Description of Mt. Simon Formation

"The thickness of the Mt. Simon formation is considerably uncertain because the formation was deposited on an eroded, high-relief surface, and thicknesses have been observed to vary by hundreds of feet over small distances."

IL1-3

This is an incorrect statement about the thickness of the Mt. Simon. While this statement may be true for the western part of the basin, it is not correct for the central part where the two proposed FutureGen sites are located. The Mt. Simon is thin on top of eroded, high-relief surfaces also know as, Precambrian highs, because it was never deposited on these features. However, regional mapping suggest that the Mattoon and Tuscola sites are not in areas with Precambrian highs since these high areas usually occur on the western and southern part of the Illinois Basin. It is highly probable that the Mt. Simon should be at least 1300 feet thick at both sites. In addition, recent seismic reflection data across the two injection sites does not show any Precambrian highs.

(Page 3-66, Section 3.2.3.3)

Description of Eau Clair seal.

"While the Eau Claire seal is well documented as a good seal for natural gas storage at other locations, if it has more siltstone than shale at the Mattoon or Tuscola sites, the seal is not likely to be as effective as if it is predominantly shale."

This is a misleading implication. It is highly unlikely that the Eau Claire is siltier at Mattoon and/or Tuscola given the depositional nature of sediments which get finer as they move distally from their source. Given what we know of the Eau Claire at Manlove Gas Storage field and the direction of the sediment source from that location, Tuscola and Mattoon, which are down dip from Manlove, should be more shaley, not potentially silty. The available well control in the Illinois Basin suggests that the Eau Claire has higher siltstone content to the north of the two proposed sites; therefore, it is extremely probable that the Eau Claire will have thicker and higher clay content at the prospective site than wells to the north. All of the geologic data suggests that the Eau Claire seal at Mattoon and Tuscola will be as good as or better than the same interval at the natural gas storage projects at other locations.

(Page 3-100, Table 3-13)

Pipeline safety

"The pipeline would be buried to minimize accidental damage. Deeper burial of the pipeline (deeper than 3 feet [0.9 meters]) in areas with higher population densities could reduce the risk of damage caused by digging and trenching."

It is not apparent in the risk assessment whether pipeline depths were taken into account. If an offeror proposes, or the Alliance decides upon, a deeper pipeline depth, such as 4 or 5 feet below surface, how would this impact the results of the risk analysis? Is the depth of the existing pipeline at Odessa the same as the depth used in the risk analysis?

(Page 3-105, Table 3-14)

Best Management Practices

"Monitoring, cleanout, and inspection procedures for the CO2 pipelines need to be developed and followed. These plans should include use of safety valves to isolate sections of the pipeline, bleed valves, and continuous pipeline monitoring with computer models to rapidly interpret changes in fluid densities, pressures, etc."

#8

#7

A software-based, mass balance pipe monitoring system may not be as effective at identifying small leaks of CO2 and H2S (due to the high pressure and high flows of the supercritical fluid) as installing actual capture and sensing devices. At 3800 pounds per minute flow through the pipe (minimum based on 1 million tons per year), if the equipment's sensitivity is 2%, then a leak of nearly 80 pounds per minute may be indistinguishable. It seems that a state of the art system for detecting and monitoring gas leaks is called for. It is proposed that DOE include a pipe monitoring system to be a part of the state of the art system monitoring to ensure leaks are identified and located quickly.

(Page 4.2-3, Section 4.2.2.1)

Existing Air Quality

M21-9

"The nearest non-attainment and maintenance areas are located in Indianapolis, Indiana (146 miles [235.0 kilometers] away) and Vigo County, Indiana (46 miles [74.0 kilometers] away)."

Information originally provided by IEPA for Section 4.2 indicates that the closest NAA to Mattoon, IL is St. Louis, MO-IL which is approximately 72.3 miles from the proposed site. The closest maintenance area (MA) and distance indicated in the EIS is correct for Vigo County, IN.

(Pages 4.2-5, 4.2-10, 4.11-5, 4.11-10, 4.12-2, 4.19-5, 4.19-8, 4.19-5)

Nearby residences

"There are two residences located adjacent to, two residences located within 0.25 mile (0.5 kilometer) **M21-10** of, and 20 additional residences located within 1 mile."

The local economic development authority, Coles Together, has options on several of the residential properties that are closest to the power plant site and is negotiating others. If FutureGen is located in Mattoon these properties will be purchased and vacated thus reducing the population with the greatest impacts and/or exposure risks.

(Pages 4.2-14, 5.2-14, 6.2-14, 7.2-15)

Odors

#9

"Operation of the FutureGen Project may cause noticeable odors. The chemical components that could cause noticeable odors are hydrogen sulfide (H2S) and ammonia (NH3)."

There should be discussion of the potential for odor issues, at minimum in the uncertainty section, and possibly in a separate section, using the Level of Distinct Odor Awareness of 0.01 ppm developed by the Acute Exposure Guideline Levels Committee as the basis for a quantitative assessment.

(Page 4.4-8, Section 4.4.2.3) and (Page 5.4-9, Section 5.4.2.3)

Relation of primary seal to active or transmissive faults

"The Illinois Department of Natural Resources (IDNR) has mapped no significant faults within IL1-5 approximately 50 miles (81 kilometers) of Mattoon (ISGS, 1997)."

"As previously discussed, significant faulting and fracturing is likely to be present along and near the steep western flank of the Tuscola Anticline located about 3 to 4 miles (4.8 to 6.4 kilometers) east of the Tuscola Sequestration Site."

NOVEMBER 2007 13-64

While the first statement is correct, the Tuscola Anticline would be within 50 miles of the Mattoon site as well. A fairer, more accurate statement for both locations might be:

IL1-5

"The Tuscola Anticline is located about 3 to 4 miles (4.8 to 6.4 kilometers) east of the Tuscola Sequestration Site {approximately 24 miles north-northeast of the Mattoon Sequestration site}. This setting of a steep flank of an anticline may contain some faults and fractures, but to date none have been found or mapped in the area of review by the Illinois Department of Natural Resources (IDNR).

(Page 4.4-11, Section 4.4.3.2) and (Page 5.4-12, Section 5.4.3.2)

Modeling of Fault Leakage Scenarios

"The results of the numerical modeling of the fault leakage scenario for the proposed Mattoon Site indicate that, for permeabilities of 1 md and higher, the amount of CO2 leakage through the fault would be relatively small, as measured by the CO2 flux rates, extent of the plume, and CO2 gas pressure at the base of the overlying Maquoketa formation. If the fault were 321 feet (97.8 meters) long and had a permeability of 50 md, the steady-state flux rate would be about 173 tons (157 metric tons) of CO2 per year, or 0.006 percent of the 2.8 million tons (2.5 MMT) per year injection rate. The maximum plume extent occurred for the higher permeability faults and was 1.4 miles (2.3 kilometers) at year 60. The plume extent for the 1 and 0.01 md cases was essentially zero. Significant permeation of the Eau Claire shales is unlikely to occur at fault permeabilities less than 1 md (FG Alliance, 2006a)."

IL1-6

"The results of the numerical modeling of the fault leakage scenario for the Tuscola Site indicate that, for permeabilities of 1 md and higher, the amount of CO2 leakage through the fault is at least 2 percent of the total amount injected, as measured by the CO2 flux rates, extent of the plume, and CO2 gas pressure at the base of the overlying Maquoketa formation. If the fault was 321 feet (97.8 meters) long and had a permeability of 50 md, the steady-state flux rate for the first 60 years would be about 1.1 million tons (1 MMT) of CO2 or 2 percent of the 55 million ton (50 MMT) per year injection rate. The maximum plume extent occurred for the higher permeability faults and was 2.5 miles (4 kilometers) at year 100 and was still expanding. The plume extent for the 1 and 0.01 md cases was essentially zero. Significant permeation of the Eau Claire shales is unlikely to occur at fault permeabilities less than 1 md (FG Alliance, 2006b)."

The major difference is that the Mattoon site says that results of numeric modeling suggest leakage would be "relatively small (p. 4.4-11)." For Tuscola, the conclusion is that "at least 2 percent of the total amount of injected" CO_2 could leak.

For the Mattoon and Tuscola sites the EIS leakage models have similar thicknesses of porous intervals, similar permeabilities, and place a 321 foot long fault with a 50 md permeability through the cap. **BUT:**

With both sites nearly the same and the same theoretical modeled fault, how can there be 1.1 million tons of leakage out of 55 million tons injected for the Tuscola site but only 173 tons of leakage out of 2.8 millions tons injected per year at the Mattoon site? - 2 percent versus 0.006 percent?

<u>Mattoon</u> – The EIS has a steady-state flux rate of 173 tons of CO2 per year for the 2.8 million tons injected per year.

Tuscola – The EIS has a steady-state flux rate for the first 60 years of 1.1 million tons or 2 percent of the 55 million ton per year injection rate.

Is the steady-state flux rate of 173 tons per year for the Mattoon site also for the first 60 years?? Is the Tuscola leakage 1.1 million tons over 60 years? If so then the leakage is 0.65 percent per year.

They also look at different lengths of times for the maximum plume extent:

Mattoon – for the higher permeability faults 1.4 miles at year 60

Tuscola – for the higher permeability faults 2.5 miles at year 100 and was still expanding.

Why are the maximum plume extents not compared for the same time periods?

The comparison of sites can only be reasonably accomplished if the information from the models is shown with steady-state flux rates for the same time periods and the same injection rates. Since both sites have similar thicknesses of porous intervals and permeabilities, it seems the differences in the modeled results can only result from errors in the assumptions

IL1-7

The assumptions used to model the fault leakage scenarios for the two sites are very different. Both sites are supposed to have a maximum of 2.8 million tons injected PER YEAR – not 55 million ton(s) per year at Tuscola and 2.8 millions tons injected per year at Mattoon. The 55 million ton figure is the total amount injected over the plant lifetime, not an annual rate, and is an obvious error.

Does the modeled leakage result from faults with the same permeabilities since 4 different permeabilities were used in the modeling? Is the extent of the plumes based on the same permeability faults?

The Tuscola modeling needs to be redone with the same assumptions as for Mattoon.

(Page 4.6-3, Section 4.6.2.1) and (Page 5.6-3, Section 5.6.2.1)

Aquifer designations

"The aquifers that lay beneath the injection site would not fit EPA's definition (EPA, 2006) of an Underground Source of Drinking Water (USDW), which includes any aquifer or part of an aquifer that:

IL1-8

- Supplies any public water system, or contains a sufficient quantity of groundwater to supply a public water system and currently supplies drinking water for human consumption or contains fewer than 10,000 milligrams per liter of total dissolved solids (TDS); and
- Is not an exempted aquifer.

Following EPA's definition above, the shallow aquifers near the sequestration site cannot be classified as USDW because they do not supply any public water system or have the quantity of water to do so."

IL1-8

G8. FutureGen Illinois Team (Swager, Ronald – Patrick Engineering)

The statement that the aquifers beneath the injection sites would not fit EPA's definition of an underground source of drinking water (USDW) may not be correct. An aquifer only needs to contain a sufficient quantity of groundwater to supply a PWS and currently supplies a PWS, or contains less than 10,000 mg/l TDS.

A PWS, as defined by EPA, must serve 15 connections or 25 people for at least 60 days per year. Figuring 25 people at 75 gal/person/day = 1875 gal/day divided by 1440 minutes/ day = 1.3 gallons/minute. Therefore, an aquifer only needs to supply 1.3 gal/minute for 60 days a year to have "sufficient quantity". This equates to 112,500 gallons per year.

Without a demonstration that the aquifer(s) in question can not supply this amount or contains greater than 10,000 mg/l TDS we would consider them to be USDWs. Generally, throughout Illinois the 10,000 mg/l TDS is the controlling factor for what is and what isn't a USDW for purposes of the UIC Program.

Since this project will be designed and built following the Class I construction standards and will clearly be injecting well below the lowest USDW this shouldn't be a major issue.

(Page 4.7-4, Section 4.7.2)

Stream quality

M21-11

"Cassell Creek is not listed as impaired (IEPA, 2006)."

This is wrong. While Cassell Creek is not included on the 303(d) list, it is listed as not supporting its Aguatic Life Use due to a recent fish kill.

(Page 4.8-2, Section 4.8.2.1) and (Page 5.8-2, Section 5.8.2.1)

Wetland mitigation

IL1-9 "IDNR has the authority to regulate jurisdictional wetlands through Section 404 and the IWPA."

Remove the above sentence. It restates the last paragraph of the previous page and its reference to Section 404 could be confusing. Replace with: "Impacts to any of the wetlands identified in the wetland delineation will require mitigation under the IWPA.

NOVEMBER 2007 13-67

FutureGen Illinois Team (Swager, Ronald – Patrick Engineering) **G8.** (Page 4.8-8, Section 4.8.3.1) and (Page 5.8-7, Section 5.8.3.1)

Wetland Mitigation

IL1-10

"The amount of mitigation required for the proposed power plant site and other project components" (e.g., utility corridors) is not known at this time. Ratios have been established by the USACE regarding mitigation. For example, a 2:1 ratio would require 2.0 acres (0.8 hectares) of wetland creation for every acre (0.4 hectare) of wetland loss. Typical mitigation ratios for unavoidable impacts to wetlands would be 1:1 for open water and emergent wetlands, 1.5:1 for shrub wetlands, and up to 2:1 for forested wetlands. The appropriate type and ratio of mitigation would be determined through the Section 404 permitting process."

This paragraph should include a sentence about IWPA requirements such as: "Mitigation required by IWPA could be as high as a 5.5:1 ratio, but is unlikely to be any higher than a 4.0:1 ratio."

(Page 4.11-2, Section 4.11.2.2)

Zoning

"Because the proposed Mattoon Power Plant Site lies 1 mile (1.6 kilometers) west of the Mattoon city M21-12 limits, it lies within the extra-territorial area where the City of Mattoon Zoning Ordinance may be applied, but the area is currently not zoned."

Please replace the above sentence with the following:

'On May 15, 2007 the City rezoned the portion of FutureGen proposed site that lies within the 1.5 mile extra-territorial area from the existing rural-suburban use to industrial use."

(Page 4.11-7, Paragraph 3)

Right-of-ways

"North of the Mattoon city limits, the corridor lies on private property for 2 miles (3.2 kilometers). Three property owners own the 2 miles (3.2 kilometers) of ROW, which would require new easements in an area that appears to be primarily farm land. Option contracts have been secured to purchase the three necessary easements. For the last 3.5 miles (5.6 kilometers) of the corridor, the pipeline would be placed on the public ROW of CR 900N. The road ROW is 60 feet (18 meters) wide, with the roadway surface averaging 20 feet (6 meters) wide."

M21-13

Please replace the above sentences with the following:

"North and west of the Mattoon city limits, the corridor lies on private property for 5.5 (8.9) kilometers) miles. Three property owners own the first 2 miles (3.2 kilometers) of ROW, which would require new easements in an area that appears to be primarily farm land. For the last 3.5 miles (5.6 kilometers) of the corridor, the pipeline would be placed on the ROW of CR 900N. The ROW is proscribed rather than dedicated, and therefore new easements will be required from the current land owner. Option contracts have been secured to purchase two of the three necessary easements from the property owners in the first two miles. Negotiations continue for the remaining easements."

NOVEMBER 2007 13-68

(Page 4.11-7, Section 4.11.3.2)

Transportation Corridors

"Assuming the existing road ROWs are of sufficient size to accommodate any new construction, there would be no change to the land use of the transportation corridors."

Please replace the above sentence with the following:

"The only change to the existing road ROW would be at County Highway 13 and the intersection of State Route 121. The intersection would be rebuilt so that CH13 would approach SR 121 at right angles. A turn lane would be constructed on SR 121."

(Page 4.19-4, Section 4.10.2.2)

Sales Tax Collections

"Coles County collected \$45 million in property taxes in 2003 and \$9.2 million in sales taxes in 2004 (FG Alliance, 2006a). The counties located within the ROI each collected an average of \$38.9 million in sales taxes (FG Alliance, 2006a)."

The figure for average sales tax collections is incorrect - \$38.9M is far too high. Our analysis of sales tax data for this region gives approximately \$3.6M. See the spreadsheet below:

Sales Tax Liability for Calendar year 2004- collected 02/04 through 01/05 (source- Illinois Department of Revenue report to Tuscola City government)

M21-15

							County ROT		
	State Sales		Home Rule	Non-Home		Countywide	for Sublic	Total Sales	Sales tax less
	Tax	Municipal Tax	Tax	Rule Tax	County Tax	sales tax	Safety	Tax	State portion
						(.25% of			
	(5% of State's	(1% of State's	(locally	(locally	(1% of State's	State's 6.25	(locally		
	6.25 sales tax	6.25 sales tax	imposed tax	imposed tax	6.25 sales tax	sales tax	imposed tax		
	rate)	rate)	rate)	rate)	rate)	rate)	rate)		
Douglas	\$9,058,419	\$1,787,760	\$224,558	\$87,125	\$283,216	\$454,763		\$11,895,841	\$2,837,422
Coles	\$25,174,371	\$5,772,686	\$0	\$1,875,570	\$272,997	\$1,258,449		\$34,354,073	\$9,179,702
Cumberland	\$1,595,858	\$350,739	\$0	\$0	\$23,998	\$79,745		\$2,050,340	\$454,482
Moultrie	\$4,523,272	\$782,826	\$0	\$0	\$286,699	\$226,040		\$5,818,837	\$1,295,565
Champaign	\$90,256,640	\$20,837,964	\$12,330,091	\$0	\$946,226	\$4,511,204	\$3,879,529	\$132,761,654	\$42,505,014
Edgar	\$5,778,968	\$1,326,920	\$0	\$352,006	\$135,823	\$288,927		\$7,882,644	\$2,103,676
Macon	\$55,307,269	\$13,017,177	\$9,635,081	\$937,188	\$303,655	\$2,764,646	\$2,231,963	\$84,196,979	\$28,889,710
Piatt	\$3,987,042	\$847,603	\$0	\$0	\$76,096	\$199,185		\$5,109,926	\$1,122,884
Clark	\$4,677,610	\$959,397	\$0	\$0	\$153,890	\$233,705	\$693,614	\$6,718,216	\$2,040,606
Effingham	\$28,798,083	\$6,352,176	\$0	\$0	\$297,389	\$1,439,581		\$36,887,229	\$8,089,146
Shelby	\$4,658,393	\$953,803	\$0	\$0	\$156,812	\$232,897		\$6,001,905	\$1,343,512

 Tuscola ROI
 \$195,681,839
 \$44,723,675
 \$22,189,730
 \$3,251,889
 \$2,328,710
 \$9,782,959
 \$6,111,492
 \$284,070,294
 \$88,388,455

 Mattoon ROI
 \$78,486,006
 \$16,959,387
 \$224,558
 \$1,962,695
 \$1,475,001
 \$3,925,180
 \$693,614
 \$103,726,441
 \$25,240,435

Tuscola average per county in ROI \$11,048,556.88

Mattoon average per county in ROI \$3,605,776.43

(page 5.2-3, Section 5.2.2.1)

Existing Air Quality

T32-5

"The nearest non-attainment areas are located in Indianapolis, Indiana (152 miles [244.6 kilometers] away) and Vigo County, Indiana (71 miles [114.3 kilometers] away)."

This location is correct; however the distance appears to be in error. IEPA had originally provided information indicating that the distance to the nearest nonattainment area (O_3) is 86.3 miles not 152 miles.

(Page 5.2-4, Section 5.2.2.2)

Cities within ROI

T32-6

"Tuscola is not within 50 miles (80.5 kilometers) of any of the 10 largest cities in Illinois. The closest of the 10 largest cities to Tuscola is Springfield to the west."

While technically correct, the twin cities of Champaign and Urbana, when considered as a single metropolitan area, would be the sixth largest in the state, and is only 24 miles north of Tuscola.

(Page 5.4-3, Section 5.4.2.1)

Thickness of optional reservoir

T32-7

"At the Tuscola Site, the St. Peter is estimated to be over 200 feet (61 meters) thick with good lateral continuity and permeability."

The correct figure is 100 feet. The St. Peter at Mattoon is known to be 200ft thick, but the value for Tuscola is in doubt, but is estimated at 100ft. Other references to this thickness in the EIS correctly use the 100ft. figure.

(Page 5.4-10, Section 5.4.3.1)

Powerplant site surface geology

"The surficial geology of the power plant site includes glacial deposits that are likely 40 to 250 feet (12.2 to 76.2 meters) thick."

T31-8

While the thickness of the surficial deposits may have this large range in thickness within a 5 to 10 mile radius of the Tuscola site, at the site itself, the thickness is about 180 to perhaps about 220 or a little more. This is based on several pieces of information. There is a tributary bedrock valley mapped on the statewide bedrock topography map. In addition, the site is on the east flank of the Arcola moraine, a late Wisconsin feature of the Lake Michigan lobe. The glacial sediment in the moraine is a few 10's of feet thicker than surrounding plain.

The ISGS drilled two test holes on the south side of the site with the GeoProbe last year and were stopped by resistance to drilling at about 42 feet. A paleosol was encountered at this depth, developed in older glacial deposits. (There are two paleosols developed in older glacial deposits at the nearby Tuscola quarry, one at about 20 feet, and one at about 35 feet).

There are few water-well records and engineering boring records that penetrate the glacial deposits and encounter rock. None are at the site, but ones near the site indicate a thickness of about 200 feet. At the town of Tuscola, records indicate a thickness of about 120 to 150 feet, and at the nearby Tuscola quarry it is just 40 feet thick.

We suggest replacing this statement with the following"

"The surficial geology of the power plant site includes glacial deposits that are about 200 feet thick. The site is underlain by a tributary to the Pesotum bedrock valley segment of the Mahomet bedrock valley system which has an elevation as low as 450 feet at the site. Within a 5-mile radius of the Tuscola site, the thickness of unconsolidated deposits ranges from less than 50 feet to more than 200 feet. At the Tuscola Quarry, 4 miles east of the Tuscola site, the thickness of unconsolidated deposits is about 40 feet."

T32-8

Sources of information:

Herzog, B.L., B.J. Stiff, C.A. Chenoweth, K.L. Warner, J.B. Sievering, C. Avery, 1994 Illinois State Geological Survey, Champaign, Illinois ISGS GIS Database GISDB BEDGEO.IL Bedrock Topography 1994 Ln

Illinois State Geological Survey, 1994 Illinois State Geological Survey, Champaign, Illinois ISGS GIS Database GISDB QTGEO.IL Drift Thickness

Hansel, K., Berg, R. C., Phillips, A.C., and Gutowski, V.G, 1991, Glacial sediments, landforms, paleosols, and a 20,000-year-old forest bed in east-central Illinois: Geological Society of American North-Central Section 33rd Annual Meeting, April 1999, Illinois State Geological Survey, Guidebook 26, 31p.

(Page 5.4-12, Section 5.4.3.2)

Nearby wells

T32-9 "The Tuscola Site subsurface ROI is surrounded by operating and abandoned petroleum exploration and production wells, with several hundred within 5 miles (8.0 kilometers) of the proposed injection site, and likely approaching 100 within 2 miles (3.2 kilometers)."

According to ILOIL (http://runoff.isgs.uiuc.edu/website/iloil/viewer.htm), there are 197 operating and abandoned oil and gas wells within a two mile radius of the Tuscola injection site. Of the 197 wells, 9 are active gas storage wells operated by NGPL in the Cooks Mills Consolidated field in the Cypress

T32-9

sandstone, 5 are active oil wells in the Rosiclare, McClosky, and St Louis at Cooks Mills, 90 are plugged Rosiclare oil wells at Cooks Mills, 37 are plugged Rosiclare oil wells in the Chesterville East field about 1.5 to 2.0 miles N-NW of the injection site, and 56 are plugged dry holes. All the dry holes had Mississipian targets, except 3 drilled to Devonian, and 3 to the Trenton.

(Page 5.4-6, Section 5.4.22)

Seismic activity

T32-10

"The most recent seismic event, on December 6, 2006, was a 2.7 magnitude earthquake centered 101 miles (162.5 kilometers) from the midpoint between the power plant and sequestration site."

The 2006 date is incorrect. Chapter 4 references this same event as occurring in 2005.

(Page 5.6-1, Section 5.6.1.2)

Impacted aquifers

T32-11 "Because neither the specific aquifer to be used for the water supply nor well locations have yet been selected, the analysis addresses a number of aquifers that could be used."

The process water supply source description and the analysis that follows this statement clearly indicate that the Mahomet aquifer is the only aquifer that might be impacted (indirectly) by the water supply from the Kaskaskia River.

(Page 5.6-6, Section 5.6.3.2)

CO2 Plume Radius

T32-12 "Reservoir modeling indicates that the largest plume radius would be approximately 1.2 miles (1.9 kilometers) over 50 years of injection at a rate of 1.1 million tons (1 MMT) per year."

The radius here is incorrect. In all other references to the Tuscola plume radius the number given is 1.1 miles (1.8 kilometers).

(Page 5.10-5, Section 5.10.3.1)

Historic preservation at powerplant site.

T32-13 "IHPA concurrence with the results and recommendations contained in the archaeological survey report is pending."

On January 30, 2007, IHPA concurrence was received stating that no significant historic, architectural, and archaeological resources are located in the proposed project area. This letter is attached in Appendix A of the EIS.

G8. FutureGen Illinois Team (Swager, Ronald – Patrick Engineering) (Page 6.4-10, Section 6.4.3.2) and (Page 7.4-10, Section 7.4.3.2)

Monitoring

TX7-1 "Although injection-induced seismicity is unlikely, monitoring methods discussed in Section 6.4.4 would further reduce the possibility of accidentally inducing seismicity"

The referenced section 6.4.4 (7.4.4) does not exist in the EIS. In fact, no section of the document thoroughly addresses the means and methods that will be used to monitor the injected CO2 plume or to provide early detection of leaks from the CO2 pipelines and storage formations.

(Page 6.19-4, Table 6.19-3) and (Page 7.19-3, Table 7.19-3)

Wage rates

TX7-2 "Table 6.19-3 (7.19-3) provides 2003 average hourly wages for Freestone, Leon, and Limestone counties (Ector County) for trades that would be required for construction of the proposed project. The minimum and maximum wages for these trades were not available.

Wage rates for these areas of Texas <u>are</u> available at the Texas Workforce Commission website: http://www.tracer2.com/cgi/dataanalysis/AreaSelection.asp?tableName=Oeswage. Also, the wages sited by this source seem significantly higher than those given in the corresponding tables.

(Page C-4, Table C.1-2)

- **G9-7** Air Quality Regulations
 - 1. With respect to permitting, the facility will be subject to PSD not NSR requirements, the citation to 35 Ill. Adm. code 203 does not seem appropriate here.
- G9-8

 2. Since the source appears to be major, there probably should be a citation to Section 39.5 of the Illinois Environmental Protection Act 415 ILCS 5/39.5 for CAAPP
- 3. Section 111 of the CAA is mentioned when addressing toxics but only in the context of mercury. 40 CFR part 63 contains other types of recordkeeping and reporting for nonmajor sources of HAPs, that may be applicable. Also many sources in Illinois are required to report toxic emissions pursuant to 35 IAC 232.
- 4. While many provisions of 40 CFR 60 are listed, Subparts VV and KKKK are not. These may be applicable unless the source meets certain requirements.

G8. FutureGen Illinois Team (Swager, Ronald – Patrick Engineering) (Risk Assessment, Page 4-2, Table 4.1) and (Risk Assessment, Page 4-12, Table 4.5)

Pipeline diameters

- The diameters of the pipelines for Mattoon and Tuscola given in these two tables differ (19.3" and 16" as opposed to 14.4" and 14.4").
- 2. The calculations of these diameters for Tuscola and Odessa are suspect. It is expected that the diameter of the Tuscola pipeline would be slightly larger than the diameter of the Mattoon pipeline due to their difference in length (0.5mi. vs 11 mi.) if they are delivering the same quantities of CO2 at the same operating conditions. In like manner, a 12" diameter pipeline for Odessa seems unreasonably small compared to the Jewett pipeline since Odessa's is longer. Was the same methodology used to calculate pipeline diameters for all four sites? The diameter will impact the amount of waste water to be handled during hydrotesting, and the results of the risk analysis.
- 3. The small 12" diameter pipeline was apparently used in the risk assessment for the entire length of the pipeline at Odessa. The risk assessment should have been performed with the diameter, valving and structures of the existing pipeline that is proposed, or the diameter adjusted to reflect a new pipeline adequate for the entire distance. The risk assessment was performed on a virtual pipeline next to the existing pipeline, so it is not representative of the proposal to use the existing pipeline.

(Risk Assessment, Page 4-21, Section 4.5.1.2)

Risk Results

#11

"No individuals are expected are expected to be affected by CO2, since the impact zone is within 33 feet (10 meters) of the injection well."

The words "are expected" are repeated in this sentence.

(Risk Assessment, Page 4-27, Section 4.5.3.2)

Risk Results

"Based on the population density, less than 1 individual is estimated to be potentially exposed to levels #12 of H2S that can cause adverse effects (0.051 ppmv) from a wellhead rupture, but none for CO2. Thus, these results indicate that although there is greater likelihood of health effects for nearby populations from H2S than CO2 releases, these may only be mild transient effects."

The H2S level given here (0.051ppmv) should be 0.51 ppmv.

NOVEMBER 2007 13-74

#10

G8. FutureGen Illinois Team (Swager, Ronald – Patrick Engineering) (Risk Assessment, Page 4-32, Section 4.5.5)

Risk Results for Co-Sequestration Experiment

"During the time that it would take for the cosequestered gas to be produced and to be transported to the injection wells, a pipeline rupture or leak could occur at the higher H2S concentration of 20,000 ppmy. Thus, the predicted concentrations of H2S from a release could be 200 times higher than the standard scenarios where H2S was a maximum of 100 ppmv. During co-sequestration the H2S concentrations would be greater than the NIOSH's IDLH criterion of 100 ppmv for 30-minute exposures."

If the Alliance plans to co-sequester 2% H2S with the CO2, then the risk assessment should be updated to evaluate the potential consequences of releases at that concentration, in the same manner as those evaluations conducted for the 100 ppmv concentration and discussed in Sections 4.17,5.17, 6.17 and 7.17 of the Environmental Impact Statement.

(Risk Assessment, Tables 5-13, 5-16, 5-19 and 5-22)

Chronic effects on biota G9-11

> Assessment of risks of H2S to ecological receptors is almost non-existent, even though such risks could be significant since animals, especially burrowing animals, will likely be the most highly exposed receptors following post-injection releases. Although there are no existing ecological criteria/screening values, at minimum the assessment should provide some discussion of H2S ecological risks in the uncertainty section (Section 6.3). Beyond this, it may be possible to quantitatively address ecological risks using the procedures discussed in a recent paper (P. Gallegos et al. 2007. Wildlife ecological screening levels for inhalation of volatile organic chemicals. Environ. Toxicol. Chem. 26: 1299-1303.) if suitable toxicological data are available.

(Risk Assessment, Page 5-24, Section 5.3.4.3)

Undocumented wells

"The potential for release due to poorly abandoned wells is treated in the same manner as poorly constructed and abandoned deep wells. The number of undocumented wells per site was estimated based expert judgment using information on the degree of historical mineral exploration activity in the area."

G9-13

The number of undocumented wells, estimated based on expert judgment for the four facilities, seems low for the Texas facilities (13 for Jewett, 2 for Odessa) in comparison to the Illinois facilities (2 for Mattoon, 3 for Tuscola), considering the long history of oil and gas exploration in Texas and the existence of on-site and close vicinity wells at the Texas sites versus none known in the vicinity of the two Illinois sites. The Texas Land and Mineral owners Association (www.tlma.org/water.htm) estimates 32% of the oil and gas wells ever drilled in Texas are unproductive and waiting to be plugged by someone. Also, change "poorly abandoned wells" to "undocumented wells" in the first line of Section 5.3.4.3, to be consistent with the title of this section.

NOVEMBER 2007 13-75

#13

G9-12

G8. FutureGen Illinois Team (Swager, Ronald – Patrick Engineering) (Risk Assessment, Page 5-26, Section 5.4.1)

Post injection exposure analysis

"The injection site is planned to be located in the center of the 444-acre (180-hectare) plant site **G9-14** property."

Since the injection site at the proposed Mattoon facility will be within the plant boundary, it may be appropriate to evaluate the indoor inhalation pathway for workers at the facility, and to evaluate corresponding mitigation and/or early warning measures. CO2 and H2S monitoring and warning devices placed within buildings should be a minimum design component.

G8. FutureGen Illinois Team (Swager, Ronald – Patrick Engineering)

Response to Comment #1:

Flare releases could not be modeled in accordance with EPA modeling guidance with any greater accuracy because of the lack of information at the current preliminary/conceptual design of the FutureGen Project. To get a sense of the concentration of pollutants from the FutureGen Project, the DOE and the Alliance assumed a scenario where all the emissions would be released from a single source (i.e., the heat recovery steam generator) and that unplanned restarts would contribute the most emissions as would be the case of flaring events. The emissions and predicted concentrations presented in the EIS are based upon a conservative "emissions envelope," which was estimated using the worst-case operating scenarios (i.e., multiple unplanned restart events) and multiple designs cases. Once a site is selected and the FutureGen Project design is complete pollutants specific to flare releases and associated concentrations would be addressed further as part of the air permit application process. Therefore, the text will remain as presented in the EIS.

Response to Comment #2:

The text has been revised in Section 2.5.2.2 as follows, "In terms of DOE's research program, the total timeline includes 1 year of baseline data collection, 4 years of active injection and 2 years of post-injection monitoring."

Response to Comment #3:

Odor releases from sources associated with the FutureGen Project could not be quantified because of the lack of data at the current preliminary/conceptual stage of the FutureGen Project design. Assumptions about the types of odors that would be released from the FutureGen Project and the conclusion that the odors would be limited to the facility boundaries are based on a similar situation at an existing power plant (Wabash River Coal Gasification Repowering Project, Terre Haute, Indiana: a 262 MWe commercial scale integrated gasification combined cycle [IGCC] power plant – see

www.fossil.energy.gov/programs/powersystems/publications/Clean_Coal_Topical_R eports/topical20.pdf for an overview) and information in an EIS for a proposed (and permitted) power plant (Orlando Gasification Project, Orlando, Florida: a 285 MWe commercial scale IGCC power plant – see

www.netl.doe/gov/technologies/coalpower/cctc/EIS/orlando_pdf/FrontMatter%20FI NAL%20revised%2011207.pdf for an overview). Referencing an existing IGCC power plant and the EIS for another proposed IGCC power plant is the best available information at the site selection stage. The design work and equipment selection is not yet available to support more detailed analyses.

Once a site is selected and the FutureGen Project design is complete, odor releases and associated concentrations could be addressed further as part of the air permit application process.

Response to Comment #4:

In Table S-12 and Table 3-13, Summary Comparisons of Impacts, Wetlands and Floodplains, it is stated that for utility and transportation corridors in the floodplains, wetlands would be impacted in certain segments and that there would be temporary impacts from the placement of construction equipment and trenching for underground utilities. Similar statements of potential impacts for utility and transportation corridors were presented in Section 4.8.3.1 and Section 5.8.3.1. Section 3.1.8 does state that all proposed utility corridors for all four proposed sites would involve construction within the 100-year floodplain, yet it further states that these impacts would be temporary. It was decided to show upper bounds for all impacts for all four sites because at this stage of the project it has not been decided what corridors or options would be selected.

G8. FutureGen Illinois Team (Swager, Ronald – Patrick Engineering)

Response to Comment #5:

The hazard analysis assumed that a Claus Unit would be installed. No analyses were done for the situation where sulfuric acid would be produced instead of elemental sulfur. The Alliance has never considered using a sulfuric acid production plant. However, if this option were pursued, DOE would evaluate this design change in the Supplement Analysis.

Response to Comment #6:

The effect of slow leakage from an injection well or other wells was estimated in the same manner using the same flux rate, and regardless of the probability of an accident occurring. The other wells were considered to be located near the injection wells, since that is where a release of CO₂ could occur. The number of people potentially affected by hypothetical leakage from a well is influenced by the meteorological conditions used in the modeling for each site, the volume of gas released from a well, and the population in the vicinity of a well. The potential area of impact from a post-injection well release was estimated using EPA's SCREEN3 model. These predicted areas are small, as shown in the figures as circles in Section 5 of the Risk Assessment (Figure 5-3 Jewett, Figure 5-4 Odessa, Figure 5-5 Mattoon, Figure 5-6 Tuscola). The potentially affected population was estimated based on the population density in the entire circle, because the release could be a continuous source and wind directions and stability conditions could vary. With respect to potential impacts of a release, the proximity of population is the most important factor. There are differences in the number of people near the injection wells at each site. The population densities are lowest in Odessa and the immediate vicinity of the injection site at Mattoon. The area around the Tuscola injection site is sparsely populated to the south, but has a higher density to the north. Jewett has a low population density at one of the injection sites, but has Texas Department of Criminal Justice (TDCJ) facilities near the other injection site.

The probability shown in Section 6.2, Table 6-11, in the Risk Assessment is "zero" only for release from slow deep oil and gas wells at Mattoon, Tuscola, and Odessa. There could be leakage from the injection well, the observation wells, or undocumented deep wells at all the sites.

Response to Comment #7:

The standard depth of burial for pipelines is 3 feet (1 meter). Burying the pipeline to a deeper depth has been used in urban areas to reduce the potential for pipeline disturbance that might cause a pipeline punctures. Burying the pipeline deeper would decrease the probability of a rupture, but a pipeline rupture or large hole is still expected to release gas to the atmosphere.

Response to Comment #8:

Suggested monitoring and mitigation measures were provided in Table S-16 of the EIS and included in-line inspection vehicles and intelligence pigs in the pipeline to detect early corrosion, frequent clean-outs, and bleed valves to control the location and direction of releases should a puncture occur, in addition to automated systems such as a Supervisory Control and Data Acquisition (SCADA) system. Because the $\rm CO_2$ would be highly pressurized within the pipeline, even a small leak (<1 percent) would result in a pressure and temperature change that would be detected by the required computational pipeline monitoring system. Even smaller leaks (<0.1 percent) would be detectable through noise or snow visible at the surface during periodic required patrols. As a project that would advance all aspects of $\rm CO_2$ capture, transport and sequestration, additional pipeline monitoring measures may be evaluated by the FutureGen Alliance.

G8. FutureGen Illinois Team (Swager, Ronald – Patrick Engineering)

Response to Comment #9:

Assumptions about the types of odors that would be released from the FutureGen Project and the conclusion that the odors would be limited to the facility boundaries are based on a similar situation at an existing power plant (Wabash River Coal Gasification Repowering Project) and information in an EIS for a proposed (and permitted) power plant (Orlando Gasification Project). This approach of both referencing an existing IGCC power plant and referencing the EIS for another proposed IGCC power plant is sufficient here where we are at the site selection stage and the design work and equipment selection is not yet available to support more detailed analyses. Once a site is selected and the FutureGen Project design is complete, the issue of odor releases and associated concentrations could be addressed further as part of the air permit application process.

Response to Comment #10:

- 1. The pipeline diameters in Table 4-1 of the Risk Assessment were changed to 14.4 inches for Mattoon and Tuscola, but the diameters are accurate elsewhere (in Tables 4-5 through 4-8). This typographic error did not influence the risk calculations.
- 2. The pipeline diameters were provided by the FutureGen Alliance and were based on required well head pressures, pipeline length, friction pressure drop, and bounding soil temperature conditions. The volume in a pipeline segment between the check valves was computed for each site to determine maximum gas release scenarios for the Risk Assessment.
- 3. The outside diameter of the existing CO_2 pipeline at Odessa is 16 inches, however, the inside diameter of 12.8 inches was used to calculate quantities of gas in the pipeline for the Risk Assessment.

Response to Comment #11:

This sentence has been corrected in the revised Risk Assessment.

Response to Comment #12:

This sentence has been corrected in the revised Risk Assessment to show the adverse effects level for H_2S as 0.51 ppmv. Please note that the correct value of 0.51 ppmv is shown elsewhere on the same page as the typo in the Risk Assessment; the correct value was indicated in the EIS.

Response to Comment #13:

The pipeline walk method was used to estimate the potential effects of pipeline releases due to ruptures and punctures at each of the four sites for a co-sequestration test. The results have been summarized in Section 4.5.5 of the revised Risk Assessment. Appendix D has been prepared with the tabulated results and plots showing the number of people that could potentially be affected. In addition, additional mitigation measures that could be implemented during the co-sequestration test are presented.

Toxic and Hazardous Materials

"The FutureGen Project would use a variety of process chemicals, primarily for the treatment of process water and maintenance of the cooling towers."

Have the antiscalants, biocides and other chemicals that will be used in the process water, cooling tower water, etc. been evaluated for their potential impact to local biota from cooling water drift air emissions, or any other potential air emission sources?

Air Quality Regulations

#2

#1

- With respect to permitting, the facility will be subject to PSD not NSR requirements, the citation to 35 Ill. Adm. code 203 does not seem appropriate here.
- 2. Since the source appears to be major, there probably should be a citation to Section #3 39.5 of the Illinois Environmental Protection Act 415 ILCS 5/39.5 for CAAPP
- 3. Section 111 of the CAA is mentioned when addressing toxics but only in the context of mercury. 40 CFR part 63 contains other types of recordkeeping and reporting for #4 nonmajor sources of HAPs, that may be applicable. Also many sources in Illinois are required to report toxic emissions pursuant to 35 IAC 232.
- 4. While many provisions of 40 CFR 60 are listed, Subparts VV and KKKK are not. #5 These may be applicable unless the source meets certain requirements.

Air Quality Regulations

"The proposed FutureGen Project is a federal action under the jurisdiction of the General Conformity Rule. However, all four proposed plant sites and sequestration sites are located regions that are in attainment for all criteria pollutants. Therefore, a project located at these sites would not be subject to the General Conformity Rule."

The federal general conformity requirements are mentioned, but not the state requirements at 35 IAC 255. In addition, there are several other Illinois air quality regulations that were not mentioned:

- 1. The relevant SO2 requirements at 35 IAC 214.301. #7
- 2. The relevant PM requirements at 35 IAC 212, e.g. opacity and emissions (212.123, #8 212.124, 212.301, 212.314, 212.323).
- 3. The relevant CO requirements at 35 IAC 216.121 (if there is a boiler).
- 4. The relevant NOx requirements at 35 IAC 217.121. In addition, there are upcoming #10 statewide control regulations that may apply.

NOVEMBER 2007 13-80

#6

#9

Chronic effects on biota

Assessment of risks of H2S to ecological receptors is almost non-existent, even though such risks could be significant since animals, especially burrowing animals, will likely be the most highly exposed receptors following post-injection releases.

Although there are no existing ecological criteria/screening values, at minimum the assessment should provide some discussion of H2S ecological risks in the uncertainty section (Section 6.3). Beyond this, it may be possible to quantitatively address ecological risks using the procedures discussed in a recent paper (P. Gallegos *et al.* 2007. Wildlife ecological screening levels for inhalation of volatile organic chemicals. Environ. Toxicol. Chem. 26: 1299-1303.) if suitable toxicological data are available.

Undocumented wells

"The potential for release due to poorly abandoned wells is treated in the same manner as poorly constructed and abandoned deep wells. The number of undocumented wells per site was estimated based expert judgment using information on the degree of historical mineral exploration activity in the area."

The number of undocumented wells, estimated based on expert judgment for the four facilities, seems low for the Texas facilities (13 for Jewett, 2 for Odessa) in comparison to the Illinois facilities (2 for Mattoon, 3 for Tuscola), considering the long history of oil and gas exploration in Texas and the existence of on-site and close vicinity wells at the Texas sites versus none known in the vicinity of the two Illinois sites. The Texas Land and Mineral owners Association (www.tlma.org/water.htm) estimates 32 *percent* of the oil and gas wells ever drilled in Texas are unproductive and waiting to be plugged by someone. Also, change "poorly abandoned wells" to "undocumented wells" in the first line of Section 5.3.4.3, to be consistent with the title of this section.

Post injection exposure analysis

"The injection site is planned to be located in the center of the 444-acre (180-hectare) plant site property."

Since the injection site at the proposed Mattoon facility will be within the plant boundary, it may be appropriate to evaluate the indoor inhalation pathway for workers at the facility, and to evaluate corresponding mitigation and/or early warning measures. CO2 and H2S monitoring and warning devices placed within buildings should be a minimum design component.

November 2007 13-81

#12

#14

To: Ron Swager, Patrick Engineering

From: Michael T. Reed, Illinois EPA

Date: June 25, 2007

Subject: Illinois EPA comments on FutureGen EIS and Risk Assessment

Attached is Illinois EPA comments on the FutureGen EIS and Risk Assessment documents. The comments pertain to only those portions of the reports that are applicable to the Illinois sites (Tuscola and Mattoon). They are also regarding only those portions of the report that were requested to be reviewed.

The comments attached have been provided by the appropriate Illinois EPA staff. If there are any specific questions regarding any of the comments, please do not hesitate to contact me and I will see that you get an answer. My email is Michael.Reed@illinois.gov and I can be reached at 217-782-4651.

G9. Illinois EPA (Reed, Michael T.) **Future Gen Comments**

- 1. Many applicable requirements have not directly been addressed G9-15
- 2. With respect to permitting, the facility will be subject to PSD not NSR requirements, the citation to 35 III. Adm. code 203 on page C-4 does not seem appropriate here.
- 3. the source appears to be major, there probably should be a citation to Section 39.5 of G9-3 the Illinois Environmental Protection Act 415 ILCS 5/39.5 for CAAPP
- 4. Also on page C-4, they mention Section 111 of the CAA when addressing toxics but only in the context of mercury, 40 CFR part 63 contains other types of recordkeeping and reporting for nonmajor sources of HAPs, that may be applicable. Also many sources in Illinois are required to report toxic emissions pursuant to 35 IAC 232.
- 5. While many provisions of 40 CFR 60 are listed, Subparts VV and KKKK are not, it may be applicable unless the source meets certain requirements.
- 6. They mention the federal general conformity requirements on page C-9, but not the state requirements at 35 IAC 255.
- 7. They omit to mention any of the relevant SO2 requirements at 35 IAC 214.301. **G9-7**
- 8. They omit to mention any of the relevant PM requirements at 35 IAC 212, e.g. opacity and emissions(212.123, 212.124, 212.301, 212.314, 212.323.
- 9. They omit to mention any of the relevant CO requirements at 35 IAC 216.121 (if there is a boiler).
- 10. They omit to mention any of the relevant NOx requirements at 35 IAC 217.121. In addition, there are upcoming statewide control regulations that may apply.
 - 11. The assessment of risks associated with the short-term trial injection that will include 2% (20,000 ppm) H2S is inadequate, and if there is the possibility that this amount of H2S will be routinely included in the captured gas stream then the risk assessment is grossly inadequate. There should be a more in-depth analysis of the potential consequences of releases that contain 20,000 ppm H2S, including maps of the potentially affected areas and estimates of the number of people affected at each site. (Note that this will require modification of the corresponding discussion of H2S risks in Section 4.17 of the Environmental Impact Statement.)
- 12. Assessment of risks of H2S to ecological receptors is almost non-existent, even G9-11 though such risks could be significant since animals, especially burrowing animals, will likely be the most highly exposed receptors following post-injection releases. Although G9-12 there are no existing ecological criteria/screening values, at minimum the assessment

November 2007 13-83

G8-13

- G9-12
- should provide some discussion of H2S ecological risks in the uncertainty section (Section 6.3). Beyond this, it may be possible to quantitatively address ecological risks using the procedures discussed in a recent paper (P. Gallegos et al. 2007. Wildlife ecological screening levels for inhalation of volatile organic chemicals. Environ. Toxicol, Chem. 26: 1299-1303.) if suitable toxicological data are available.
- 13. Since the injection site at the proposed Mattoon facility will be within the plant boundary, it may be appropriate to evaluate the indoor inhalation pathway for workers at the facility in the post-injection assessment.
- G9-13
- 14. The number of undocumented wells, estimated based on expert judgment for the four facilities, seems low for the Texas facilities (13 for Jewett, 2 for Odessa) in comparison to the Illinois facilities (2 for Mattoon, 3 for Tuscola), considering the long history of oil and gas exploration in Texas (especially near Jewett) versus none known for the two Illinois sites.
- G8-9
- 15. There should be discussion of the potential for odor issues, at minimum in the uncertainty section, and possibly in a separate section using the Level of Distinct Odor Awareness of 0.01 ppm developed by the Acute Exposure Guideline Levels Committee as the basis for a quantitative assessment.
- G8-11
- 16. On page 4-21, delete the second "are expected" from the next-to-last line of the last full paragraph.
- 17. On page 4-27, change 0.051 ppmv to 0.51 ppmv in the 11th line of the next-to-last paragraph.
- 18. On page 5-24, change "poorly abandoned wells" to "undocumented wells" in the first line of Section 5.3.4.3, to be consistent with the title of this section.

19. "Significant amounts of air emissions (especially SO2) from the FutureGen Project are expected to occur during the unplanned restarts, as a result of plant upset when the plant exhaust is being vented to the atmosphere. These unplanned restart emissions would occur for short durations and could result in exceedance of short-term 3-hour SO2 Prevention of Significant Deterioration (PSD) increments at the Mattoon, Tuscola, and Odessa sites and short-term 3-hour and 24-hour SO2 PSD increments at the Jewett Site. However, the probabilities of such exceedance are very low... Emissions from normal operation of the FutureGen Power Plant would not exceed the PSD increments for any of the criteria pollutants."

G9-16

Comment: The Prevention of Significant Deterioration (PSD) regulations do not provide an exemption to meeting the SO2 PSD increments on the basis of "unplanned restarts", or planned restarts, for that matter. For the short-term averaging periods (3hour, 24-hour), modeling results must show that the applicable PSD increment level (concentration) will not be exceeded more than once a year for a given receptor location.

G9-17

20. On page 4.2-3, Section 4.2.2.1, paragraph 3: You indicate that the closest non-attainment area (NAA) to the proposed Mattoon Power Plant and Sequestration site is Indianapolis, Indiana. Information originally provided by IEPA for Section 4.2 indicates that the closest NAA to Mattoon, IL is St. Louis, MO-IL which is approximately 72.3 miles from the proposed site. The closest maintenance area (MA) and distance indicated in the EIS is correct for Vigo County, IN.

G9-18

- 21. On page 5.2-3, Section 5.2.2.1, paragraph 3: You indicate that the closest non-attainment area location to Tuscola, IL is Indianapolis, Indiana. This location is correct however, the distance appears to be in error. IEPA had originally provided information indicating that the distance to the nearest nonattainment area (O₃) is 86.3 miles verses 152 miles which is stated in the EIS document.
- 22. In Volume 1, Section 2.5.6.1, page 2-61, it states: "Although the FutureGen Project is being developed to be the first near-zero-emissions coal power plant, low levels of air emissions would be generated by process units such as the gasifier, combustion turbines, and the cooling tower."

G9-19

Comment: The FutureGen Project triggers review under the Prevention of Significant Deterioration (PSD) regulations because it will exceed the "major source thresholds of 100 tons per year" for four pollutants (SO2, NO2, PM10, and CO) based upon estimated initial startup emissions for 2012. This is not a "near-zero-emissions" facility, even though touted as such, and serious consideration should be given to removing occurrence of this "near-zero-emissions" language in the EIS.

23. In Volume 1, Section 3.1.2, page 3-1, it states: "Impacts related to visibility, regional haze, and nitrogen and sulfur deposition in Class I areas were also considered. DOE also reviewed the applicability of air regulations and regional air quality plans and the potential for impacts from vapor plumes and odors."

G9-20

Comment: The EIS provides virtually nothing in the way of quantitative estimates of odor impacts (for any averaging time). If odor modeling was performed based upon all sources (flare, fugitives, and stack releases)---rather than a hypothetical single source (HRSG stack) as used for the criteria pollutant modeling---and upon instantaneous impacts (3-5 seconds, the length of time to take a breath of air), would the modeling results support the claim that "odors of hydrogen sulfide (H2S) and ammonia are expected to be limited to within the facility boundary (p. 3-4)?

24. In the Summary, Section S.6.5.2, page S-49: "Associated with . . . unplanned restarts are short-term increases to facility emissions due to the need to flare process gases for a short period . . ."

G9-21

Comment: Flare releases are not modeled the same as traditional "smokestack" releases. Since "unplanned restarts" result in significant SO2 emissions from the flare, what would be the likely change in modeling results (NAAQS and PSD increment) if flare emissions were truly modeled as a flare following USEPA modeling guidance rather than as the hypothetical HRSG stack emissions?

Illinois EPA (Reed, Michael T.) G9.

25. In the Summary, Section S.6.5.3: Antiscalants, biocides and other chemicals will be used in the process water, cooling tower water, etc.

Comment: Have these chemicals been evaluated for their potential impact to local

biota from cooling water drift air emissions, or any other potential air emission sources?

Response to Comment #1:

DOE added the following text to Sections 4.2.3.2; 5.2.3.2; 6.2.3.2; and 7.2.3.2 under the discussion of local plume visibility:

"Evaporated water would be pure water, although water droplets carried with the exhaust air (called drift) would have the same concentration of impurities as the water entering and circulating through the tower. Water treatment additives could contain anti-corrosion, anti-scaling, anti-fouling and biocidal additives which can create emissions of VOCs, particulate matter, and toxic compounds. The drift is not expected to cause excessive pitting or corrosion of metal on nearby structures or equipment due to the relatively small amount of water released and the presence of trace amounts of anti-corrosion additives. Similarly, the treatment additives would not be expected to cause adverse impacts to local biota due to the very small amounts that would be released.

However, as a best management practice, the drift rate and associated deposition of solids could be reduced by employing baffle-like devices, called drift eliminators."

Response to Comment #2:

DOE concurs and the citation of IL regulations in Table C.1-2 has been corrected.

Response to Comment #3:

DOE concurs and the citation 35 IAC 270 for the Clean Air Act Permit Program was added to Table C.1-2.

Response to Comment #4:

The discussions focus on the Clean Air Mercury Rule. 40 CFR Part 63 is already cited in the table under the NESHAP discussing the HAPs. The citation 35 IAC 232 was added to Table C.1-2.

Response to Comment #5:

DOE does not believe that 40 CFR 60 Subpart VV "Standards of Performance for Equipment Leaks of VOC in the Synthetic Organic Chemicals Manufacturing Industry" would be applicable to the FutureGen facility. Subpart VV applies to facilities designated as in the Synthetic Organic Chemicals Manufacturing Industry. DOE understands that the provisions of Subpart KKKK "Standards of Performance for Stationary Combustion Turbines" may be applicable to the project if the exemptions presented in §60.4310 are not appropriate. A final applicability analysis for the facility will be completed in concurrence with the final design for the facility. No change was made to the EIS.

Response to Comment #6:

DOE concurs and has revised the reference presented on in Table C.1-2. A citation to IL regulations has been provided in the table.

Response to Comment #7:

Because the EIS is not meant to be a permit application and is based upon conceptual design information, a complete applicability determination for all of the regulatory requirements has not been made. It is anticipated that such a determination will be included in the permit application for the facility. The text will remain as presented in the EIS.

G9. Illinois EPA (Reed, Michael T.) Response to Comment #8: Because the EIS is not meant to be a permit application and is based upon conceptual design information, a complete applicability determination for all of the regulatory requirements has not been made. It is anticipated that such a determination will be included in the permit application for the facility. The text will remain as presented in the EIS. Response to Comment #9: CO requirements specific to boilers have not been considered in this EIS because the EIS is not meant to be a permit application. Additionally, because of the fact that the FutureGen Project design is in a conceptual stage, information on the specific equipment that would be used is not yet available. After the site is selected and the facility design is completed, the applicability of regulations specific to each component will be reviewed as part of the air permitting process. The text will remain as presented in the EIS. Response to Comment #10: Because the EIS is not meant to be a permit application and is based upon conceptual design information, a complete applicability determination for all of the regulatory requirements has not been made. It is anticipated that such a determination will be included in the permit application for the facility. The text will remain as presented in the EIS. Response to Comment #11: H₂S is expected to diffuse in the subsurface and to react with the rock formations during upward migration, which would minimize or eliminate releases to the atmosphere, as described for potential human exposures. Accordingly, H₂S is not likely to migrate upward into shallow soils where burrowing animals could be present. In addition, toxicity data for comparing soil gas to H₂S concentrations are not available. Text was added to the Biological Resources Sections 4.9.3.2; 5.9.3.2; 6.9.3.2; and 7.9.3.2 under Operational Impacts as follows: "If there were upward migration of the sequestered gas, the H₂S within the gas would diffuse in the subsurface, which would minimize or eliminate its release to the atmosphere. Subsequently, migration of H₂S into shallow soils at concentrations harmful to burrowing animals and other ecological receptors is not likely." Response to Comment #12: A statement was included in Section 6.3 of the Risk Assessment explaining that the ecological risks were conducted at a screening level due to the lack of sitespecific information on biota. In addition, toxicity data for assessing ecological risks from H₂S concentrations are not available, except for the freshwater aquatic criteria provided in Table 3-8 of the Risk Assessment. Consideration of ecological effects could be used to help design appropriate monitoring of the FutureGen facilities to obtain soil gas measurements of CO₂ and H₂S in the shallow subsurface environment (assuming toxicological data for H₂S effects on biota are determined in the future).

Response to Comment #13:

There are five mature oil fields within a 10-mile radius of the Mattoon Site. The Tuscola injection site is within a part of the Cooks Mills Consolidated Oil Field and a gas storage field is nearby. There are existing wells within the subsurface ROI at both Mattoon and Tuscola, as shown in Figure 2-14 for Mattoon and Figure 2-17 for Tuscola of the Risk Assessment. Jewett has two injection sites both located near oil and gas production areas (see Figure 2-8 in the Risk Assessment), so a larger number of undocumented wells was used at this site. The injection site at Odessa has fewer nearby wells than Jewett; as seen in Figure 2-11 of the Risk Assessment, of which two were within the subsurface ROI for one of the injection wells. A detailed survey to identify abandoned or unknown wells is planned at the selected FutureGen site; any wells found would be properly sealed.

The change "poorly abandoned wells" to "undocumented wells" was made in the first line of Section 5.3.4.3, to be consistent with the title of this section and was added to the revised Risk Assessment.

Response to Comment #14:

Monitoring and alarm systems for gas releases are discussed in the Health and Safety sections of the EIS. While specific inhalation pathways are not presented (because the power plant design is not complete), it is acknowledged that certain catastrophic events (such as fire or explosion) would result in death for on-site workers. Section S.11, Table S-16 and Section 3.4, Table 3-13 have been amended to add the use of indoor monitoring and warning devices as a method to mitigate impacts to facility workers.

Response to Comment #15:

The section on regulations in the EIS serves to provide an overview of the major types of regulations that may be applicable to a power plant and that drive major issues related to the operations in the power plant and its potential impact on the environment. Regulations specific to a particular pollutant or equipment are typically of concern during the permitting process, when determining the types of control and standards. Additionally, the State agency may allow for variance from a specific regulation as part of the issuance of the permit. Therefore, discussions of every specific regulation are not practical at this time.

Response to Comment #16:

The emissions and predicted concentrations presented in the EIS are based upon a conservative "emission envelope", which was estimated using the worst-case operating scenarios and multiple designs cases. Understanding that the PSD regulations do not exempt exceedances of the PSD increment under any condition and the fact that the FutureGen Project is in a conceptual stage of design, the EIS attempts to show that statistically, based on the worst-case and conservative estimates, the probability of emissions from the plant exceeding the PSD increment are low to none. This approach is used to help site selection for the power plant. Once a site is selected and the FutureGen Project design is complete, the issue of SO_2 emissions and associated PSD increment would be assessed further as part of the air permit application process. The text will remain as presented in the EIS.

Response to Comment #17:

The text in Section 4.2.2.1 has been revised as follows: "The nearest non-attainment and maintenance areas are located in St. Louis, MO-IL (72.3 miles [116.3 kilometers] away)...."

Response to Comment #18:

The text in Section 5.2.2.1 has been revised to indicate that Indianapolis, Indiana is 86.3 miles (138.9 kilometers) from the proposed Tuscola Power Plant Site.

Response to Comment #19:

The term "near-zero emissions" is used only in connection with the underlying purpose and need for the project and DOE acknowledges that the project, while still emitting very low pollutants compared to other coal-powered electric plants, would still be a major air pollution source as defined by the Clean Air Act, as stated in the Air Quality sections of the EIS (4.2, 5.2, 6.2 and 7.2).

Response to Comment #20:

Assumptions about the types of odors that would be released from the FutureGen Project and the conclusion that the odors would be limited to the facility boundaries are based on a similar situation at an existing power plant (Wabash River Coal Gasification Repowering Project, Terre Haute, Indiana: a 262 MWe commercial scale integrated gasification combined cycle [IGCC] power plant – see

www.fossil.energy.gov/programs/powersystems/publications/Clean_Coal_Topi cal_Reports/topical20.pdf for an overview) and information in an EIS for a proposed (and permitted) power plant (Orlando Gasification Project, Orlando, Florida: a 285 MWe commercial scale IGCC power plant – see www.netl.doe/gov/technologies/coalpower/cctc/EIS/orlando_pdf/FrontMatter% 20FINAL%20revised%2011207.pdf for an overview). This approach of both referencing an existing IGCC power plant and referencing the EIS for another proposed IGCC power plant is sufficient here where we are at the site selection stage and the design work and equipment selection is not yet available to support more detailed analyses. Once a site is selected and the FutureGen Project design is complete, the issue of odor releases and associated concentrations could be addressed further as part of the air permit application process. The text will remain as presented in the EIS.

Response to Comment #21:

Flare releases could not be modeled with any greater accuracy because of the lack of information at the current preliminary/conceptual design of the FutureGen Project. To get a sense of the concentration of pollutants from the FutureGen Project, the DOE and the Alliance assume a scenario where all the emissions would be released from a single source (i.e., the HRSG) and that unplanned restarts would contribute the most emissions as would be the case of flaring events. The emissions and predicted concentrations presented in the EIS are based upon a conservative "emissions envelope", which was estimated using the worst-case operating scenarios (i.e., multiple unplanned restart events) and multiple designs cases. This approach is used to help in achieving an important goal of the EIS, which is site selection for the project. Once a site is selected and the FutureGen Project design is complete, the issue of pollutants specific to flare releases and associated concentrations would be addressed further as part of the air permit application process. Therefore, the text will remain as presented in the EIS.

Response to Comment #22

The following text has been added to Sections 4.2.3.2; 5.2.3.2; 6.2.3.2; and 7.2.3.2 under the discussion of local plume visibility:

"Evaporated water would be pure water, although water droplets carried with the exhaust air (called drift) would have the same concentration of impurities as the water entering and circulating through the tower. Water treatment additives could contain anti-corrosion, anti-scaling, anti-fouling and biocidal additives which can create emissions of VOCs, particulate matter, and toxic compounds. The drift is not expected to cause excessive pitting or corrosion of metal on nearby structures or equipment due to the relatively small amount of water released and the presence of trace amounts of anti-corrosion additives. Similarly, the treatment additives are not expected to cause noticeable adverse impacts to local biota due to the very small amounts released."

However, as a best management practice, the drift rate and associated deposition of solids could be reduced by employing baffle-like devices, called drift eliminators."

Summary

- J19-1 The description incorrectly states that the proposed Jewett plant site is bordered by U.S. Highway 79 (US 79). Please revise the paragraph to indicate the plant site is bordered only by Farm-to-Market (FM) Road 39.
- J19-2 In Table S-3, the description indicates that the proposed Jewett injection site is located approximately 16 miles east of Fairfield in Freestone County. Please revise the description to also include the proposed injection site on the TDCJ property in Anderson County.
- The last entry in Table S-4 on this page mentions that the proposed injection targets are a "lower interval of the Delaware Mountain Group sandstones and an upper interval of Queen formation sandstones." This is ambiguous and could be misconstrued. Please clarify that the lower target is the Delaware Mountain Group (not a lower interval of the DMG) and the upper target is the lower part of the Queen Formation.
- O53-3 In Table S-4, the description incorrectly states that the proposed sequestration site for the Odessa site is "3 miles (4.8 kilometers) east of Fort Stockton." Please revise the description to state that the outer boundary of the injection reservoir area is more than 8 miles (12.9 kilometers) east of Fort Stockton, and the actual injection sites will be farther.
- TX5-1 In Figure S-14, the number of injection wells and plumes shown (10) doesn't match injection scenario mentioned in summary (at least 3 or 8 wells, depending on injection rate). Please clarify the discrepancies.
 - of exceedances of the SO2 PSD increments and Annual PM2.5 levels that approach the NAAQS at the Jewett site. These are higher than would be expected for the rural East Texas area. The ambient air quality data used for this analysis, described in Appendix E, indicates that all monitors are located in highly urbanized areas not representative of the Jewett area. Please consider the following recommended monitoring locations as more representative alternatives for the Jewett site: Kaufman (SO2, NOx, O3 and PM2.5) 80 mi.- would probably be the most representative and could replace Dallas North; Fayette County (SO2, NOx, O3 and PM2.5) 100 mi would be good second choice and probably should be used instead of Aldine: Tyler Airport (NOx and O3) would also be acceptable:

Alabama Coushatta (O3) - 90 mi. - but it has limited use do to the limited number of parameters

TCEQ - In Table S-12, regarding Air Quality – Modeling results suggest a relatively higher probability

the four sites, and Tables E-17 and E-18 of Appendix E list the same information for Jewett and Odessa, respectively, with additional information included as footnotes to the tables. For Jewett, the 3-hr concentration is noted to be the 618th maximum concentration, and the 24-hr concentration is noted to be the 88th maximum concentration. Probabilities of exceeding the short-term SO₂ increment (both 3-hr and 24-hr) are also presented with the listed concentrations. The same approach with different ranked concentrations is also presented for Odessa (33rd maximum concentration for the 3-hr concentration). Please clarify the rationale for selecting the predicted concentrations listed for the SO₂ plant upset scenarios.

TCEQ - In Table S-12 regarding Air Quality - The Table lists predicted concentrations from each of

J19-3

In Table S-12, regarding Physiography and Soils - Up to 73 acres within the Jewett power plant site are reportedly to be disturbed for transportation corridor infrastructure construction. This is almost 5 times more than at any other site and over 40 times higher than at the Odessa site. Please provide an explanation why this site is different from the other candidate sites or revise the estimate.

November 2007 13-92

TX5-2

measured.

TX5-3

the Odessa site will require approximately 3 to 6 stream crossings. No perennial streams exist within any of the proposed corridors for this site, and only a limited number of ephemeral draws could potentially be impacted by construction. There will be no CO2 pipeline crossings of perennial streams, except potentially along the ROW for the existing commercial CO2 pipeline from the plant site to the sequestration site. Please revise the description to distinguish between perennial stream crossings and intermittent or ephemeral stream crossings and if these occur within existing or new ROW.

In Table S-12, regarding Surface Water – The DEIS indicates that anticipated pipeline construction for

- In Table S-12 regarding Biological Resources The DEIS incorrectly suggests that primarily row crops would be lost to any new corridor construction for the Odessa site. Please revise the description to indicate that the affected area is primarily non-arable, brush lands.
- J19-4 In Table S-12, regarding Biological Resources The DEIS indicates that up to 63 miles of "high quality deer and turkey hunting ground" would be lost to utility corridor construction at the Jewett site. Please revise the description to clarify that pipeline construction is common in this area and would result in little or no long-term impact on hunting resources.
- TX5-4 Incomplete and Unavailable Information The DEIS incorrectly suggests that the disposition of the wastewater from the on-site sanitary wastewater treatment plants for the Jewett and Odessa sites is undetermined. Please revise the information to clarify that the on-site wastewater systems will be designed according to standard industry practice to ensure that no discharge occurs.
- J19-5 Table S-14 includes proposed power plants that are no longer being considered. Please remove references to Big Brown 3, Tradinghouse 3 & 4, and Lake Creek 3 power plants.
- Potential Cumulative Impacts for Alternative Sites (Jewett) The DEIS states that Texas is continuing to work on the restoration of the Trinity River. While this is true, the segments of the Trinity River near the proposed Jewett plant and sequestration sites are not currently listed as impaired for any water quality standards. Please revise the description to clarify that this portion of the Trinity River is not impaired.

Volume I

Under Table 2-3, the "Feature Heading: Sequestration site....", the DEIS fails to identify the secondary seal provided by the Midway Group. Please correct sentences to read: "Both the Woodbine and Travis Peak formations lie beneath a primary seal, the Eagle Ford Shale, which has a thickness of 400 feet (122 meters) and shales of the Midway Group secondary seal, which has a thickness of 700 feet (215 meters).... There are also over 0.4 mile (0.6 kilometer) of low permeability carbonates and shales, including the Midway Group secondary seal, above the Eagle Ford that create additional protection for shallow drinking water aquifers."

- J19-8 The description incorrectly states that the proposed Jewett plant site is bordered by U.S. Highway 79 (US 79). Please revise the paragraph to indicate the plant site is bordered only by Farm-to-Market (FM) Road 39.
- J19-9 In Table 2-3, regarding Jewett Site Descriptions Same comments as identified in SUMMARY, Table S-3.
- The last entry in Table 2.4 on this page mentions that the proposed injection targets are a "lower interval of the Delaware Mountain Group sandstones and an upper interval of Queen formation sandstones." This is ambiguous and could be misconstrued. Please clarify that the lower target is the Delaware Mountain Group (not a lower interval of the DMG) and the upper target is the lower part of the Queen Formation.

- In Table 2-4, regarding Odessa Site Description Same comments as identified in SUMMARY, Table **O53-7**
- In Figure 2.14, the number of injection wells and plumes shown (10) doesn't match any injection **O53-8** scenario. Please clarify the discrepancies.
 - TCEQ Under the heading, "Annual Monitoring Methods section," the DEIS incorrectly describes the #1 LiDAR technology. Please correct sentence to read "LiDAR is an aerial technique that uses laser pulse travel times from aircraft to land surface...."
- In Table 3-3, regarding Summary Comparison of Impacts Same comments as Table S-12 in **TX5-6** SUMMARY

Because local air quality monitoring data were not available for any of the alternative sites, monitoring data from the closest attainment area to each site were used as a surrogate data for the local background ambient air quality." Information regarding the ambient air data provided in Appendix E indicates that all of the monitoring stations are located in urban areas which are not representative of the rural plant sites in Texas. The Draft EIS then misuses the "high ambient concentrations" taken from the urban background monitors and states that the PM_{2.5} NAAQS would be approached at the proposed FutureGen sites. Please revise the Draft EIS to clarify how unlikely this scenario would be considering the very conservative estimates of ambient background concentrations. Please consider the following recommended monitoring locations as more representative alternatives for the Jewett site: Kaufman (SO2, NOx, O3 and PM2.5) - 80 mi.- would probably be the most representative and could replace Dallas North; Fayette County (SO2, NOx, O3 and PM2.5) - 100 mi - would be good second choice and probably should be used instead of Aldine; Tyler Airport (NOx and O3) would also be acceptable; Alabama Coushatta (O3) - 90 mi. - but it has limited use do to the limited number of parameters measured. Also, please consider the following recommended monitoring locations as more representative alternatives for the Odessa site: Although Odessa and Hobbs NM sites are good choices, El Paso is not. Other sites that might be used are Carlsbad NM (NOx, O3 and PM2.5) -110 mi, Artesia NM (SO2 and NOx) -130 mi., Lawton OK (O3) - 300 mi, and Big Bend (O3 and PM2.5) - 200 mi.

TCEQ - Air Quality – The DEIS indicates that "Air modeling was conducted to assess the potential for impacts to ambient air quality conditions at each site from operating the proposed power plant.

- On the last bulleted item on the page, the EIS mentions Lower Delaware Mountain Group and upper **O53-9** interval of Queen formation. Please clarify that the lower target is the Delaware Mountain Group (not a lower interval of the DMG) and the upper target is the lower part of the Queen Formation.
- Physiography and Soils The DEIS suggests that up to 73 acres within the Jewett power plant site are reportedly to be disturbed for transportation corridor infrastructure construction. This is almost 5 J19-10 times more than at any other site and over 40 times higher than at the Odessa site. Please provide an explanation why this site is different from the other candidate sites or revise the estimate.
 - Surface Water The DEIS describes the actions to be taken to control non-point pollution during #2 normal operations. Please revise this section to specify the requirement to obtain a Multi-Sector General Permit for industrial storm water control during post-construction operations.

Surface Water - The DEIS suggests that the "...Odessa sites would include underground crossings of surface waters by CO2 pipelines. In the unlikely event of a CO2 pipeline leak near one of these crossings, surface water impacts could include a reduction in pH and localized high concentrations of **O53-10** CO2 and H2S." There will be no CO2 pipeline crossings of perennial streams, except potentially along the ROW for the existing commercial CO2 pipeline from the plant site to the sequestration site. Please revise the description to distinguish between perennial stream crossings and intermittent or ephemeral stream crossings and if these occur within existing or new ROW.

November 2007 13-94

TX5-7

- The target seguestration formation shown as "Lower Delaware Mountain Group and upper interval of **O53-11** the Queen Formation" is incorrect. Please clarify that these should be Delaware Mountain Group (primary) and Lower Queen Formation (secondary)
- Table 3-7 includes proposed power plants that are no longer being considered. Please remove J19-11 references to Big Brown 3. Tradinghouse 3 & 4, and Lake Creek 3 power plants.
- TCEQ Potential Cumulative Impacts for Alternative Sites (Jewett) The characterization of the potential for new sources near the proposed Jewett power plant site implies a greater level of certainty than may actually exist. Please revise the DEIS to read, "As listed in Table 3-7, there are five coal-fueled power plants within a 50-mile (80.5-kilometer) radius of the proposed Jewett Power J19-12 Plant Site in various stages of planning and permitting. In addition, the NRG Limestone Electric Generating Station plans to add a lignite-fired boiler and 800-MW electric generating unit. Based on planning data, all of these plants could begin operation before the completion of the FutureGen Project."
- TCEQ Potential Cumulative Impacts for Alternative Sites (Jewett) The DEIS suggests that a cumulative air quality impact analysis would largely be driven by the combined emissions of the proposed facilities listed in Table 3-12 (proposed coal fired power plants near Jewett). If a full impacts analysis is required, it will be pollutant specific, and the Area of Impact (AOI) will be defined from the J19-13 project modeling. The emission inventory for the cumulative modeling analysis may include additional sources other than just the proposed coal fired power plant listed in Table 3-12. Please revise the description to indicate that the project modeling analysis will evaluate all sources of applicable pollutants within the AOI.
- Table 3-12 includes data for proposed power plant that are no longer being considered. Please J19-14 remove references to Big Brown 3, Tradinghouse 3 & 4, and Lake Creek 3 power plants.
- TCEQ Potential Cumulative Impacts for Alternative Sites (Jewett) The DEIS incorrectly implies that the emissions from new sources will necessarily result in adverse air quality impacts. Permit requirements should effectively prevent adverse air quality impacts from new sources. Please revise J19-15 the description to read, "Table 3-12 summarizes the air emissions estimated for these proposed power plants. Should the projects go forward, they would release tens of thousands of tons of criteria pollutants into the atmosphere."
- TCEQ Potential Cumulative Impacts for Alternative Sites (Jewett) The DEIS suggests that ambient concentrations of PM_{2.5} are much closer to the NAAQS. There is no ambient monitoring data in the Jewett area to support this statement. The Draft EIS misuses the "high ambient concentrations" taken J19-16 from the urban background monitors (Houston) and states that the PM2.5 NAAQS would be approached at the proposed FutureGen sites. Please revise the description to read, "Cumulative air emission from proposed facilities in the region would likely cause the PM_{2.5} concentrations to increase.
- TCEQ Potential Cumulative Impacts for Alternative Sites (Jewett) The DEIS incorrectly implies that the emissions from other proposed sources are expected to consume remaining PSD increments. Please revise the description to read, "While the FutureGen Project would emit pollutants, the levels J19-17 would be very small, and future air quality degradation in the region would be dominated by the other proposed power plants. The State has evaluated these projects and has determined that emissions increases in the ROI would not cause or contribute to a condition of air pollution.
- Table 3-13 incorrectly indicates that "Some surface water use would occur in Odessa, Jewett, and Tuscola. Impacts of water use are likely to be more important for the Odessa Site." No surface water **O53-12** will be used for either the Jewett or Odessa sites. Please revise the table to remove references to Jewett and Odessa surface water use.

NOVEMBER 2007 13-95

- In Table C.1-2, regarding State and Federal Regulatory and Permitting Requirements Table C.1-2 incorrectly cites 30 TAC 122 as the applicable state rule that would require compliance with New #3 Source Performance Standards (NSPS). Please revise the table to indicate that conformance with NSPS is required during New Source Review under 30 TAC 116.
- In Table C.1-2 regarding State and Federal Regulatory and Permitting Requirements Table C.1-2 incorrectly cites 30 TAC 113 as the applicable state rule that would require compliance with the #4 National Emissions Standards for Hazardous Air Pollutants (NESHAP). Please revise the table to indicate that conformance with NESHAP is required during New Source Review under 30 TAC 116.
- In Table C.1-3 regarding State and Federal Regulatory and Permitting Requirements Table C.1-3 incorrectly cites 30 TAC 106 as the applicable state rule that would require an Air Construction Permit #5 if a federal PSD permit is not necessary. Please revise the table to indicate that State New Source Review requirements are covered by 30 TAC 116, although 30 TAC 106 is referenced regarding General Permit requirements.
- In Table C.1-3 regarding State and Federal Regulatory and Permitting Requirements Table C.1-3 incorrectly indicates that 30 TAC 122 would require a state Air Operating Permit to be issued to a minor source if it is determined that a Title V operating permit under the federal CAA would not be TX5-8 required. Please revise the table to clarify that while 30 TAC 122 codifies the Texas rules necessary to implement the delegated federal Title V program, Texas has not established any additional state operating permit requirements not mandated by federal statute.
- In Table C.1-3 regarding State and Federal Regulatory and Permitting Requirements Table C 1-3 cites requirements for a Hydrostatic Test Discharge Permit for Texas but does not include any similar TX5-9 requirement for Illinois. Please revise the table to show comparable regulatory information for both states, as applicable.
- In Table C.1-3 regarding State and Federal Regulatory and Permitting Reguirements Upon TX5-10 delegation of the NPDES program, Texas adopted the Texas Pollution Discharge Elimination System (TPDES) program. Please revise the table to reference TPDES, rather than NPDES, requirements.
- In Table C.1-3 regarding State and Federal Regulatory and Permitting Requirements Table C 1-3, in reference to Solid Waste Management, On-Site Disposal of Nonhazardous Industrial Solid Waste (30 TAC Ch. 335), inappropriately describes requirements for the permitting of hazardous waste disposal. TX5-11 The disposal or treatment of hazardous waste is not anticipated on the FutureGen site, and associated permitting should not be applicable. Please revise the table to clarify that on-site disposal of nonhazardous waste does not require a permit in Texas.
- IRRC In Table C.1-3 regarding State and Federal Regulatory and Permitting Reguirements Table C 1-3, in reference to Underground Injection Control Permit includes typographical errors. Please TX5-12 revise the table to change "Texas Council on Environmental Quality" to "Texas Commission on Environmental Quality" and the term "projective" of oil, gas or geothermal resources in the second sentence to "productive."
 - Risk Assessment Methodology The appendix does not include a description of the methodologies or #6 assumptions used to assess the Total Cancer Risk and Total Hazard Coefficient. Please revise the appendix to describe these methodologies.

TCEQ - Air Modeling Protocol - The appendix notes that the TCEQ pre-processed AERMET data are required in AERMOD modeling analyses. These AERMET pre-processed data are not required. The meteorology used for Texas is conservative screening meteorology--predicted concentrations, particularly long-term averages, will be higher than would be expected if more refined surface roughness length values were used. An applicant can always run AERMET with the proper technical justification for representative selections of Albedo, Bowen Ratio, and surface roughness length in AERMET.

TX5-13

Please revise the following text in section E.3.2.1:

"The Texas Commission on Environmental Quality's (TCEQ) Emissions Banking Air Dispersion Modeling Team (ADMT) (EBMT) has prepared AERMOD meteorological data sets that are required to can be used for air dispersion modeling in the state of Texas."

"The preprocessed meteorological data sets provided by TCEQ incorporate conservative appropriate values of the above three surface characteristics."

- TCEQ In Table E-8 regarding Air Modeling Protocol The appendix lists the Jewett Land Use J19-18 Characterization by season. The "winter" table is incomplete (only lists sectors 1,2,5,6 out of a total of 12 sectors). Please revise this table to include all sectors or explain the discrepancy.
- TCEQ In Table E-9 regarding Air Modeling Protocol In Table E-9 for Odessa, the "annual" table **O53-13** lists an average Bowen Ratio value that does not seem consistent with the 12 sector average values. Please revise the table to correct the annual average Bowen Ratio value.
 - pollutants monitored at these locations ..." and indicates that "The stations selected are in proximity to the Jewett site." It further includes Table E-11 which "presents the representative yet conservative background for these criteria pollutants for the proposed Jewett site." Please consider the following recommended monitoring locations as more representative alternatives for the Jewett site: Kaufman (SO2, NOx, O3 and PM2.5) - 80 mi. - would probably be the most representative and could replace Dallas North; Fayette County (SO2, NOx, O3 and PM2.5) - 100 mi - would be good second choice and probably should be used instead of Aldine; Tyler Airport (NOx and O3) would also be acceptable; Alabama Coushatta (O3) - 90 mi. - but it has limited use do to the limited number of parameters measured.

TCEQ - Air Modeling Protocol - The DEIS lists "The nearest ambient monitors to the site and the

- TCEQ In Table E-11 regarding Air Modeling Protocol The appendix lists background ambient air J19-20 quality for Jewett which is not consistent with the corresponding table in Volume 2, Table 6.2-2. Please revise this information to be consistent or explain the discrepancies.
 - pollutants monitored at these locations ..." and indicates that "The stations selected are in proximity to the Odessa site." It further includes Table E-12 which "presents the representative yet conservative background for these criteria pollutants for the proposed Odessa site." Please consider the following recommended monitoring locations as more representative alternatives for the Odessa site: Although Odessa and Hobbs NM sites are good choices. El Paso is not. Other sites that might be used are Carlsbad NM (NOx, O3 and PM2.5) -110 mi, Artesia NM (SO2 and NOx) -130 mi., Lawton OK (O3) -300 mi, and Big Bend (O3 and PM2.5) - 200 mi.

TCEQ - Air Modeling Protocol - The DEIS lists "The nearest ambient monitors to the site and the

TCEQ - In Table E-12 regarding Air Modeling Protocol - The appendix lists background ambient air Iquality Odessa which is not consistent with the corresponding table in Volume 2. Table 7.2-2. Please revise this information to be consistent or explain the discrepancies.

November 2007 13-97

J19-19

O53-14

Volume II

- J19-21 The DEIS incorrectly cites table references. Please correct second sentence to read "Key features of the Jewett Site are listed in Table 6.1-1."
- The DEIS incorrectly cites table and figure references. Please correct last sentence to read "Following" J19-22 Table 6.1-1, Figures 6.1-1, 6.1-2, and 6.1-3 illustrate..."

Table 6.1-1, under "Feature Heading: Sequestration site....", fails to identify the secondary seal

- provided by the Midway Group. Please correct sentences to read: "Both the Woodbine and Travis Peak formations lie beneath a primary seal, the Eagle Ford Shale, which has a thickness of 400 feet J19-23 (122 meters) and shales of the Midway Group secondary seal, which has a thickness of 700 feet (215 meters).....There are also over 0.4 mile (0.6 kilometer) of low permeability carbonates and shales, including the Midway Group secondary seal, above the Eagle Ford that create additional protection for shallow drinking water aguifers."
- The description incorrectly states that the proposed Jewett plant site is bordered by U.S. Highway 79 (US 79). Please revise the paragraph to indicate the plant site is bordered only by Farm-to-Market J19-24 (FM) Road 39.
- J19-25 In Table 6.1-1 regarding Jewett Site Features Same comments as shown for Summary, Table S-3
- TCEQ Operational Impacts The DEIS notes an amount of annual mercury predicted by AERMOD to be deposited and within a certain distance from the project site. However, given the units J19-26 presented, this seems to be the annual ground-level concentration predicted by AERMOD. Please revise these statements to reflect "ground-level concentrations" rather than "deposition."
- The DEIS incorrectly indicates that the average annual precipitation at the Jewett site is "about 15 inches." Please revise the average annual precipitation to approximately 43 inches to more J19-27 accurately reflect meteorological conditions in the area.
- In Table 6.3-1 regarding Seasonal Weather Data The weather precipitation data in the table is J19-28 incorrectly labeled. Please revise the table to clarify that this reflects "Average Monthly Precipitation" rather than "Precipitation."
 - Figure 6.4-1, has been constructed using only those wells that were assigned API numbers by the Railroad Commission of Texas (RCT). BEG identified an additional category of oil and gas wells in the RCT database that have location coordinates, but which have not been assigned an API number. There are 11 non API-numbered wells (shapefile name: Wells RRC AreaofInterest HOB, shp) located within the 50-Year (1.7 mile) radius circles around the three Jewett Site injection wells. Hence there are a total of 46 wells within the defined ROI.

Please note that figure 6.4-1 uses the number 35 for wells within the Jewett ROI, whereas all text in the EIS uses the number 57 for wells within the Jewett ROI. In both cases, the number of wells should be 38 for the Woodbine ROI and 46 for the combined Woodbine and Travis Peak ROI. Please locate this data entry error throughout the document and correct.

- The plume radius indicated in the legend of Figure 6.4-1 is inconsistent with Section 6.4.1.1 Region of Influence, where the ROI for subsurface is defined as: Numerical modeling indicates that the plume J19-30 radius associated with injecting 2.8 million tons (2.5 MMT) per year for 20 years would be 1.7 miles (2.7 kilometers)..., Please correct the legend to read: "Jewett Sequestration Site 20-Yr plume at 2.5 MMT/year (1.7 Mile radius)"
- Figure 6.4-2, incorrectly characterizes the Midway Group. The 700 ft (215 meter) thick Midway Group is actually all marine shale except for 10-30 foot thick sands in the top 50-100 feet. Please show that J19-31 this unit should be depicted as shale in the stratigraphic column shown in Figure 6.4-2.

NOVEMBER 2007 13-98

J19-29

- J19-32 Figure 6.4-2, fails to indicate that the Midway Group is a distinctly defined secondary seal or ultimate seal overlying the injection horizons and Eagle Ford primary seal. Please add blue shading on the right hand side of the figure corresponding to the Midway Group to show this as a seal.
- J19-33 | Figure 6.4-2 indicates that the drinking water aquifer extends down to depths of approximately 1,300 feet, which corresponds to the base of the Wilcox strata. The drinking water aquifer does not extend down in to strata of the Midway Group. Please correct this inconsistency.
- J19-34 In Figure 6.4-2, under Explanation, incorrectly indicates that the information on the geologic column is mostly based on seismic profile of the Northern Injection Site. Please correct the "note" to read: "Note: Geologic column mostly based on a geophysical log of Well 42161316290000"
- The DEIS fails to identify the secondary seal provided by the Midway Group. Under the section heading: "Geological Resources in the Jewett Area," please correct the third paragraph to read: "The primary sequestration reservoir a the site is the Woodbine formation, which is overlain by the Eagle Ford shale primary seal occurring at a depth of approximately 0.8 mile (1.3 kilometers) below the ground surface. The Woodbine is also overlain by the Midway Group secondary seal occurring at a depth of approximately 0.25 mile (0.4 kilometer) below ground surface."
- Under section heading: "Geological Resources in the Jewett Area," third paragraph, please correct sentence to read: "It is reported that up to 46 known wells penetrate the Eagle Ford Shale that lie within the footprint of the 20-year 2.8 million tons (2.5 MMT) per year plume (radius of 1.7 miles [2.7 kilometers]) (FG Alliance, 2006c)."
- J19-37 The DEIS fails to identify the secondary seal provided by the Midway Group. Under section heading Seals, Penetrations, and Faults, subsection heading Primary Seal, please correct sentence to read: "The primary caprock seal for the Jewett Sequestration Site is the Eagle Ford Shale."
- J19-38
 The DEIS incorrectly identifies the number of known wells that penetrate the primary seal. Under section heading Seals, Penetrations, and Faults, subsection heading Secondary Seals, second paragraph, please correct second sentence to read, "Thirty-eight wells that penetrate the primary seal are located within the maximum plume footprint of the two Woodbine CO₂ injection wells"
- The DEIS fails to identify the secondary seal provided by the Midway Group. Under section heading Seals, Penetrations, and Faults, subsection heading Secondary Seals, third paragraph, please add sentence to end of paragraph: "The ultimate seal at the Jewett Sequestration Site is provided by shales of the Midway Group secondary seal, which is 700 feet (215 meters) thick and lies below the base of the freshwater aquifer."
- The DEIS incorrectly identifies the number of known wells that penetrate the primary seal. Under section "Operational Impacts, subheading Sequestration Site," please correct last paragraph to read: "Forty-six wells are reported to penetrate the primary seal, the Eagle Ford Shale within the 20-Yr, 2.5 MMT per year ROI." Also, please delete the reference because number is incorrect in the FG Alliance (2006) document.
- J19-41 Physiography and Soils, Transportation Corridors The DEIS indicates that "Approximately 48 to 73 acres (19 to 30 hectares) of soil would be impacted by proposed road construction and improvements" at the Jewett site. Please provide an explanation why this site is different from the other candidate sites or revise the estimate.
- The second entry in Table 7.1-1 on this page mentions that the proposed injection targets are a "lower interval of the Delaware Mountain Group sandstones and an upper interval of Queen formation sandstones." This is ambiguous and could be misconstrued. Please clarify that the lower target is the Delaware Mountain Group (not a lower interval of the DMG) and the upper target is the lower part of the Queen Formation."

- O53-17 In Table 7.1-1 regarding Odessa Site Features Same comments as shown for Summary, Table S-4
- O53-18 In Figure 7.1-3, the number of injection wells and plumes shown (10) doesn't match any injection scenario. Please clarify discrepancies.
- O53-19 Affected Environments The DEIS incorrectly indicates "The proposed (Odessa) injection site is located ... approximately 3 miles (4.8 kilometers) east of Fort Stockton." Please revise the description to clarify that the outer boundary of the injection reservoir area is actually more than 8 miles from Fort Stockton, and actual injection wells will be farther.
- TCEQ Operational Impacts The DEIS notes an amount of annual mercury predicted by AERMOD to be deposited and within a certain distance from the project site. However, given the units presented, this seems to be the annual ground-level concentration predicted by AERMOD. Please revise these statements to reflect "ground-level concentrations" rather than "deposition."
- The DEIS incorrectly indicates that the average annual precipitation at the Odessa site is "about 5 inches." Please revise the average annual precipitation to approximately 15 inches to more accurately reflect meteorological conditions in the area.
- In Table 7.3-1 regarding Seasonal Weather Data The weather precipitation data in the table is incorrectly labeled. Please revise the table to clarify that this reflects "Average Monthly Precipitation" rather than "Precipitation."
- O53-23 The meaning of "sandstone carbonate" in the third paragraph is unclear. Please clarify if this is referring to sandstones and carbonates (separate units) of the Trinity Group.
- The meaning of the statement "The depth interval of the injection reservoir for the lower Queen Formation is between approx. 0.5 to 1.0 mile for the Delaware Mountain Group." Is unclear. Please clarify statement.
- This section states that 4 wells are required for lower injection rate and 10 for higher; summary document says at least 3 wells are required for lower rate and at least 8 for higher rate. Please clarify this inconsistency.
- Wetlands The DEIS states "No areas potentially subject to Section 404 jurisdiction are located within the CO2 pipeline corridor east or west of the proposed (Odessa) power plant site." However, only one CO2 pipeline is proposed to connect to the existing pipeline located east of the plant site. This Ector County pipeline segment should not be confused with the two pipeline corridors that have been proposed coming from existing CO2 pipelines east and west of the injection reservoir in Pecos County. Please revise the text to clarify this description.

Final Risk Assessment Report

- TX5-14 In Table 2-1 regarding Summary of Surface and Subsurface Features of Four Candidate Sites The Climate data for the Jewett and Odessa sites, labeled as "Range of Seasonal Precipitation," is incorrect and actually reflects monthly seasonal averages. Please revise the table to reflect actual annual averages, comparable to the Illinois data, of approximately 42.6 inches for Jewett and 14.9 inches for Odessa.
- TX5-42 In Table 2-1 regarding Summary of Surface and Subsurface Features of Four Candidate Sites The Surface Water Resources information incorrectly identifies the lake near the Jewett site as "Lake Limonite." Please revise the description to correctly name the lake as Lake Limestone, rather than Lake Limonite.

- In Table 2-3 regarding Weather Information for Odessa, TX The table incorrectly labels the weather data. Please revise the table to clarify that the values represent "Average Monthly Precipitation" rather than Precipitation; and "Average Wind Speed" rather than Wind Speed for each season.
- Offsite Populations The DEIS states that for the Odessa site "Fort Stockton is about 8 miles (13 kilometers) west of the injection site, although there may be a shorter distance between the nearest of the 10 injection wells and the town, depending on the exact location of the wells." Please revise the description to clarify that Fort Stockton is actually more than 8 miles from the outer boundary of the estimated maximum extent of the injection reservoir and that the exact well locations will be farther, not nearer, to the town.
- Key Factors Affecting Risk Assessment The DEIS incorrectly states that populated areas are within 8 miles of the CO2 injection site for Odessa. Please revise the description to clarify that Fort Stockton is the closest populated area and is more than 8 miles from the outer boundary of the estimated maximum extent of the projected injection reservoir and that the exact well locations will be farther, not nearer to town.

G10. FutureGen Texas Team (Walden, Steven – Walden Consulting)	
Response to Comment #1:	Section 2.5.2.2 was revised as follows: "LiDAR is an aerial technique that uses laser pulse travel times from an aircraft to the land surface to obtain high resolution topography data."
Response to Comment #2:	Section 3.1.7 was revised to read, "For all sites there would be a requirement to obtain a Multi-Sector General Permit for industrial stormwater control during post-construction operations."
Response to Comment #3:	Table C.1-2 has been revised to cite "30 TAC 116" was revised to "30 TAC 113" under NESHAP."
Response to Comment #4:	Table C.1-2 has been revised to cite "30 TAC 116" instead of "30 TAC 106" under the Air Construction Permit.
Response to Comment #5:	Table C.1.3 has been revised to cite "30 TAC 116" instead of "30 TAC 106".
Response to Comment #6:	The methodologies and assumptions are presented in the Risk Assessment Report. The Risk Assessment Report is included with the EIS.

NOVEMBER 2007 13-102



UNITED STATES ENVIRONMENTAL PROTECTION AGENCY WASHINGTON, D.C. 20460

JUL 2 6 2007

OFFICE OF ENFORCEMENT AND COMPLIANCE ASSURANCE

Mr. Mark L. McKoy NEPA Document Manager FutureGen Project National Energy Technology Laboratory U.S. Department of Energy P.O. Box 880, Morgantown, WV 26507–0880

Dear Mr. McKoy:

In accordance with our responsibilities under Section 309 of the Clean Air Act and the National Environmental Policy Act (NEPA), the Environmental Protection Agency (EPA) has reviewed the Department of Energy's (DOE) FutureGen Project Draft Environmental Impact Statement (EIS) (CEQ# 20070213). Our general comments are highlighted below.

The FutureGen Project was conceived to support the initiatives and recommendations of the National Energy Policy issued in May 2001. This included research, development, and demonstration programs with goals to develop and demonstrate coal power systems with near zero environmental emissions, while maintaining low production costs. In addition, this project supports the President's announcement emphasizing the need for the FutureGen Initiative, and other federal initiatives such as the National Climate Change Technology Initiative and the Hydrogen Fuel Initiative. These initiatives aim to reduce the Nation's output of greenhouse gas emissions from coal-fired energy production, to improve the global environment, and to provide advanced technologies to meet the world's energy needs.

Through this project, DOE proposes to provide federal funding to the FutureGen Alliance, Inc. for the design, construction, and operation of the first coal-fueled plant to produce electricity and hydrogen (H₂) with geologic sequestration of carbon dioxide. The current foreign government pledges of \$80 million in addition to DOE's funding account for 74 percent of the net cost of the project. The goal is to prove the technical feasibility and potential economic viability of co-production of electricity and H₂ fuel from coal, while capturing and sequestering CO₂ and greatly reducing other air emissions. Another goal is to verify the effectiveness, safety, and permanence of CO₂ stored in geologic formations. The long-term benefit would be to test advanced power generation systems using Integrated Gasification Combined Cycle technology at a sufficiently large scale to allow industries and utilities to assess the project's potential for commercial application.

Internet Address (LIRI) . http://www.ana.gov

While there are existing power plants that capture CO₂, in order to meet the FutureGen Project objectives, DOE requires advancements in the facility's design, experimentation in a near-laboratory setting, and operational technology development. These advancements would be more appropriate for a research platform, such as the FutureGen Project, rather than an existing commercial power plant. Major components needed to support the proposed project include:

- A power plant site and plant infrastructure;
- A sequestration site for CO₂ injection wells-related infrastructure, with a deep saline formation (i.e., the geologic formation where CO₂ would be stored);
- Utility connections and corridors (e.g., water supply, sanitary wastewater, electric transmission, natural gas pipelines, and CO₂ pipelines); and
- Transportation routes (rail and truck).

DOE has identified four reasonable alternative sites and will determine which sites, if any, are acceptable to host the project. The four sites include Mattoon, Illinois; Tuscola, Illinois; Jewett, Texas; and Odessa, Texas. If DOE approves more than one site, the host site will be selected by the Alliance. After the host site is selected, the Alliance will conduct additional site characterization studies, prepare a site-specific design (including any design modifications that would reduce risks), and obtain relevant environmental, utility, and operational permits for the project. EPA understands that based on the results of the additional site-characterization and site-specific preliminary design, DOE will re-examine the potential risks as part of a Supplemental Analysis or a Supplemental EIS before proceeding with funding for construction. A supplemental EIS may be required if there are substantial changes to the proposed action or significant new circumstances or information relevant to environmental concerns.

Comments/Recommendations

General

The draft EIS indicates in several sections that FutureGen will use injection wells permitted as Class V (experimental) wells under EPA's Underground Injection Control program. While this is appropriate under the current regulatory structure, EPA is developing a strategy that may determine how large-scale, and commercial-scale, geologic sequestration projects will be permitted in the future. A new management framework for geologic sequestration injection wells may establish a totally new class of injection wells, with requirements tailored specifically for CO2 geologic sequestration. It may become advantageous for injection wells related to FutureGen to be permitted under such a classification scheme. EPA will continue to develop this framework over the next several years, as data are collected from the pilot-scale and demonstration-scale geologic sequestration projects, and from research and development efforts led by DOE and their Regional Sequestration Partnerships.

#1

2

#2

#3

#4

G11. U.S. Environmental Protection Agency (Anne Norton Miller)

Cumulative Impacts

Cumulative impacts can result from individually minor but collectively significant actions taking place over a period of time. In making this determination, some basis should be established for consideration for the appropriate delineation of both spatial and temporal boundaries, identifying "reasonably foreseeable future actions" surrounding the proposed action. The draft EIS identifies the spatial boundary of cumulative impacts (within a 50-mile radius). However, the temporal boundary of the impacts is not clear. DOE expects the plant would operate for at least 20 to 30 years, and potentially up to 50 years. The draft EIS indicates that this project would potentially use up 1.6 billion gallons of water/year and that much of this water may be lost to the local area and downstream consumers. For this reason, EPA recommends that the cumulative impacts of water use be evaluated for at least the potential 50-year operational life of the project.

Protecting Underground Sources of Drinking Water

The draft EIS discusses public "water supply aquifers," "potable drinking water aquifers" and "near-surface freshwater aquifers" without defining what these terms mean. The Safe Drinking Water Act defines underground sources of drinking water and describes how they must be considered under the Underground Injection Control program. We suggest that the final EIS contain a definition for each of the three types of aquifers that are discussed.

Wetlands

EPA recommends that the draft EIS provide more details on how many wetlands may be impacted at each alternative site. For example, a table of direct and indirect impact acreages would be useful. For each location alternative, we recommend describing specific mitigation where impacts cannot be avoided; that is, the location of potential mitigation sites, wetland type, and ratios.

Base on the above issues we have rated the draft EIS Environmental Concerns/Insufficient Information (EC-2), (see enclosed "Summary of EPA Rating System").

November 2007 13-105

3

We appreciate the opportunity to review this draft EIS. We look forward to reviewing the final EIS related to this project. The staff contact for the review is Marthea Rountree and she can be reached at (202) 564-7141.

Sincerely,

Anne Norton Miller

Director

Office of Federal Activities

Enclosure:

Summary of EPA Rating System

November 2007 13-106

4

Response to Comment #1:

DOE understands that the Class V well classification cited in the EIS is appropriate under the current regulatory structure, but these regulations are subject to change in the future as more information is gained from pilot and demonstration-scale geologic sequestration projects.

Response to Comment #2:

While it would be appropriate to quantify water use for a 50-year period, it is generally difficult to obtain information on future projects over that timeframe. However, additional literature search was conducted and text was added to address the long-term use of groundwater aquifers in the regions surrounding the power plant sites. In Illinois, information regarding projected use of the Mahomet aquifer through 2020 was added. For the Texas sites, information from the 2007 State Water Plan was incorporated where statistics on water use projected until 2060 were presented.

Response to Comment #3:

DOE has replaced the phrases "potable aquifers", "potable water aquifers", "drinking water aquifers," "near-surface fresh water aquifer," and other phrases having the same meaning with the phrase "underground sources of drinking water," unless the context or source information indicates that something other than the regulation protected aquifers are being discussed. In particular, changes were made in Section 3.1.6 of the EIS. As a conservative measure, all aquifers are assumed to be legally protected underground sources of drinking water (USDWs) unless otherwise indicated by source document information or regional information about ground water salinity. DOE has made changes globally in the EIS in accordance with the guidance given here.

Response to Comment #4:

As discussed during the July 23rd, 2007 meeting between EPA and DOE regarding EPA comments/clarifications on the FutureGen EIS document, a Supplement Analysis will be required once the site is selected. Currently, the EIS document relies on a combination of wetland delineation and National Wetland Inventory (NWI) mapping to characterize wetland types, locations, and to determine potential impacts.

As indicated within the EIS Section 3.1.8, wetlands have been assessed at all four proposed sites; "DOE assessed the potential impacts to wetland and floodplain resources based on field verification (wetland delineation) and National Wetland Inventory (NWI) mapping. The Mattoon and Tuscola sites included field verification for the power plant sites and other project components (e.g., utility corridors), allowing for quantitative analysis using potential acreage (hectares) of impacts. The Jewett and Odessa sites included field verification for only the proposed power plant sites and relied on NWI mapping for all other project components, allowing for a qualitative assessment limited to wetland type occurring within the project component areas." This level of wetland analysis is further emphasized within each site-specific chapter (Sections 4.8.2.1; 5.8.2.1; 6.8.2.1; and 7.8.2.1).

The EIS tabulates impacts of wetlands (upper bounds scenario) that may occur from the construction of the power plant. Table S-12 and Table 3-3, notes the following wetland acreages at the power plant sites which could potentially be impacted – Mattoon: 0.05 acres low quality farm pond; Tuscola: None; Jewett up to 2 acres low quality wetlands, up to 0.1 acre moderate quality wetlands, and up to 18 acres low quality ponds; and Odessa: None. As also indicated in Table S-69 and Table 3-3 "Site design and layout would avoid impacts to wetlands that are on the site…." Wetland delineations have been conducted along both Mattoon and Tuscola utility corridors allowing for the tabulation of

wetland impacts (worse case scenario) which may occur from construction of utilities have been included in Table S-12 and Table 3-3, "Mattoon: up to 29.2 acres; Tuscola: up to 5 acres." As detailed information (wetland delineation) regarding the utility corridors is not available for the Texas sites, DOE used the best available information (NWI mapping). Since NWI mapping is less accurate than field-verified wetlands information, the primary data that can be extracted from NWI mapping is the potential for wetland presence and the type of wetlands that can be expected in the area. For this reason, the EIS used the NWI mapping to determine the presence (number of potential wetlands affected) and wetland type within an approximately 800-foot corridor for the proposed water supply pipelines and an approximately 700-foot corridor for the proposed CO₂ pipelines. Overall, the NWI mapping indicates that wetlands within both Texas Sites are less than 0.5 acre, with the exception of a few wetland complexes associated with streams, or larger man-created surface water impoundments. Impacts to these larger wetland systems would most likely be avoided through directional drilling or through shifting pipeline alignments. Impacts to the smaller wetland systems (less than 0.5 acre) within the 700 to 800 foot corridor study areas could be avoided through the design process. Field verification would be required of all corridors once the respective site was selected. Regardless, impacts to these wetlands would be mitigated through the Section 404 permitting process. (Jewett – USFWS. 1988. National Wetland Inventory Maps for Buffalo, Butler, Jewett, Donie, Keechi, Lanely, Long Lake, Tennessee Colony, Turlington, and Yard, Texas, quadrangles; Odessa – USFWS. 1994. National Wetland Inventory Maps for Amburgey Ranch, Andrew, China Ranch, Clabber Hill Ranch, Cowden Place, Douro, East Mesa, East Mesa SW, Florey, Goldsmith, Kermit, NW, Metz, Monohans, North Cowden. Panther Dluff, Penwell, Pyote East, Red lakes, Saddle Butte, Seminole SE, Versue and Wheeler).

All four alternative sites have low quality of wetlands and low abundance of wetlands occurring throughout the potential project areas (either impacted by farming or mining activities). A majority of wetlands could be avoided through design and best management practices, and the mitigation required through Section 404 permitting. Therefore, it is DOE's opinion that the level of wetland analysis and evaluation of potential impacts discussed in the EIS provides sufficient data to consider potential wetland impacts and mitigation for each alternative and a reasoned alternative choice even though some data is lacking. Furthermore, the EIS acknowledges areas in which wetland data is lacking or where further studies are required throughout the document. Table S-12 and Table 3-3 (Jewett and Odessa) "Wetland delineation required for verification;" Section 3.1.8 (Jewett and Odessa) "With the exception of wetlands at the power plant site, all other areas would require a wetland delineation to verify wetland mapping." This is further emphasized in Section 3.1.8 (see quote above) and within Sections 6.8 and 7.8 of the EIS.

EPA's request for specific "mitigation where impacts cannot be avoided; that is, the location of potential mitigation sites, wetland types and ratios..." would require a wetland impact determination and specific wetland mitigation measures that are negotiated during the Section 404 permitting process. The USACE emphasizes avoidance, minimization of wetland impacts followed by mitigation of those impacts. During the permitting process, the actual design and construction footprint for both the power plant and associated utilities would be known and could be adjusted (i.e., shift in corridor alignment) to avoid or minimize impacts.

Mattoon, Illinois Table of Comments

M1.	Ashworth, Larry	13-111
M2.	Donnell, Tom	
M3.	Mattoon Schools (Lilly, Larry D.)	
M4.	Daily, Bruce	
M5.	Upchurch Group (Dwiggins, Mark)	
M6.	Gire, Jim	13-123
M7.	Freeland, D.	13-126
M8.	Roytek, Phyllis Rita	13-128
M9.	Mattoon Fire Department (Strader, Mitch)	13-130
M10.	Crossroads Workforce Investment Board (Thompson, Kyle)	13-132
M11.	U.S. Representative Timothy Johnson (Bloomer, Phil)	13-134
M12.	Illinois Department of Commerce and Economic Opportunity (Lavin, Jack)	13-136
M13.	Illinois State House of Representatives (Rose, Chapin)	13-141
M14.	City of Sullivan (Short, Ann)	13-143
M15.	Coles Together (Griffin, Angela)	13-145
M16.	Metzger, Kent	13-147
M17.	Crossroads Workforce Investment Board (McShane, Jim)	13-153
M18.	Illinois Coal Association (Gonet, Phil)	13-155
M19.	International Brotherhood of Electrical Workers Local 146 (Taylor, John)	13-157
M20.	Bell, Jim	13-159
M21.	FutureGen Illinois Team (Swager, Ronald - Patrick Engineering) (The complete	comment
	document submitted to DOE is shown in G8)	13-161

Commentor (Alphabetical)	Commentor #
Ashworth, Larry	M1
Bell, Jim	M20
City of Sullivan (Short, Ann)	M14
Coles Together (Griffin, Angela)	M15
Crossroads Workforce Investment Board (McShane, Jim)	M17
Crossroads Workforce Investment Board (Thompson, Kyle)	M10
Daily, Bruce	M4
Donnell, Tom	M2
Freeland, D.	M7
FutureGen Illinois Team (Swager, Ronald – Patrick Engineering)	M21
Gire, Jim	M6
Illinois Coal Association (Gonet, Phil)	M18
Illinois Department of Commerce and Economic Opportunity (Lavin, Jack)	M12
Illinois State House of Representatives (Rose, Chapin)	M13

NOVEMBER 2007 13-109

International Brotherhood of Electrical Workers Local 146 (Taylor, John)	M19
Mattoon Fire Department (Strader, Mitch)	M9
Mattoon Schools (Lilly, Larry D.)	M3
Metzger, Kent	M16
Roytek, Phyllis Rita	M8
U.S. Representative Timothy Johnson (Bloomer, Phil)	M11
Upchurch Group (Dwiggins, Mark)	M5

NOVEMBER 2007 13-110

M1. Ashworth, Larry

From: Angela Griffin [mailto:angela@colestogether.com]

Sent: Tuesday, June 26, 2007 12:40 AM

To: Swartz, Lucy L; Debra Walker

Subject: Names

You asked for the names of the people I've talked to who had questions.

#1 Larry Ashworth - said his questions were coming from Bruce Daily

Tom Donnell – said his questions were coming from Bruce Daily. Tom is a huge advocate of the project and friend to Bruce Daily. Tom has tried to convince Bruce this project is in the public's best interest. He provide Bruce's questions to me in an effort to have them addressed to give Bruce a higher degree of comfort with th project. However, when I left a message for Bruce to offer one-on-one time with Gretchen, he didn't call back

Tom is a Director on the Coles County Farm Bureau and presented the Resolution to support the project to tl Farm Bureau (which was passed).

Angela Griffin
President
Coles Together
400 Airport Road
Mattoon, IL 61938
217-258-5627 -phone
217-254-1369 - cell
217-235-9492 - fax
angela@colestogether.com
www.colestogether.com

M1. Ashworth, Larry

Response to Comment #1:

Comment noted and will be included in the Administrative Record of the EIS.

M2. Donnell, Tom

Public Hearing Oral Comment (see full transcript in Appendix K)

```
TOM DONNELL: Thank you. I'll try to be brief.
                     I've had a long day. I buried my very best friend of 53
               3
                     years today, but I feel so strongly about this project that
                     I came here tonight.
                           There are some other farmers in the audience that
               6
               7
                    will speak in event we have a lot of negative talkers.
               8
                    Otherwise, I'll be the only farmer, I guess, that will be
               9
                     speaking. They allowed me to speak, because I like to
               10
                    talk.
                           Okay. The EIS states that 200 acres of farmland will
               11
              12
                    be converted for use for the power plant site. As a farmer
#1
                     and a member of the Coles County Farm Bureau, I have no
              13
                     objection to this, particularly in light of the fact that
              1.5
                    the use is to construct and demonstrate that we could use
              16
                    coal efficiently without contributing to greenhouse gas
               17
                    emissions.
               18
                           Keep in mind that a lot of this land can still be
              19
                    used for farm services. Also, for anyone who is concerned
              20
                     about loss of farmland, putting the project in Mattoon
                    ultimately converts less farmland because Mattoon is the
              21
                    only proposed site that can accommodate the injection well
              22
               23
                    on-site for the CO-2.
               24
                           Almost everything has been covered here tonight
  0047
                    except one thing; and Mr. Oliver stated this or touched on
               1
                    it when he spoke. Mr. Oliver stated that we, that we want
                    to use this technology around the globe in all types of
               3
                     weather and all climates, South Africa, India, China, South
               5
                     Korea, Japan. You name it.
                           300 days ago I spoke here and I brought up something
               7
                    very important. Illinois has different types of weather.
                    We have extreme cold. We have extreme hot and humid. Our
               8
               9
                     competing state has the same type of weather all the time.
               10
                     The same boring, long weather all the time.
               11
                                          (Laughter.)
               12
                           So if we want to prove that this can be used around
               13
                     the world, we need to locate it in Illinois.
              14
                           I am really amazed at the folks that put together the
              15
                     Environmental Impact Statement. In 21 simple page, they
                    put a lot of information in here. But looking at this
                    statement, I have to wonder why we have to bother to hold a
              17
                    hearing here tonight; because, obviously, the two Texas
              18
               19
                     sites just don't qualify.
               20
                                          (Laughter.)
               21
                           Read the statement and you'll see what I mean.
               22
                           It has to be either Mattoon and or Tuscola; and
               23
                    Mattoon is slightly ahead of Tuscola.
                                          (Laughter.)
              24
  0048
               1
                           Gentlemen, I do hope that you let Mr. Nolte get his
               2
                     corn harvested before we start construction; but let's
               3
                     start construction soon.
                4
                           Thank you.
```

M2. Donnell, Tom

Response to Comment #1:

Comment noted and will be included in the Administrative Record of the EIS.

M3. Mattoon Schools (Lilly, Larry D.)

Public Hearing Oral Comment (see full transcript in Appendix K)

```
LARRY LILLY: Good evening. My name is
               6
                    Larry Lilly; and as Superintendent of the Mattoon schools,
               7
                     I am pleased to publicly welcome representatives of
               8
                     FutureGen and all of you to Riddle Elementary School.
               9
                           As you can imagine, we are extremely proud of our
                    wonderful educational facilities here in Mattoon. In 2003,
               10
                     we opened this beautiful elementary school along with
               11
                    Williams Elementary School which is an identical building
               12
                    on the other side of town.
               13
                          Over the past 2 years, we've completed extensive
               14
              15
                    remodel of Mattoon High School and are now in the process
                     of our final building upgrades to our middle school.
              16
#1
                           Our facilities were built and renovated with
              17
                     community growth in mind and we believe are among the
              18
                    finest in the state. As a result, Mattoon schools are now
              19
               20
                    in the position to welcome an influx of FutureGen families
               21
                    and their children to our 21st century classrooms.
               22
                           We invite you to tour our facilities and meet our
              23
                    staff and talk with our parents and students. In so doing,
                    we are confident that you will be impressed with the warm,
              24
  0052
                    caring, learning atmosphere in Mattoon schools.
               1
               2
                           Please know that we are ready to partner with
               3
                    FutureGen, your employees, and your, and their children.
               4
                          We thank you for this opportunity and appreciate all
```

M3. Mattoon Schools (Lilly, Larry D.)

Response to Comment #1:

Comment noted and will be included in the Administrative Record of the EIS.

Brice DAILY

Mattoon

#1

For 30 years my family has lived on a farm located near the intended site of the FutureGen plant. From the beginning, I have been concerned about the ramifications for our neighborhood if Mattoon is selected. Several hours spent studying the Environmental Impact Study (EIS) have confirmed that those concerns are indeed valid. I feel that these concerns may be shared not only by the residents of the 22 homes that are within 1 mile of the plant, but also by some Mattoon residents, particularly parents of children who attend Riddle School.

A closer look at the FutureGen Environmental Impact Study reveals the FutureGen plant to be a potentially unfriendly neighbor—loud, smelly, and dangerous.

I would like to share some pertinent sections of the Environmental Impact Study.

Section 4.17-20 states, "Toxic impacts would be dominated by releases of H2S and SO2 from the Claus process unit. The resulting plumes could extend from .3 to 1.4 mi. from the point of release. There are 22 family residences or farm home sites and one elementary school within the plume release radius."

The EIS reveals that an explosion occurring at the FutureGen plant would cause 143 people to experience "irreversible adverse effects," from SO2 with 4 life threatening, and 19 "irreversible adverse effects from H2S, 10 life threatening," (Table 4.17-17-Effects to the public from explosion at the FG plant).

Virtually every newspaper story about FutureGen uses the phrase "near zero emissions" to describe the plant. FG would pump 1.1 million tons of CO2 in to the ground per year. Additionally the plant will produce air emissions that are described in table 4.2-1. On an annual basis FutureGen would emit 543 tons per year of sulfur oxides, that number decreasing as fewer start-ups are performed. All other air pollutant measurements stay relatively constant. These other air pollutants include: nitrogen oxides 750 tons/yr., particulate matter 111 tons/yr., carbon monoxide 611 tons/yr., volatile organic compounds 30 tons/yr., mercury .011 tons/yr..

FutureGen will be burning five 100 car trainloads of coal per week-perhaps it's all perspective, but it seems these levels are a far cry from zero.

The EIS states that "because emissions of some criteria pollutants are projected to exceed 100 tons per year, (even with less than 3 restarts per year) the FutureGen Project would be classified as a major source under Clean Air regulations."

Page 4.2-14 indicates the area around the plant would be subject to acid rains.

#2

#3

#4

#5

#6

NOVEMBER 2007

13-117

#7

Page 4.2-14 also states, "Operation of the FutureGen Project may cause noticeable odors. The chemical components that cause odors are hydrogen sulfide and ammonia."

#8

This phrase is in section 4.17.4 regarding risk assessment of CO2 sequestration: "The approach to risk analysis for CO2 sequestration is still evolving."

#9

Page 3-22 is about noise from the plant. "Pneumatic or electric rail car shakers could generate noise levels of up to 118 dba. If the shaker is used on every rail car, the shaker would be used an estimated 253-428 times per week." 118 dba is about the same noise level as a jet takeoff. This would be in addition to the noise of the trains themselves.

The agricultural property outside the city limits has been rezoned by the city of Mattoon. I believe this does not accomplish what zoning should. A good zoning plan promotes orderly development, with industries grouped. It does not hopscotch a prime agricultural/suburban area. Apparently at some point the State of Illinois would have agreed. Page 4.11-19 reads, "The proposed Mattoon Power Plant sites a LESA score of 255 points exceeds the 225 point threshold for lands that under the Illinois LESA system should be reevaluated so that the site could be returned for agricultural use."

#10

I also believe a good zoning plan should protect the residents of a neighborhood from nuisances, danger, and the degradation of their enjoyment of their property and the lowering of their property value.

#11

The FutureGen Project is an experiment. I believe it is an experiment that should be conducted where the fewest people will be impacted by its possible negative consequences.

Response to Comment #1:

Potential noise effects are discussed in the draft EIS for Mattoon in Section 4.14. Aesthetics and Human Health, Safety and Accidents are discussed in Sections 4.12 and 4.17, respectively. Although the FutureGen plant is an industrial facility with issues that may concern the nearby population, every effort will be made to minimize impacts as the site selection is made and final plant design work proceeds. Also, the Record of Decision may require the Alliance to make commitments for or complete specific actions (such as mitigation for specific impacts) as a condition to receive the government funding.

Response to Comment #2:

The risk of an event is a combination of the event likelihood times the event consequences. The case referred to above is a rupture of the Claus unit, which was evaluated to show potential impacts of acts of terrorism or sabotage as required by recent court cases (see Section 4.17.5 of the EIS). This case does not represent normal operating conditions or small gas releases and is an unlikely event. The case resulting in potential effects to the largest number of people was for explosion of the Claus Unit at the plant, which would be a rare event, less likely to occur than other releases such as from the CO₂ pipeline or injection well. The number potentially experiencing irreversible effects by SO₂ was 143 out to a distance of 1.4 miles and life-threatening effects from SO₂ to a distance of 0.2 miles. The distance to which irreversible effects from H₂S could be experienced was estimated as 0.5 miles and 0.4 miles to life-threatening effects. **The** Riddle Elementary School is outside the estimated area where irreversible adverse effects from SO₂ or H₂S were estimated to occur if such an explosion should occur. The text in Section 4.17.3.2 has been revised as follows: "There are 22 family residences or farm home sites within the 1.4-mile (2.3-kilometer) plume release radius. The Riddle Elementary School would be outside this plume radius, situated approximately 1.75 miles (2.8 kilometers) from the assumed point of release."

Response to Comment #3:

The term "near-zero emissions" is used only in connection with the underlying purpose and need for the project and DOE acknowledges that the FutureGen Project, while still emitting very low pollutants compared to other coal-powered electric plants, would still be a major air pollution source as defined by the Clean Air Act, as stated in the Air Quality Sections (4.2; 5.2; 6.2; and 7.2).

Response to Comment #4:

The term "near-zero emissions" is used only in connection with the underlying purpose and need for the project and DOE acknowledges that the project, while still emitting very low pollutants compared to other coal-powered electric plants, would still be a major air pollution source as defined by the Clean Air Act, as stated in the Air Quality Sections (4.2; 5.2; 6.2; and 7.2).

Response to Comment #5:

Although the FutureGen Project would be a major source of air emission according to the Prevention of Significant Deterioration (PSD) regulations under the Clean Air Act, it would emit less emissions than state of the art conventional coal-fired power plants or existing coal-fueled IGCC power plants. *See Response to Comment #4 above.* Comment noted and will be included in the Administrative Record of the EIS.

Response to Comment #6:

As stated in the EIS, because the FutureGen Project power plant would emit NO_X, SO₂, and CO₂, it would be subject to the Acid Rain regulations under the Clean Air Act. These regulations require continuous monitoring of these pollutants to ensure that regulatory allowances are not exceeded. Comment noted and will be included in the Administrative Record of the EIS.

Response to Comment #7:

Hydrogen sulfide and ammonia are odorous chemicals; however, as is stated in the EIS, the odor would only be noticeable within a short distance of the proposed power plant site and would pose no health hazard to workers or the public. Comment noted and will be included in the Administrative Record of the EIS.

Response to Comment #8:

This sentence in its entirety and the context in which it was meant is provided in the EIS Section 4.17.4. While the approach may change as more CO_2 sequestration and CO_2 -EOR projects are implemented, there is adequate information on which to base the FutureGen Risk Assessment based on naturally occurring CO_2 releases and the substantial amount of information that exists on CO_2 enhanced oil recovery operations.

Response to Comment #9:

This statement is correct in that the noise generated by rail car shakers would be about the same noise level as a jet takeoff. However, since the FutureGen Project is in its early stages of design, it is not known if rail car shakers would be used during coal unloading operations. Text in Section 3.1.14 relating to noise from rail car shakers was included in the DEIS only to acknowledge that equipment source noise levels as high as 118 dBA may be generated if rail car shakers are used to loosen coal material from the walls of the rail cars during unloading. The predicted maximum noise level resulting from the operation of rail car shakers are based on equipment manufacturers' specification data. It assumes the noise and vibration source (e.g., rail car shaker) is in an open-air environment with no acoustical enclosures, sound damping devices, or walls. DOE did not evaluate the impacts of intermittent noise and vibrations that may be generated by rail car shakers if they are used. However, the noise and vibration associated with rail car shakers would be considered if they are included in the final design. Such an analysis would also include the noise dampening effect of any enclosures or sound deadening devices included in the design.

Response to Comment #10:

DOE cannot direct the City of Mattoon as to how to conduct their zoning practices. In Section 4.11.3.1, it is stated that prime farmland conversions are not prohibited and the Coles County Comprehensive Plan identifies the power plant site as suitable for potential economic (that is, non-agricultural) development.

Response to Comment #11:

One or more of the site selection criteria used in the Request for Site Proposals focused on the preference for sequestration sites that were not under high population areas. All four sites under consideration have low population densities overlying the proposed sequestration reservoirs. The primary reason for wanting a sparsely populated area was to have opportunities for monitoring and investigation activities, like monitoring wells and seismic surveys.

The EIS examined health and safety risks associated with catastrophic power plant accidents (such as fires or explosions) and the resulting impacts to local populations. For these analyses, population density statistics were used. While such events would be unlikely to occur, the EIS provides a side-by-side comparison of the public health and safety impacts for each site under these scenarios.

M5. Upchurch Group (Dwiggins, Mark)

FutureGen Project

Environmental Impact Statement for Implementation of the FutureGen Pi U.S. Department of Energy, National Energy Technology Laboratory

PUBLIC HEARING COMMENT CARD

WHOT	PLEASE PE HAPPANS	RINT CLEARLY. IF	MAILED, PLEASE	HAVE THIS CARD	POST-MARKED O	ON OR BEFORE JULY 16, 200 IS REMOVED
THE	COAL ?	PRO	CKSSKO	Amp's	5.630	
mar Mar	WOULD LIKE TO RE	ECEIVE A COPY OF T	HE FINAL FUTURED	GEN EIS X HA	RD COPY X	CD/SUMMARY
DDRESS 12	K PW1651	ST.	CITY	elibelis Tu	STATETL	THE WICHURG
-MAIL ADDRESS	mdwig	sins ou	pchurch	group.co	un	

M5. Upchurch Group (Dwiggins, Mark)

Response to Comment #1:

The current conceptual design of the power plant includes activated carbon filters that should remove mercury with a high capture efficiency. The specific equipment and vendor of services have not yet been identified, so specific information is not available at this time on the handling of the spent carbon filter material and the ultimate fate of the mercury. It is expected that a service provider would periodically replace the spent carbon filter material with fresh filter material. The spent filter material would either be sent to a hazardous wastes landfill or would be processed to remove mercury and other captured materials. Mercury and other constituents captured by the carbon filters would not be stored, released, or disposed of on the FutureGen site nor sequestered with the CO_2 .

M6. Gire, Jim

FutureGen Project

Environmental Impact Statement for Implementation of the FutureGen Project U.S. Department of Energy, National Energy Technology Laboratory

PUBLIC HEARING COMMENT CARD

	MATTOON
	PLEASE PRINT CLEARLY. IF MAILED, PLEASE HAVE THIS CARD POST-MARKED ON OR BEFORE JULY 16, 2007.
	Radioactive isotopes is coal - flyash, slag, other waste by products
AME	I WOULD LIKE TO RECEIVE A COPY OF THE FINAL FUTUREGEN EIS HARD COPY & CD/SUMMARY DIM GIFE ORGANIZATION CITY ZET 1625 Reynolds Drive city Charleston state (L ZIP 6/920) ESS GIFE X40 Consoldated net
DDRESS	1625 Reynolds Drive City Charleston STATE 16 21P 61920
MAIL ADDRE	ESS Gire X4 @ consolidated net

M6. Gire, Jim

Response to Comment #1:

Text has been revised in the Air Quality sections (4.2, 5.2, 6.2 and 7.2) as follows:

"Coal is largely composed of organic matter, but some trace elements in coal are naturally radioactive. These radioactive elements include uranium (U), thorium (Th), and their numerous decay products, including radium (Ra) and radon (Rn). During coal processing (e.g. gasification) most of the uranium, thorium and their decay products are released from the original coal matrix and are distributed between the gas phase and the ash product. Almost all radon gas present in feed coal is transferred to the gas phase. In contrast, less volatile elements such as thorium, uranium, and the majority of their decay products are almost entirely retained in the solid ash or slag.

The concentration of uranium and thorium in coal is low. Analyses of Eastern and Western coals show that in the majority of samples, concentrations of uranium and thorium fall in the range from slightly below 1 to 4 parts per million (ppm). Similar uranium and thorium concentrations are found in a variety of common rocks and soils. For example, average thorium concentration in the earth's crust is approximately 10 ppm. Based on standards for hazardous pollutants, EPA determined that current levels of radionuclide emissions (both parent elements and various decay products) from coal-fired boilers represent a level of risk that protects the public health with an ample margin of safety. Therefore, since the FutureGen plant objective is to achieve near-zero emissions and will have greater particulate control, the risk from air emissions for the FutureGen plant is projected to be less than the plants represented in the EPA study.

The fate and transport of radionuclides in a coal combustion power plant is reasonably well understood, and most radionuclides (with the exception of radon, see below) will partition to the slag or ash. However, limited research to date has been conducted on gasification facilities. DOE sponsored testing and measurement of a number of trace substances, including radionuclides, at the Louisiana Gasification Technology Inc (LGTI) facility located within the Dow Chemical complex in Plaquemine, Louisiana. The objective was to characterize such emissions from an integrated gasification combined cycle power plant. Sampling and chemical analyses included samples from inlet streams (e.g. coal, makeup water, ambient air conditions) and outlet streams leaving the plant (e.g. slag, water, exhaust streams). Limited data indicates that radionuclides behave in a similar manner to combustion facilities but the available data is insufficient to draw significant conclusions. As mentioned previously, FutureGen will have extremely high particulate control compared to conventional coal plants, a requirement for reliable operation of combustion turbines. In addition. FutureGen will have advanced highly efficient control equipment for removal of other syngas contaminants including mercury, sulfur and CO₂ beyond those that were included in the LGTI facility. These additional emission control devices provide added locations where radionuclides may be trapped, resulting in substantially lower emissions compared to existing facilities that use conventional technologies.

Radon is a naturally occurring, inert gas that is formed from normal radioactive decay processes. Radon in the atmosphere comes largely from the natural release of radon from rock and soil formations close to the surface. Radon in coal will be present in the gas phase (e.g. gas bubbles within the coal). The source of the radon is from the decay over time of uranium 235 and 238 or thorium 232 that would have occurred in the coal seam. Some of the radon gas in the coal would be released during mining and coal preparation prior to

M6. Gire, Jim

arriving at the FutureGen plant. The radon released during the gasification process would be present in the syngas product leaving the gasifier. Various syngas cleaning and conditioning processes will be included in the FutureGen plant, likely including water and solvent scrubbing processes as well as absorbent/adsorbent systems. Since radon is soluble in water it is possible that a significant portion of the radon will be transferred to the water stream. Some radon will likely pass through the various scrubbing operations and will be emitted through the stack gas. Technology is currently available and commercially used to remove radon from water (e.g. granular activated carbon, aeration processes) and waste water treatment facilities will be designed to provide suitable control of regulated pollutants.

DOE recognizes that radionuclides are present at detectable levels in coal throughout the U.S. While EPA has indicated that the risk of exposure from emissions from utilities is substantially lower than risks from background radiation, DOE acknowledges that there are research gaps related to the ultimate fate of radionuclides in advanced coal technologies. Characterization and monitoring of gaseous and solid effluents from the facility will be consistent with necessary requirements to ensure compliance with required permits. As a research facility aimed to provide the pathway of achieving coalbased energy generation with zero emissions, FutureGen is a likely candidate location for advancing the understanding of the ultimate fate of trace substances in coal including the ultimate fate of radionuclides."

M7. Freeland, D.

FutureGen Project

Environmental Impact Statement for Implementation of the FutureGen Project U.S. Department of Energy, National Energy Technology Laboratory

PUBLIC HEARING COMMENT CARD

PLEASE PRINT CLEARLY. IF MAILED, PLEASE HAVE THIS CARD POST-MARKED ON OR BEFORE JULY 16, 2007.

Since this is an experimental project what granantees do we have that it will not create difficult problems for the surrounding communities and citizens?

If problems do arise can we be assured that the problems to correct the problems.

I WOULD LIKE TO RECEIVE A COPY OF THE FINAL FUTUREGENEIS | HARD COPY | CD/SUMMARY ORGANZATION Private Citizen ADDRESS | 09 arborgate 201, CITY Mattern STATE | ZIP 101938

#1

M7. Freeland. D.

Response to Comment #1:

The project should be sufficiently funded to take care of problems that arise, so that the local communities do not have to pay the costs. Both DOE and the FutureGen Alliance are looking at the possible accident scenarios that could occur and intend to use this information in designing and operating the facility more safely. The Alliance (as an incorporated legal entity) will be liable for damages that occur in connection with the power plant construction and operation during the co-funded period. The Alliance will continue to have liability as long as they own the facility. Under the provisions of the Comprehensive Environmental Response, Compensation, and Liability Act (CERCLA), both the Alliance and DOE could have responsibilities to pay for certain types of environmental clean-up costs (for toxic substances) for long after the project is finished, even if the facilities have been sold to and used by other parties. Regarding the sequestration part of the project, the same degree of liability exists for the responsible parties, except as modified by any legislation by the host state.

The State of Illinois has recently enacted a new law (Clean Coal FutureGen for Illinois Act, Public Act 095-0018) that shifts some liability from the Alliance to the State for damages arising from leakage of CO_2 from the subsurface facility. CERCLA does not apply to CO_2 sequestration. However, Underground Injection Control Program regulations and enforcement would apply to CO_2 sequestration to protect the quality of underground sources of drinking water.

M8. Roytek, Phyllis Rita

FutureGen Project

Environmental Impact Statement for Implementation of the FutureGen Project U.S. Department of Energy, National Energy Technology Laboratory

PUBLIC HEARING COMMENT CARD PLEASE PRINT CLEARLY. IF MAILED, PLEASE HAVE THIS CARD POST-MARKED ON OR BEFORE JULY 16, 2007. We have the land. We have the man power. We have the water. We have the slectoric, We have the coal. We have the housing. We have the housing. We have the Schools, We have the Enthusiasn. We need Future Gen in Mattoon I Would LIKE TO RECEIVE A COPY OF THE FINAL FUTUREGENEIS. I HARD COPY & CD / SUMMARY NAME Phyllis Rita Roytek ORGANIZATION HOME MAKE. ADDRESS & Western Ave. Higts CITY MATTOON STATE I. I. I. (21938) E-MAIL ADDRESS.

M8. Roytek, Phyllis Rita

Response to Comment #1:

Comment noted and will be included in the Administrative Record of the EIS.

M9. Mattoon Fire Department (Strader, Mitch)

To The Future Gen Committee

My name is Mitch Strader and I am a Captain on the Mattoon Fire Dept. I want to thank you for considering Mattoon as a finalist host site for Future Gen and to encourage you to select us as the host site. I will not put down any of the other finalist sites, but I will take the time to try to sell Mattoon to you.

The Mattoon Fire Dept. is here to help you in any way we can. We are one of the best Fire Depts. in downstate IL and are staffed with some of the best trained firemen around. We train in house weekly and also at the University of IL Fire Institute and National Fire Academy. Several of our firefighters also teach and work at the Institute. We are aware that there are many hazards involved with building and running a coal fired power plant, and want to offer our assistance and expertise in making this facility the safest it can possibly be. We want your workers, the plant and the people of Mattoon to be as safe as they can be. We have three aerial fire trucks fully staffed 24/7 along with rescue, confined space and haz-mat trained personnel on staff. Our Fire Dept. is one of the largest and best staffed depts., per capita, in the State with 38 firefighters on staff.

Illinois is one of the leaders in the country with complying with foderal mendates since

Illinois is one of the leaders in the country with complying with federal mandates since 9-11. We have several MABAS Team members hear in Mattoon and quick access to more manpower and specialized equipment whenever needed.

The Coles County Memorial Airport is one of the finest facilities of its kind around. We can accept most planes except the jumbo jets. The Mattoon Fire Dept. protects the Airport with full time fire protection. So, all of this makes it a much safer landing site for your incoming flights.

We have utmost belief that we can answer any needs that you will have. Mattoon is the best site to host this project, on many different levels, and look forward to working with you. We are here to serve you and the people of Mattoon with whatever needs, cares or concerns arise.

Capt. Mitch Strader Mattoon Fire Dept.

#1

M9. Mattoon Fire Department (Strader, Mitch)

Response to Comment #1: Comment noted and will be included in the Administrative Record of the EIS.

M10. Crossroads Workforce Investment Board (Thompson, Kyle)



July 9, 2007

Mr. Mark L. McKoy Environmental Manager US Department of Energy National Energy Technology Laboratory P.O. Box 880 Morgantown, WV 26507

Dear Mr. McKoy:

As a resident living in East Central Illinois, it is with strong conviction that I support construction of the FutureGen site in Mattoon. As an employee of Crossroads Workforce Investment Board, located in Mattoon, with interests in the development of a more skilled workforce I offer my interest and excitement about the potential growth and opportunity that a FutureGen site will bring to this area.

Sincerely,

Kyle Thompson Mattoon, IL 61938

Kyle Thompson

#1

M10. Crossroads Workforce Investment Board (Thompson, Kyle)

Response to Comment #1:

Comment noted and will be included in the Administrative Record of the EIS.

M11. U.S. Representative Timothy Johnson (Bloomer, Phil)

Public Hearing Oral Comment (see full transcript in Appendix K)

```
18
                                PHIL BLOOMER: Good evening. Tim can't be here
              19
                    tonight. He'd much rather be here than where he is, which
              20
                    is in Washington, D.C. But this matters a great deal to
              21
                    him, so he asked me to come instead.
              22
                          I was looking through the file on this project
              23
                    today. And I noticed that he'd been writing letters
                    advocating for this since 2002. So it's been close to his
              24
  0027
                    heart for a long time. And it's good for Mattoon. It's
               1
                    good for this district. It's good for the nation and the
               2
                    environment for a lot of reasons. And the state folks here
               3
                    and the people from Mattoon have put all of those reasons
               4
#1
               5
                    down in voluminous and arcane and esoteric detail.
                          But one of the things Tim talks about a lot is that
               6
               7
                    there are less quantifiable reasons for bringing a project
               8
                    such as this here. And that has to do with the nature of
               9
                    the people who live and work here. There is a level of
                    integrity and a work ethic that is part of our culture of
              10
              11
                    the Midwest in Central Illinois. We're pretty proud of
              12
                    it. And we need to underscore that and tell these people
                    that we're the best place for it to be.
              13
                          So know that Tim Johnson is working on your behalf
              14
              15
                    and let's put our best foot forward. I won't take any more
              16
                    of your time. This meeting this evening is for you to
                    express your opinions not for public officials like me.
              17
              18
                    They've all heard from people like me.
              19
                          Thank you.
```

M11. U.S. Representative Timothy Johnson (Bloomer, Phil)

Response to Comment #1: Comment noted and will be included in the Administrative Record of the EIS.

Public Hearing Oral Comment (see full transcript in Appendix K)

JACK LAVIN: Thank you, Mark.

My name is Jack Lavin. I'm the Director of the Illinois Department of Commerce and Economic Opportunity. I am Governor Rod Blagojevich's point person on the FutureGen Project. And on behalf of Governor Rod Blagojevich, it's my pleasure to welcome, back to Illinois, the US Department of Energy officials, Mark McKoy and Tom Sarkus and the FutureGen Industrial Alliance, Mike Mudd and Jerry Oliver, to Illinois for another round of public hearing which are critical next step for this important selection process.

We have been actively engaged in this process for more than 4 years. And, as you can see, there is a high level of energy, buzz, and excitement surrounding FutureGen and its impact on our state, the country, and the world.

My many thanks to Mayor Charlie White and Angela Griffin, President of Coles Together, as well as all of today's attendees for their continued participation and enthusiasm throughout the process.

This has truly been a partnership, from the beginning, with local, state, and federal government. You've heard representatives from Senator Durbin and Obama, Congressman Shimkus, Phil Bloomer with Congressman Johnson's office, Congressman Costello and all of the delegation in Washington, D.C. are very engaged in this

project.

I also want to recognize our state legislators, State Senator Dale Righter, State Representative Chapin Rose, have been very active in Springfield advocating for this project. And I want to thank them.

I also want to recognize Bill Hoback, the Director of the Illinois Office of Coal Development at DCO and his team who have been the resident experts and advocates for FutureGen.

And as a former coal miner, Bill Hoback, no one better understands the importance of clean coal technology and the significance of FutureGen. And everything I've learned about coal is from Bill Hoback. So, Bill, thank you and your team for all the hard work that you've done in putting our application together and getting Mattoon and Tuscola into the final four.

I also want to recognize our partners in labor that are here. Alan Wente, with the Lincoln Land Building and Trades. Evan Sink with the United Mine Workers. The AFL-CIO has been very supportive in working with us in Springfield. Phil Vanette of the Illinois Coal Association. University of Illinois. Southern Illinois University. Eastern Illinois University. It's really been a great partnership.

4 5

1 2

And I say this. FutureGen is, indeed, the future of energy. And I'm here today to tell you that Illinois is ready for FutureGen.

I say this to the Department of Energy, the FutureGen Industrial Alliance, the people of the State of Illinois and the folks at Mattoon and Tuscola, the foundation is poured. The house is built. And the table is set. We reached this point with quiet confidence and high anticipation. And we have benefited from the input of people from throughout Illinois, including planners, elected officials, business leaders, farmers, laborers and some of the top scientific and engineering talent from anywhere in the world.

There may be no economic development project in the history of this state that approaches the scope of FutureGen. And the local communities here at East Central Illinois and the hard-working people who live in Coles and Douglas counties have met every challenge along the way. This region wants to show the world how to use coal cleanly, to capture and store CO-2.

We have worked creatively, cooperatively on solutions to complex problems and nurtured each other as valued partners in this endeavor which will pay dividends for decades to come.

We have said all along that Illinois is the place for FutureGen, based on the merit of the these two sites, alone. And I feel more confident of that today than of any time in the past. Some of the best minds in the state have helped us in reaching this stage. We have had top to bottom cooperation from government and private sector; and we wouldn't be here today if we didn't have absolutely the best local partners possible in Angela Griffin and Brian Moody and their respective FutureGen teams.

As we head down the home stretch, I'd like to reiterate all the distinct advantages Illinois offers FutureGen, starting with our geology. Illinois is blessed with the geology to demonstrate this breakthrough technology as well and probably better than anywhere in the United States, including our competitors in Texas.

We have deep, thick, porous sandstone reservoirs and the safety margin of at least two cap rock seals, never before penetrated. Illinois, in addition, offers a platform from a geology standpoint that will maximize the transferability and the FutureGen technology to cites throughout the United States and the world.

We have been examining and documenting this potential with the help of top scientists in this region for more than 3 years.

#1

From a water standpoint, both sites offer more than the ample water for FutureGen's needs and do so at a reasonable cost without negatively impacting current or future water supply in the region.

Our location. Among other advantages, our sites our almost ideally situated in relation to the nation's major coal fields, saving the Alliance millions of dollars every year in rail costs as well as further minimizing the carbon profile of the project.

Leadership. The project has garnered bipartizan support from elected Illinois leaders in Congress and in Springfield. And we, as a state, particularly under Governor Rod Blagojevich, have never lost faith in a long term potential for Illinois coal.

We have the research capacity. We have leading coal research institutions supporting Illinois' bid for FutureGen, including Southern Illinois University in Carbondale and our partner state, Indiana's Purdue University. Two of the top coal research centers in the nation.

And by the way, we do have the governor of Indiana's support. And we're working on and I think we have Kentucky's support. And we'll soon have other states' support.

#1 0033

And we have the University of Illinois, premier research university with the Number 4 Engineering Program in the country; and right in our own, right in our backyard here, a top state university at Eastern Illinois University.

Illinois' investment package includes an unmatched \$17 million grant to the FutureGen Alliance. In addition, we have committed the Illinois State Geological Survey and some of the nation's top scientists in their field to oversee the long-term monitoring of CO-2 once it is captured and stored. In addition, we have low-interest loans through our Illinois Finance Authority and various tax credits through our Enterprise Zones.

As I have emphasized, as I emphasized at the last round of FutureGen hearings, Illinois is a coal state, not an oil and gas state. We have demonstrated our belief in coal through investments of millions of dollars in the development and deployment of clean coal technology. We have, in the past several weeks, permitted the first two coal gasification projects to be advanced anywhere in America in the past 20 years. And we are very close to permitting and breaking ground on the gasification project in far northwestern Illinois that will make nitrogen fertilizer from coal and quite significantly begin

	0034	
#1	1	producing for US consumption the first low-suffer, diesel
	2	motor fuel made from Illinois coal.
	3	The fundamentals for FutureGen are in place. Water,
	4	geology, location, economics, research, political
	5	leadership and community support with all of you here
	6	5 tonight.
	7	With science on our side and all of these strategic
	8	assets, we are confident that the world's cleanest coal
	g	plant will be built in our state and be successful.
	10	It is a marriage made in heaven. We're all here
	11	
	12	1
	13	52 1
	14	
	15	
	16	
	17	7 tonight.

Response to Comment #1:

Comment noted and will be included in the Administrative Record of the EIS.

M13. Illinois State House of Representatives (Rose, Chapin)

Public Hearing Oral Comment (see full transcript in Appendix K)

```
22
                               CHAPIN ROSE: Welcome. Welcome to Illinois.
              23
                    Welcome to chairmen and advisors. It was nice to talk to
              24
                    you earlier. Welcome to this wonderful school here in
  0035
                    Mattoon.
               1
                          We are very excited to have you here this evening,
               2
               3
                    and I know that Director Lavin is going to talk a lot about
                    really the team effort that's gone into FutureGen
               4
               5
                    Illinois.
               6
                           I represent both sites in both locations; and
               7
                    unfortunately, this may be my only opportunity to address
                    the crowd. Because we're due back at Springfield tomorrow
               8
                    through Saturday; so I may not be in Tuscola.
               9
                           I want to take just this quick opportunity to
              10
                    highlight a few of the items that Jack talked about.
              11
              12
                    geology is here. The technology is here. And the coal is
              13
                    here. And I know Jack just did it much more eloquently
              14
                    than I can, but let's just take a look around East Central
              15
                    Illinois and look at what we have to offer.
                          We've got wonderful schools. We have wonderful
              16
                    health care opportunities. You have diversity. Lakeland
              17
#1
                    College. Our new interim president from Lakeland is
              18
                    sitting back here, Scott Lensink is here tonight. You've
              19
              20
                    got the University of Illinois to the north; and, of
              21
                    course, you've got Southern Illinois and their coal
              22
                    research center. All of these resources are at your
                    disposal. And I will do everything I can to help make the
              23
                    state resources be at your disposal.
              24
  0036
               1
                           This, truly, has been a team effort. In my 5 years
               2
                    in Springfield, I've never quite seen anything like it.
                    Having grown up a short ways from here in Charleston, a
               3
                    little over ten miles to the east, we've even got
               5
                    Charleston and Mattoon working together in a team
                    partnership to bring FutureGen to East Central Illinois.
               6
               7
                          We are very excited to have you. I want to close,
               8
                    just briefly, by saying some quick thank yous, primarily,
               9
                    to Angela and Brian from Tuscola and Mattoon and
              10
                    Phil Hoback, Director Lavin, and Governor Rod Blagojevich.
              11
                    We are very excited to have you here.
              12
                          The geology is here. The technology is here. The
                    coal is here. We want FutureGen to be here in Illinois.
              13
              14
                          Thank you very much.
```

M13. Illinois State House of Representatives (Rose, Chapin)

Response to Comment #1: Comment noted and will be included in the Administrative Record of the EIS.

M14. City of Sullivan (Short, Ann)

Public Hearing Oral Comment (see full transcript in Appendix K)

```
18
                                ANN SHORT: Good evening. I want to welcome you
              19
                    all to Central Illinois, again. I am Ann Short. I'm the
                    Mayor of Sullivan; and that's located just 15 miles down
              20
              21
                    Illinois Route 121, right on the proposed site in Mattoon.
              22
                    And as mayor, I want to express to you support of the City
              23
                    Council and the citizens of Sullivan for the construction
              24
                    of FutureGen at that site.
  0037
                           I'm also a member of the Sullivan Chamber and
               1
                    Economic Development Board, which also supports the
               2
                    construction of FutureGen here. Both these organizations
               3
                    feel that locating the site in Illinois would be a
               4
                    tremendous plus for Central Illinois.
                           However, locating it in Mattoon would be a great
               6
               7
                    benefit for the Sullivan community. The Sullivan community
                    can offer the employees of FutureGen, both in construction
               8
                    and long term, the opportunity for first-class recreation
               9
                    at our Lake Shelbyville. We can also offer cultural
              10
#1
                    entertainment through our Little Theater on the Square,
              11
                    which is a professional equity theater who offers
              12
                    performances year-round. And we also a have available
              13
                    housing opportunities in Sullivan and have a first-rate
              14
              15
                    school system that can accommodate many new students.
              16
                          The Sullivan community believes that there will be an
              17
                    economic opportunity for current businesses to expand and
              18
                    for the development of new businesses to serve the needs of
                    the FutureGen operation. The Sullivan Chamber and Economic
              19
                    Development Board is working with our local businesses to
              20
              21
                    determine what products and services we can provide for
              22
                    FutureGen and encouraging those businesses to be ready to
              2.3
                    step forward when the site is selected.
              24
                          Again, we're thrilled that you have chosen these
  0038
                    sites in Illinois; and we hope to see you return soon with
               1
               2
                    a positive decision.
               3
                          Thank you.
```

M14. City of Sullivan (Short, Ann)

Response to Comment #1:

Comment noted and will be included in the Administrative Record of the EIS.

M15. Coles Together (Griffin, Angela)

Public Hearing Oral Comment (see full transcript in Appendix K)

```
7
                               ANGELA GRIFFIN: On behalf of Coles Together,
               8
                    the City of Mattoon, again, welcome to everyone tonight.
               9
                           Of course, it's always good to see the Mayor, the
               10
                    Honorable Charlie White. Mayor, thank you for your
               11
                    leadership on this important project. And it's important
                    to remember that John Inyart, the Mayor of Charleston and
              12
                    Charleston City Council has provided important leadership
              13
                    on the project, as well.
              14
                          As Mr. McKoy, explained, we're here tonight to take
               15
                    comments on the Draft Environmental Impact Statement that's
              16
                    been published. The Mattoon team has had an opportunity to
              17
                    review the Environmental Impact Statement, and we have
              18
                    found it to be extremely thorough in its analyses.
              19
                           The conclusions and the impacts reported appear to be
              20
#1
                    based on adequate documentation and supporting data. We
              21
               22
                    also found it to be consistent with the data that we
               23
                    generated when we were doing our own research and testing
               24
                    and providing information for the environmental impact
  0039
                    volumes which were used in producing the Environmental
               1
               2
                    Impact Statement.
               3
                          But we're here tonight to hear your opinions of the
               4
                    environmental impact statement. We encourage you to use
                    this opportunity to express your views and ask questions.
               5
                    We're committed not only to the integrity of this project
               6
               7
                    but also to the integrity of this process, and your
                    participation tonight will help maintain both.
                           Thank you for coming out, and thank you for your
               9
               10
                    support.
```

M15. Coles Together (Griffin, Angela)

Response to Comment #1:

Comment noted and will be included in the Administrative Record of the EIS.

Public Hearing Oral Comment (see full transcript in Appendix K)

14 KENT METZGER: Good evening. Thank you. My 15 name is Kent Metzger, and I am a neighbor to FutureGen and 16 also a supporter of FutureGen. So I want to, first, thank 17 you for the opportunity to speak and give me an opportunity to review the report. 18 I have one comment on the report, and then I want to 19 20 go into some other things and my thoughts on the, on 21 FutureGen. 22 In the report, under the climate section, it said that all four sites subject to permanent drought and severe 23 24 drought. I think there's an issue of magnitude of scale **#1** 0040 there. What's a drought in Illinois is a wet season in 1 2 Texas. And, when it comes to water and availability, I 3 think Illinois has Texas hands down on water. 4 As you can see, we're kind of in a drought right now; 5 and the corn is 6, 7 feet tall and starting to tassel. And if there was a drought in Texas right now, the sagebrush 6 7 would be dead, so. 8 Also, I believe that Odessa, Texas, the evaporation rate is about three times what it is in Mattoon and 9 Tuscola. And Jewett, Texas is about twice that. So, even 10 11 when we get the rain, at least we can hang on to it here in 12 Illinois. 13 I want to give you a couple perspectives as a 14 neighbor. And not only am I a neighbor, but I'm also an engineer, have a couple of businesses here in town, one 15 engineering firm, one contracting firm. My background is 16 in mining and engineering. I've worked in the coal 17 industry and been in the consulting business for 19 years 18 19 now. So I've got a little bit of technical experience when 20 it comes to these issues. 21 But some of the issues that came up and I think are 22 concerns as, as neighbors and as people in the community 23 is, 1. What's this place going to look like? Esthetically,

is it going to be a pleasing site?

#2

24

NOVEMBER 2007 13-147

0041 And I would hope -- and I throw this out there to 2 everyone involved -- that since this is going to be a show 3 place for technology, that it also be a show place that is esthetically pleasing to the community. If we're going to 4 5 be bringing world travellers in to check this facility out, 6 we want them to be impressed with your facility and our 7 community, as well. We're going to do our best to make you 8 proud of our town. In reviewing the report, I noticed that there was 9 10 going to be a 250-foot high stack. You know, in corn 11 country that sounds like a pretty tall, tall stack. So I 12 went around, and I tried to figure out what in the area is

> A mile-and-a-half northwest of the site there's a grain elevator at Coles Station. And that elevator is about a hundred and eighty feet tall. I don't think a 250-foot stack, a mile-and-a-half from a hundred eighty foot high grain elevator is really going to stand out, so.

And then as I drove around the area and if you go out in the parking lot here tonight on the way out and you look to the northwest, you can't even see that grain elevator. Because, even though we think we live in flat corn country, there is topography here and there are trees here. So, esthetically, I don't think that's going to be an issue. I

think people will become, it's going to become so common place seeing a stack that they'll be oblivious to it. think probably most of the people that came in on 121 didn't notice that grain elevator that is a hundred eighty feet tall. So I think that's the one issue that, that we'll just come to grips with and will get common place to see it.

Another issue is, I know people are going to be upset, we're taking crop production out and we're going to build a plant there. You know, one of the things we're going to replace that field with is a lake. And most people don't really mind looking at lakes. And it's going to be a good-sized lake. So, you know, probably 40 or 50 acre region.

Another issue, esthetically, is high-tension transmission lines. I also challenge everybody in this room to name the number of high-tension transmission lines they saw on the way to the school tonight. And there are some within eyesight. If I looked out the window right now, I could see them. People don't notice these things. Esthetically, they're common place.

Another issue, noise. You know from the new journey point, there are a lot of ways to handle noise. And I'm sure that those will come into consideration with this

#2

0042

13

14

15

16

17

18

19

20

21

22

23

24

1 2

4

5

6

250 feet high.

12 13 14

19

23

24

2.0 21 22

0043 plant. If we're going to dig a 450 acre lake, we're going to have plenty of dirt to build berms to attenuate that 3 noise. And where I live, a-mile-and-a-quarter west of the 5 property, I live in a wooded area. And I can say, without a doubt, that in the winter it's louder in my yard than it 6 7 is in the summer. It's because there are trees there, and those trees block the noise. So we throw up a berm -- I 8 think that sounds easy -- we put a berm in with the plants 9 and trees. We're in control of the noise with natural 10 11 features. #3 12 In my experience working in the coal mines, I know 13 there are different ways to handle coal, some are noisier than others. I hope that the methodology we use are the 15 quietest methods possible. We don't have to clang cars 16 together to dump them. They can be placed on a, and 17 pivoted while they're all connected. You don't have that 18 loud banging and this and that. 19 And we have a coal, we have a train track right 20 there. And I feel my house rumble every once in a while. 21 And that's going to continue. But you know it's going to 22 continue whether this plant is there or not. So the 23 benefits outweigh the problems with having more trains. 24 Another issue is site lighting and light pollution. 0044 We live in the country. We like living in the country. 1 2 But there are ways, engineering ways, to control that light #4 3 to avoid as much light pollution as possible to where it's 4 minimum. Another issue is roads and traffic. You know, I 5 touched on the train issue. We have trains. We'll have a 6 few more trains, probably three trains a week. I think 7 three trains a week is a good trade off for what we're 8 9 going to get out of this plant. And we're going to have trucks. And, during 10 construction, we're going to have a lot of trucks. But, as 11 I was looking around the area, the 200 East Road, which is 12 #5 the east property line of the property, it's an asphalt 13 road. It's going to handle a lot of traffic. We're going 14 15 to have a lot of dirt and dust from the road traffic. Obviously, we're going to have some dirt and dust during 16 construction. That what water trucks are for. And that's 17 the way construction sites work. So we can come to grips 18 19 with that. 2.0 And another issue is community safety. And they're 21 going to be generating some chemicals there and some 22 materials on-site which are potentially hazardous. But, #6

November 2007 13-149

again, we're used to being around those things. We take

23

24

them for granted.

		3 -,
C	045	
	1	This school is within 3/4 of a mile of at least three
	2	manufacturing facilities where they handle materials that
	3	could be harmful to us as citizens.
	4	There is also an anhydrous ammonia plant within a
	5	very short distance of that. One of the most dangerous
	6	chemicals in our area is anhydrous ammonia. And we're so
	7	used to it that we don't even take it into consideration a
	8	lot of times. If you speak with the fire fighters and they
	9	talk about dealing with chemical control in an accident,
#6	10	ammonia, ammonia is one of the biggest things they have to
π0	11	be concerned with.
	12	And, also, explosion. Everybody says it's going to
	13	blow it up. It's going to take out the school and this and
	14	that.
	15	The other, one of the most common explosion hazards
	16	in our area or in the world is grain dust explosion.
	17	Again, we're used to that. There are risks in everything
	18	we do, but I believe that FutureGen beyond payment and
	19	technology is also going to be faded as taking care of our
	20	area and the safety of our people.
	21	So, with that, thank you.

		• · · · · · · · · · · · · · · · · · · ·
	4	KENT METZGER: My name is Ken Metzger, again.
	5	And I didn't want to make any comments. But one thing
	6	that's come up, you know, to get this is, I think, if some
	7	of you could speak with Angela if they have any ideas. But
	8	part of this process is to come up with a way to get rid of
	9	some of these by-products. Because they're actually useful
	10	in other chemical processes and whatnot.
#7	11	So, if any, this is a big group and a lot of minds
	12	out there, a lot of good minds out there, if you can think
	13	of something, a use for the CO-2 or the hydrogen or what
	14	not, I think that would be very helpful for them to put
	15	together a package to make a bigger presentation as to
	16	another thing we can provide for the team.
	17	So, thank you.

Response to Comment #1:	The National Environmental Policy Act (NEPA) requires federal agencies to evaluate the environmental impacts of proposed actions, so that they can make informed decisions. Public involvement is a key component of the NEPA process, so that agencies can solicit and address concerns from the public. The EIS addresses impacts to nearby residents (in terms of aesthetics, noise, and health and safety). DOE outlines those impacts which are considered unavoidable (such as the visual impacts of the power plant) and describes methods that can be taken during the design and operational phases of the project to minimize these impacts (see Tables S-16 and 3-13).
Response to Comment #2:	Comment noted and will be included in the Administrative Record of the EIS.
Response to Comment #3:	Comment noted and will be included in the Administrative Record of the EIS.
Response to Comment #4:	Comment noted and will be included in the Administrative Record of the EIS.
Response to Comment #5:	Comment noted and will be included in the Administrative Record of the EIS.
Response to Comment #6:	Comment noted and will be included in the Administrative Record of the EIS.
Response to Comment #7:	Comment noted and will be included in the Administrative Record of the EIS.

NOVEMBER 2007 13-152

M17. Crossroads Workforce Investment Board (McShane, Jim)

Public Hearing Oral Comment (see full transcript in Appendix K)

7 MARK MC SHANE: Thank you for this opportunity 8 to comment. The Crossroads Workforce Investment Board 9 happens to cover 14 counties which includes both 10 locations. And the board is very excited about the 11 opportunity that's here that we can see develop in our area. We're concerned about having enough folks that are 12 trained in order to build this project. And, working with 13 the trades, we've supported some of what they're doing to 14 15 recruit. We're looking at the job potential and also the income generation that this will help in our region. 16 And I really appreciate the leadership Jack Lavin has 17 had on the state end and the local team that has really put 18 19 a lot of work into this. And we want to be big supporters 20 of this. Our board supports this a hundred percent. 21 Thank you.

#1

M17. Crossroads Workforce Investment Board (McShane, Jim)

Response to Comment #1:

Comment noted and will be included in the Administrative Record of the EIS.

M18. Illinois Coal Association (Gonet, Phil)

Public Hearing Oral Comment (see full transcript in Appendix K)

```
1
                                PHIL GONET: Good evening. My name is
               2
                    Phil Gonet. I'm the President of the Illinois Coal
               3
                    Association.
                          On behalf of our industry, I enthusiastically welcome
               5
                    you to our state. We, in the coal industry, are very
                    excited about this project. As you may know, you may not
               7
                    know, and I wanted to bring in a few facts that may not be
                    covered in your Environmental Impact Statement, about
               8
               9
                    coal.
                          We have a long history of safe and successful coal
               10
                    mining here in Illinois. The first commercial coal mining
               11
                    actually started in 1810 in Jackson County. And by the
              12
                    1880's, coal mining was well established and fueling the
                    power needs of both Chicago and St. Louis.
              14
                          The Illinois Coal Association, by the way, started in
              15
               16
                    1878; so we have a long history here. But even more
              17
                    impressive than our history is the abundance of coal. And
              18
                    I'm sure you know that. But I'm not sure everyone in the
              19
                    audience knows that's here tonight.
                          We are known as the Saudi Arabia of coal. In fact,
              20
                    the energy content of our coal is greater than the energy
              21
               22
                    content of the oil in Saudi Arabia and Kuwait combined. As
               23
                    you probably know from the Illinois State Geological
               24
                    Survey, our coal reserves, recoverable reserves are over
  0050
#1
               1
                    100 billion tons of coal.
               2
                          And to put that in a perspective, one of the earliest
               3
                    speakers talked about how much capacity we have in the
                    United States to store CO-2. To give you an example of how
               4
               5
                    much coal we have in Illinois, our country used 1.1 billion
                    tons of coal last year. So we, in Illinois have enough
               6
                    coal to power this country for the next 100 years. So this
               7
               8
                    is an abundance of coal here in Illinois you find nowhere
                    else in the country. One other state, Montana, which is
                    not in the running for this project, actually does have
               10
                    more coal than us in Illinois.
               11
               12
                          So this project is important to Illinois. It's
              13
                    important to the economy of the United States. That's one
              14
                    thing that hasn't come up tonight, the economic value of
              15
                    energy to this country. 52 percent of our energy in the
                    United States, right now, comes from coal. And we need to
              16
              17
                    find a way to burn that coal more cleanly and more
               18
                    environmentally friendly. And this project will do this.
               19
                           So, to mirror the slogan that the Department of
               2.0
                    Commerce and Economic Opportunity has come up with:
              21
                           The state needs FutureGen. The country needs
               22
                    FutureGen. In fact, the world needs FutureGen. But
                    FutureGen needs Illinois.
              23
               24
                          So we welcome you here, and we hope to have you
  0051
               1
                    back. Thank you.
```

M18. Illinois Coal Association (Gonet, Phil)

Response to Comment #1:

Comment noted and will be included in the Administrative Record of the EIS.

M19. International Brotherhood of Electrical Workers Local 146 (Taylor, John)

Public Hearing Oral Comment (see full transcript in Appendix K)

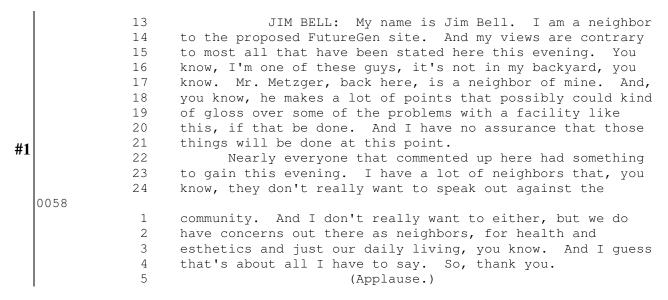
```
15
                               JOHN TAYLOR: My name is John Taylor. I'm a
              16
                    lifelong resident of Mattoon. As a matter of fact, I just
              17
                    live 7 blocks straight down Western Avenue. I've been
              18
                    there for 35 years.
              19
                          I represent the International Brotherhood of
                    Electrical Workers Local 146 out of Decatur. I would like
              20
                    to assure the FutureGen Alliance gentlemen and the
              21
                    Department of Energy that, if you so elect to use the
              22
                    Mattoon site, which we hope that you do, we have a highly
              23
                    qualified, skilled labor source for electrical workers.
              24
  0053
                    Our local union has built a 2-unit power plant in Coffeen,
               1
                    Illinois, for Ameren CIPS approximately 40 years ago.
               2
               3
                          We also built a 2-unit fossil plant at Kincaid,
#1
                    Illinois, for Commonwealth Edison. That was done in the
               4
                    60's and 70's. And then, low and behold, the new
               5
               6
                    technology caught up with us too. We built a single-unit
               7
                    nuclear plant at Clinton, Illinois. And we have 650
               8
                    electricians just champing at the bit to come in and do
               9
                    this work for you.
                          And I kept waiting for someone from the building and
              10
                    trades to stand up here and speak representing organized
              11
              12
                    labor. And, if there's anyone in the crowd, they've waited
                    me out. So, I guess I ended up with the duty.
              13
                          But we would welcome you. We're looking forward to
              14
              15
                    working with you. And anything we can do, at all, to
              16
                    assist, we will do that. Give you a good job, efficient
              17
                    job and a quick job.
              18
                          And thank you for your comments.
```

M19. International Brotherhood of Electrical Workers Local 146 (Taylor, John)

Response to Comment #1:

Comment noted and will be included in the Administrative Record of the EIS.

M20. Bell, Jim Public Hearing Oral Comment (see full transcript in Appendix K)



M20. Bell, Jim

Response to Comment #1:

The National Environmental Policy Act (NEPA) requires federal agencies to evaluate the environmental impacts of proposed actions, so that they can make informed decisions. Public involvement is a key component of the NEPA process, so that agencies can solicit and address concerns from the public. The EIS addresses impacts to nearby residents (in terms of aesthetics, noise, and health and safety). DOE outlines those impacts which are considered unavoidable (such as the visual impacts of the power plant) and describes methods that can be taken during the design and operational phases of the project to minimize these impacts (see Tables S-16 and 3-13).

M21. FutureGen Illinois Team (Swager, Ronald – Patrick Engineering)

(The complete comment document submitted to DOE is shown in G8)

Description of reservoir in process water section.

"If a larger reservoir were constructed (approximately 40 acres [16.2 hectares] in size) with a capacity of 200 million gallons (757 million liters), the Mattoon WWTP effluent would be sufficient by itself to supply the proposed plant's process water."

#

This calculation was based on a minimum process water supply requirement of 3.6MGD. With the increased process water requirement of 4.3MGD, this calculation was redone and resulted in a reservoir size of 310 million gallons and approximately 44 acres. If Charleston WWTP effluent is added, the reservoir may be reduced to 25.5 Acres and 114 million gallons.

Surface water impacts

Cassell and Kickapoo creek flows reduced by process water withdrawals (3,000 gallons per minute [gpm] [11,356 liters per minute (lpm)]) from Mattoon and possibly Charleston wastewater treatment plants.

#2

This statement may imply that process water is being withdrawn from these streams. Reword as follows to avoid this misconception: "Cassell and Kickapoo creek flows reduced by diversion of effluent discharge water from Mattoon and possibly Charleston wastewater treatment plants to provide process water (3000 gallons per minute [gpm][11,356 liters per minute (lpm)]).

Impacted Wetlands

"Up to 29.2 acres (11.8 hectares) of wetlands could be impacted along the transmission line and process water corridors."

#3

Since the number of impacted wetlands at Mattoon varies significantly with the choice of transmission corridors and water supply options, we suggest appending, ",depending on the options chosen." to this statement.

Wetlands

"The appropriate type and ratio of wetland mitigation would be determined through the Section 404 permitting process."

#4

The following paragraph from Volume II, Page 4.8-1:

"IDNR has the authority to regulate wetlands under the Interagency Wetland Policy Act of 1989 (IWPA) for projects that receive funding or technical assistance from the state. The IWPA defines federal money that passes through a state agency as state funding. Isolated, farmed, and U.S. Army Corps of Engineers (USACE) jurisdictional wetlands are state jurisdictional wetlands under the IWPA. IDNR accepts the procedures outlined in the 1987 USACE Wetland Delineation Manual for delineating wetlands. The IWPA requires mitigation for all adverse impacts regardless of the size of the impacted area or the wetland quality."

M21. FutureGen Illinois Team (Swager, Ronald – Patrick Engineering)

(The complete comment document submitted to DOE is shown in G8)

#4 | Should be also be inserted after the first full paragraph on Page 3-11 in Volume 1.

Biological Resources

"The proposed Mattoon Power Plant and Sequestration Site has potential habitat for the federally-listed Eastern sand darter and the Indiana bat. Habitats for the state-listed Kirtland's snake and the federally-listed Eastern sand darter have been found in the vicinity of the process water supply line corridor.

#5

The list reference for the Eastern Sand Darter is incorrect. It is state-listed not federally-listed. Please correct as follows: "The proposed Mattoon Power Plant and Sequestration Site has potential habitat for the state-listed Eastern Sand Darter and the federally-listed Indiana Bat. Habitats for the state-listed Kirtland's Snake and Eastern Sand Darter have been found in the vicinity of the process water supply line corridor."

Mattoon process water pipeline length

"The Mattoon process water pipelines would traverse up to 14.3 miles (23 kilometers)."

#6

The pipeline from the Mattoon WWTP would traverse only 7.5 miles. Adding the optional pipeline to deliver water from the Charleston WWTP would increase this to 14.3 miles. We suggest changing this statement to read, "The Mattoon process water pipelines would traverse 7.5 miles (12 kilometers) or 14.3 miles (23 kilometers) depending on the option chosen."

Description of surface water crossings by utility corridors

"Construction of the proposed water supply pipeline at the Mattoon Site would cross five surface waters,"

#7

Only two streams or drainage ditches will be crossed by the Mattoon-only water supply line and 138 kV connection options for the Mattoon project. An additional three crossings would be encountered if the Charleston supplemental water supply pipeline was utilized. We suggest changing this statement to read, "Construction of the proposed water supply pipeline at the Mattoon Site would cross two to five surface waters depending on the options chosen."

Mattoon surface water impacts

#8 Operations:

Streams affected: Cassell and Kickapoo creek flows reduced by process water withdrawals (3,000 gallons per minute [gpm] [11,356 liters per minute (lpm)]) from Mattoon and possibly Charleston wastewater treatment plants.

FutureGen Illinois Team (Swager, Ronald – Patrick Engineering) M21.

(The complete comment document submitted to DOE is shown in G8)

For the Mattoon site, the proposed FutureGen plant will use wastewater that Mattoon discharges to Kickapoo Creek and that Charleston discharges to Cassell Creek. Cassell Creek flows into the Kickapoo Creek, which flows into the Embarras River downstream of Lake Charleston. The FutureGen plant requires 3,000 gpm of wastewater, which represents 62% of the average effluent #8 discharged from both wastewater treatment plants. This water will be impounded in a reservoir to be built at the Mattoon site. This reservoir should provide flexibility to mitigate any problems associated with low flows in Cassell and Kickapoo Creeks. In addition, the IDNR has provided its opinion that diverting these effluents would positively impact these streams, allowing them to return to a more natural state.

Existing Air Quality

"The nearest non-attainment and maintenance areas are located in Indianapolis, Indiana (146 miles [235.0 kilometers] away) and Vigo County, Indiana (46 miles [74.0 kilometers] away)."

Information originally provided by IEPA for Section 4.2 indicates that the closest NAA to Mattoon, IL is St. Louis, MO-IL which is approximately 72.3 miles from the proposed site. The closest maintenance area (MA) and distance indicated in the EIS is correct for Vigo County, IN.

Nearby residences

"There are two residences located adjacent to, two residences located within 0.25 mile (0.5 kilometer) of, and 20 additional residences located within 1 mile."

#10

The local economic development authority, Coles Together, has options on several of the residential properties that are closest to the power plant site and is negotiating others. If FutureGen is located in Mattoon these properties will be purchased and vacated thus reducing the population with the greatest impacts and/or exposure risks.

Stream quality

'Cassell Creek is not listed as impaired (IEPA, 2006)."

This is wrong. While Cassell Creek is not included on the 303(d) list, it is listed as not supporting its Aquatic Life Use due to a recent fish kill.

Zoning

'Because the proposed Mattoon Power Plant Site lies 1 mile (1.6 kilometers) west of the Mattoon city limits, it lies within the extra-territorial area where the City of Mattoon Zoning Ordinance may #12|be applied, but the area is currently not zoned."

Please replace the above sentence with the following:

"On May 15, 2007 the City rezoned the portion of FutureGen proposed site that lies within the 1.5 mile extra-territorial area from the existing rural-suburban use to industrial use."

NOVEMBER 2007 13-163

FutureGen Illinois Team (Swager, Ronald – Patrick Engineering) M21.

(The complete comment document submitted to DOE is shown in G8)

Right-of-ways

"North of the Mattoon city limits, the corridor lies on private property for 2 miles (3.2 kilometers). Three property owners own the 2 miles (3.2 kilometers) of ROW, which would require new easements in an area that appears to be primarily farm land. Option contracts have been secured to purchase the three necessary easements. For the last 3.5 miles (5.6 kilometers) of the corridor, the pipeline would be placed on the public ROW of CR 900N. The road ROW is 60 feet (18 meters) wide, with the roadway surface averaging 20 feet (6 meters) wide."

#13 Please replace the above sentences with the following:

"North and west of the Mattoon city limits, the corridor lies on private property for 5.5 (8.9) kilometers) miles. Three property owners own the first 2 miles (3.2 kilometers) of ROW, which would require new easements in an area that appears to be primarily farm land. For the last 3.5 miles (5.6 kilometers) of the corridor, the pipeline would be placed on the ROW of CR 900N. The ROW is proscribed rather than dedicated, and therefore new easements will be required from the current land owner. Option contracts have been secured to purchase two of the three necessary easements from the property owners in the first two miles. Negotiations continue for the remaining easements."

Transportation Corridors

"Assuming the existing road ROWs are of sufficient size to accommodate any new construction, there would be no change to the land use of the transportation corridors."

#14

Please replace the above sentence with the following:

"The only change to the existing road ROW would be at County Highway 13 and the intersection of State Route 121. The intersection would be rebuilt so that CH13 would approach SR 121 at right angles. A turn lane would be constructed on SR 121."

NOVEMBER 2007 13-164

M21. FutureGen Illinois Team (Swager, Ronald – Patrick Engineering)

(The complete comment document submitted to DOE is shown in G8)

Sales Tax Collections

"Coles County collected \$45 million in property taxes in 2003 and \$9.2 million in sales taxes in 2004 (FG Alliance, 2006a). The counties located within the ROI each collected an average of \$38.9 million in sales taxes (FG Alliance, 2006a)."

The figure for average sales tax collections is incorrect - \$38.9M is far too high. Our analysis of sales tax data for this region gives approximately \$3.6M. See the spreadsheet below:

Sales Tax Liability for Calendar year 2004- collected 02/04 through 01/05 (source- Illinois Department of Revenue report to Tuscola City government)

Ш								County		Sales tax
		State Sales	Municipal	Home Rule	Non-Home	County	Countywid	ROT for	Total Sales	less State
		Tax	Tax	Tax	Rule Tax	Tax	e sales tax	Sublic	Tax	portion
5		(5% of	(1% of			(1% of	(.25% of			
		State's	State's 6.25	(locally	(locally	State's	State's	(locally		
		6.25 sales	sales tax	imposed tax	imposed	6.25 sales	6.25 sales	imposed		
		tax rate)	rate)	rate)	tax rate)	tax rate)	tax rate)	tax rate)		
	Douglas	\$9,058,419	\$1,787,760	\$224,558	\$87,125	\$283,216	\$454,763		\$11,895,841	\$2,837,422
	Coles	\$25,174,371	\$5,772,686	\$0	\$1,875,570	\$272,997	\$1,258,449		\$34,354,073	\$9,179,702
	Cumberland	\$1,595,858	\$350,739	\$0	\$0	\$23,998	\$79,745		\$2,050,340	\$454,482
	Moultrie	\$4,523,272	\$782,826	\$0	\$0	\$286,699	\$226,040		\$5,818,837	\$1,295,565
	Champaign	\$90,256,640	\$20,837,964	\$12,330,091	\$0	\$946,226	\$4,511,204	\$3,879,529	\$132,761,654	\$42,505,014
	Edgar	\$5,778,968	\$1,326,920	\$0	\$352,006	\$135,823	\$288,927		\$7,882,644	\$2,103,676
	Macon	\$55,307,269	\$13,017,177	\$9,635,081	\$937,188	\$303,655	\$2,764,646	\$2,231,963	\$84,196,979	\$28,889,710
	Piatt	\$3,987,042	\$847,603	\$0	\$0	\$76,096	\$199,185		\$5,109,926	\$1,122,884
	Clark	\$4,677,610	\$959,397	\$0	\$0	\$153,890	\$233,705	\$693,614	\$6,718,216	\$2,040,606
	Effingham	\$28,798,083	\$6,352,176	\$0	\$0	\$297,389	\$1,439,581		\$36,887,229	\$8,089,146
	Shelby	\$4,658,393	\$953,803	\$0	\$0	\$156,812	\$232,897	·	\$6,001,905	\$1,343,512

 Tuscola ROI
 \$195,681,839
 \$44,723,675
 \$22,189,730
 \$3,251,889
 \$2,328,710
 \$9,782,959
 \$6,111,492
 \$284,070,294
 \$88,388,455

 Mattoon ROI
 \$78,486,006
 \$16,959,387
 \$224,558
 \$1,962,695
 \$1,475,001
 \$3,925,180
 \$693,614
 \$103,726,441
 \$25,240,435

November 2007 13-165

#15

FutureGen Illinois Team (Swager, Ronald – Patrick Engineering) (The complete comment document submitted to DOE is shown in G8) M21.

Response to Comment #1:	The 40 acres is described as "approximate". With a planned capacity of 200 million gallons, this still provides 46 days of supply at 4.3 mgd. Because there is more than adequate land area to accommodate a larger reservoir within the planned 200 acre disturbance footprint at the power plant site a larger reservoir could be accommodated. This information will be taken into account as the planning process progresses, therefore and the final site design may dictate a reservoir of a different size that would be analyzed in a Supplement Analysis; therefore, the text will remain as presented in the EIS.
Response to Comment #2:	Tables S-12 and 3-3 have been revised as follows: "Streams affected: Cassell and Kickapoo creek flows reduced by diversion of effluent discharge water from Mattoon and possibly Charleston wastewater treatment plants to provide process water (3,000 gallons per minute [gpm] [11,356 liter per minute [lpm])."
Response to Comment #3:	In Section 3.8.1; Table S-12; and Table 3-13; Summary Comparisons of Impacts, Wetlands and Floodplains, it states that "up to 29.2 acres" could be impacted. <i>DOE</i> decided to show the upper bound for all impacts for all four sites because at this stage of the project it has not been decided what corridors or options would be selected, therefore, the text will remain as presented in the EIS.
Response to Comment #4:	The following paragraph has been added to Section 3.1.8: "IDNR has the authority to regulate wetlands under the Interagency Wetland Policy Act of 1989 (IWPA) for projects that receive funding or technical assistance from the state. The IWPA defines federal money that passes through a state agency as state funding. Isolated, farmed, and U.S. Army Corps of Engineers (USACE) jurisdictional wetlands are state jurisdictional wetlands under the IWPA. IDNR accepts the procedures outlined in the 1987 USACE Wetland Delineation Manual for delineating wetlands. The IWPA requires mitigation for all adverse impacts regardless of the size of the impacted area or the wetland quality."
Response to Comment #5:	The text has been revised as requested. In addition, Section 3.1.9 was revised as follows: "If listed species were discovered to occur"
Response to Comment #6:	DOE decided to show the upper bound for all impacts for all four sites because at this stage of the project it has not been decided what corridors or options would be selected, thus the text remains as presented in the EIS.
Response to Comment #7:	Section 3.1.7 was revised to state that the pipeline would cross "up to five surface waters". It was decided to show upper bounds for all impacts for all four sites because at this stage of the project it has not been decided what corridors or options would be selected. This is consistent with the upper bound analysis used elsewhere in the EIS where different options were proposed for the same alternative.

FutureGen Illinois Team (Swager, Ronald – Patrick Engineering) (The complete comment document submitted to DOE is shown in G8) M21.

Response to Comment #8:	Text in Tables S-12 and 3-3 was revised as follows: "Streams affected: Cassell and Kickapoo creek flows reduced by diversion of effluent discharge water from Mattoon and possibly Charleston wastewater treatment plants to provide process water (3,000 gallons per minute [gpm] [11,356 liters per minute [lpm]). Proposed reservoir would provide flexibility to mitigate downstream flow impacts." Although it is possible the storage of process water at the power plant may allow more effluent to be diverted to the streams during low flow conditions, there would be no regulatory or other impetus to do so. While the IDNR has provided a biological opinion on the future lower flow rates in the streams, in terms of surface water alone, it is accurate to simply state the flow would be reduced.
Response to Comment #9:	The text in Section 4.2.2.1 has been revised as follows: "The nearest non-attainment and maintenance areas are located in St. Louis, MO-IL (72.3 miles [116.3 kilometers] away)"
Response to Comment #10:	This information will be taken into account as the planning process progresses and more specific residential property information is available. However, without information on which properties are optioned and which are currently in negotiations, DOE believes that it is appropriate to retain the numbers in the EIS in order to show the maximum effect that the FutureGen facility could have on the site.
Response to Comment #11:	The text in Section 4.7.2 has been revised to match Table 4.7-1 "Cassell Creek is listed as impaired due to fish kills" (IEPA, 2006). Section 4.7.2 and Section 4.7.3 were also revised accordingly.
Response to Comment #12:	Paragraph regarding extra-territorial area has been deleted in Section 4.11.3.1 and the following sentence was added at end of previous paragraph: "In addition, the May 15, 2007, rezoning of the 1.5-mile (2.4-kilometer) extra-territorial area to industrial use allows the proposed Power Plant site to be compatible with the zoning ordinance."
Response to Comment #13:	The text in Section 4.15.3.1 has been revised as follows: "North and west of the Mattoon city limits, the corridor lies on private property for 5.5 (8.9 kilometers) miles. Three property owners own the first 2 miles (3.2 kilometers) of ROW, which would require new easements in an area that appears to be primarily farm land. For the last 3.5 miles (5.6 kilometers) of the corridor, the pipeline would be placed on the ROW of CR 900N. The ROW is proscribed rather than dedicated, and therefore new easements will be required from the current land owner. Option contracts have been secured to purchase two of the three necessary easements from the property owners in the first two miles. Negotiations continue for the remaining easements."
Response to Comment #14:	The text in Section 4.11.3.2 has been revised as follows: "The only change to the existing ROW would be at CH 13 and the intersection of SR 121. The intersection would be rebuilt so that CH 13 would approach SR 121 at right angles. A turn lane would be constructed on SR 121. The Illinois Department of Transportation would be responsible for the proposed construction and related cost."

M21. FutureGen Illinois Team (Swager, Ronald – Patrick Engineering)

(The complete comment document submitted to DOE is shown in G8)

Response to Comment #15:

DOE agrees the average county sales tax cited in the EIS for the Mattoon and Tuscola socioeconomics ROIs were high. The figures have been corrected. However, DOE believes the figures suggested in the comment were low. The revised figures reflect the average ROI county data as derived from the Mattoon and Tuscola EIVs.

The text has been revised in Section 4.19.2.2 from \$38.9 million to approximately \$10 million and Section 5.19.2.2 from \$11.3 million to approximately \$9 million.

Tuscola, Illinois Table of Comments

T1.	Cabot Corporation (Burnes, Kennett)	13-171
T2.	Tuscola Fire Department (Hettinger, Steve L.)	13-173
T3.	GE Service	13-175
T4.	Landeck, Judy	13-177
T5.	Patterson, William	13-179
T6.	Patterson, Marilyn Sue	13-182
T7.	BRH Properties (Robinson, Chris)	13-185
T8.	Property Management (Hardwick, C. T.)	13-187
T9.	McDaniel, Curt	13-189
T10.	Edmiston, Catherine	13-191
T11.	U.S. Representative Timothy Johnson (Jones, Matthew)	13-196
T12.	Illinois Department of Commerce and Economic Opportunity (Ribley, Warren)	13-198
T13.	Tuscola School System (Burgess, Joe)	13-203
T14.	Illinois Department of Natural Resources – Illinois State Water Survey	
	(Knapp, Vernon)	13-205
T15.	Carle Foundation Hospital (Cook, David)	13-208
T16.	Arrow Carle Ambulance, Air Life, Air Medical Transport and Carle Regional EMS	
	Systems (Sapp, Larry)	13-210
T17.	Carle Foundation Hospital (Guffey, Anita)	13-212
T18.	Looby, William	13-214
T19.	Environmental Law and Policy Center (Matchett, Barry)	13-216
T20.	Tuscola Stone Company (Shoemaker, Alan)	13-218
T21.	Cabot Corporation (Kleiss, Dan)	13-220
T22.	Clinton, Reggie	13-222
T23.	Tuscola Economic Development, Inc. (Moody, Brian)	13-224
T24.	CSX Transportation (Livingston, Tom)	13-227
T25.	Assistant Chief, Tuscola Fire Department (Wineland, George)	13-229
T26.	Ambitec Engineering (Yoakum, James)	13-233
T27.	Kennedy, John	13-235
T28.	Hanner, Dennis	13-237
T29.	Robertson, Ann	13-239
T30.	Illinois State House of Representatives (Rose, Chapin)	13-243
T31.	Schumann, Robert	
T32.	FutureGen Illinois Team (Swager, Ronald – Patrick Engineering) (The complete	
	comment document submitted to DOE is shown in G8.)	13-247

Commentor (Alphabetical)	Commentor #
Ambitec Engineering (Yoakum, James)	T26
Arrow Carle Ambulance, Air Life, Air Medical Transport and Carle Regional EMS Systems (Sapp, Larry)	T16
Assistant Chief, Tuscola Fire Department (Wineland, George)	T25
BRH Properties (Robinson, Chris)	T7

NOVEMBER 2007 13-169

Commentor (Alphabetical)	Commentor #
Cabot Corporation (Burnes, Kennett)	T1
Cabot Corporation (Kleiss, Dan)	T21
Carle Foundation Hospital (Cook, David)	T15
Carle Foundation Hospital (Guffey, Anita)	T17
Clinton, Reggie	T22
CSX Transportation (Livingston, Tom)	T24
Edmiston, Catherine	T10
Environmental Law and Policy Center (Matchett, Barry)	T19
FutureGen Illinois Team (Swager, Ronald – Patrick Engineering)	T32
GE Service	Т3
Hanner, Dennis	T28
Illinois Department of Commerce and Economic Opportunity (Ribley, Warren)	T12
Illinois Department of Natural Resources – Illinois State Water Survey (Knapp, Vernon)	T14
Illinois State House of Representatives (Rose, Chapin)	T30
Kennedy, John	T27
Landeck, Judy	T4
Looby, William	T18
McDaniel, Curt	T9
Patterson, Marilyn Sue	T6
Patterson, William	T5
Property Management (Hardwick, C. T.)	T8
Robertson, Ann	T29
Schumann, Robert	T31
Tuscola Economic Development, Inc. (Moody, Brian)	T23
Tuscola Fire Department (Hettinger, Steve L.)	T2
Tuscola School System (Burgess, Joe)	T13
Tuscola Stone Company (Shoemaker, Alan)	T20
U.S. Representative Timothy Johnson (Jones, Matthew)	T11

NOVEMBER 2007 13-170

T1. Cabot Corporation (Burnes, Kennett)



June 26, 2007

Mr. Mark McKoy NEPA Document Manager U.S. Department of Energy, National Technology Laboratory P.O. Box 880 Morgantown, WV 26507-0880

Kennett F. Burnes

Chairman, President and Chief Executive Officer Dear Mr. McKoy:

Cabot Corporation is pleased to offer this letter of support for the City of Tuscola in its bid to attract the FutureGen Initiative to Eastern Illinois.

Cabot has been an active member of the Tuscola business community for more than 50 years. During that time, Tuscola has provided a business climate, quality-of-life, and community values that have greatly contributed to the successful operation of our manufacturing facility. Our business and our employees have been able to succeed and thrive in Tuscola.

Tuscola also provides a well-developed infrastructure that allows convenient access to major cities via railways, highways and airports. The city's commitment to the development and maintenance of this infrastructure is essential for the transport of raw materials and machinery we require, and are necessary for the export of Cabot products worldwide. The city's well-maintained water and sewer systems, good schools, affordable housing, and parks and other recreational areas, contribute to a high standard of living for Cabot employees and their families. These and other amenities help Cabot to attract and retain the skilled labor force needed to maintain our competitive advantage.

If sited in Tuscola, The FutureGen Initiative can potentially provide an opportunity for the development of new electricity generation technology with positive environmental impacts that would benefit both residents and businesses. As one of the major employers in Tuscola area, Cabot looks forward to learning more about the FutureGen Initiative.

Sincerely,

Kennett F. Burnes Chairman and CEO Cabot Corporation

lun +B

Cabot Corporation | Two Seaport Lane | Suite 1300 | Boston, Massachusetts 02210-2019 tel (617) 342 6200 | fax (617) 342 6209 | www.cabot-corp.com

#1

T1. Cabot Corporation (Burnes, Kennett)

Response to Comment #1:

Comment noted and will be included in the Administrative Record of the EIS.

T2. Tuscola Fire Department (Hettinger, Steve L.)

From: Steve Hettinger [tfdchief@tuscola.org]

Sent: Monday, July 02, 2007 5:43 PM **To:** FutureGen.EIS@netl.doe.gov **Subject:** Comments, FutureGen Project

Dear Mr. McKoy:

My name is Steve Hettinger and I am the Chief of the Tuscola Fire Department. During the past months that we have been a finalist for FutureGen, numerous citizens in the Tuscola area have approached me. They have questioned whether TFD is prepared to handle emergencies at FutureGen, if it should come to our city. Part of their concern is that during the inevitable emergency, the environment, which of course includes them, may be impacted if TFD cannot handle the emergency. My answer has been yes, we are prepared and comfortable with our ability to meet the challenges of emergency response to FutureGen.

For fifty years, the Tuscola Fire Department has partnered and collaborated with industry to handle their emergencies, and responded with them to emergencies in the area. Specifically, the industries to our west have been involved with processes not that different from FutureGen, and over the years, TFD has been successfully involved in mitigating many emergencies at those facilities. Additionally, those industries have offered training experience for TFD personnel at facilities like Texas A & M and Pueblo Colorado to insure that we are ready for their emergencies. Each year a number of TFD personnel take part in forty hours of training at these renowned training facilities, and many additional hours at the industrial facilities in Tuscola.

There have been challenges, but I believe we have met them, and industry has always been there to support us in doing so. If you ask them, I am confident that they will agree. I have been with TFD for thirty years, and have been a part of the development of emergency response to industry and emergency response operations. My Assistant Chief, George Wineland was the Fire Brigade and Safety Officer at one of the facilities to our west for thirty-five years. I believe we are ready to meet the challenge.

Thank you, Steve L. Hettinger Fire Chief Building/Electrical Inspector City of Tuscola 214 N. Main Tuscola, IL 61953 www.tuscola.org Office Phone: 217-253-2112

Fax: 217-253-5026 Cell: 217-369-2511

November 2007 13-173

#1

T2. Tuscola Fire Department (Hettinger, Steve L.)

Response to Comment #1:

Comment noted and will be included in the Administrative Record of the EIS.

T3. GE Service

FutureGen Project

Public Hearing

Draft Environmental Impact Statement

Tuscola, Illinois

Environmental Impact Statement for Implementation of the FutureGen Project U.S. Department of Energy, National Energy Technology Laboratory

Comment Form on Draft EIS

(Please print clearly)

Must be received on or before July 16, 2007.

			- 10	N ASSET TO IT 100% -
	THE AM	CEA- WE	Sullact	±1 /00 /0 -
· ·		· ·		
	ld like to receive a cop	Hard Copy	and later of walkers from the	☐ CD/Summary
	L FutureGen EIS The Draft	Hard Copy	the internet at h	ttp://www.eh.doe.gov/nepa/.
	The Draft Comment form Mr. Mark L. Mcl NEPA Docume P.O. Box 880 Morgantown, W.	Hard Copy EIS is available via to the may be mailed to the Moy ant Manager IV 26507-0880	the internet at h : Co M (3	ttp://www.eh.doe.gov/nepa/. comment forms may be faxed to: r. Mark L. McKoy 04) 285-4403 (Fax) r sent by electronic mail to:
FINA	The Draft Comment form Mr. Mark L. Mc NEPA Docume P.O. Box 880	Hard Copy EIS is available via the may be mailed to the Manager IV 26507-0880 on Project EIS	the internet at h : Co M (3	ttp://www.eh.doe.gov/nepa/. comment forms may be faxed to: r. Mark L. McKoy 04) 285-4403 (Fax)

June 2007

T3. GE Service

Response to Comment #1:

Comment noted and will be included in the Administrative Record of the EIS.

T4. Landeck, Judy

Dear Mr. McCoy

Our Sesquicentennial Celebration is now over and we are all very proud of the event. I wish all of you could have been here. We are now officially 150 years old! Last night at City Council we topped the celebration with a proclamation by Mayor Kleiss and a wonderful cake.

I am one of the co-authors of "Tuscola Strolling Through the Past." I hope you have seen a copy. I autographed one for Otis. He is one great guy - as you all are for all of your efforts. Tuscola would be a great sight for FutureGen - in fact the best sight. I trust you have heard and know all the reasons!

Hope to hear from you soon. Sincerely,

Judy Landeck

T4. Landeck, Judy

Response to Comment #1:

Comment noted and will be included in the Administrative Record of the EIS.

T5. Patterson, William FutureGen Project

Environmental Impact Statement for Implementation of the FutureGen Project U.S. Department of Energy, National Energy Technology Laboratory

PUBLIC HEARING COMMENT CARD

TUSCOLA

	PLEASE PRINT CLEARLY. IF MAILED, PLEASE HAVE THIS CARD POST-MARKED ON OR BEFORE JULY 16, 2007.
	I LIVE ON THE N.W. CORNER OF THE TUSCOLA SITE. I STILL
	HAVE CONCERNS WITH COAL DUST AND NOISE, EXCESIVE
	TRAFFIC.
	WE HEARD AT THE MEETING THAT THE CHEMICALS
41	TO BE USED ATTHE POWER PLANT WILL OR MAX
† I	CARSE A LOW GROUND FOG. WILL IT CAUSE PITTING
	OR CORROSION ON METAL, AS DID CABOT & U.S.L. CHEMICALS
	IN WHAT AMOUNTS WILL AMMONIA BE USED.
	WHAT ARE THE CHANCES OF CRACKED FOUNDATIONS DUE TO
	VIBERATIONS FROM THROADING COAL
	I WOULD LIKE TO RECEIVE A COPY OF THE FINAL FUTUREGEN EIS HARD COPY CD / SUMMARY
	NAMEWILLIAM A. PATTERSON ORGANIZATION
	ADDRESS 751E CR 1050N CITY TUSCOLA STATE IL ZIP 6/953
	E-MAIL ADDRESS WILLIAM. PATTERSON@ NETCARE-IL. COM

T5. Patterson, William

Response to Comment #1:

The EIS addresses the point of noise associated with coal unloading at the Tuscola Site in Section 5.14.3.2. Noise is anticipated to be generated from unloading/loading activities such as the movement of containers, placement of coal feedstock on conveyor systems, and surficial contact of rail containers with other metallic equipment. Based on the estimated number of coal deliveries to the proposed power plant site, DOE predicted an hourly Leq of 69 dBA from unloading/loading activities at the rail yard using noise prediction equations provided in Table 5-6 of FTA's Noise and Vibration Assessment guidance document. This estimate assumes that the coal unloading facility would not be enclosed in a building. DOE anticipated little or no increase in the noise level at the three closest residences (SL-1 [the Patterson residence], SL-2, and SL-3) along CR 1050N because the coal unloading/loading area would likely be located near the southern boundary of the proposed site, which is approximately 0.5 mile from the closest residential receptors.

DOE did not evaluate the impacts of intermittent noise and vibrations that may be generated by rail car shakers if they are used to loosen coal material from the walls of the rail cars during unloading activity. The noise and vibration associated with rail car shakers would be considered if they are included in the final design.

It is not known at this time if the coal unloading facility would be enclosed in a building or not. As noted above, the EIS analysis assumes that it would not be enclosed. The particulate matter (PM) emissions estimated for the emissions envelope include dust from material handling including coal dust. As stated in Sections 4.2.3.2; 5.2.3.2; 6.2.3.2; and 7.2.3.2, PM emissions from coal unloading and handling are not expected to appreciably change air quality because emissions would be reduced by minimizing points of transfer of the material, enclosing conveyors and loading areas, and installing control devices, such as baghouses and wetting systems. The FutureGen Project is in the early stages of design and, although the major features of the project are known, the engineering design plans for the coal handling operation (i.e., equipment specifications) are still in the development phase.

It is anticipated that project-related traffic during construction and normal plant operations would cause ambient noise levels to increase at sensitive receptors located near the assigned transportation routes. As noted on the EIS summary Table S-12, noticeable traffic noise impacts (a 3 dBA or more change in the ambient noise level) were predicted to occur at receptors located along the CR 750E (up to 14 dBA) and CR 1050N (up to 7 dBA) roadway segments leading to the proposed power plant site. Noise mitigation measures, including evenly distributing project-related trips throughout the day, or scheduling more deliveries on rail, could be considered to limit the number of project-related trips, particularly heavy trucks, passing by these residential receptors during construction and normal plant operations. However, these potential mitigation measures would not be decided upon until a site is selected and the design is finalized.

T5. Patterson, William

Response to Comment #1:

EIS Section 5.14.3.2 addresses the potential impacts of ground-borne vibrations from coal unloading activity on the closest cluster of receptors near proposed Tuscola power plant site. Based on FTA's vibration impact assessment screening methodology, it was concluded that no vibration impacts are anticipated because none are located within the 200-foot distance screening threshold. The closest residential receptor (SL-8) that could possibly be affected by ground-borne vibrations generated by project-related rail deliveries is approximately 320 feet from the CSX rail line, along the western side of the City of Tuscola.

The following has been added to EIS Sections 4.2.3.2; 5.2.3.2; 6.2.3.2; and 7.2.3.2 under the discussion of Local Plume Visibility as follows:

"Evaporated water would be pure water, although water droplets carried with the exhaust air (called drift) would have the same concentration of impurities as the water entering and circulating through the tower. Water treatment additives could contain anti-corrosion, anti-scaling, anti-fouling and biocidal additives which can create emissions of VOCs, particulate matter, and toxic compounds. The drift is not expected to cause excessive pitting or corrosion of metal on nearby structures or equipment due to the relatively small amount of water released and the presence of trace amounts of anti-corrosion additives. Similarly, the treatment additives are not expected to cause noticeable adverse impacts to local biota due to the very small amounts released."

"However, as a best management practice, the drift rate and associated deposition of solids could be reduced by employing baffle-like devices, called drift eliminators."

The estimated amounts of ammonia used by the project are discussed in Section 2.5.6.4 and in the Materials and Waste Management sections of the EIS: Section 4.16.3.2, Table 4.16-6; Section 5.16.3.2, Table 5.16-6; Section 6.16.3.2, Table 6.16-6; and Section 7.16.3.2, Table 7.16-6.

T6. Patterson, Marilyn Sue

FutureGen Project

Environmental Impact Statement for Implementation of the FutureGen Project U.S. Department of Energy, National Energy Technology Laboratory

PUBLIC HEARING COMMENT CARD

PLEASE PRINT CLEARLY. IF MAILED, PLEASE HAVE THIS CARD POST-MARKED ON OR BEFORE JULY 16, 2007.

LIVE ON NORTH West CORNEY CONCERNS NOISE From TRAIN COAL CARS, DUST From COAL, IS THE TRAIN

CAR UNIDADINA QUINA, to be inside A Building?

The heavy Traffic That Will be Coming by here

AND MISSING The CONNEY, STAFFING SEMING BY HERE

ARDUND THE CONCERNED ABOUT WHEEL WHAT.

LAM STILL CONCERNED ABOUT WHEEL WHAT.

WHAT ARE THE CHANCES OF CRACKED FOUNDATION

DUE TO VIBERATIONS THOM UNKNOWN Q COAL WE HAVE.

A BASEMENT.)

INCOLD LIKE TO RECEIVE A COPY OF THE FINAL FUTUREGENEIS HARD COPY CO/SUMMARY

NAME MARILYN SUR PATTERSON ORGANIZATION

ADDRESS 75/ E CO. Rd. 1050N CITY TUSE OLD STATE III. ZIP (0/953)

EMAIL ADDRESS

T6. Patterson, Marilyn Sue

Response to Comment #1:

The EIS addresses the point of noise associated with coal unloading at the Tuscola Site in Section 5.14.3.2. Noise is anticipated to be generated from unloading/loading activities such as the movement of containers, placement of coal feedstock on conveyor systems, and surficial contact of rail containers with other metallic equipment. Based on the estimated number of coal deliveries to the proposed power plant site, DOE predicted an hourly Leq of 69 dBA from unloading/loading activities at the rail yard using noise prediction equations provided in Table 5-6 of FTA's Noise and Vibration Assessment guidance document. This estimate assumes that the coal unloading facility would not be enclosed in a building. DOE anticipated little or no increase in the noise level at the three closest residences (SL-1 [the Patterson residence], SL-2, and SL-3) along CR 1050N because the coal unloading/loading area would likely be located near the southern boundary of the proposed site, which is approximately 0.5 mile from the closest residential receptors.

DOE did not evaluate the impacts of intermittent noise and vibrations that may be generated by rail car shakers if they are used to loosen coal material from the walls of the rail cars during unloading activity. The noise and vibration associated with rail car shakers would be considered if they are included in the final design.

It is not known at this time if the coal unloading facility would be enclosed in a building or not. As noted above, the EIS analysis assumes that it would not be enclosed. The particulate matter (PM) emissions estimated for the emissions envelope include dust from material handling including coal dust. As stated in Sections 4.2.3.2, 5.2.3.2, 6.2.3.2, and 7.2.3.2, PM emissions from coal unloading and handling are not expected to appreciably change air quality because emissions would be reduced by minimizing points of transfer of the material, enclosing conveyors and loading areas, and installing control devices, such as baghouses and wetting systems. The FutureGen Project is in the early stages of design and, although the major features of the project are known, the engineering design plans for the coal handling operation (i.e., equipment specifications) are still in the development phase.

It is anticipated that project-related traffic during construction and normal plant operations would cause ambient noise levels to increase at sensitive receptors located near the assigned transportation routes. As noted *in* the EIS summary *Table S-12*, noticeable traffic noise impacts (a 3 dBA or more change in the ambient noise level) were predicted to occur at receptors located along the CR 750E (up to 14 dBA) and CR 1050N (up to 7 dBA) roadway segments leading to the proposed power plant site. Noise mitigation measures, including evenly distributing project-related trips throughout the day, scheduling more deliveries on rail, or purchasing the properties on the proposed site could be considered to limit the number of project-related trips, particularly heavy trucks, passing by these residential receptors during construction and normal plant operations. However, these potential mitigation measures would not be decided upon until a site is selected and the design is finalized.

EIS Section 5.14.3.2 addresses the potential impacts of ground-borne vibrations from coal unloading activity on the closest cluster of receptors near proposed Tuscola power plant site. Based on FTA's vibration impact assessment screening methodology, it was concluded that no vibration impacts are anticipated because none are located within the 200-foot distance screening threshold. The closest residential receptor (SL-8) that could possibly be

T6. Patterson, Marilyn Sue

affected by ground-borne vibrations generated by project-related rail deliveries is approximately 320 feet from the CSX rail line, along the western side of the City of Tuscola.

FutureGen would not draw groundwater from the power plant site, so water supplies should not be reduced in this area. The buildings and parking lots of the FutureGen facility would reduce infiltration of rain water locally, but recharge over the area extent of the shallow aquifers tends to support the idea that recharge is not likely to be noticeably diminished when a comparatively small part of the recharge area is rendered less permeable by buildings and parking lots. Contamination of shallow aquifers is a possibility with any power plant facility. FutureGen would be constructed with cement catch basins or pads beneath many facilities where contamination would be most likely to originate. Spill control plans would be developed and implemented to further reduce the chance of soil and groundwater contamination. If coal or ash are stored in open areas, consideration would be given to the placement of liners beneath these materials.

T7. BRH Properties (Robinson, Chris)

FutureGen Project

Environmental Impact Statement for Implementation of the FutureGen Project U.S. Department of Energy, National Energy Technology Laboratory

PUBLIC HEARING COMMENT CARD

WE	C00 L	IORWA	ND TO	THE		THE STATE OF THE S
 _						
tutus	EGEN	OPEKA	TION	N T	uscol4,	Illinois
 HOPB	. To	HAUE	You	HERE	_	
					100	
-	70 (00)					
WOULD LIKE TO RECEI	IVE A COPY OF THE	FINAL FUTUREGEN EI	s D HARD COL	ev 🗇 en/	CLIMANA DV	
ROBINSON			BRH			
						HOVE TO HAVE YOU HERE—

T7. BRH Properties (Robinson, Chris)

Response to Comment #1:

Comment noted and will be included in the Administrative Record of the EIS.

T8. Property Management (Hardwick, C. T.) FutureGen Project

Environmental Impact Statement for Implementation of the FutureGen Project
U.S. Department of Energy, National Energy Technology Laboratory
PUBLIC HEARING COMMENT CARD

T8. Property Management (Hardwick, C. T.)

Response to Comment #1:

Comment noted and will be included in the Administrative Record of the EIS.

T9. McDaniel, Curt

FutureGen Project

Environmental Impact Statement for Implementation of the FutureGen Project U.S. Department of Energy, National Energy Technology Laboratory

PUBLIC HEARING COMMENT CARD

	TUSCOLA
	PLEASE PRINT CLEARLY. IF MAILED, PLEASE HAVE THIS CARD POST-MARKED ON OR BEFORE JULY 16, 2007.
	DEAR MARK - I WENT TO BOTH PUBLIC HEARINGS AND WAS
	VERY Impressed with THE FUTURE GEN Project. I HAVE Lived
	IN Tuscola For 63 YEARS AND TUSCOLA Would BE THE PERFECT
	Site For FUTURE GEN. WE HAVE All THE WATER THAT IS
#1	Needed, I worked For 23 YEARS AT THE Chemical
	Plant Equistar, And THEY would BY THE HYdrogen.
	ALSO CABOT Would BY THE HYDrogEN AND WE HAVE
	A Great WORK FORCE IN THE TUSCOLA AREA. All.
	THINGS CONSIDERED, TUSCOLA WOULD BE THE BEST SITE
	For THIS FUTURE GEN Project. THANK YOU
l	I WOULD LIKE TO RECEIVE A COPY OF THE FINAL FUTUREGEN EIS - HARD COPY - CD/SUMMARY
	NAME CUTT MCDANIEL ORGANIZATION SMALL BUSINESS MAN 9 Semi Retired
	ADDRESS 509 CHERRY St CITY TUSCOLA STATE ILZIP 61953
	E-MAIL ADDRESS

T9. McDaniel, Curt

Response to Comment #1:

Comment noted and will be included in the Administrative Record of the EIS.

T10. Edmiston, Catherine July 14, 2007

Environmental Manager Mark McCoy U.S. Department of Energy National Energy Tech Lab P.O. Box 880 244 Morgantown, W. Virginia 26507-0880

Dear Sir:

Enclosed is a list of questions I would like to have answered regarding the Public Hearing for FutureGen in Tuscola. I know people in that area who are concerned, and I attended the first hearing there.

Please mail the answers to Catherine Edmiston, 601 W. Adams St., Abingdon, Ill. 61410. Thank you,

Sincerely, Catherine Edmiston

Catherine Edmiston Montgomery Co. Landowner

Phone (309) 462-2796 Ledmiston @ abingdon, net



Catherine Edmiston 601 W. Adams St. Abingdon, IL 61410

edmiston@abingdon.net (309) 462-2796

T10. Edmiston, Catherine July 14, 2007

Questions to be answered about FutureGen:

- l. "Everybody wants to see FutureGen come to Illinois." Because it is a coalfired plant, that statement is debatable. Why have you not developed other sources of energy, other than coal, that do not pollute, and do permanent damage to the State of Illinois? These government grants could go to develop wind power, or hydro-electric power, or solar power!
- 2. Longwall mining will damage 205,000 acres of farmland in Montgomery County (Hillsboro-Litchfield area) and this is just "the tip of the iceberg". From our research, we have found that fresh water supplies can be destroyed, aquifers, wells and springs drained, and earthquake-like damage to farmland, timber, homes and buildings, roads, bridges and even cemeteries, which these ruthless companies have got permission to mine under, taking nearly 95 percent of coal, dropping the surface five feet with earthquake like damage. FutureGen will be contributing to the destruction of Illinois by using coal for their energy source. Also, what pollutants will still go into the atmosphere, even with "clean coal" use? FutureGen contributes to global warming?
- 3. The storing of CO2 underground has its hazards. If it escapes, in a cloud, it is an asphyxiant and can kill people, and animals in just a breath or two. I am not impressed with the State of Illinois taking over the liability! How careful would a corporation be, in squestering it underground, when the company knows it isn't liable for any accidents? What citizen wants to pay his tax money out for liability insurance for a corporation?
- 4. How will CO2 stored underground in large amounts affect the water supplies, and aquifers? Temperatures get warmer as you go further underground? What difficulties will that cause in storing large amounts?
- 5. How will sequestration of CO2 affect land and property values on the surface?
- 6. Will FutureGen be piping in CO2 from other places to store? What are the hazards of running a pipeline across country with CO2?

13-192

#2

#1

#3

#4

#5

#6

NOVEMBER 2007

T10. Edmiston, Catherine

Response to Comment #1:

DOE oversees numerous programs that are investigating and supporting a wide variety of renewable energy generation technologies, including wind, solar, and hydro. However, the particular goal of the FutureGen Program is to demonstrate an advanced power generation facility based on fossil fuels, specifically coal. Hence, technologies that would not be based on coal use are not within the scope of the FutureGen Project.

Response to Comment #2:

The effects of long-wall mining for coal are well known and well described in general. FutureGen does not aim to change mining techniques, and for the proposed project DOE has no decisions that would affect coal mining. FutureGen would test coal from various locations in an effort to demonstrate operations of its technologies on a variety of coal types and qualities. For purposes of the project, it is not envisioned that coal would be consumed from only one or even just a few locations. FutureGen is intended to facilitate the development of technologies that would allow the recognition of the President's goal of a zero emissions, coal-based power plant. While such a power plant is not yet within the realm of economic practicality, the FutureGen Project would have very low emissions of conventional pollutants. Reducing carbon dioxide emissions, the greenhouse gas of greatest concern from coal-fired power plants, is an ambitious goal of FutureGen, with a target of >90 percent captured and permanently sequestered in deep saline formations.

Other emissions, such as sulfur, NOx, particulate matter, mercury, slag, ash and even water emissions, are also targeted for significant reductions compared to state-of-the art technologies.

Response to Comment #3:

Carbon dioxide can be an asphyxiant when it displaces air. Therefore, DOE assessed the risks of leaks from the underground storage and the potential for harm, including asphyxiation. The risks of severe consequences from a leaking reservoir appear to be very low and are much lower than for the capture and pipeline transport of the CO_2 . Under the Clean Coal FutureGen for Illinois Act (Public Act 095-0018), the State of Illinois would assume ownership and liability at a specified point in the process (when the CO_2 is conveyed into the injection well), the liability would be limited in scope (e.g., it would not cover intentional mishandling of the CO_2 or non-compliance with applicable regulations), and the liability would be covered by any insurance purchased by the State, to the extent that insurance is available. Because the sequestration of CO_2 in saline aquifers represents a first-of-a-kind venture that benefits the public in general, it is not unreasonable to arrange for liability sharing for this project.

Response to Comment #4:

Carbon dioxide stored underground in the FutureGen Project is not likely to affect water supplies. Carbon dioxide stored underground primarily presents two potential hazards to water supplies (including aquifers used for drinking water): (1) leakage of the CO₂ upwards into underground sources of drinking water and surface waters, and (2) displacement of native fluids into underground sources of drinking water and surface waters. If CO₂ migrates up into water supplies, the water could become carbonated (like soda pop) and, therefore, would be more acidic. The increased acidity could dissolve more mineral matter into the water as well as make the water less habitable (a concern for surface water). If displaced native fluids (primarily the concern would be with salt water) migrate up into water supplies, the water supplies could be rendered unsuitable for their intended uses (e.g., it could become too salty for drinking water and for freshwater aquatic life) until the displaced fluids are flushed out (or move downstream). The conclusions in DOE's Risk

T10. Edmiston, Catherine

Assessment is that there is very little risk of CO₂ migrating up into underground sources of drinking water and surface waters. The risk is also very low for displaced native fluids moving up into underground sources of drinking water and surface waters. Potential consequences are further explained in the Risk Assessment and in the site-specific Environmental Information Volumes (see, e.g., FG Alliance 2006c or FG Alliance 2006d, Section 8.4, Receptors and Environmental Impact Thresholds). The current DOE view is that the risks and potential consequences of leakage and displaced fluids are likely to be outweighed by the risks and potential consequences of global climate change resulting from our society's failure to take action.

On average, earth temperatures do increase with depth. It is anticipated that the routine practice of measuring the temperature in the target reservoir would be honored for this project. The engineers would then assess the potential for adverse effects, either from thermal expansion of the CO₂ or from thermal shock to the well bore and reservoir rock as cooler CO₂ is injected into warmer rock. Typical reservoir temperatures observed in the oil and gas industry range up to around 300 degrees Fahrenheit. At the Mattoon and Tuscola sites, for example, the reservoir is predicted to have a temperature of about 130 degrees Fahrenheit. The CO₂ captured in the FutureGen power plant would also be at elevated temperatures at the time of capture. Recent analyses have estimated the temperature of CO₂ entering the pipeline at 95 degrees Fahrenheit. If it is piped to the sequestration well, the CO₂ would cool down, especially during times of cold weather. This would not be a concern at Mattoon, where the injection well is located at the power plant site. But, for Tuscola, where the pipeline would be 11 miles long, the CO₂ would arrive at the well head with temperatures ranging from around 65 degrees Fahrenheit in the winter months to perhaps 93 degrees Fahrenheit during the summer, if no insulation is installed around the pipeline (FG Alliance, 2006d).

The cooled CO₂ would then perhaps be injected into a warmer reservoir. As the CO₂ travels down the well bore, it is heated by the surrounding material (surrounding rock and well materials that conduct heat) and by the weight of the overlying column of CO₂. As the CO₂ reached the top of the reservoir, it would have a temperature estimated to be in the range of 87 degrees to 109 degrees Fahrenheit (FG Alliance, 2006d). As a result, the well bore would cool down, the surround rock would cool down, and the reservoir where the CO₂ is being injected would cool down. As planning work progresses, the engineers would assess whether the drop in temperatures would cause damage to the well by thermal contraction of various components. They would also assess whether cooling on the rock surrounding the well, cooling of the reservoir rock, and cooling of the cap rock (seal) would cause new cracks to form or would enlarge existing cracks and fractures in these units. DOE and the Alliance would conduct these assessments as data (such as the reservoir bulk thermal conductivity, the rock's coefficient of thermal expansion, and the rock's tensile strength) are gathered during the detailed characterization phase, and the results should be reported along with the Supplement Analysis that would be prepared by DOE at the conclusion of the characterization phase. If it appears that a problem could occur, either insulation would be installed around the pipeline to reduce cooling of the CO₂, or heaters would be installed in the pipeline near the well head to raise temperatures to safe levels. A safety shutoff might also be installed to prevent injection of CO₂ that is too cool following periods of pipeline shutdown or heater shutdown.

T10. Edmiston, Catherine

Response to Comment #5:

DOE does not know how the sequestration of CO_2 would specifically affect land and property value; however, land surface rights could be affected the same as occurs with oil and natural gas exploration and production. Subsurface mineral rights (or pore space rights) could become more valuable if geologic sequestration becomes a routine practice.

Response to Comment #6:

Except at the Odessa Site, FutureGen would store only the CO₂ generated in the FutureGen power plant. The only exception would be an initial test injection of CO₂ trucked or piped from another source to verify the suitability of the intended target reservoir(s). At the Odessa Site, CO₂ from FutureGen may be co-mingled in a commercial pipeline with CO₂ from other sources before a quantity equal to that produced by FutureGen is sequestered in the target reservoirs. At the Odessa Site, the opportunity would exist to sequester more or different CO₂ than would be captured by FutureGen. Pipeline hazards are thoroughly reviewed in the Risk Assessment (available in electronic form on the FutureGen Project EIS CD and on the websites where the EIS can be downloaded).

T11. U.S. Representative Timothy Johnson (Jones, Matthew)

Public Hearing Oral Comment (see full transcript in Appendix K)

```
20
                               MATTHEW JONES: I'm not sure which direction I'm
              21
                    supposed to face here.
              22
                          My name is Matthew Jones. Real brief. I am
              23
                    representing Congressman Tim Johnson who most of you all
              24
                    know. Congressman could not be here, obviously; they were
  0029
                    out in Washington, D.C. voting. But he is en route to come
               1
               2
                    back home. Never the less, he wanted to me express to all
               3
                    of you that, obviously, we all know how important this
               4
                    project is. But more importantly, that, not only as
               5
                    Congressman Johnson but a lot of you local, state and
                    federal officials have all been working together.
               6
               7
                          And that's one of the rare benefits of an opportunity
               8
                    like this is to actually see people working together. And
                    I know, in this time of age, regardless if you're
               9
                    republican or democrat, it's nice, it's refreshing to see a
              10
              11
                    project for the common good and everybody working
              12
                    together.
#1
              13
                          And, obviously, with all of that said, we want to
                    bring it to Illinois. And I realize we're in the Tuscola
              14
                    site, but we represent both cities. Now, I'm not going to
              15
                    lie. I'm from Arthur, Illinois; and I'm from Douglas
              16
              17
                    County. I have been for six generations. Well, not me
              18
                    personally, but my family. So I want to see it right here
              19
                    for the obvious reasons, the jobs, the environmental impact
              20
                    and, obviously, the energy.
                          But from Representative Congressman Johnson, we just
              21
              2.2
                    want to bring it to Illinois; because it's, obviously,
                    going to impact everyone directly or indirectly. And it's
              23
                    for the common good for everybody. So, I didn't have a big
              24
  0030
                    long speech prepared. I know I'm under the 5 minutes. So
               1
               2
                    I hope that will be pleasing to everybody. But thank you
               3
                    very much for inviting us, and I will definitely relay that
                    there was a large support here in the Tuscola site.
               4
               5
                          So thank you very much.
```

T11. U.S. Representative Timothy Johnson (Jones, Matthew)

Response to Comment #1: Comment noted and will be included in the Administrative Record of the EIS.

T12. Illinois Department of Commerce and Economic Opportunity (Ribley, Warren)

Public Hearing Oral Comment (see full transcript in Appendix K)

```
10
                                WARREN RIBLEY: Good evening. Mark, thank you.
              11
                    It's great to see this turnout as Mike Mudd indicated.
              12
                    Thank you, residents of Tuscola, Douglas County and
              13
                    surrounding counties. Great to see your interest in this
              14
                    project.
              15
                           My name is Warren Ribley. Not to be confused with
                    Ripley of Ripley's Believe It or Not.
              16
                           I am Director of Operations for the Illinois
              17
              18
                    Department of Commerce and Economic Opportunity. On behalf
                    of Governor Rod Blagojevich and DCO Director Jack Lavin, it
              19
              20
                    is my pleasure to welcome back the US Department of Energy,
                    FutureGen Alliance and their teams to Illinois for another
              21
                    round of public hearings that represents the next critical
              22
              23
                    step in this important selection process.
                           We've been actively engaged for more than 4 years.
              24
  0031
                    As you can see, there's a high level of energy and
               1
               2
                    excitement surrounding FutureGen and, clearly, its impact
               3
                    it would have not only on our state but our nation and,
                    really, across the world.
#1
                           I want to thank Mayor Dan Kleiss and Brian Moody as
               5
                    well as all the attendees here tonight for your continued
               6
               7
                    participation and enthusiasm about this project that's
               8
                    continued throughout the process.
               9
                           Again, I'd also like to recognize Bill Hoback,
              10
                    Director of the Office of Coal Development, DCO, and his
              11
                    team, who really have been our resident experts and
                    advocates for FutureGen.
              12
              13
                           FutureGen is, indeed, the future of energy; and we're
              14
                    here to tell you that Illinois is ready for FutureGen.
              1.5
                           We reach this point with quiet confidence and high
                    anticipation; and we've benefited from the input of people
              16
              17
                    throughout Illinois including planners, elected officials,
              18
                    business leaders, farmers, and some of the top scientific
                    and engineering talent anywhere in the world.
              19
              20
                           There may be no economic development project in the
                    history of this state -- that's the truth -- that
              21
                    approaches the scope of FutureGen and its potential impact,
              22
              23
                    not only on us here but, again, around the nation and the
```

November 2007 13-198

world. So think about that. It's pretty awesome.

T12. Illinois Department of Commerce and Economic Opportunity (Ribley, Warren)

A new Southern Illinois University study that the governor just recently released found that FutureGen would have actually a much larger economic impact than the 1,300 construction jobs and the 150 permanent jobs that the Department of Energy has estimated would he created. The study found that, during the 4-year construction period, there would be more than \$1 billion in economic impact statewide to Illinois. And there would be more than 1,200

full-time jobs elsewhere statewide and spin-off.

9 spin-off jobs that would be created.
10 Once FutureGen is operational, the study shows it
11 will generate a hundred thirty-five million dollars
12 annually and total statewide economic output with \$85
13 million estimated annual increase right here in Douglas and
14 Coles County. And, additionally, it will create 300

And the local communities here in East Central Illinois and the hard-working people that live in Douglas and Coles County, you've really met every challenge to date to bring FutureGen here and should be applauded for that.

This region wants to show the world how to use coal cleanly, how to capture and store CO2. We've worked creatively and cooperatively on solutions to complex problems and nurtured each other as valued partners in this endeavor which will pay dividends to us and across the

#1|₀₀₃₃

1 2

United States and the world for decades to come.

We have said all along that FutureGen, that Illinois is the place for FutureGen based on the merits of these two site, alone. And we feel more confident about that with each passing day.

Some of the best minds in the state have helped us in reaching this stage. We've had top to bottom cooperation, as mentioned earlier, from not only all levels of government but also including the private sector.

We wouldn't be here today if we didn't absolutely have the best local partners in Brian Moody,
Angela Griffin, from Coles County, and their respective
FutureGen teams. They're all to be applauded.

However, as we head down the homestretch, I'd like to reiterate all the distinct advantages that Illinois offers FutureGen, starting with our geology.

Illinois is blessed with the geology to demonstrate this breakthrough technology as well and probably better than anywhere else in the United States and, in our estimation, including that of our competitors in Texas. We have deep Vict porous sandstone. I hope you have had a chance to see in some of the demonstrations that the safety margins of at least two cap rock seals that have never, ever been penetrated.

1 2

T12. Illinois Department of Commerce and Economic Opportunity (Ribley, Warren)

Illinois, in addition, offers a platform from a geology standpoint that will maximize the transferability of the FutureGen technology to sites throughout the United States and the world. We've been examining and documenting this potential, with the help of the top scientists in the region, for more than 3 years. And we're very confident in those results.

Water is our next advantage. Both sites offer more than ample water for FutureGen needs. Pretty well demonstrated that here this week. And thank you for our rain. And to do so at a reasonable cost without negatively impacting current or future water supplies in our region.

Location. Among other advantages, our sites are almost ideally situated in relation to the nation's major coal fields, saving the Alliance millions of dollars in rail costs as well as further minimizing the carbon profile of the project of shipping the coal in.

Leadership. I will bring that up again. This project has garnered bipartisan support from elected officials in Illinois, in Congress as well as in Springfield; and we, as a state, particularly under Governor Blagojevich, have never lost faith in the long-term potential of Illinois coal.

Research capacity. We do have leading coal research

#1|0035

institutions supporting Illinois' bid for FutureGen, including Southern Illinois University and our partner state, Indiana, Purdue University, which are two of the top coal research centers in the nation.

We have the University of Illinois just a few miles to the north. It's a premier research university with a number of, four engineering, with the number four engineering program of any college in the country right here in our backyard. And, of course, a top state university, Eastern Illinois University, just down the road.

Investment. You've committed the investment. Illinois' investment package includes an unmatched \$17 million grant to the FutureGen Alliance. In addition, we have committed the Illinois State Geological Survey and some of the nation's top scientists in their fields to oversee the long-term monitoring of the CO2 once it is captured and stored.

We also have history on our side. As we've emphasized the last round of the FutureGen hearings, Illinois is a coal state, not an oil and gas state. We're a coal state. We've demonstrated our belief in coal and investments of millions of dollars in the development of technology of clean coal.

T12. Illinois Department of Commerce and Economic Opportunity (Ribley, Warren)

	0036	
	1	We have, within the past several weeks, permitted,
	2	through the Illinois EPA, the first two coal gasification
	3	projects to be advanced anywhere in America in the last 20
	4	years. And we're very close to permitting and breaking
	5	ground on a gasification project in the far northwestern
	6	part of the state, in East Dubuque, that will make nitrogen
	7	fertilizer from coal, quite significantly, beginning
	8	producing for US consumption the first and, producing the
	9	low sulfur diesel fuel made from Illinois coal.
	10	Fundamentals for FutureGen are in place with the
#1	11	water. We have the geology. We have the location. We
	12	have the economics. We have the research. We have the
	13	political leadership, and we have the community support.
	14	With science on our side and all of these strategic
	15	assets, we are confident that the world's cleanest coal
	16	plant will be built in this state. We're all here today
	17	because we share in this vision and we believe in the
	18	possibilities of this facility to change the way we look at
	19	energy production.
	20	As we stated, FutureGen needs Illinois. Illinois
	21	needs FutureGen.
	22	Thank you very much.

NOVEMBER 2007 13-201

T12. Illinois Department of Commerce and Economic Opportunity (Ribley, Warren)

Response to Comment #1:

Comment noted and will be included in the Administrative Record of the EIS.

T13. Tuscola School System (Burgess, Joe)

Public Hearing Oral Comment (see full transcript in Appendix K)

```
11
                                JOE BURGESS: Good evening. Joe Burgess,
              12
                     Superintendent of Schools. I also have the pleasure, over
               13
                     the last 3 years of also being part of the Tuscola Economic
               14
                     Development Board that, those of us from Tuscola commonly
              15
                    know as TEDI.
                           I think we owe a lot to Brian Moody for the work of
              16
              17
                     the development that this project has come along with and
                    thanks; and thank you, Brian.
              18
               19
                                          (Applause.)
               20
                           Special welcome to those of you who are visitors of
              21
                     our community. I hope you found it friendly and enjoyable
              22
                    but also informational.
              23
                           Our school system, when we saw that we were going to
               24
                    be one of the finalists, took a very proactive action
  0040
               1
                    towards that. We know that, now that we're on, not only
               2
                    the national map, the world map, that Tuscola's potential
               3
                    for growth, regardless of whether FutureGen becomes part of
               4
                     our community or not, is great.
                           The planning stages are set. Our board of education
               6
                     is, has set that through planning meetings, talking about
               7
                    the impacts of growth and what that will do to our, not
               8
                     only to our community but to our school buildings and to
               9
                    our educational system.
#1
               10
                           With that, I'd like to thank the forefathers of our
              11
                     school system. All three of our buildings are easily added
                    on to. Potential for growth and space is there. We would
              12
                    welcome the opportunity for those students, because those
              13
                     students will be getting a first-class education.
              14
               15
                           Those of you from the Department of Energy, I'm sure,
              16
                    are aware from your friends No Child Left Behind that you
                    have in Washington, D.C. with the Department of Education.
              17
              18
                           Our elementary, this year, was recognized by
              19
                    Washington, D.C. as a Blue-Ribbon School. So we could
              20
                    offer your students that would be coming to Tuscola as a
               21
                    part of our system a First-class National Educational
               22
                    program.
               23
                           Lastly, I would be remiss, as educational leader, not
               24
                     to well you that we would look forward to also the
  0041
               1
                    educational opportunities that FutureGen could potentially
                    bring to our students. The technology. The science.
               2
               3
                    Those are all things that we're very excited about. We
               4
                    would look forward to partnering with you, allowing our
               5
                    students and our staff to learn from you and, hopefully,
               6
                    you learn from us.
               7
                           So welcome you to Tuscola. We hope you're part of
               8
                    our lives soon, and take care. Thank you.
```

T13. Tuscola School System (Burgess, Joe)

Response to Comment #1:

Comment noted and will be included in the Administrative Record of the EIS.

13

14

15

16 17

18

19

20

21 22

23

24

1 2

3

4 5

6 7

8 9

10

11

12

13 14

15

16 17

18

19

20

21 22

23

24

T14. Illinois Department of Natural Resources – Illinois State Water Survey (Knapp, Vernon) *Public Hearing Oral Comment (see full transcript in Appendix K)*

VERNON KNAPP: My name is Vernon Knapp. I'm the Assistant Director for the Center of Watershed Science at the Illinois State Water Survey. The survey is a division of the Illinois Department of Natural Resources. I'm also the leading service monitor technologist for the Water Survey's Water Supply Planning Program.

My involvement with the FutureGen in Illinois began over a year ago when I prepared the state's water supply assessment of its proposed sites. Also over the past year, I have provided technical feedback regarding Tuscola's site plan to build upon the existing water supply capabilities and also reduce their dependence on, dependence on the Mahomet aquifer as a supplemental water supply source.

0042

Natural flows in the Kaskaskia River augmented by the continually growing amount of waste water discharge into the river by the Champaign/Urbana southwest treatment plant remained the predominant sources of water supply for the Lyondell Equistar water withdrawal.

The possibility of increased use of the Mahomet aquifer is a concern for many because the aquifer is a water supply source for many communities in the region.

The Lyondell Equistar Company and its predecessors have a long history of pumping water from the Mahomet aguifer dating back to the 1950's. The supply from the company's Mahomet aguifer belt can be substantial with individual well yields exceeding 1,500 to 2,000 gallons per minute.

Although these wells can provide an abundant source of supply, there is a lessoning for their use, in part, because of a continuing distance of waste water effluence into the river.

On-going studies by the Water Survey may lead to an even further reduction of Lyondell Equistar's need for the Mahomet aquifer. As part of our agency's water supply planning activities for the Mahomet aquifer we are conducting discharge measurements on the Kaskaskia River to more accurately quantify the amount of low flow in the

#1

NOVEMBER 2007 13-205

T14. Illinois Department of Natural Resources – Illinois State Water Survey (Knapp, Vernon)

	0043	
	1	river.
	2	Based on this chart taken this spring and summer, we
	3	estimate the river has as much as 2-and-a-half times the
	4	amount of flow during low-flow conditions as previously
	5	estimated for determining supplemental water needs.
	6	I've also reviewed the proposed water withdraw
	7	practices for supplying the FutureGen facility as prepared
	8	by Jim Crane, Douglas County Engineer. These proposed
	9	practices would be expected to further and substantially
	10	diminish the frequency of the Mahomet aquifer's use as a
	11	supplemental source.
	12	There are two key components that would reduce the
	13	need for Mahomet aquifer water. The first is to reuse the
	14	treated waste waters from the Lyondell Equistar facility,
	15	replacing the existing discharge into the Kaskaskia River
	16	and, thereby, removing the need to augment low flows in the
	17	river for the purpose of waste water pollution.
#1	18	The second component is the construction of
	19	additional, substantial reservoir storage at the site of
	20	the Kaskaskia River withdrawal. Such that, during the dry
	21	periods, the stored water can be used for supply instead of
	22	the need to augment flow in the river for withdrawal.
	23	With the development of these two proposed components
	24	and the continually growing amount of waste water being
	0044	
	1	discharged into the river, there is a high degree of
	2	confidence that supplemental water from the aquifer would
	3	be needed only for perhaps a few months during the most
	4	severe drought conditions.
	5	We recognize that future operation of the Mahomet
	6	wells, in these severe drought conditions, could have
	7	impact on nearby existing and proposed wells. However for
	8	the short periods that the aquifer may be called upon, we
	9	have no reason to expect long-term, aquifer yield
	10	limitations.
	11	Thank you.

NOVEMBER 2007 13-206

T14. Illinois Department of Natural Resources – Illinois State Water Survey (Knapp, Vernon)

Response to Comment #1: Comment noted and will be included in the Administrative Record of the EIS.

T15. Carle Foundation Hospital (Cook, David)

Public Hearing Oral Comment (see full transcript in Appendix K)

```
15
                                DAVID COOK: Good evening. My name is
               16
                     David Cook, the Vice President of Carle Foundation
               17
                     Hospital.
               18
                           Our hospital stands ready to serve the health-care
               19
                     needs of FutureGen's construction crews and future
                     employees. We wholeheartedly support your proposal to
               20
                     locate a plant in Central Illinois.
               21
               22
                          Carle Foundation Hospital is the area's Level 1
                     trauma center. We're a 305-bed facility located in Urbana,
               23
                     about 25 miles from here.
               24
  0045
                           The hospital recently completed a $65 million
                1
                     addition to accommodate significant growth in patient
                2
                3
                     volumes and plan for additional growth. With over 400
#1
                     physicians on our medical staff, Carle Foundation Hospital
                5
                     offers services to patients needing higher levels of care,
                6
                     including intensive care, open-heart surgery, perinatal
                7
                     services.
                           Other Carle Foundation Services include Champaign
                8
                     Surgery Center, Carle RX Express, Carle Therapy Services,
               9
                     Carle Home Services, Arrow Carle Ambulance and Air Life
               10
                     Helicopter Transport. We feel that, with all of these
               11
               12
                     services in place, we can very clearly meet the needs of
               13
                     any expanded.
               14
                           We'd be honored to serve your health care needs and
               15
                     look forward to a bright future together here in Central
               16
                     Illinois.
               17
                           Thank you.
```

T15. Carle Foundation Hospital (Cook, David)

Response to Comment #1:

Comment noted and will be included in the Administrative Record of the EIS.

T16. Arrow Carle Ambulance, Air Life, Air Medical Transport and Carle Regional EMS Systems (Sapp, Larry)

Public Hearing Oral Comment (see full transcript in Appendix K)

```
LARRY SAPP: Good evening. My name is a
              2.2
                    Larry Sapp. I'm also with Carle Hospital, but I represent
              23
                    some different departments. I represent the Director of
              24
                    Arrow Carle Ambulance, Air Life, Air Medical Transport and
  0046
                    Carle's Regional EMS systems.
               1
               2
                          On behalf of these departments and Carle Foundation
               3
                    Hospital, we fully support FutureGen locating in Illinois.
               4
                    Arrow ambulance, air life, and Carle EMS have a long
               5
                    standing, collaborative relationship with Douglas County,
                    the City of Tuscola, the surrounding communities and
               7
                    townships.
                          Douglas County's foresight, led by representatives
               8
               9
                    from Tuscola, has developed an aggressive system, service
                    and education and prevention in the EMS industry. Arrow
              10
                    Carle Ambulance offers advanced life support ambulance
              11
                    services through a network of eleven ambulances
              12
#1
              13
                    strategically deployed from locations throughout Champaign
              14
                    County and northern Douglas County.
              15
                          Air Life, within minutes, can provide critical care
                    and air transport services to the patients in our region.
              16
                    Derived through agreement, an agreement with Archer Medical
              17
                    and Air Methods, Air Life is also located at the Carle
              18
              19
                    Foundation Hospital.
                          Our EMS Department at Carle Foundation Hospital
              20
              21
                    provides educational opportunities and system membership to
              22
                    many public and private organizations including large
                    industries such as FutureGen. Each one of these
              23
              24
                    departments, as well as the entire Carle Foundation, look
  0047
                    forward to welcoming FutureGen into our area and into
               2
               3
                          Thank you. And we look forward to the opportunity to
               4
                    serve you.
```

T16. Arrow Carle Ambulance, Air Life, Air Medical Transport and Carle Regional EMS Systems (Sapp, Larry)

Response to Comment #1: Comment noted and will be included in the Administrative Record of the EIS.

T17. Carle Foundation Hospital (Guffey, Anita)

Public Hearing Oral Comment (see full transcript in Appendix K)

```
8
                                ANITA GUFFEY: I think I'm the last one from
               9
                    Carle. But thank you for listening to us.
               10
                          My name is Anita Guffey. And I'm the Director of
               11
                    Emergency Preparedness for Carle Foundation Hospital. And
              12
                    I, on behalf of Carle Foundation Hospital, would like to
                    reiterate our support for the gen, the FutureGen Project
              13
                    moving into Illinois. Carle's participation at Illinois
              14
                    Department of Public Health is a lead hospital for this
              15
                    entire region which includes 22 counties. And we're
               16
              17
                    charged with leading the area in disaster emergency
              18
                    preparedness.
              19
                          While we never hope to have to deal with any kind of
                    natural or man-made disaster, we are prepared. Carle
              20
                    Foundation Hospital has stockpiled supplies and equipment
              21
                    that we keep in trailers, and we're available to respond
              22
#1
               23
                    anywhere in the region to help in the need of a crisis or
               24
                    disaster.
  0048
                          We can provide care, medical care to victims anywhere
               1
                    within Region 6. Our trailers are equipped to set up a
               2
               3
                    field hospital anywhere they may be needed.
                          So we also have a mobile decontamination trailer
               4
               5
                    that's kept at Carle and is available 24/7 that can respond
                    anywhere needed in this area with a team.
               6
               7
                          So we work very closely with local, state, and
               8
                    federal authorities in all aspects of emergency planning,
                    mitigation, preparedness, response and recovery. So Carle
               9
                    Foundation Hospital and Emergency Preparedness Department
               10
                    is eager, very eager to form a good working relationship
               11
               12
                    with the FutureGen Project as you move into Illinois.
```

T17. Carle Foundation Hospital (Guffey, Anita)

Response to Comment #1:

Comment noted and will be included in the Administrative Record of the EIS.

T18. Looby, William

Public Hearing Oral Comment (see full transcript in Appendix K)

0049	17 18 19 20 21 22 23 24	WILLIAM LOOBY: It's a long walk from the back. I just, basically want to bring up for everyone here what I think, and I haven't heard yet, but our greatest resource in this state, I believe our work force. Our organization represents nearly a million members in this state and tens of thousands in the East Central Illinois region. Highly skilled, highly trained work force that's quite used to and quite motivated on getting projects,
#1	1 2 3 4 5 6 7 8 9	bringing projects in on time and under budget. The other thing, along those lines, being very succinct here, is that our review of the, of the EIS, we believe there's some inconsistencies in the wage data from the Texas sites. And we just wanted to, we'll be following that up with, with written comments. But we believe that should be more or at least a second review or more thorough review of that. But, again, thank you for coming; and thank you for letting me speak too. So thank you.

T18. Looby, William

Response to Comment #1:

Wage rates included in the EIS have been reviewed and are accurate. The Davis-Bacon Wage Determination rates were used and are issued by the Department of Labor under the Davis-Bacon and related Acts. The Wage and Hour Division of the U.S. Department of Labor determines prevailing wage rates to be paid on federally funded or assisted construction projects. Therefore, the text will remain as presented in the EIS.

T19. Environmental Law and Policy Center (Matchett, Barry)

Public Hearing Oral Comment (see full transcript in Appendix K)

```
BARRY MATCHETT: Good evening. Thank you for
              15
                    allowing me to speak. I'm Barry Matchett. I'm with the
              16
              17
                    Environmental Law and Policy Center. We're a Chicago-based
                    organization that works throughout the Midwest. And we are
              18
                    an organization that very frequently is opposed to coal.
              19
              2.0
                          I think, today, we have lawsuits against four coal
              21
                    plants around the Midwest. But not this plant. We are
              22
                    supportive of FutureGen. We are supportive of both
              23
                    Illinois sites. We are supportive for three very specific
              24
                    reasons.
  0050
               1
                          First, FutureGen represents the opportunity for our
                    country and for our state to utilize Illinois coal and to
               2
                    utilize this research. We have a vast reserve.
               3
               4
                          Right now, the Illinois coal plants burn about 85
               5
                    percent western coal. That doesn't seem right to us as
               6
                    citizens of Illinois. It certainly doesn't seem right to
               7
                    us from an economic perspective. And we can use the
               8
                    technology that FutureGen will utilize to burn Illinois
               9
                    coal in an environmentally responsible way. And we are
              10
                    enthusiastic supporters of that.
              11
                          Number 2, and the thing that seems to be the point of
              12
                    most of the conversations this evening. It sequesters the
              13
                    CO2, the carbon dioxide output from coal plants.
              14
                          There's no debate. Carbon dioxide is causing global
              15
                    warming. There's a solution to this situation, so that the
                    catastrophic, apocalyptic role of the event at some port
              16
              17
                    will happen, can be averted. This is the solution. We can
#1
                    sequester CO2 that's used, that's created when you burn
              18
              19
                    coal. And we are enthusiastic supporters of this
                    FutureGen. And using Illinois' specific geology is the
              20
                    solution. And we are keen on seeing that happen here in
              21
              22
                    Illinois.
              23
                          And Number 3 -- And I thought the point that you
                    brought up, sir, was, Mr. Oliver, was particularly
              24
  0051
                    salient. This, as a technology transfer opportunity for an
               2
                    American technology to be exported to our friends in the
                    developing world, China and India, in particular, who have
               3
               4
                    massive populations, which are all seeking our way of life
                    and our electric needs and they're seeking to do it by
               5
                    using coal, needing us to succeed. We need to succeed for
               6
               7
                    them, and they need to succeed by using the stuff that we
               8
                    do here in Illinois.
               9
                          We need to have this project here. We need to have
                    it work so that the Chinese, as they move from where they
              10
                    are today to where they will be in 2020 and they're burning
              11
                    a ton of coal, are sequestering carbon, that they're not
              12
                    part of the warming problem, they're part of the solution
              13
                    because we gave them the technology. We sold them the
              14
                    technology. And that's reason to support this project and
              15
                    the reason the Environmental Law and Policy Center is a
              16
              17
                    strong supporter of this project.
              18
                          So I appreciate the opportunity to speak with the
```

November 2007 13-216

panel; and thank you this evening.

19

T19. Environmental Law and Policy Center (Matchett, Barry)

Response to Comment #1:

Comment noted and will be included in the Administrative Record of the EIS.

T20. Tuscola Stone Company (Shoemaker, Alan)

Public Hearing Oral Comment (see full transcript in Appendix K)

	23	ALAN SHOEMAKER: Hello. I'm Alan Shoemaker,
	24	General Manager of Tuscola Stone Company.
	0052	
	1	On behalf of our Tuscola Stone Company, I would like
	2	to thank you for your consideration of our community for
	3	your project.
	4	Should you select our location, we will stand by and
	5	support your project and your construction needs. Your
	6	proposed site is located just 4 miles from the deepest
	7	quarry of the State of Illinois. We have been in business
	8	and serving this area for over 35 years with 16 full-time
#1	9	jobs.
	10	Our rock reserve is over 300 feet deep. We produce
	11	all types of construction aggregates for our community and
	12	our agricultural limestone for our farmers.
	13	We believe it would be an honor to participate in a
	14	project that involves a science that could change the world
	15	to provide energy. We fully support FutureGen. Like every
	16	good project, it begins with a solid plan. A sold plan
	17	must be supported with a solid foundation. It should be
	18	nice to know that materials for your foundation can be
	19	supplied from just four miles away.
	20	Thank you very much.

T20. Tuscola Stone Company (Shoemaker, Alan)

Response to Comment #1:

Comment noted and will be included in the Administrative Record of the EIS.

T21. Cabot Corporation (Kleiss, Dan)

Public Hearing Oral Comment (see full transcript in Appendix K)

```
24
                                DAN KLEISS: Good evening and welcome. I am
  0053
                1
                     Dan Kleiss. I'm the Manager of Human Resources for Cabot
                2
                     Corporation, Tuscola facility. On behalf of our chairman,
                3
                    I'd like to read a letter that he has written.
                           Dear Mr. McKoy: Cabot Corporation is pleased to
                5
                     offer this letter of support for the City of Tuscola and
                    its bid to attract the FutureGen initiative to Eastern
                6
                7
                    Illinois.
                           Cabot has been an active member of the Tuscola
                8
               9
                    business community for more than 50 years. During that
                    time, Tuscola has provided business climate, quality of
               10
                    life and community values that have greatly contributed to
              11
                    the successful operation of our manufacturing facility.
              12
                    Our business and our employees have been able to succeed
              13
               14
                     and thrive at Tuscola.
               15
                           Tuscola also provides a well-developed infrastructure
                    that allows convenient access to major cities via railways,
              16
                    highways and airports. The city's commitment to the
              17
                    development and maintenance of this infrastructure is
              18
                    essential for the transport of raw materials and machinery
              19
#1
                    we require and are necessary for the export of Cabot
              20
               21
                    products worldwide.
                           The city's well-maintained water and sewer systems,
               22
               23
                     good schools, affordable housing and parks and other
               24
                    recreational areas contribute to a high standard of living
  0054
                    for Cabot employees and their families. These and other
               1
                2
                     amenities help Cabot to attract and retain the skilled
                3
                    labor work force needed to maintain our competitive
                4
                     advantage.
                5
                           If sited in Tuscola, the FutureGen initiative can
                    potentially provide an opportunity for the development of
                7
                    new electricity generation technology with positive and
                8
                     environmental impacts that would benefit both residents and
                9
                     businesses.
                           As one of the major employers of the Tuscola area,
               10
                    Cabot looks forward to learning more about the FutureGen
               11
               12
                    initiative.
              13
                           Sincerely, Kenneth F. Burns, Chairman and CEO, Cabot
              14
                    Corporation, Boston, Massachusetts.
                           Thank you very much.
              15
```

T21. Cabot Corporation (Kleiss, Dan)

Response to Comment #1:

Comment noted and will be included in the Administrative Record of the EIS.

T22. Clinton, Reggie

Public Hearing Oral Comment (see full transcript in Appendix K)

```
19
                                REGGIE CLINTON: Good evening and thank you for
              20
                    the opportunity to speak. Arcola are the neighbors to the
               21
                     south of Tuscola here. And I want to let the board and the
               22
                    group doing the study realize that we have officially, the
               23
                    Board of Education, has gone on record as being in support
               24
                    of this project.
  0055
                           We feel, not only the benefits of the, this would
               1
               2
                    bring to our area. Mr. Burgess touched on it earlier. The
                     Tuscola schools and all the local school districts around
               3
                    here are able to provide a quality education for the
               4
               5
                     families and the workers that come here.
                           The other aspect of education I think we missed is
               7
                    not only what we can provide to the workers and families
                    but what the workers and families and FutureGen could offer
               8
#1
               9
                    to our local schools, universities, and community colleges
               10
                    in the area.
               11
                           One unique thing that I want to mention, that I drove
              12
                    up here -- I'm from Arcola to the south so that those in
                    the audience will understand this example -- but FutureGen
              13
                    recognizes and represents cutting-edge technology,
              14
                     economically, ecologically friendly. What better picture
               15
               16
                    to be a PR statement for that, that on one end of the
              17
                    spectrum you've got FutureGen plant out here and, on the
              18
                     other end of the spectrum, you have the community of the
              19
                     simple life people, the Amish community, coexisting,
                    friendly, together, in that process. I think it's a unique
              20
                     opportunity that this part of the state offers.
              21
              22
                           We would welcome, and we do welcome FutureGen when
               23
                    you do locate in Illinois. Thank you.
```

T22. Clinton, Reggie

Response to Comment #1:

Comment noted and will be included in the Administrative Record of the EIS.

5

7

8 9

10

11 12

13

14

15

16 17

18

19

20

21

22

23

24

1

2

3

5

6 7

9

10

11

12

13

14

15

16 17

19

20 21

2.2

23

24

T23. Tuscola Economic Development, Inc. (Moody, Brian)

Public Hearing Oral Comment (see full transcript in Appendix K)

```
BRIAN MOODY: Well, good evening everyone. I
was running around like a busy bee ahead of time and didn't
sign up on the speakers list so I got at the beginning, so
my comments might sound a little strange. Because I was
going to thank you all in advance. So I guess I'm thanking
you at the end now.
```

I want to welcome you all, again, back to the community on behalf of TEDI, the Douglas County Engineer Jim Crane, and the Douglas County Task Force for FutureGen.

Our local team really wishes to offer our congratulations and offer our thanks to the team from DOE, from FutureGen, from the associated companies and consultants on the putting the Draft EIS. We really appreciate both the professional and personal sacrifices that so many people in this room made to get this document done, this, to really make this analysis possible. And we are quite proud of you for doing that, as we are of ourselves.

Our overall review has found that the EIS is

consistent with the information that we provided from the

local task force, and we feel it's a very solid characterization of our site here in Douglas County. If you haven't seen it, which I hope you have seen it, it's truly an impressive document.

We also want to make sure we thank the various members of our local task force, the various government agencies, the citizens and our local industry partners, many of whom are here tonight. Without all these folks, we just would not have been able to provide the information that was necessary for the environmental impact volume and then, now, for the Draft EIS. So we owe a great debt to those folks.

To the audience tonight -- I really want to emphasize, and the reason I wanted to get my name a little higher on the list -- this is really your night. This is really your opportunity to comment about FutureGen. We've been out talking about this project for, forever it seems sometimes. We hope you've learn a great deal about the project. We've tried to get that information out to the best of our ability. But this is really your chance to ask questions, regardless of, of the talk about positive or negative and the competition that goes on between the four sites.

It's important for the, for this project, as a whole,

0057

#1

NOVEMBER 2007 13-224

T23. Tuscola Economic Development, Inc. (Moody, Brian)

0058 1 that these comments get made so these folks can look at these issues and make sure we are considering everything 2 that might be impacted in the area. That's very important 3 to us and to me personally. We've done this in an effort 4 5 to obtain your true thoughts, your comments and your concerns. And this way, again, the DOE and the FutureGen 6 7 Alliance can address a lot of these concerns. 8 I'm going to say it one more time. We sincerely want your comments on the Environmental Impact Statement. There 9 10 are so many details and so many levels of analysis, and 11 it's easy for all of us who have worked on this to let #1 12 little details slip through the cracks. And so much of 13 going through the draft versions and all the back and forth is finding those things and making sure that we have looked 15 at them thoroughly. So I want to make sure you do make 16 those comments. 17 Again, I want to thank everyone throughout this 18 process. We've had exceptional community support, a lot of 19 people have spent a lot of late nights on a lot of 20 different projects to get all this work put together. 21 We've really appreciated it. 22 Thank you, again, for the opportunity to share our 23 community with you and for your questions today and in the 24 past. Thank you very much.

T23. Tuscola Economic Development, Inc. (Moody, Brian)

Response to Comment #1: Comment noted and will be included in the Administrative Record of the EIS.

T24. CSX Transportation (Livingston, Tom)

Public Hearing Oral Comment (see full transcript in Appendix K)

```
8
                                TOM LIVINGSTON: Thank you. Good evening. My
               9
                    name is Tom Livingston, from CSX Transportation. I'm
               10
                     joined by Scott Walters, from CSX Transportation, who runs
               11
                    our coal division for the northern part of the country.
              12
                           CSX is the largest eastern US freight railroad. We
                    are pleased to wholeheartedly support the Tuscola site. It
              13
                    was accurately said earlier that, that Illinois is a coal
              14
                    state. That is very true. But it is also a rail state.
              15
                    And they are linked by history and by industry.
               16
                           Illinois and Tuscola knows how to do coal. They know
               17
              18
                    how to do rail. There is no more environmentally friendly
                    way to haul this nation's freights than by rail. It takes
              19
                    about a gallon of gas to haul a ton of freight 400 miles.
              20
              2.1
                           So we are convinced that there is the least learning
#1
              22
                    curve for Tuscola than any of the sites. CSX operates
               23
                    along 23,000 miles of track, and we see an awful lot of
               24
                    towns. But we are proud of our association with Tuscola
  0060
               1
                    and the organizers here who have the people, energy, and
                    the talent to join the 17,000 rail employees in the State
               2
                    of Illinois to make this work and to make it work
               3
               4
                    successfully.
               5
                           I also want to echo the partnership with
                    Representative Rose and the Congressional delegation and
               6
               7
                    the State of Illinois.
               8
                           So we know that Tuscola, from a rail perspective,
               9
                    gives FutureGen the greatest chance for success, in our
                    minds, as operators of rail and critical transport for this
               10
                    project. Thank you.
               11
```

T24. CSX Transportation (Livingston, Tom)

Response to Comment #1:

Comment noted and will be included in the Administrative Record of the EIS.

T25. Assistant Chief, Tuscola Fire Department (Wineland, George)

Public Hearing Oral Comment (see full transcript in Appendix K)

```
16
                                GEORGE WINELAND: I am George Wineland. That's
              17
                    W-I-N-D-L-A-N-D.
               18
                           I would like to talk briefly in regards to the impact
               19
                    study. Believe me, I did read it three different times.
              20
                    It's like reading the Federal Register. More of you can
                    laugh at that than some.
               21
               22
                          First of all, if I may, my involvement with the
               23
                    project is from a number of standpoints. I, first of all,
                    am the Assistant Fire Chief for the Tuscola Fire
               24
  0061
                    Department. I'm responsible for, as the safety officer and
               1
               2
                    also as the coordinator for a twelve-man, hazardous
               3
                    material response group.
               4
                           And how did that come about? I had 35 years with the
               5
                    chemical plant just to the west as a safety requirement for
               6
                    34 years; and 33 of those years I lived at the plant,
               7
                    physically lived at the plant. My home was there.
#1
               8
                           So I know the impact of understanding and the
               9
                    concerns involved in regards to the environmental and the
                    personal impact. As being the vice-chairman of the LEPC,
               10
                    which is dictated by the State of Illinois under the Right
               11
               12
                    to Know Act and also as Cochairman of the Douglas County
               13
                    Emergency Management Association, we have looked through
               14
                    the impact study with quite a bit of detail.
              15
                           I certainly want to appreciate this evening.
              16
                    spoke to a number of people around at the different
              17
                    projects and questioned in regards to a few of the
              18
                    statements that was made within the impact study.
                           First of all, the amount of exposure to the various
              19
              20
                    chemicals at one point in the study, they made mention that
                    it is similar to a petrochemical operation. Well, we, as
              21
                    Tuscola, have had a lot of experience dealing with chemical
              22
              23
                    plants.
              24
                           In regards to, a lot of the things I was really
```

T25. Assistant Chief, Tuscola Fire Department (Wineland, George)

0062

1

2 3

4 5

6 7

8

9

10 11

12

13

14

15

16

17

18

19

20

21

22

23

24

1 2

3

4

5

6

7

8 9

10

11

12 13

14 15

16 17

18

19 20

21

22

23

concerned, I'm a native of Tuscola. I am not a native of Tuscola, I'm sorry, but of Illinois. I'm kind of a transplant. I came out of the industry, the operation in Peoria, Illinois; and we came down here in 1957 to take over the fire protection and the emergency response activities for the plant. We have seen many of these chemicals, processes, that certainly, that is well described in the study. It's quite detailed.

And being a native of Illinois, I have one question. I have never seen the Kirkland's snake. You went through so much depth of detail in the habitat that surrounds our area is ideal for the Kirkland's snake. I have never seen one of those. The Indiana bat, I have seen.

But we have spent considerable amount of time, through Joe Victor, as the chairman and coordinator for the Tuscola Emergency Management, in studying the response activities, according to your description within the study, that we feel very strongly that we have the capabilities that, in case of an emergency, we will be able to respond for, for any type of activity that may arise.

I believe, by reading the information, that looking at all of the different aspects of the operation itself, all of these are very proven processes throughout the country or throughout the world. The thing that FutureGen,

0063

I'm understanding, has done has collectively put all of this together, these processes here in the Tuscola area.

As being associated with the chemical plant and the concerns that they had initially with available water, one of the reasons I came to Tuscola to hire in at the USI, at that time, was due to the fact that we were in competitents with National Distillers in producing alcohol products. They had a new process; and I wondered as I, many people have asked today, well, first of all, where is Tuscola. And I found the same answer that I have given a number of times. It's 25, 30 miles south of the University of Illinois. But when I came down, I appeared, when we looked at the resources and the distribution, and I certainly appreciate the comments from CS and ${\tt X}$ -- at that time, when we came in here, it was B and O was the distribution system -- that is capable of transporting the products that were manufactured.

But the thing that really hit me is the river that was flowing into our reservoir and, at that time, the water system we were providing Apollo water over at Tuscola, as well as Arcola and our industry. But that river only starts 28 miles north of here, which was amazing to me how we could use that vast amount of water and we did. At that time, we put in 5 artesian wells into the aquifer at

NOVEMBER 2007 13-230

T25. Assistant Chief, Tuscola Fire Department (Wineland, George)

	0064							
		1	Bondville; and, periodically, during drought season, we had					
		2	to pump in. But the drainage and the output of waste water products certainly supplemented what our needs were, and we					
		3						
		4	had that retention.					
#1		5	We, through the Emergency Response, I believe we have					
		6	the capability of providing a safe, working environment.					
		7	I'm sure that the company, when building the operation,					
		8	will be in compliance with the OSHA requirements, the					
		9	Department of Labor through the State of Illinois and also					
		10	through the National Fire Protection Association, to					
		11	develop their facility.					
		12	Again, I want to personally thank the gentlemen and					
		13	all of the ladies that I had the opportunity to speak to;					
		14	and they have refreshed a lot of the information that we					
		15	had some questions on.					
		16	Thank you very much.					

T25. Assistant Chief, Tuscola Fire Department (Wineland, George)

Response to Comment #1:

Comment noted and will be included in the Administrative Record of the EIS.

T26. Ambitec Engineering (Yoakum, James)

Public Hearing Oral Comment (see full transcript in Appendix K)

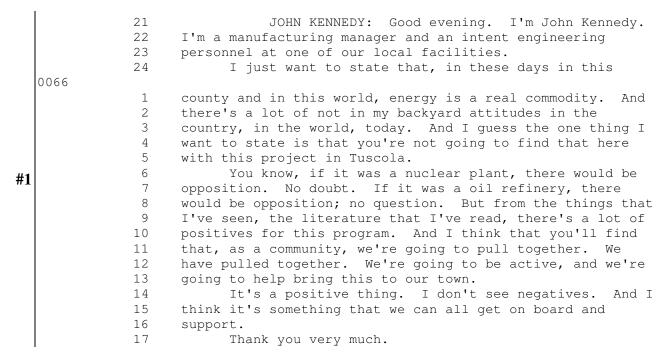
```
21
                                JAMES YOAKUM: James Yoakum, Y-O-A-K-U-M.
               22
                           James Yoakum, I'm Project Manager from Ambitec
               23
                     Engineering, a local support person for the large
               24
                     engineering procurement stress management firm here in
  0065
               1
                    Illinois.
               2
                           I've been involved in numerous, industrial
               3
                    construction projects and operations across both East
                4
                    Central Illinois and across the nation. I also grew up in
               5
                    Southern Indiana and was the son of a coal miner.
#1
                    understand the importance of Midwest coal and the
               6
                    differences between good coal and bad coal and needing to
               7
                    find a good application for, for the coal we have here. So
               9
                    I'm very excited about this project.
                           Mainly, as a local technical resource and a resident
              10
               11
                    of Tuscola, I'm excited about this opportunity and what's
              12
                    at stake. We have outstanding local, technical resources,
              13
                    contractors and future employees to support all phases of
              14
                    the FutureGen Project. We're glad you're here. We hope
                    you stay here.
              15
                           Thank you.
              16
```

T26. Ambitec Engineering (Yoakum, James)

Response to Comment #1:

Comment noted and will be included in the Administrative Record of the EIS.

T27. Kennedy, John *Public Hearing Oral Comment (see full transcript in Appendix K)*



T27. Kennedy, John

Response to Comment #1:

Comment noted and will be included in the Administrative Record of the EIS.

T28. Hanner, DennisPublic Hearing Oral Comment (see full transcript in Appendix K)

```
23
                               DENNIS HANNER: My name is Dennis Hanner, and
              24
                    I'm a local resident of this area. I grew up here. My
  0067
                    parents raised me and my siblings. I have raised my
               1
                    children here. My grandchildren, part of them, are being
                    raised here. And I hope my great grandchildren are.
                          As I look at this project and I've attended the
               4
               5
                    meetings that we've had in the past, there's been questions
               6
                    I had.
               7
                          One was the water. Every time an article appears in
               8
                    the newspaper, I've taken time to read it to find out what
                    it says and what it's talking about. The water question
               9
#1
                    has been answered in my mind. The natural habitat question
              10
                    has been answered in my mind. The safety of the plant has
              11
              12
                    been answered in my mind.
              13
                          The noise level. Some people ask that. Is there
              14
                    going to be a problem with the noise. Well, as the crow
              15
                    flies, we live about a mile from Lyondell. They make
              16
                    noise, but it is not a problem for our life.
                          I guess the best way of saying it is, I feel
              17
                    comfortable with the problems with the possibility of
              18
                    FutureGen being located here. To me, it is a great thing;
              19
                    and it's, I just feel good about it. I guess that's the
              20
                    best way of saying it.
              21
              22
                          Thank you.
```

T28. Hanner, Dennis

Response to Comment #1:

Comment noted and will be included in the Administrative Record of the EIS.

T29. Robertson, Ann

Public Hearing Oral Comment (see full transcript in Appendix K)

```
3
                 ANN ROBERTSON: My name is Ann Robertson, and
 4
      I'm a resident of Tuscola. And the young man who mentioned
      that he had been here for six generations, I'm a little
 6
      older than he is. I have, I'm five generations in East
 7
     Central Illinois and six generations for Southern
     Illinois. So this project is very near to my heart.
9
           And I, and I just want to say how pleased I am that
     you're here. It's been wonderful to sit here in this
10
      audience and see the wonderful community and the
11
     recognition of the resources that we have here. Because we
12
13
     do live in a beautiful place. And even though I was raised
     in this area, I married an immigrant, and we gallivanted
14
     around the country for about 20 years and lived in other
15
     countries. So I've had the opportunity to see some other
16
     places, and we came back here.
17
18
            And you missed the drought. We had about 3 weeks of
19
     drought here. So the gentleman who said we had abundant
20
     water, a few weeks ago, we wouldn't have said that; and we
21
     would have been a little worried about our crops here.
           But we do have a lot of resources. Unfortunately,
22
23
     though, those of you who know me from church know that I
      sit in the back pew; and I hardly ever come up to the front
24
      of the, of the congregation unless it's to take communion
1
 2
      or something.
```

0069

3

5

6

7 8

9

11 12

13

14 1.5

16

17

18

19 20

21

22

23

24

#1

So this is hard for me to be up here and talk about this. And I have to raise some issues. And I do have a few things that I want to share with you, partly from a book, because I'm a writer/resource person. I'm not a public speaker.

This is a book called Big Coal. This has been donated to the Tuscola Public Library. And Chapter 9 addresses the Illinois coal industry and talks about FutureGen, specifically. So, I want to encourage you to check it out from the library or buy it from your local book store. Okay.

Now, because my eyes are not as good as what they used to be, I'm going to have to read a few quotes from this book, just to kind of share with you. So just bear with me here while I find my place.

This book, by the way, was not written by a tree hugger. We lived in California, and so we were exposed to the folks that hug the old growth trees. And when I saw my first one, I realized why they did it. They are beautiful trees.

But this is not one of those people. He's a very well-respected journalist who has researched coal, the coal

NOVEMBER 2007 13-239

T29. Robertson, Ann

0070

2 3

5

6 7

8 9

10 11

12 13

15

16

17

18

19

20

21

22

23

24

1 2

3

4

5

6

7 8

9

10

11

12

13

14 15

16

17

18

19 20

21

22

23

industry in depth.

And on Page 212 to 213, he talks specifically about FutureGen or 'NeverGen,' as it's affectionately known to some people in the industry. He believes and his research suggests that it will turn out to be just another expensive government boundoggle. It would be foolish to bet on FutureGen as a solution to America's energies problems. He concedes that there are certainly some research potential in FutureGen.

However, it's, he also says that it's hard to fine anyone without a vested interest in the project who really believes that FutureGen is anything but an expensive, political decoy to make it look like the coal industry is doing something big and important while, in fact, it is doing very little.

Not my words. His words. Based on research.

Mr. Goodell gives examples in several areas of the book that coal companies have a pattern of using decoys including language like: Clean coal technology.

And this buys time for the coal industry so they can continue to conduct business as usual and cash in before the economic hurricane of global warming hits.

The truth is that coal mining is anything but clean. And my mother's farm in Southern Illinois, right now, is

being threatened by longwall coal mining.

Now, one of the things, and I know you're good people and you have done a wonderful job. We're very happy to have you here. Okay. But one of the things that irritates me about FutureGen and the coalition is what a wonderful opportunity to make the coal companies face up to the environmentally devastating practices that they are currently using in coal. And you have not addressed those issues. And these issues need to be addressed.

Anyone here in Illinois can go to Southern Illinois, and you can see where farmland has been devastated because of coal mining. There are independent farmers and groups that have combined in almost a David and Goliath battle to fight the coal companies and protect their farmland.

Now, they aren't against coal mining. They are against the type of mining methods, right now, that are destroying their land and the water supplies. So we need to face up to these realities.

I did not get copyright to print out some of the photographs that are on various web sites now that show what longwall mining look like, or I would have brought them with me here tonight. But I encourage you to go and take a look at some of those web sites or visit over by Litchfield and some of the other areas in Southern

0071

NOVEMBER 2007

13-240

T29. Robertson, Ann

	T29. Robertson, Ann							
	0072							
		1	Illinois.					
		2	So, on page 251, the author, here, goes and says, the					
		3	most dangerous thing about our continued dependence on coal					
		4	is not what it does to our lungs or mountains and I'd					
		5	like to add our fields and water here or even our					
		6	climate, but what it does to our minds. It preserves the					
		7	illusion that we don't have to change our thinking.					
		8	It is important to see that the barriers to change					
		9	are not technological but political. And I guess this why					
		10	I'm sharing with you today.					
		11	20 or 30 years ago, FutureGen may have been a great					
		12	project. But right now, in fact, I talked with an					
		13	environmental policy expert in the Department of Defense					
		14	this afternoon; and he believes that by the time FutureGen					
		15	is built, if it's built by the way the DOD has bought					
		16	into solar technology, not coal technology he believes					
		17	that it will be a dinosaur. And it's moving us in the					
		18	wrong direction. We have to focus on sustainable energy.					
		19	So what does that mean for Tuscola and some of the					
		20	other communities that have embraced this and, certainly,					
		21	for our state that would benefit so much from some economic					
		22	change and some jobs and putting some extra folks to work					
		23	here with the wonderful talents that we have. Because we					
		24	do. We have all the talent here that you would ever need					
	0073	2 4	do. We have all the talent here that you would ever heed					
	0073	1	to do this project. And we have all the support and					
Д1		1	to do this project. And we have all the support and					
#1		2	education here that you would ever need to do this project.					
		3	But what if we changed the project? What if we made					
		4	it truly sustainable energy? There are a growing number of					
		5	scientists that believe that the money spent right now on					
		6	coal technology is wasted money, that, in fact, that same					
		7	money, spent on solar technology, wind technology, or					
		8	biomass would be far better used and a far better support					
		9	of our taxpayer dollars.					
		10	So I'm sharing this with you today, not because I'm					
		11	trying to be argumentative; because I'm not. I, in fact, I					
		12	tend to be somebody who just wants to encourage and					
		13	support; and I'm not a cheerleader, exactly; but you know,					
		14	I do want to, to be supportive. But I can't be supportive					
		15	of this. You know, I have to be truthful about the issues					
		16	that exist.					
		17	But I do want to provide you with more information.					
		18	And what I have done is put together some web sites of					
		19	various information regarding sustainable technology and					
		20	other choices that we could make rather than moving in this					
		21	direction that would truly put us on the map as the future					
		22	community.					
		23	Now, when I was at the coffee shop, they had green					
		24	paper; so, of course, I had to put it on green paper. But					
	0074							
		1	I'm going to put it over there on the table; and, if anyone					
		2	is really interested in seeing an alternative or looking at					
		3	some alternatives, it will be over there.					
		4	Thank you very much.					
	I	_	mann you vory maon.					

NOVEMBER 2007 13-241

T29. Robertson, Ann

Response to Comment #1:

The effects of long-wall mining for coal are well known and well described in general. FutureGen does not aim to change mining techniques, and for the proposed project DOE has no decisions that would affect coal mining, as coal mining techniques are not within the scope of the FutureGen Project. Additionally, DOE oversees numerous projects on a wide variety of renewable energy generation technologies, including wind, solar, and hydro. However, the particular goal of the FutureGen Project is to demonstrate an advanced power generation facility based on fossil fuels, specifically coal.

T30. Illinois State House of Representatives (Rose, Chapin)

Public Hearing Oral Comment (see full transcript in Appendix K)

```
CHAPIN ROSE: Thank you. And I apologize for
               4
                    being late. We were in this overtime session. We have to
               5
                    be back at 9 a.m. tomorrow. But I hope that the fact that
                    I'm here to tell you how important I view this project.
               7
                           And with that, I want to begin; and I don't want to
               8
                    bore the folks who were in Mattoon the other night, but
               9
                    welcome. Welcome to Illinois. Welcome to Tuscola this
                    time. I absolutely hope that you have enjoyed your visit.
              10
                    I know that this is a wonderful community, a wonderful
              11
                    place to live. And I just heard Mr. Ribley tell you a
              12
                    little bit about why we think Illinois should be the new
              13
              14
                    home of FutureGen.
              15
                          I want to highlight, just for a second, a few
                    things. The geology is here. The geology is here. We
              16
                    have the cap rock seals. They have not been perforated,
              17
                    unlike our competitor's state.
              18
                          The technology is here. The University of Illinois
              19
                    is 20 minutes to the north. Eastern Illinois is 20 minutes
              20
              21
                    to the south. And SIU and their coal development
              22
                    laboratory is not too far beyond that.
              23
                          Finally, and I think most importantly, the coal is
              24
                    here. As I understand this project, it's designed
  0038
                    specifically to find an economic use for the high sulphur,
               1
               2
                    so-called bad coal. That bad coal is strewn all about the
                    State of Illinois. All about Kentucky. All about
               3
                    Indiana. And, you know, we've been outreaching to our
               4
               5
                    neighbors and our neighboring states to bring them on board
#1
                    in order to bring this project home.
               6
               7
                           Something else I want to just talk about. And I
                    think Matt Jones from Tim Johnson's office touched on, is
               8
               9
                    the unprecedented scope of the cooperation this has brought
                    on. The governor's office, Governor Blagojevich's office;
              10
                    the DCO; Director Lavin, who was at the Mattoon meeting;
              1 1
              12
                    Mr. Ribley; Tim Johnson; John Shimkus; our congressional
              13
                    delegations; our local folks. You know the Mayor of
              14
                    Tuscola is over here, Mayor Kleiss. The Mayor of Mattoon.
                    I have, in my 5 years of office, never seen anything like
              15
              16
                    this. Never seen anything like this.
              17
                          On the floor of the House of Representatives today,
                    I, a Republican, had a conversation with the Democratic
              18
              19
                    Speaker of the House about FutureGen. This is
                    unprecedented in its scope, the cooperation to bring this
              20
                    project to the State of Illinois.
              21
                           I want to close my remarks, again, by welcoming you
              22
              23
                    and Chairman Mudd and the members of the panel. We
              24
                    appreciate you being here. I hope that your stay was
  0039
                    enjoyable. If there's anything we can do to make it more
               1
               2
                    so, please let us know. My office is certainly at your
               3
                    disposal.
               4
                          And, finally, I just want to reiterate. The
               5
                    technology is here. The geology is here. The coal is
                    here. We want FutureGen here in Illinois. So thank you
                    very much, and I hope you enjoy the rest of your stay
```

T30. Illinois State House of Representatives (Rose, Chapin)

Response to Comment #1: Comment noted and will be included in the Administrative Record of the EIS.

T31. Schumann, Robert

FutureGen Project

Environmental Impact Statement for Implementation of the FutureGen Project U.S. Department of Energy, National Energy Technology Laboratory **PUBLIC HEARING COMMENT CARD**

_				<u> </u>						TUSC
		PLEA	SE PRINT C	LEARLY. IF MAILED,	PLEASE HAVE	THIS CARD POS	T-MARKED ON	OR BEFORE J	JLY 16, 2007.	
_					toren.					
_							545			
	5.7			. 20 x			3 2			
_	-									
				777.500						
									7.11.40.1	
			P	about	1 <	1/1/	o T		7 . /)
_		and the same of	19	Open	10_	14 1	arric	Pal	11 110)
		The	30	maen	namy	ton	niLy	TT	15/	101
-	1.25	11197	. 1 <	18/1/2	hol	1111	ontr	an -	CO 3/	110
	27 1	200	1100	70 +	1100	10	2911	10 7		ine
(02	5000	TO RECEIVE	of a of lo	11 5	1 8	TON	he 1	USCO	ha ph
	01	I WOULD LIKE	2 I I	A COPY OF THE FINAL	FUTUREGEN EIS	A HARD	COPY C	SUMMARY		
NAM	MERCOD	621	Och	imazij	ORGANIZATION	ı		W		
400	DRESS 13	73/	Mart	MOALS	CITY E	ugene	CTUTE OP-	974	0/	
AUL	MESS /		(MI)	J/120	CIT C	STOR	SIAIE O/CZ	171		
E-M	IAIL ADDRESS					٧				

T31. Schumann, Robert

Response to Comment #1:

Comment noted and will be included in the Administrative Record of the EIS.

(The complete comment document submitted to DOE is shown in G8.)

Groundwater impacts.

"At Tuscola, under low-flow periods, the Kaskaskia River water that would serve as the plant's process water could be augmented with water drawn from the Mahomet Aquifer."

"Lyondell-Equistar Chemicals currently draws its raw water supply from an existing intake structure along the Kaskaskia River, and supplements its water supply during low-flow conditions by pumping water from wells near Bondville, Illinois, which are screened in the Mahomet aquifer. This supplemental water is conveyed to the intake structure at Lyondell-Equistar Chemicals via the Kaskaskia River."

It should be noted that an error was recently discovered in the Kaskaskia River stream gauge at Tuscola. New measurements indicate that water flows in the Kaskaskia River have been significantly larger than previously reported – as much as 2.5 times larger. The Illinois State Water Survey is conducting further measurements to complete a new calibration curve for the stream gauge. As a result, it is anticipated that augmenting the river's flow with water drawn from the Mahomet Aquifer will be required even less frequently than predicted.

Noise from train operations.

Noise levels for the Tuscola Site during coal unloading would increase by less than 3 dBA at the three closest residential receptors and by up to 12 dBA at 12 other residential receptors within approximately 1 mile (1.6 kilometers) of the site boundary.

#2

The numbers in this statement are reversed. The larger 12dBA increase would be at the closest receptors and the <3dBA increase at the others. Also here and in Sections 4.14 and 5.14, it should be noted that noise impacts at the closest receptors can be mitigated by 5-10 dBA if earthen berms are constructed along the site perimeter. Planting of trees also mitigate noise levels somewhat.

Description of surface water crossings by utility corridors.:

"the proposed CO2 pipeline at the Tuscola Site would cross seven surface waters,"

Section 5.7.3.1 of the draft EIS, page 5.17-11, says," The proposed CO2 pipeline would cross <u>four</u> surface water bodies: one unnamed tributary to the Tuscola No. 4 drainage ditch, and three unnamed tributaries to the Kaskaskia River." Also, the study of wetland areas associated with the Tuscola site conducted by Hey and Associates found that the CO2 pipeline would cross only <u>one</u> wetland as stated in Section 5.8.3.1 on page 5.8-8. These statements are contradictory. We believe

one surface water is the correct number.

(The complete comment document submitted to DOE is shown in G8.)

Tuscola groundwater impacts

Operations:

Process water source; treated wastewater primary source, ultimate source is the Kaskaskia River. Shortterm

impacts from supplemental use of groundwater. Aquifer: Mahomet (supplemental only), Aquifer capacity: 16 to 17 million gallons per day (61 to 64 million liters per day)

The primary source is an industrial reservoir filled with water from the Kaskaskia River. While the river flow may include quantities of treated waste water and some treated waste water may be returned to the reservoir, the river is the main water source.

Also, the aquifer capacity, stated for the Tuscola site as 16 to 17 million gallons per day (MGD), is too low to be the yield for the entire Mahomet aquifer. The potential yield from the Mahomet and overlying aguifers was estimated to be 445 MGD (Visocky and Schicht, 1969). The 16 to 17 MGD figure may be the total pumping capacity of the wellfield used by the Tuscola chemical company that pumps groundwater from the Mahomet aguifer and discharges to the Kaskaskia River. A well capacity of 12,000 gallons/min converts to 16+ MGD.

Existing Air Quality

"The nearest non-attainment areas are located in Indianapolis. Indiana (152 miles [244.6 kilometers] away) and Vigo County, Indiana (71 miles [114.3 kilometers] away)."

This location is correct; however the distance appears to be in error. IEPA had originally provided information indicating that the distance to the nearest nonattainment area (O₃) is 86.3 miles not 152 miles.

Cities within ROI

"Tuscola is not within 50 miles (80.5 kilometers) of any of the 10 largest cities in Illinois. The #6 | closest of the 10 largest cities to Tuscola is Springfield to the west."

While technically correct, the twin cities of Champaign and Urbana, when considered as a single metropolitan area, would be the sixth largest in the state, and is only 24 miles north of Tuscola.

Thickness of optional reservoir

"At the Tuscola Site, the St. Peter is estimated to be over 200 feet (61 meters) thick with good lateral continuity and permeability."

The correct figure is 100 feet. The St. Peter at Mattoon is known to be 200ft thick, but the value for Tuscola is in doubt, but is estimated at 100ft. Other references to this thickness in the EIS correctly use the 100ft. figure.

NOVEMBER 2007 13-248

(The complete comment document submitted to DOE is shown in G8.)

Powerplant site surface geology

"The surficial geology of the power plant site includes glacial deposits that are likely 40 to 250 feet (12.2 to 76.2 meters) thick."

While the thickness of the surficial deposits may have this large range in thickness within a 5 to 10 mile radius of the Tuscola site, at the site itself, the thickness is about 180 to perhaps about 220 or a little more. This is based on several pieces of information. There is a tributary bedrock valley mapped on the statewide bedrock topography map. In addition, the site is on the east flank of the Arcola moraine, a late Wisconsin feature of the Lake Michigan lobe. The glacial sediment in the moraine is a few 10's of feet thicker than surrounding plain. The ISGS drilled two test holes on the south side of the site with the GeoProbe last year and were stopped by resistance to drilling at about 42 feet. A paleosol was encountered at this depth, developed in older glacial deposits. (There are two paleosols developed in older glacial deposits at the nearby Tuscola quarry, one at about 20 feet, and one at about 35 feet).

There are few water-well records and engineering boring records that penetrate the glacial deposits and encounter rock. None are at the site, but ones near the site indicate a thickness of about 200 feet. At the town of Tuscola, records indicate a thickness of about 120 to 150 feet, and at the nearby Tuscola guarry it is just 40 feet thick.

We suggest replacing this statement with the following"

"The surficial geology of the power plant site includes glacial deposits that are about 200 feet thick. The site is underlain by a tributary to the Pesotum bedrock valley segment of the Mahomet bedrock valley system which has an elevation as low as 450 feet at the site. Within a 5-mile radius of the Tuscola site, the thickness of unconsolidated deposits ranges from less than 50 feet to more than 200 feet. At the Tuscola Quarry, 4 miles east of the Tuscola site, the thickness of unconsolidated deposits is about 40 feet."

Sources of information:

Herzog, B.L., B.J. Stiff, C.A. Chenoweth, K.L. Warner, J.B. Sievering, C. Avery, 1994 Illinois State Geological Survey, Champaign, Illinois ISGS GIS Database GISDB_BEDGEO.IL_Bedrock_Topography_1994_Ln

Illinois State Geological Survey, 1994 Illinois State Geological Survey, Champaign, Illinois ISGS GIS Database GISDB_QTGEO.IL_Drift_Thickness

Hansel, K., Berg, R. C., Phillips, A.C., and Gutowski, V.G, 1991, Glacial sediments, landforms, paleosols, and a 20,000-year-old forest bed in east-central Illinois: Geological Society of American North-Central Section 33rd Annual Meeting, April 1999, Illinois State Geological Survey, Guidebook 26, 31p.

November 2007 13-249

#8

(The complete comment document submitted to DOE is shown in G8.)

Nearby wells

"The Tuscola Site subsurface ROI is surrounded by operating and abandoned petroleum exploration and production wells, with several hundred within 5 miles (8.0 kilometers) of the proposed injection site, and likely approaching 100 within 2 miles (3.2 kilometers)."

According to ILOIL (http://runoff.isgs.uiuc.edu/website/iloil/viewer.htm), there are 197 operating and abandoned oil and gas wells within a two mile radius of the Tuscola injection site. Of the 197 wells, 9 are active gas storage wells operated by NGPL in the Cooks Mills Consolidated field in the Cypress sandstone, 5 are active oil wells in the Rosiclare, McClosky, and St Louis at Cooks Mills, 90 are plugged Rosiclare oil wells at Cooks Mills, 37 are plugged Rosiclare oil wells in the Chesterville East field about 1.5 to 2.0 miles N-NW of the injection site, and 56 are plugged dry holes. All the dry holes had Mississipian targets, except 3 drilled to Devonian, and 3 to the Trenton.

Seismic activity

"The most recent seismic event, on December 6, 2006, was a 2.7 magnitude earthquake #10 centered 101 miles (162.5 kilometers) from the midpoint between the power plant and sequestration site."

The 2006 date is incorrect. Chapter 4 references this same event as occurring in 2005.

Impacted aquifers

"Because neither the specific aquifer to be used for the water supply nor well locations have yet been selected, the analysis addresses a number of aquifers that could be used."

The process water supply source description and the analysis that follows this statement clearly indicate that the Mahomet aquifer is the only aquifer that might be impacted (indirectly) by the water supply from the Kaskaskia River.

CO2 Plume Radius

"Reservoir modeling indicates that the largest plume radius would be approximately 1.2 miles (1.9 kilometers) over 50 years of injection at a rate of 1.1 million tons (1 MMT) per year."

The radius here is incorrect. In all other references to the Tuscola plume radius the number given is 1.1 miles (1.8 kilometers).

November 2007 13-250

#11

(The complete comment document submitted to DOE is shown in G8.)

Historic preservation at powerplant site.

"IHPA concurrence with the results and recommendations contained in the archaeological survey report is pending."

On January 30, 2007, IHPA concurrence was received stating that no significant historic, architectural, and archaeological resources are located in the proposed project area. This letter is attached in Appendix A of the EIS.

(The complete comment document submitted to DOE is shown in G8.)

Response to Comment #1:

This information will be taken into account as the design process progresses; therefore, the text will remain as presented in the EIS. Comment noted and will be included in the Administrative Record of the EIS.

Response to Comment #2:

Noise levels for the Tuscola Site during coal unloading would increase by less than 3 dBA at the three closest residential receptors and at four other residences within 1 mile (1.6 kilometers) of the site boundary. Text in Table 3-13 was revised as follows: "Operations: Sound enclosures, barrier walls, earthen berms, or dampening devices could be used whenever possible. In addition, alternate site configurations could be considered in order to position noise-producing equipment away from the impacted receptors (Mattoon and Tuscola)."

Response to Comment #3:

The EIS provides separate discussions of surface water resources (i.e., streams/draws) and wetlands. Therefore, the statements in the EIS regarding impacts to surface water crossings and wetland crossings at the Tuscola Site are not contradictory. The one wetland in the CO₂ alignment (confirmed by Hey and Associates) is classified as a PUB (Palustrine pond, Unconsolidated Bottom) and has been added to the Surface Water discussion. The EIS, however, has not been revised to include stream discussions in the wetland sections. The following text revisions have been made: Table S-12 and Table 3-3 - the pipeline stream crossings for Tuscola have been changed from "7" to "4" (this number was incorrectly presented in the EIS impact tables). Text in Section 3.1.7 for Tuscola has been revised from "seven" to "five" surface waters. This revision corrects the stream crossings to four, and also includes the PUB surface water wetland, totaling five surface water crossings. In addition, text in Section 5.7.3.1 under the CO₂ pipeline has been revised as follows:

"The proposed CO₂ pipeline would cross five surface water bodies: one wetland (pond), one unnamed tributary to the Tuscola No. 4 drainage ditch, and three unnamed tributaries to the Kaskaskia River."

Response to Comment #4:

Table 3-3 and S-12 were revised to say: "Aquifer capacity: 445 million gallons per day (1.7 billion liters per day) for the Mahomet and overlying aquifers (Visocky and Schicht, 1969)." A footnote was added to say: "Figures represent estimated additional aquifer capacity, not total capacity. Lyondell-Equistar well field currently has a capacity of 16 to 17 million gallons per day (61 to 64 million liters per day)." The primary source of process water is an industrial reservoir filled with water from the Kaskaskia River. The 16-17 million gallons per day estimate is for the well field belonging to the chemical company, and it is located near Bondville, approximately 20 - 25 miles north of the site. The water from this well field is used to supplement natural flows in the Kaskaskia River and is conveyed to the plant by the river. The 445 million gallons per day figure from Visocky & Schicht is for the entire Mahomet aquifer over its entire area, which includes Champaign-Urbana.

Response to Comment #5:

DOE confirmed the distances from Tuscola to the cities listed in the EIS using Google Maps. The text will remain as presented in the EIS. Comment noted and will be included in the Administrative Record of the EIS.

	en Illinois Team (Swager, Ronald – Patrick Engineering) mplete comment document submitted to DOE is shown in G8.)
Response to Comment #6:	DOE confirmed the distances from Tuscola to the cities listed in the EIS using Google Maps. The text will remain as presented in the EIS. Comment noted and will be included in the Administrative Record of the EIS.
Response to Comment #7:	The text in Section 5.4.2.1 was revised as follows: "At the Tuscola Site, the St. Peter is estimated to be over 100 feet (30 meters) thick with good lateral continuity and permeability."
Response to Comment #8:	The Commentor's more specific estimate is encompassed by the range that is stated in the EIS. Because there is no certainty that the range in the EIS is incorrect, the text will remain as presented in the EIS. Comment noted and will be included in the Administrative Record of the EIS.
Response to Comment #9:	The text <i>in Section 5.4.3.2</i> has been revised from "approaching 100 within 2 miles (3.2 kilometers)" to "between 100 and 200 within 2 miles (3.2 kilometers)." Physically counting the number of wells on the listed website (GIS interactive map) showed 187-197 wells in the sections within a 2 mile distance depending on exact site location, but only 146-156 wells were within a 2-mile (3.2-kilometer) radius circle. These numbers vary slightly based on location of the sequestration site in the section but are still significantly higher than the stated 100 wells in the EIS for the 2 mile radius. To further clarify information provided in the comment, the Trenton is limestone strata of Ordovician age that in some locations has been altered to a dolostone, increasing its porosity. This strata is well above the Mt. Simon target reservoir.
Response to Comment #10:	The date in Section 5.4.2.2 was revised to December 6, 2005.
Response to Comment #11:	The following text was deleted from Section 5.6.1.2: "Because neither the specific aquifer to be used for the water supply nor well locations have yet been selected, the analysis addresses a number of aquifers that could be used."
Response to Comment #12:	Text in Section 5.6.3.2 was revised as follows: "Reservoir modeling indicates that the largest plume radius would be approximately 1.1 miles (1.8 kilometers) over 50 years of injection at a rate of 1.1 million tons (1 MMT) per year.
Response to Comment #13:	The text in Section 5.10.3.1 was revised as follows: "IHPA concurrence with the results and recommendations contained in the archaeological survey report is pending." has been deleted and replaced with "On January 30, 2007 IHPA concurrence was received stating that no significant historic, architectural, and archaeological resources are located in the proposed project area (see Appendix A)."

INTENTIONALLY LEFT BLANK

Illinois – Both Sites Table of Comments

IL1.	FutureGen Illinois Team (Swager, Ronald – Patrick Engineering) (The complete	
	comment document submitted to DOE is shown in G8.)	13-257
IL2.	Red Barn Vet Service (March, Linda)	
IL3.	City of Effingham (Lange, John J.)	13-267
IL4.	Tuttle, Albert D.	
IL5.	Hughes, Polly	13-271
IL6.	Nuding, Elaine	13-273
IL7.	French, Tamra	
IL8.	Crossroads Workforce Center (Stephenson, Bob)	13-277
IL9.	Hickox, Don	13-279
IL10.	Effingham County Board (Waldhoff, Leonard)	
IL11.	Corley, Glenna J.	13-283
IL12.	Lawerence County Board (Gillespie, Charles E.)	13-286
IL13.	Scott, Barbara Attebery	13-288

Commentor (Alphabetical)	Commentor #	
City of Effingham (Lange, John J.)	IL3	
Corley, Glenna J.	IL11	
Crossroads Workforce Center (Stephenson, Bob)	IL8	
Effingham County Board (Waldhoff, Leonard)	IL10	
French, Tamra	IL7	
FutureGen Illinois Team (Swager, Ronald – Patrick Engineering)	IL1	
Hickox, Don	IL9	
Hughes, Polly	IL5	
Lawerence County Board (Gillespie, Charles E.)	IL12	
Nuding, Elaine	IL6	
Red Barn Vet Service (March, Linda)	IL2	
Scott, Barbara Attebery	IL13	
Tuttle, Albert D.	IL4	

INTENTIONALLY LEFT BLANK

(The complete comment document submitted to DOE is shown in G8.)

Wetlands

#1 Each wetland listed for Mattoon and Tuscola in These tables as well as any other references in the text should have the following reference. *Field verified by wetland delineations conducted August 2006.

Unobstructed views of the powerplant.

"Two residential properties directly adjacent to the proposed power plant site, two residences within 0.25 mile (0.4 kilometer), and approximately 20 residences within a 1-mile (1.6-kilometer) radius of the site would have unobstructed views of the facility."

"Three residences directly adjacent to the site and seven residences within 0.5 mile (0.8 kilometer) of the site would have unobstructed views of the power plant."

#2 The Illinois sites are capable of generating ample available soil (due to reservoir construction) to construct earthen berms, and earthen berms are logical additions to various perimeter locations to screen otherwise unobstructed views of the power plant. Tree planting is also capable of significantly screening the views. For example, for the Mattoon site, depending on the location of the plant, a 16-foot high berm has the potential to screen most of the structures of the power plant from the adjacent residences, and trees will further enhance the screen.

Table 3-14, possible BMPs, does not mention berms as a method to mitigate potential impacts to aesthetics and noise. Berms and vegetation are effective mitigation tools that should be listed in the table.

Description of Mt. Simon Formation

"The thickness of the Mt. Simon formation is considerably uncertain because the formation was deposited on an eroded, high-relief surface, and thicknesses have been observed to vary by hundreds of feet over small distances."

This is an incorrect statement about the thickness of the Mt. Simon. While this statement may be true for the western part of the basin, it is not correct for the central part where the two proposed FutureGen sites are located. The Mt. Simon is thin on top of eroded, high-relief surfaces also know as, Precambrian highs, because it was never deposited on these features. However, regional mapping suggest that the Mattoon and Tuscola sites are not in areas with Precambrian highs since these high areas usually occur on the western and southern part of the Illinois Basin. It is highly probable that the Mt. Simon should be at least 1300 feet thick at both sites. In addition, recent seismic reflection data across the two injection sites does not show any Precambrian highs.

(The complete comment document submitted to DOE is shown in G8.)

Description of Eau Clair seal.

"While the Eau Claire seal is well documented as a good seal for natural gas storage at other locations, if it has more siltstone than shale at the Mattoon or Tuscola sites, the seal is not likely to be as effective as if it is predominantly shale."

This is a misleading implication. It is highly unlikely that the Eau Claire is siltier at Mattoon and/or Tuscola given the depositional nature of sediments which get finer as they move distally from their source. Given what we know of the Eau Claire at Manlove Gas Storage field and the direction of the sediment source from that location, Tuscola and Mattoon, which are down dip from Manlove, should be more shaley, not potentially silty. The available well control in the Illinois Basin suggests that the Eau Claire has higher siltstone content to the north of the two proposed sites; therefore, it is extremely probable that the Eau Claire will have thicker and higher clay content at the prospective site than wells to the north. All of the geologic data suggests that the Eau Claire seal at Mattoon and Tuscola will be as good as or better than the same interval at the natural gas storage projects at other locations.

Relation of primary seal to active or transmissive faults

"The Illinois Department of Natural Resources (IDNR) has mapped no significant faults within approximately 50 miles (81 kilometers) of Mattoon (ISGS, 1997)."

"As previously discussed, significant faulting and fracturing is likely to be present along and near the steep western flank of the Tuscola Anticline located about 3 to 4 miles (4.8 to 6.4 kilometers) east of the Tuscola Sequestration Site."

#5

While the first statement is correct, the Tuscola Anticline would be within 50 miles of the Mattoon site as well. A fairer, more accurate statement for both locations might be:

"The Tuscola Anticline is located about 3 to 4 miles (4.8 to 6.4 kilometers) east of the Tuscola Sequestration Site {approximately 24 miles north-northeast of the Mattoon Sequestration site}. This setting of a steep flank of an anticline may contain some faults and fractures, but to date none have been found or mapped in the area of review by the Illinois Department of Natural Resources (IDNR).

(The complete comment document submitted to DOE is shown in G8.)

Modeling of Fault Leakage Scenarios

"The results of the numerical modeling of the fault leakage scenario for the proposed Mattoon Site indicate that, for permeabilities of 1 md and higher, the amount of CO2 leakage through the fault would be relatively small, as measured by the CO2 flux rates, extent of the plume, and CO2 gas pressure at the base of the overlying Maquoketa formation. If the fault were 321 feet (97.8 meters) long and had a permeability of 50 md, the steady-state flux rate would be about 173 tons (157 metric tons) of CO2 per year, or 0.006 percent of the 2.8 million tons (2.5 MMT) per year injection rate. The maximum plume extent occurred for the higher permeability faults and was 1.4 miles (2.3 kilometers) at year 60. The plume extent for the 1 and 0.01 md cases was essentially zero. Significant permeation of the Eau Claire shales is unlikely to occur at fault permeabilities less than 1 md (FG Alliance, 2006a)."

"The results of the numerical modeling of the fault leakage scenario for the Tuscola Site indicate that, for permeabilities of 1 md and higher, the amount of CO2 leakage through the fault is at least 2 percent of the total amount injected, as measured by the CO2 flux rates, extent of the plume, and CO2 gas pressure at the base of the overlying Maquoketa formation. If the fault was 321 feet (97.8 meters) long and had a permeability of 50 md, the steady-state flux rate for the first 60 years would be about 1.1 million tons (1 MMT) of CO2 or 2 percent of the 55 million ton (50 MMT) per year injection rate. The maximum plume extent occurred for the higher permeability faults and was 2.5 miles (4 kilometers) at year 100 and was still expanding. The plume extent for the 1 and 0.01 md cases was essentially zero. Significant permeation of the Eau Claire shales is unlikely to occur at fault permeabilities less than 1 md (FG Alliance, 2006b)."

#6

The major difference is that the Mattoon site says that results of numeric modeling suggest leakage would be "relatively small (p. 4.4-11)." For Tuscola, the conclusion is that "at least 2 percent of the total amount of injected" CO₂ could leak.

For the Mattoon and Tuscola sites the EIS leakage models have similar thicknesses of porous intervals, similar permeabilities, and place a 321 foot long fault with a 50 md permeability through the cap. **BUT:**

With both sites nearly the same and the same theoretical modeled fault, how can there be 1.1 million tons of leakage out of 55 million tons injected for the Tuscola site but only 173 tons of leakage out of 2.8 millions tons injected per year at the Mattoon site? - 2 percent versus 0.006 percent?

<u>Mattoon</u> – The EIS has a steady-state flux rate of 173 tons of CO2 per year for the 2.8 million tons injected per year.

<u>Tuscola</u> – The EIS has a steady-state flux rate for the first 60 years of 1.1 million tons or 2 percent of the 55 million ton per year injection rate.

Is the steady-state flux rate of 173 tons per year for the Mattoon site also for the first 60 years?? Is the Tuscola leakage 1.1 million tons over 60 years? If so then the leakage is 0.65 percent per year.

(The complete comment document submitted to DOE is shown in G8.)

They also look at different lengths of times for the maximum plume extent:

Mattoon – for the higher permeability faults 1.4 miles at year 60

Tuscola – for the higher permeability faults 2.5 miles at year 100 and was still expanding.

Why are the maximum plume extents not compared for the same time periods?

The comparison of sites can only be reasonably accomplished if the information from the models is shown with steady-state flux rates for the same time periods and the same injection rates. Since both sites have similar thicknesses of porous intervals and permeabilities, it seems the differences in the modeled results can only result from errors in the assumptions

The assumptions used to model the fault leakage scenarios for the two sites are very different. Both sites are supposed to have a maximum of 2.8 million tons injected PER YEAR – not 55 million ton(s) per year at Tuscola and 2.8 millions tons injected per year at Mattoon. The 55 million ton figure is the total amount injected over the plant lifetime, not an annual rate, and is an obvious error.

Does the modeled leakage result from faults with the same permeabilities since 4 different permeabilities were used in the modeling? Is the extent of the plumes based on the same permeability faults?

The Tuscola modeling needs to be redone with the same assumptions as for Mattoon.

Aguifer designations

"The aquifers that lay beneath the injection site would not fit EPA's definition (EPA, 2006) of an Underground Source of Drinking Water (USDW), which includes any aquifer or part of an aquifer that:

- Supplies any public water system, or contains a sufficient quantity of groundwater to supply a public water system and currently supplies drinking water for human consumption or contains fewer than 10,000 milligrams per liter of total dissolved solids (TDS); and
- Is not an exempted aquifer.

Following EPA's definition above, the shallow aquifers near the sequestration site cannot be classified as USDW because they do not supply any public water system or have the quantity of water to do so."

The statement that the aquifers beneath the injection sites would not fit EPA's definition of an underground source of drinking water (USDW) may not be correct. An aquifer only needs to contain a sufficient quantity of groundwater to supply a PWS and currently supplies a PWS, or contains less than 10,000 mg/l TDS.

#0

(The complete comment document submitted to DOE is shown in G8.)

A PWS, as defined by EPA, must serve 15 connections or 25 people for at least 60 days per year. Figuring 25 people at 75 gal/person/day = 1875 gal/day divided by 1440 minutes/ day = 1.3 gallons/minute. Therefore, an aquifer only needs to supply 1.3 gal/minute for 60 days a year to have "sufficient quantity". This equates to 112,500 gallons per year.

#8

Without a demonstration that the aquifer(s) in question can not supply this amount or contains greater than 10,000 mg/l TDS we would consider them to be USDWs. Generally, throughout Illinois the 10,000 mg/l TDS is the controlling factor for what is and what isn't a USDW for purposes of the UIC Program.

Since this project will be designed and built following the Class I construction standards and will clearly be injecting well below the lowest USDW this shouldn't be a major issue.

Wetland mitigation

"IDNR has the authority to regulate jurisdictional wetlands through Section 404 and the IWPA."

#9

Remove the above sentence. It restates the last paragraph of the previous page and its reference to Section 404 could be confusing. Replace with: "Impacts to any of the wetlands identified in the wetland delineation will require mitigation under the IWPA.

Wetland Mitigation

#16

"The amount of mitigation required for the proposed power plant site and other project components (e.g., utility corridors) is not known at this time. Ratios have been established by the USACE regarding mitigation. For example, a 2:1 ratio would require 2.0 acres (0.8 hectares) of wetland creation for every acre (0.4 hectare) of wetland loss. Typical mitigation ratios for unavoidable impacts to wetlands would be 1:1 for open water and emergent wetlands, 1.5:1 for shrub wetlands, and up to 2:1 for forested wetlands. The appropriate type and ratio of mitigation would be determined through the Section 404 permitting process."

This paragraph should include a sentence about IWPA requirements such as: "Mitigation required by IWPA could be as high as a 5.5:1 ratio, but is unlikely to be any higher than a 4.0:1 ratio."

(The complete comment document submitted to DOE is shown in G8.)

Response to Comment #1:

The following footnote has been added to Tables S-12 and 3-3: "Wetland acreage (hectares) are based on field verified wetland delineations conducted in August 2006."

Response to Comment #2:

Possible mitigation measures are presented in Table S-16 and Table 3-13, where "landscaping" would include such things as constructed berms and screens produced by planted trees. As the design process progresses, consideration of various mitigation measures will be further defined; therefore, the text will remain as presented in the EIS.

Response to Comment #3:

The text in Section 3.2.2.3 has been revised as follows: "The primary reservoir uncertainty at the Mattoon and Tuscola sites is the volume of effective porosity and the permeability of the various rock layers. This uncertainty is primarily driven, in part, by the distance of the site (36 miles [58 kilometers] and 56 miles [90 kilometers], respectively) from the nearest well with subsurface data in the Mt. Simon formation."

Response to Comment #4:

The text states that if (conditional) the Eau Claire had more siltstone than shale at the sequestration sites, it would be less effective as a seal; therefore, the text will remain as presented in the EIS. Site specific testing during the characterization phase would resolve any uncertainty.

Response to Comment #5:

Text in Section 5.4.2.1 has been revised as follows to indicate that possible faults and fractures in the Tuscola Anticline have not been found or mapped to date by Illinois Department of Natural Resources: "This setting of a steep flank of an anticline may contain some faults and fractures, but to date none have been found or mapped in the area of review by the Illinois Department of Natural Resources (FG Alliance, 2006b)."

Response to Comment #6:

There is a typographical error in Section 8.3.3 of the EIV. The model results were corrected in the EIS. The leakage rates for Mattoon and Tuscola were calculated using similar model parameters (including permeability). The 157 MT/yr should be 15,700 MT/yr, which is exactly 0.6 percent of the 2.5 MMT/yr injection rate, which is correctly stated in the text. At Mattoon for the same fault leakage scenario, 1.02 MMT of CO₂ enters the Ironton-Gatesville sandstones after 60 years or 2 percent of the 50 MMT total injected. These values are very similar as would be expected and principally reflect the impacts of differences in CO₂ properties for the shallower reservoir depth at the Tuscola Site. The fault leakage scenarios for both Tuscola and Mattoon were evaluated over a 60-year period.

The text in Section 5.4 (Tuscola) was revised as follows: "If the fault were 321 feet (97.8 meters) long and had a permeability of 50 md, the steady-state flux rate for the first 60 years would be about 1.1 million tons (1 MMT) of CO₂ or 2 percent of the total 55 million tons (50 MMT) injected." The text in Section 4.4 (Mattoon) was revised as follows: "If the fault were 321 feet (97.8 meters) long and had a permeability of 50 md, the steady-state flux rate would be about 17,300 tons (15,700 metric tons) of CO₂ per year, or after 60 years, approximately 0.80 MMT or 1.6 percent of the 50 MMT total injected."

(The complete comment document submitted to DOE is shown in G8.)

Response to Comment #7:

There is a typographical error in Section 8.3.3 of the EIV. The model results were corrected in the EIS. The leakage rates for Mattoon and Tuscola were calculated using similar model parameters (including permeability). The 157 MT/yr should be 15,700 MT/yr, which is exactly 0.6 *percent* of the 2.5 MMT/yr injection rate, which is correctly stated in the text. At Mattoon for the same fault leakage scenario, 1.02 MMT of CO₂ would enter the Ironton-Gatesville sandstones after 60 years or 2 *percent* of the 50 MMT total injected. These values are very similar as would be expected and principally reflect the impacts of differences in CO₂ properties for the shallower reservoir depth at the Tuscola Site. The fault leakage scenarios for both Tuscola and Mattoon were evaluated over a 60 year period.

The text in Section 4.4 (Mattoon) was revised as follows: "If the fault were 321 feet (97.8 meters) long and had a permeability of 50 md, the steady-state flux rate would be about 17,300 tons (15,700 metric tons) of CO_2 per year, or after 60 years, approximately 0.9 million tons (0.80 MMT) or 1.6 percent of the 55 million tons (50 MMT) total injected."

The text in Section 5.4 (Tuscola) was revised as follows: "If the fault were 321 feet (97.8 meters) long and had a permeability of 50 md, the steady-state flux rate for the first 60 years would be about 1.1 million tons (1 MMT) of CO_2 or 2 percent of the total 55 million tons (50 MMT) injected."

Response to Comment #8:

The paragraph has been reworded to state: "The deep saline aquifers proposed for sequestration would not fit EPA's definition (EPA, 2006b) of an Underground Source of Drinking Water (USDW), which includes any aquifer or part of an aquifer that:

- Supplies any public water system,
- Contains a sufficient quantity of groundwater to supply a public water system and currently supplies drinking water for human consumption or contains fewer than 10,000 milligrams per liter of total dissolved solids (TDS); and
- Is not an exempted aquifer.

Following EPA's definition above, the shallow aquifers near the sequestration site may be classified as USDW. However, the deep saline aquifer targeted for CO₂ sequestration would not qualify as a USDW because of their very high total dissolved solids concentrations."

(The complete comment document submitted to DOE is shown in G8.)

Response to Comment #9:

Concur with the redundancy. The following sentences were deleted from Sections 4.8.2.1 and 5.8.2.1 "IDNR has the authority to regulate jurisdictional wetlands through Section 404 and the IWPA. IDNR also has peripheral authority through the Illinois Rivers, Lakes and Streams Act." Replacement sentence not added as impacts are not discussed in affected environment section.

Response to Comment #10:

The following was added to Sections 4.8.3.1 and 5.8.3.1: "Mitigation required by IWPA could be as high as a 5.5:1 ratio, but is unlikely to be any higher than a 4.0:1 ratio. Tables 3-13 and 3-14 in Section 3.4 provide potential mitigation measures and best management practices to avoid, minimize, and offset impacts to wetlands."

IL2. Red Barn Vet Service (March, Linda)

FutureGen Project

Environmental Impact Statement for Implementation of the FutureGen Project U.S. Department of Energy, National Energy Technology Laboratory


PUBLIC HEARING COMMENT CARD

	- COLIO FIZATINA COMMENT CATE	TUSCOLA
	PLEASE PRINT CLEARLY. IF MAILED, PLEASE HAVE THIS CARD POST-MARKED ON OR BEFORE JULY 16, 2007.	
	I SufferT THE FUTURE GEN PROTECT	
#1	IN OUR AREA - LOOK FOLWARD TO	
	HAUING YOU HERE -	END OF
	,	
	,	
	I WOULD LIKE TO RECEIVE A COPY OF THE FINAL FUTUREGEN EIS HARD COPY CD / SUMMARY	
	NAME LINDA MARCH ORGANIZATION RED BACK UFT SERVICE	
	ADDRESS \$54 CR 2100 E CITY SIDNEY STATE IC ZIP 61877	
	E-MAIL ADDRESS	

IL2. Red Barn Vet Service (March, Linda)

Response to Comment #1:

Comment noted and will be included in the Administrative Record of the EIS.



Effingham

CITY HALL

201 East Jefferson P.O. Box 648 Effingham, Illinois 62401-0648

Mayor

John J. Lange Public Affairs

Commissioners Alan Harris Accounts & Finances

> Karen Flach Public Property

Merv Gillenwater Public Health & Safety

> Larry Micenheimer Streets & Public Improvements

June 26, 2007

Mr. Mark McKoy
NEPA Document Manager
U.S. Department of Energy
National Energy Technology Laboratory
P.O. Box 880
Morgantown, WV 26507-0880

IL3.

Attention: FutureGen Project EIS

Dear Mr. McKoy:

The City of Effingham was one of the candidates in the final site selection process for the FutureGen project. The Effingham site was ranked number five and was not part of the final evaluation; however, we appreciated the opportunity to participate in the original selection process.

We now would like to support our other local central Illinois communities of Mattoon and Tuscola in their efforts. Please consider this letter as formal support of the project in the June 26, 2007 public hearing in Mattoon and the June 28, 2007 public hearing in Tuscola.

Sincerely,

CITY OF EFFINGHAM

ohn J.

JJL:jm

cc: Mayor Charles E. White, Mattoon Mayor Daniel J. Kleiss, Tuscola file Building Official 217-342-5300 Fax 217.342.5391

City Clerk 217-342-5301 Fax 217.347.2675

City Treasurer 217-342-5302 Fax 217.342.5311

Engineering 217-342-5303 Fax 217.342.5391

Mayor's Office 217-342-5304 Fax 217.342.2746

Water/Sewer 217-342-2366 Fax 217.342.5356

www.effinghamil.com

#1

IL3. City of Effingham (Lange, John J.)

Response to Comment #1:

Comment noted and will be included in the Administrative Record of the EIS.

IL4. Tuttle, Albert D.

FutureGen Project

Environmental Impact Statement for Implementation of the FutureGen Project U.S. Department of Energy, National Energy Technology Laboratory

PUBLIC HEARING COMMENT CARD

							MALIOUN
	PLEASE PRINT CLE	ARLY. IF MAILED, PLEAS	SE HAVE THIS CARD I	POST-MARKED	ON OR BEFORE JUI	Y 16, 2007.	
LACKING	TECHNICAL	EXPERMSE	ALL FOUR	const	PERED S	ITES APPE	FAR TO
BE AC	CEPTABLE,	HOWEVER	MY PEI	esoNAL	OPINION	IS THA	TAN
4	OLS SITE						
20.	ER, THE NA						OVE
	1664. TH						
	GEN PROJEC		•				
	GEN PROJECT	•					PIVERC
	BE USEP T					MIAUR	
COULY	re uses 1	GENERAL	e elect	K/C///			
	***	<u> </u>					
	-		***************************************				
	I WOULD LIKE TO RECEIVE A	COPY OF THE FINAL FUTUR	EGENEIS 🔀 HA	RD COPY	CD / SUMMARY		
NAME P	And the said of the said of the said	36	ANIZATION				
ADDRESS	Mr. Albert D. 5795 Lema Rd	Tuttle TY		STATE	ZIP		
- Indiana	Mattoon, IL 619	38-8561		VINIE	6.11		
E-MAIL ADDRESS 職	The second secon	SHOWING METAL AND THE STREET, MAN STREET, MAN STREET, STREET, STREET, STREET, STREET, STREET, STREET, STREET,					

#1

IL4. Tuttle, Albert D.

Response to Comment #1:

DOE oversees numerous programs that are investigating and supporting a wide variety of renewable energy generation technologies, including wind, solar, and hydro. However, the particular goal of the FutureGen Project is to demonstrate an advanced power generation facility based on fossil fuels, specifically coal. Hence, technologies that would not be based on coal use are not within the scope of the FutureGen Project.

IL5. Hughes, Polly

July 9, 2007

Mr. Mark L. McKoy Environmental Manager US Dept. of Energy National Energy Technology Laboratory P.O. Box 880 Morgantown, WV 26507

Dear Mr. McKoy:

As a resident of Mattoon, Illinois, I strongly support the construction of FutureGen at the Mattoon or the Tuscola site. As an employee of an organization that works for the development of skilled workforce in the East Central Illinois region, I am very interested and excited about the potential growth and opportunity that FutureGen can bring to our area.

Sincerely,

Polly Hughes

Mattoon, IL 61938

Breez Hughes

#1

IL5. Hughes, Polly

Response to Comment #1:

Comment noted and will be included in the Administrative Record of the EIS.

IL6. Nuding, Elaine

July 9, 2007

Mr. Mark L. McKoy Environmental Manager U S Dept. Of Energy National Energy Technology Laboratory P. O. Box 880 Morgantown, WV 26507

Dear Mr. McKoy,

I strongly support the construction of FutureGen at the Mattoon or Tuscola site. I am an employee of an organization that works for the development of skilled workforce in the East Central Illinois region.

FutureGen will bring much growth and opportunity to our area.

Sincerely,

#1

Elaine Nuding

Effingham, IL 62401

IL6. Nuding, Elaine

Response to Comment #1:

Comment noted and will be included in the Administrative Record of the EIS.

IL7. French, Tamra

July 9, 2007

Mr. Mark L. McKoy Environmental Manager US Dept. of Energy National Energy Technology Laboratory P.O. Box 880 Morgantown, WV 26507

Dear Mr. McKoy:

As a resident of Central Illinois, I strongly support the construction of FutureGen at the Mattoon or the Tuscola site. As a government employee in the East Central Illinois region, I am very interested and excited about the potential growth and opportunity that FutureGen can bring to our area.

Sincerely,

Tamra French

Tamic Freid

Paris, IL

IL7. French, Tamra

Response to Comment #1:

Comment noted and will be included in the Administrative Record of the EIS.

ILLINOIS EMPLOYMENT & TRAINING CENTER

> Centralia 224 N Elm Centralia, IL 62801 618-532-4741 Fax: 618-532-0013

> Effingham 1901 S. 4th Street Suite 203 Effingham, IL 62401 217-342-4382 Fax: 217-347-2100

Mattoon 305 Richmond Ave. East Mattoon, IL 61938 217-235-2222 Fax: 217-235-2228

Olney 216 East Main Olney, IL 62450 618-392-7777 Fax: 618-392-7015

Salem 206 W. Main PO Box 934 Salem, IL 62881 618-548-9001 Fax: 618-548-9007

Charleston 304 8th Street PO Box 634 Charleston, IL 61920 217-345-3501 Fax: 217-345-3509







Visit us on the web at: www.lwa23.net

July 10, 2007

Mark L. McKoy, Environ. Mgr. US Dept. of Energy National Energy Technology Lab P.O. Box 880 Morgantown, WV 26507

Dear Mr. McKoy:

As a resident of east central Illinois, I strongly support the construction of FutureGen at the Mattoon or the Tuscola site. I am an employee of the Crossroads Workforce Investment Board which works for the development of skilled workforce in the East Central Illinois region and I am very interested and excited about the potential growth and opportunity that FutureGen can bring to our area.

Bob Stephenson

Business Services Representative Crossroads Workforce Center (formerly IETC) 216 E. Main – Olney, IL 62450

FACES of OPPORTUNITY

Business & Employer Services
Community & Career Resource Centers

#1

IL8. Crossroads Workforce Center (Stephenson, Bob)

Response to Comment #1: Comment noted and will be included in the Administrative Record of the EIS.

IL9. Hickox, Don

July 9, 2007

Mr. Mark L. McKoy Environmental Manager US Dept. of Energy National Energy Technology Laboratory P.O. Box 880 Morgantown, WV 26507

Dear Mr. McKoy:

As a resident of Newton, Illinois, I strongly support the construction of FutureGen at the Mattoon or the Tuscola site. As a board member of an organization that works for the development of skilled workforce in the East Central Illinois region, I am very interested and excited about the potential growth and opportunity that FutureGen can bring to our area.

Sincerely,

Don Hickox Newton, Illinois 62448

November 2007 13-279

#1

IL9. Hickox, Don

Response to Comment #1:

Comment noted and will be included in the Administrative Record of the EIS.

EFFINGHAM COUNTY BOARD

County Building • 101 North Fourth Street, Suite 301 Effingham, IL 62401 (217) 342-4990

County Board Chairman Carolyn Willenburg

July 11, 2007

County Board Vice Chairman Bob Shields

County Board Members Don Althoff Terry Croft Don Cunningham Mark Percival Larry Vahling Charles Voelker Leonard Waldhoff

Committees
Tax & Finance
★ Larry Vahling
Terry Croft
Don Cunningham
Leonard Waldhoff

Public Buildings & Grounds ★ Leonard Waldhoff Don Althoff Larry Vahling Charles Voelker

Transportation

★ Bob Shields
Larry Vahling
Charles Voelker

Legislative

★ Terry Croft
Leonard Waldhoff
Bob Shields

Technology/GIS

★ Larry Vahling
Don Althoff
Mark Percival

Health Services

★ Charles Voelker
Mark Percival
Don Cunningham

Reports

★ Mark Percival

Don Cunningham

Terry Croft

Insurance

★ Terry Croft
Don Althoff
Mark Percival

Public Safety

★ Don Althoff

Don Cuningham

Bob Shields

Airport

★ Don Althoff
Mark Percival

Mark Percival

★ indicates
Committee Chair

Mr Mark L McKoy Environmental Manager US Dept of Energy Technology Laboratory PO Box 880

Morgantown, WV 26507

Dear Mr McKoy:

As an Elected Official of a neighboring community of Mattoon, IL, I strongly support the construction of FutureGen at the Mattoon or Tuscola location.

As an Elected Government Official, I am very interested and excited about the potential opportunity of growth and economic development that FutureGen can bring to our region.

Sincerely,

Leonard Waldhoff Effingham County Board Effingham, IL 62401

#1

NOVEMBER 2007

13-281

IL10. Effingham County Board (Waldhoff, Leonard)

Response to Comment #1:

Comment noted and will be included in the Administrative Record of the EIS.

IL11. Corley, Glenna J. FutureGen Project

Environmental Impact Statement for Implementation of the FutureGen Project U.S. Department of Energy, National Energy Technology Laboratory

PUBLIC HEARING COMMENT CARD

TUSCOLA

ĺ	PLEASE PRINT CLEARLY. IF MAILED, PLEASE HAVE THIS CARD POST-MARKED ON OR BEFORE JULY 16, 2007.
	The profinity OF THE FUTURECEN SITE TO DENSE POPULATION AREAS IN ILLINOIS
	RELATIVE TO THE SITESIN TEXAS GIVE ME NUMEROUS CONCERNS. ESPECIALLY:
	() AIR POLLUTION FROMACCIDENTAL SPILLS OF CHEMICALS USED OR STORED ON SITE
	UNPLANNED RESTARTS & FLARING EVENTS AFFECTING A 2 MILERADIUS. @ NOISE
	+ VIBRATION FROM COALTRAIN TRAFFIC + SHAKERS, DUST FROM COAL,
#1	CULFOR+ SLAG PILES. (3) TRAFFIC IMPACT - BOTH TRAIN + VEHICULAR ON
	THE ENTIRE AREA - ESPECIALLY IF SUPERIMPOSED ON THE ADDITION
	BEAPROPOSED NEARBY ETHANGL PLANT,
	WILL MONEY PROMISED BY THE STATE OF TLLINOIS REALLY BE
	AVAILABLE AS CLAIMED?
ļ	YOUR MAY 2007 DRAFT STATEMENT WAS EXTREMELY WELL DONE. THANK YOU!
	NAME GLENNA J. CORLEY ORGANIZATION
	ADDRESS 760E CR 1150 N CITY TUSCOLA STATE IL ZIP 61953
	E-MAIL ADDRESS

IL11. Corley, Glenna J.

Response to Comment #1:

DOE is reviewing potential impacts from air emissions, noise, vibrations, increased traffic, and many other possible effects as part of DOE's responsibilities to consider impacts before DOE commits completely to the project and to give fair consideration to the alternatives, including alternative sites. Furthermore, DOE will consider the expressed concerns of members of the public when DOE makes decisions on whether to go forward with the project, which alternatives to use, and which mitigation measures may be required.

- 1. DOE concurs that the Illinois sites are more "densely" populated than the Texas sites; however, the radius of air emissions impacts from the facility is comparable for all sites. The EIS is meant to look at several resource areas in assessing environmental impact for the site selection. DOE will consider these issues and its decision will be presented in the Record of Decision. Because of the types and quantity of chemicals that would be stored on-site, air pollution from accidental spills would be negligible. Odor from the aqueous ammonia may be released within the boundary of the site and is discussed in Sections 4.2; 5.2; 6.2; and 7.2 of the EIS. Other discussions related to accidental releases are provided in Sections 4.17; 5.17; 6.17; and 7.17.
- 2. DOE performed a comparative analysis to assess the potential effects of noise and vibration from construction and operation of the FutureGen Project on receptors within the vicinity of the proposed sites. The results of the analysis are presented in Section 3.1.14 and summarized in Table 3-3. The results of the comparative analysis are also presented in the EIS Summary in Table S-12.

The potential impacts of noise from the rail cars transporting coal to and from the Tuscola Site are evaluated in Section 5.14.3.2 of the EIS. Using the Federal Transit Administration (FTA) noise and vibration impact assessment guidelines and methodologies, DOE estimated L_{max} values ranging from 76 to 88 dBA would cause intermittent ambient noise level increases as the coal freight train passes through the City of Tuscola. Freight train noise would be generated by the movement of the locomotive, rail cars, whistles/horns, and track switches/crossovers along the CSX rail line. A comparison of the number of rail trips projected for coal deliveries during plant operations with the existing condition show that no more than one additional rail trip would be generated on a daily basis. The incremental change in the noise environment was considered to be minimal as there is currently an average of 7 trains per day passing through the CSX rail line.

The EIS addresses the point of noise associated with coal unloading at the Tuscola Site in Section 5.14.3.2. Noise is anticipated to be generated from unloading/loading activities such as the movement of containers, placement of coal feedstock on conveyor systems, and surficial contact of rail containers with other metallic equipment. Based on the estimated number of coal deliveries to the proposed power plant site, DOE predicted an hourly $L_{\rm eq}$ of 69 dBA from unloading/loading activities at the rail yard using noise prediction equations provided in Table 5-6 of FTA's Noise and Vibration Assessment guidance document.

IL11. Corley, Glenna J.

This estimate assumes that the coal unloading facility would not be enclosed in a building. DOE anticipated little or no increase in the noise level at the three closest residences (SL-1, SL-2, and SL-3) along CR 1050N because the coal unloading/loading area would likely be located near the southern boundary of the proposed site, which is approximately 0.5 mile from the closest residential receptors. DOE did not evaluate the impacts of intermittent noise and vibrations that may be generated by rail car shakers if they are used to loosen coal material from the walls of the rail cars during unloading activity. The noise and vibration associated with rail car shakers would be considered if they are included in the final design.

- 3. Table 3-6 of the EIS lists 14 projects, including 5 potential ethanol plants, that DOE considered in its evaluation of cumulative project effects. The analysis presented in Section 3.3.4.1 indicates most of the other projects would be constructed before the FutureGen Project, which would reduce the potential overlap in construction traffic. However, DOE concludes that over the long term, the projects would increase both rail shipments and truck shipments on local highways. The cumulative effect on rail traffic would depend upon the number of plants actually built, the method of fuel shipment, and the length of trains. DOE concludes, for example, that if all the grain and produced fuel from the proposed ethanol and bio-diesel plants were transported by train, it could require up to 25 100-car trains each week. The FutureGen Project would add about five 100-car trains per week.
- 4. DOE cannot warrant what a State government will or will not do, promise notwithstanding. Comment noted and will be included in the Administrative Record of the EIS.

L12. Lawerence County Board (Gillespie, Charles E.)

COUNTY OF LAWRENCE

The County Courthouse 1100 State Street Lawrenceville, IL 62439 Lawrence County

Phone: 618/943-3369 Fax: 618/943-4434 E-Mail: coordinal@yahoo.com

July 12, 2007

Mr. Mark L. McKoy Environmental Manager US Department of Energy National Energy Technology Laboratory P. O. Box 880 Morgantown, WV 26507

Dear Mr. McKoy:

As Chairman of the Lawrence County Board, Lawrenceville, Illinois, I am very interested that FutureGen be located in Mattoon or Tuscola, Illinois. This area of our State has many high-skilled technology trained workers available for this kind of employment.

The County of Lawrence, Lawrenceville, Illinois is approximately 85 miles from either site and we are very supportive of FutureGen being located in Mattoon or Tuscola.

Sincerely,

#1

Charles E. Gillespie,

Chairman

CEG:sm

cc: Polly Hughes

IL12. Lawerence County Board (Gillespie, Charles E.)

Response to Comment #1:

Comment noted and will be included in the Administrative Record of the EIS.

IL13. Scott, Barbara Attebery

Mark McCoy, Environmental Manager United States Department of Energy Technology Laboratory -P.O. Box 880 Morgantown, West Virginia 26507 - 0880 7-15-2007

Dear Mr. McCoy;

I am a property owner in Douglas County with the property being close to the Kaskaskia River and about a mile from a proposed pipeline at one of the sites ...My concerns with Future Gen has to do with 1) the proposed storage of liquid carbon dioxide underground under great pressure 2) the water use and what is done with waste water and it,s effect on the Mahomet Aquifer and on the water supply in that whole area. I have property in Champaign and in Ford County ,also . The latter are planning to run a water line into Gibson City for an ethanol plant .Champaign and the surrounding towns (including my Douglas County property)use water from the Aquifer.

With plans for several other ethanol plants in the area of Champaign County I am wondering what will happen to our water supply.

I have farmland in Montgomery County ,also, where we have been listening to coal companies touting Longwall Coal mining. I have seen the devastation and unpredictable results of this type of mining on the land and water supplies as well as buildings .drainage systems and farm land. , etc. This FutureGen is one big experiment . And if that carbon dioxide finds a way to seep up out of the ground it will kill all it touches. FutureGen plans to use coal - a fuel that will be mined by a method that may damage farmland in 2/3 of this rich food producing state in the breadbasket of the nation. Coal cannot be replenished once it is gone.

In our frenzy for energy we are forgetting our grandchildren and greatgrandchildren who one day may have fuel for their cars but not enough food to eat.. Wind, solar and water are nonpolluting sources of power. Let us look very carefully at what some companies are doing for big money and the tactics they use to get it. Will my children and grandchildren benefit from the careful farming techniques my father and grandfathers used in Montgomery County? Will they be able to see the original prairie plants on the strip of abandoned railway right of way that I planned for them to see? Will they enjoy the people, the green pasture, still water and the clip clop of horses feet in Douglas County that I have loved? Only time and involvement of a concerned citizenry will provide the answer..

Barbara Attebery Scott PhD

Sincerely yours, Scott

NOVEMBER 2007 13-288

#4

#2

IL13. Scott, Barbara Attebery

Response to Comment #1:

DOE commissioned a Risk Assessment to learn more about the risks and potential consequences of leaks of CO₂ and other gases that would be stored underground. *Adverse* risks have not been identified for any of the sites. Old wells that may penetrate the target reservoirs and overlying primary seals must be investigated further, especially at the Texas sites if either of these is selected. Water use, especially cumulative impacts from FutureGen and other water comsumers that may come to the area of concern in the future, may be considered further regardless of which site is selected. The primary water use of FutureGen will be for cooling water. Essentially all of the water drawn for cooling will be lost to evaporation to the atmosphere. Waste water would not be injected into the Mahomet Aquifer or released into the recharge zone for this aquifer (or put where it could affect any other aquifer).

FutureGen aims to have "zero liquid discharge," which means that process water would not be released in liquid form. The only release of process water will occur as water vapor. Wastewater from sanitary systems may be treated and released as is typical for an industrial facility and would not be injected into the Mahomet Aquifer or released into the recharge zone for this aquifer.

Response to Comment #2:

For the Tuscola Site, DOE has been considering whether there would be cumulative impacts from FutureGen's water consumption combined with the water consumption of other future water consumers that may take water from the Mahomet Aquifer in the vicinity of Champaign, Illinois. Currently, it appears that increasing discharges of municipal waste water from a Champaignarea waste water treatment plant (this water flows into the Kaskaskia River) will reduce the need for FutureGen to take water directly from the Mahomet Aquifer near Champaign, Illinois. FutureGen would increasingly use the waste water, instead of fresh groundwater. Because of this, DOE does not foresee an adverse impact on the Mahomet Aquifer in the long-term, but this issue would be reviewed again in a Supplement Analysis if Tuscola is selected.

Response to Comment #3:

DOE analyzed the risk and the potential consequences of leaking CO_2 from the sequestration reservoir and found that gas releases were considered extremely unlikely (having a probability ranging from 1 every 1,000 to 10,000 years). Gas releases (seepage to the surface) are extremely unlikely due to the depth of injection and the presence of many hundreds of feet of confining layers (caprock) overlying the storage formation. The only scenario that was found that could cause adverse health effects was a slow continuous leak through a deep well. Because wells in the region of influence intersecting the storage formation would be sealed to prevent such leaks, this situation would be unlikely to occur.

The impacts of coal mining in general, the future geographic distribution of coal mining in general, and the specific impacts of FutureGen on coal mining are beyond the scope of this EIS. The FutureGen Project does aim to demonstrate the capture and geologic sequestration of CO_2 emissions from the combustion of coal in a power plant. Some of the same or similar technologies might be used to capture and sequester CO_2 emissions from the combustion of oil, natural gas, municipal garbage, or biomass in a power plant. FutureGen aims to demonstrate and to support research and development to reduce our nation's and the world's emissions of CO_2 , which is widely thought to contribute to global climate change.

IL13. Scott, Barbara Attebery

Response to Comment #4:

Usage of wind, solar and water resources also creates various types of environmental impacts, and the usage of wind and water resources has encountered substantial opposition on environmental grounds. DOE advocates a balanced and judicious usage of all resources along with conservation of resources and improved efficiency of resource usage on both the production and consumption sides. Please view all of the DOE websites (including those of all the DOE laboratories) for an overview of DOE's efforts.

Jewett, Texas Table of Comments

J1.	Darden, Mary Landon	13-293
J2.	Darden, Robert	13-295
J3.	Brazos Valley Council of Governments (Wilkerson, Tom)	13-297
J4.	Willis and Allen Construction (Allen, Jerry A.)	
J5.	Limestone County Sheriff (Wilson, Dennis D.)	13-300
J6.	Commissioner, Texas Railroad Commission (Williams, Michael)	13-302
J7.	Leon County Judge (Ryder, Byron)	
J8.	Burkeen, Daniel	13-306
J9.	Jackson Jr., Ivan	13-308
J10.	Benedict, Kevin	13-310
J11.	Milberger, Lionel J.	13-312
J12.	Limestone Power Plant (Mechler, Gary J.)	13-316
J13.	Mayor, City of Fairfield (Hill, Roy)	13-318
J14.	Limestone Commissioner (Kirgan, William P.)	13-320
J15.	Grant, Linda	13-322
J16.	City of Mexia (Brenner, Juanita)	13-324
J17.	Abernathy, Jan	13-326
J18.	Brazos Valley Seven County Regional Workforce Development Board (Ryder, Dia	ane)13-328
J19.	FutureGen Texas Team (Walden, Steven - Walden Consulting) (The complete con	ıment
	document submitted to DOE is shown in G10.)	
J20.	Office of the Governor – Texas (Francis, Denise S.)	13-340
J21.	Baylor University (Lilley, John M.)	13-342

Commentor (Alphabetical)	Commentor #
Abernathy, Jan	J17
Baylor University (Lilley, John M.)	J21
Benedict, Kevin	J10
Brazos Valley Council of Governments (Wilkerson, Tom)	Ј3
Brazos Valley Seven County Regional Workforce Development Board (Ryder, Diane)	J18
Burkeen, Daniel	Ј8
City of Mexia (Brenner, Juanita)	J16
Commissioner, Texas Railroad Commission (Williams, Michael)	J6
Darden, Mary Landon	J1
Darden, Robert	J2
FutureGen Texas Team (Walden, Steven – Walden Consulting)	J19
Grant, Linda	J15
Jackson Jr., Ivan	Ј9

NOVEMBER 2007 13-291

Commentor (Alphabetical)	Commentor #
Leon County Judge (Ryder, Byron)	J7
Limestone Commissioner (Kirgan, William P.)	J14
Limestone County Sheriff (Wilson, Dennis D.)	J5
Limestone Power Plant (Mechler, Gary J.)	J12
Mayor, City of Fairfield (Hill, Roy)	J13
Milberger, Lionel	J11
Office of the Governor – Texas (Francis, Denise S.)	J20
Willis and Allen Construction (Allen, Jerry A.)	J4

NOVEMBER 2007 13-292

J1. Darden, Mary Landon

From: Mary Darden [Mary_Darden@baylor.edu]

Sent: Wednesday, June 20, 2007 2:38 PM

To: FutureGen.EIS@netl.doe.gov **Cc:** Robert_Darden@Baylor.edu **Subject:** Comment for hearing

Importance: High Dear Mr. McKoy, et.al:

I am herby registering my official opposition to any proposed coal-related plants in the state of Texas. We need to be replacing coal plants with energy-generating options that are clean (like wind power) in an attempt to bring our air back into acceptable parameters. Please accept this email as my statement at the hearing this Thursday evening in Buffalo, Texas.

Sincerely,

Dr. Mary Landon Darden 118 N. 30th Street Waco, Texas 76710 254-752-1468 Mary_Darden@Baylor.edu

J1. Darden, Mary Landon

Response to Comment #1:

Air emissions of coal-fueled power plants and a discussion of estimated emissions of FutureGen are discussed throughout the EIS, in Section S.7.5.2; Section S.9; Table S-12; Section 2.5.6.1; Section 3.1.2; Table 3-3; and Section 6.2. Additionally, federal and state regulatory and permitting requirements are discussed in Section C.1.2.

DOE oversees numerous projects that are investigating and supporting a wide variety of renewable energy generation technologies, including many based on renewable sources wind, solar, and hydro.

J2. Darden, Robert

From: dooreditor [dooreditor@earthlink.net] Sent: Wednesday, June 20, 2007 2:27 PM

To: FutureGen.EIS@netl.doe.gov

Cc: Mary Darden

Subject: Proposed Jewett Plant

Please be advised that we are very much opposed to your company's proposed presence in Central Texas. Much of Texas is already in EPA non-attainment status. Yet another plant -- particularly an experimental plant of this nature, one with no guarantees to its effectiveness -- would be an

#1 environmental disaster.

I belong to a large coalition of organizations that will strenuously oppose this plant if you attempt to locate it in Jewett, using whatever legal and economic means are available to us.

Robert Darden P.O. Box 1444 Waco, TX 76703-1444

J2. Darden, Robert

Response to Comment #1:

Air emissions of coal-fueled power plants are discussed throughout this EIS in Section S.7.5.2; Section S.9; Table S-12; Section 2.5.6.1; Section 3.1.2; Table 3-3; and Section 6.2. Additionally, federal and state regulatory and permitting requirements are discussed in Section C.1.2.

J3. Brazos Valley Council of Governments (Wilkerson, Tom)

Public Hearing Oral Comment (see full transcript in Appendix K)

```
MR. WILKERSON: Tom Wilkerson, Brazos Valley
15
16 Council of Governments. Mark, thank you for you and your team
   and -- and all the contractors, we appreciate the great job
18
   that you have done.
                  All the COGs in Texas are designated by the
19
   governor to be the state-appointed contact for state level
20
   review and comments on projects like this. So if this were a
21
   state project we would have been charged with that process.
23 within the COG staff we have the ability to review documents,
24 all 2,000 pages, for the purpose of commenting and -- and
25 making sure that it's a benefit to our community. We thank you
                                                        Page 27
   for the opportunity to do that on this project and we support
 2 FutureGen coming to the Brazos Valley -- I mean The Heart of
 3 Brazos.
                  The -- we gave everyone the opportunity to sign
   in today a document of support. Instead of having 400 people
   come and tell you how much they support, we listed -- gave them
   the opportunity to sign. So I would like to read this and
   there is 70 plus signatures on this that will then be turned in
9
   as a part of the official record.
10
                  As a unified voice The Heart of the Brazos
11 residents would like to express our support for the FutureGen
12 Project and The Heart of the Brazos proposal. This comment is
13 being submitted by Tom Wilkerson, the Brazos Valley Council
14 Government, Post Office Drawer 4128, Bryan, Texas, 77805. By
15 signing this document of support we are expressing our support
16 through one submitted comment. We believe that selecting The
17 Heart of the Brazos site will continue to benefit the project
18 through the years due to the location, resources, industrial
19
   support and experienced workforce. FutureGen is welcome to our
```

20 region. Thank you very much.

Response to Comment #1:

Comment noted and will be included in the Administrative Record of the EIS.

J4. Willis and Allen Construction (Allen, Jerry A.)

FutureGen Project

Environmental Impact Statement for Implementation of the FutureGen Project U.S. Department of Energy, National Energy Technology Laboratory

PUBLIC HEARING COMMENT CARD

DIFLOR DRIVE OF FRANCE OF THE STATE OF THE S	J
PLEASE PRINT CLEARLY. IF MAILED, PLEASE HAVE THIS CARD POST-MARKED ON OR BEFORE JULY 16, 2007.	
Good Presentation of the project at the meeting	
in the second	-
In Buttalo.	
the second second to the	
Hope you can checce Jewett	_
9	
	-
~ 0.	
W.	
dy r	
a ke-	
I WOULD LIKE TO RECEIVE A COPY OF THE FINAL FUTUREGEN EIS HARD COPY CD / SUMMARY	
NAME JENRY A. Allen, P.E. ORGANIZATION Willis i Allen ConsTRUCTION	
ORGANIZATION TO THE SA TONE COTOSTECCT 1 3 A	$\overline{}$
ADDRESS NT 2 BOY 6 6 CITY TRAGE STATE IX ZIP 75860	
E-MAIL ADDRESS Jalden @ Winelstream, net	
E-MAIL ADDRESS / UIGEN & WINE STREAM, net	_

J4. Willis and Allen Construction (Allen, Jerry A.)

Response to Comment #1:

Comment noted and will be included in the Administrative Record of the EIS.

J5. Limestone County Sheriff (Wilson, Dennis D.)

FutureGen Project

Environmental Impact Statement for Implementation of the FutureGen Project U.S. Department of Energy, National Energy Technology Laboratory

PUBLIC HEARING COMMENT CARD PLEASE PRINT CLEARLY. IF MAILED, PLEASE HAVE THIS CARD POST-MARKED ON OR BEFORE JULY 16, 2007. The TN Full Support of Future Gen Project DENNG LOCATED At the Jeweff Tetas site. This site meete ALL the Requirements offer this New project. We feel We have the best of every thing to offer to support this Droject. I know we gan offer the best work force As well as supporting people in this envenor. We live in a very brant ful area of Texas with last to offer I Also know that Citizens IN Limmestone Freestone t Lewis support Future Gen. The Barros Valley Cog & H.O.T. Cog Net Also Supporting this project to It's fullest? Think You for Selecting one Sewith Solve. MAME DENNIS D. HILSON ORGANIZATION LIMIESTONE (Ounty Sheaft) ADDRESS 1221 E Yeagur St. CITY GROESBELL STATE TX ZIP 76697—

J5. Limestone County Sheriff (Wilson, Dennis D.)

Response to Comment #1: Comment noted and will be included in the Administrative Record of the EIS.

J6. Commissioner, Texas Railroad Commission (Williams, Michael)

Public Hearing Oral Comment (see full transcript in Appendix K)

```
MR. WILLIAMS: Mark, thank you. On behalf of
19
20 Governor Perry, myself, as well as the FutureGen Texas team,
21 let me welcome you to an area in your home quite frankly. You
22 know, I've spent most of the afternoon, morning and afternoon
   with Governor Perry in Houston and I would be remiss if I did
24 not say thank you to The Heart of Brazos team, Tom, you and
25 your folks, for all of the hard work you put in to helping the
                                                         Page 23
   state capture this project, and I'd also be remiss if I did not
   say thank you, Tom, to you and Mark, and of course Jerry, for
   what you've been doing with us and working with us.
                  I only have one substantive comment as it
 5 relates to the NEPA process and to the EIS because I'm going to
   leave it to -- to perhaps others to make our official comment,
   and that is quite frankly to say what I've said before is that
   we commend the fact that the project, that the -- the analysis
9
   was thorough, was concise, and we appreciate the sort of
10
   relationship that we've had with you working through this.
11
                  Jerry, you had mentioned, as I get ready to
12
   leave, you mentioned that you came to this area nine months
13
1.5
                  MR. WILLIAMS: In August, you came back today,
16 and I think there's something about the third time being a
   charm. So I look forward to you coming back to Texas on the
17
18 day after the decision is made, because as we said in the
19 video, in the DVD, you bring FutureGen to Texas, we'll do you
20 right. Y'all take care now.
```

J6. Commissioner, Texas Railroad Commission (Williams, Michael)

Response to Comment #1: Comment noted and will be included in the Administrative Record of the EIS.

J7. Leon County Judge (Ryder, Byron)

Public Hearing Oral Comment (see full transcript in Appendix K)

```
MR. RYDER: Byron Ryder, Leon County Judge. I
   just want to tell you, first of all thank you for being here,
 4 it's a great support. We couldn't do this without you and it's
   taken all these people in this room to get this to this point.
   There's people behind the scenes doing things, but because of
   your enthusiasm and your push on us we have gone this far, and
   I think just a little bit more push and we're going to have
   them here for the third time like we talked about. But we
10 definitely want them here for the third time. I do believe
11 that. Don't we, is that right? You know, there's been three
12 real important people, other than all the volunteers, but we've
13 had Nucor Steel, Westmoreland Coal, NRG, those people have
14 supported this 100 percent. They have been behind us, they've
15 given us all the support we need, they've given information we
16 need, and we need to give them a hand. I would appreciate it
17 right now.
                  And as for the DOE, they have done an
18
19 outstanding job with this environmental statement. They are
20 very -- have done a good, they've been very thorough, have
21 treated us very well I feel like in the -- in the statement,
22 and we commend very much to -- to -- maybe this particular
23 statement will be the winning statement, not maybe, it will be
24 the winning statement. And we need, we want them here, and
25 we'd like to welcome you back any time. Thank y'all very
```

Page 25

1 much.

J7. Leon County Judge (Ryder, Byron)

Response to Comment #1:

Comment noted and will be included in the Administrative Record of the EIS.

J8. Burkeen, Daniel

Public Hearing Oral Comment (see full transcript in Appendix K)

```
MR. BURKEEN: I'm Daniel Burkeen, Limestone
   County Judge, and I'll try to be brief. I want to join in
   Judge Ryder's comments that he made appreciating those folks,
   and I also want to thank Judge Ryder for all the work he's
   done. He's been very actively involved in this project here in
9
   Leon County and in the area, so we appreciate all that he's
10 done.
                  We're excited about this project over in
11
12 Limestone County. We've got the NRG power plant there, we've
13 got a very good working relationship with NRG. We've had a
14 coal powered plant there for a long time in Limestone County.
   We've got a good working relationship with them. They've been
15
16 a very vital part of our community. We're looking forward to
17 FutureGen. The environmental processes involved in FutureGen
18 are exciting. They're an exciting part of the future worldwide
19 and we're excited to have this prototype plant I'm hoping will
20 be right here in our area. We're excited about it and
21 appreciate the so many that have been involved in this
22 process. Thank you.
```

November 2007 13-306

#1

J8. Burkeen, Daniel

Response to Comment #1:

Comment noted and will be included in the Administrative Record of the EIS.

J9. Jackson Jr., Ivan

Public Hearing Oral Comment (see full transcript in Appendix K)

o say I am
Page 26 Near zero rather the area We're argest ia is one ght now. out the low mpact ed to go ing back to
arg ia ght out mpa ed

NOVEMBER 2007 13-308

J9. Jackson Jr., Ivan

Response to Comment #1:

Comment noted and will be included in the Administrative Record of the EIS.

J10. Benedict, Kevin

Public Hearing Oral Comment (see full transcript in Appendix K)

MR. BENEDICT: My name is Kevin Benedict. I'm
an independent businessman from Freestone County. I also
represent Freestone County in all of its economic development

Page 28

endeavors.

I too would like to thank the Department of
Energy and all the subcontractors not only for providing such a
voluminous document but doing it in record time. As you can
see, we're all excited about the project. We're excited about
the possibilities of -- of -- of FutureGen coming to Texas and
to do it in record time and as thoroughly as it has been done

8 is commendable and we appreciate your hard work in that

9 regard. Thank you.

J10. Benedict, Kevin

Response to Comment #1:

Comment noted and will be included in the Administrative Record of the EIS.

24

J11. Milberger, Lionel J.

Public Hearing Oral Comment (see full transcript in Appendix K)

```
MR. MILBERGER: Okay. Can you hear me? My name
12
13 is Lionel Milberger. We currently live in Wimberly, Texas, and
14 I want to thank you for allowing me to speak to you this
15
   evening.
                  First of all, I want to thank the Department of
16
17 Energy. I want to thank the Department of Energy for your
18 efforts in helping to provide affordable and clean energy to
19 the ordinary citizen that lives on the land. You're to be
20 complimented for that effort and I think our tax money is
21 wisely spent therein. Now, but what I would like to do is to
22 inform you of numerous already existing emission sources that
23
   exist in the area and -- and to express a few concerns that I
24 have.
25
                  Now first of all, we own a home also in
                                                        Page 29
1 Robertson County, an adjoining county, and in that county there
   are numerous emission sources that I hope you probably already
   have, but if you haven't I'd like you to reconsider the large
   number of emissions that are present in that county and there
   are probably similar ones present nearby also. But, for
6 instance, there is eight or nine emu gas plants and numerous
7 blackhole dehydration sites. There are hundreds of sour gas
8 wells with treating equipment at the site including the
   scavengers. All of this submits to the air. Now I want to --
10 I want to -- although I have concerns for a lot of those things
11
   other than air emissions, but the time is short, I only got
12
   five minutes so I'm going to restrict my comments to only the
13 air emissions.
14
                  There's many compression stations, phase
15 separators, there are miles and miles of pipeline. There is
16 two or three lignite coal fired power plants. Some already
   operational in that county, one recently just permitted. There
17
   are many injection wells. Injection wells I'd like to talk
18
   about because of the sequestration but time is not going to
19
   allow me to do that. Now, there are many heaters and blowers
21
   and hundreds of chicken houses.
                  Now, all -- all of this equipment is emitting
22
23 large emissions to the air and these emissions include acid gas
```

and they include various other materials such as noxin and CoC, and I can appreciate and I do appreciate the fact that this

12

15

Milberger, Lionel J. J11.

Page 30 1 plant is said to be low in emissions, but when added to these already existing sources I want that to be considered.

Now, there are also V-tech emissions emitted at 4 these sites and on top of that there's huge quantities of 5 carbon dioxide. Now carbon dioxide's a big issue, it's a big 6 issue with this plant, and there are some proper things that 7 are being talked about to handle that carbon dioxide, but 8 carbon dioxide is being already emitted in huge quantities in 9 Robertson County from the gas treatment sites. About 5 to some 10 15 percent of that natural gas is carbon dioxide. All of that 11 is removed and spewed to the air.

Now, and in that county there are -- there's --13 there's a desire in that county for emission sources and there 14 probably will be new and more to come as this project is done 15 if it's done here.

16 Now, now I want to talk a little bit about what 17 we have here in Texas because air emissions in my mind is a big 18 deal partly because of the sources that I've already mentioned 19 and yours will add to it somewhat. The T.C.E.Q. does not 20 control emissions from oil and gas well sites. I'm glad to 21 know there's a Railroad Commission member here. Now, T.C.E. 22 does not control the following types of pollution. They don't 23 control visual pollution, noise pollution, light pollution and 24 increased traffic. Now, the T.C.E.Q. also has some

25 shortcomings. For instance, I want to point out to the

1 audience, that the single most important gas in the atmosphere 2 for humans to be viable, of course, is oxygen. Now the 3 T.C.E.Q. does not regulate, control, or maintain the quantity 4 of oxygen in the air. Now furthermore, T.C.E. does not control emissions to the air of other materials, specifically included 6 is methane, Ca4. Also included is ethane, hydrogen, nitrogen, 7 water vapors. Water vapors don't sound very bad, don't have time to talk about it today but it's important. And on top of that it's not even mentioned as far as controlling the carbon 10 dioxide, this is T.C.E.Q.. Now, it's believed, hopefully from sources that emit large quantities of carbon dioxide, since it 11 is heavier than air by about 1.5 times, one-and-a-half times, 12 it can quickly move to the ground and reduce the oxygen content 13 14 in the air for local residents.

Now, the Railroad Commission, the Railroad 16 Commission, also in Texas, a very important agency, but it does 17 not limit, prohibit, or control the emissions to the air of any 18 material except for material that has a commercial value, and 19 the operators determine whether it has a commercial value. So 20 so far as air emissions are concerned, from here again Texas, I 21 want to point out that I think we're somewhat lacking and you 22 should take that into consideration and I would urge you to do 23 that.

24 So if during planning, drilling, operating and 25 maintaining this facility you come to me and say it is in full

#1

NOVEMBER 2007 13-313

J11. Milberger, Lionel J.

Page 32

compliance with all T.C.E.Q. and the Railroad Commission rules

and requirements, I will not be impressed. I want to thank you

for the opportunity to make this statement and if you have any

questions I'll be happy to try to answer them, and I thank you

very much.

MR. McKOY: Thank you. We definitely do need to

consider all sources of air emissions and it is something that

I think we can look into much further. The next commenter is

Gary J. Mech -- Mechler, NRG-Texas.

J11. Milberger, Lionel J.

Response to Comment #1:

Existing air quality and the impacts of the FutureGen Project on air quality and its conformance with state and federal criteria for the Jewett Site are provided in Section 6.2. As stated in Appendix C, Part C.1.2, the FutureGen Project would be required to obtain a Prevention of Significant Deterioration (PSD) construction permit and Title V operating permit. The State of Texas (through the Texas Council of Environmental Quality) has the authority to issue these air permits. Goals of the PSD process include ensuring that clean air resources are preserved during economic growth and the protection of human health and welfare for adverse effects of air pollution. This process takes into account existing and planned emission sources. Sources modeled to predict the incremental increase in criteria pollutants include the proposed project and other large sources of air emissions. DOE will consult with TCEQ regarding information available on existing and planned local emission sources. Existing smaller sources of air pollutants are generally assumed to be a part of the measured regional background concentrations of criteria pollutants. It is important to note that DOE used conservative assumptions for air emissions to represent the upper bound of the range of possible impacts (see Appendix E-Air Modeling Protocol). Using these conservative assumptions, the air modeling for the Jewett Site showed that the FutureGen Project would not exceed the Class II PSD allowable increments. The Texas Railroad Commission would not have jurisdiction over the air permitting for the project, but would have safety jurisdiction for project-related pipelines (such as natural gas and CO₂ pipelines).

J12. Limestone Power Plant (Mechler, Gary J.)

Public Hearing Oral Comment (see full transcript in Appendix K)

```
MR. MECHLER: Thank you. I'm Gary Mechler. I'm
10
11 the general manager of Limestone Power Plant. I'd just like to
12 comment that our existing plant through the permitting, the
   construction, the operation of the plant over the last many
   years, over twenty years, that the local community here has
   been extremely supportive of our plant, our employees, and I'd
15
16 like to thank you for that. It's been a -- I've been here at
   the plant for two years and I've just been very impressed with
17
18 the -- with the support of the community for our plant.
                  As you know, NRG is going to offer to donate 400
19
20 acres of reclaimed mine property for the plant. It's an area
21
   where the lignite's already been mined, it's reclaimed. You've
22 seen the pictures on the video, it's a beautiful site. We look
23 forward to the plant coming there. We've also offered to -- to
24 help the Alliance. We've been working with the Alliance to
25 provide various services that can help, that can help the
                                                         Page 33
1 FutureGen site come to this area, and we look forward to that.
                  As he earlier said, we'd like to thank the DOE,
3 the contractors for the preparation of the Environmental Impact
   Statement. We think it's thorough, we think it's accurate, and
 5 we just look forward to the -- to the FutureGen site coming
6 here to Jewett. Thank you very much.
```

J12. Limestone Power Plant (Mechler, Gary J.)

Response to Comment #1:

Comment noted and will be included in the Administrative Record of the EIS.

J13. Mayor, City of Fairfield (Hill, Roy)

Public Hearing Oral Comment (see full transcript in Appendix K)

MR. HILL: I'm Roy Hill. I'm the mayor of
Fairfield, Texas, and we support the FutureGen Project. I -- I
know I'm joined by our County Judge, Linda Grant who's sitting
out there and I'm looking at her and she's nodding yes so
that's a good thing. We support you. We think you're doing a
wonderful thing. We want to see affordable and reliable power
in Texas and we want to see a cleaner environment. We applaud
you guys in what y'all are attempting to do. You have our full
support and the only other thing is that we want Jewett to get
the site.

J13. Mayor, City of Fairfield (Hill, Roy)

Response to Comment #1:

Comment noted and will be included in the Administrative Record of the EIS.

J14. Limestone Commissioner (Kirgan, William P.)

Public Hearing Oral Comment (see full transcript in Appendix K)

#1 MR. KIRGAN:: I am William P. Kirgan, Limestone
18 Commissioner, Precinct 2. I want to say to FutureGen on behalf
19 of my County Judge, Daniel Burkeen, we welcome you, FutureGen.
20 And I'm that noisy guy that asked him that question about the
21 mercury and he highly satisfied my answer -- my question.
22 Thank you.

J14. Limestone Commissioner (Kirgan, William P.)

Response to Comment #1:

Comment noted and will be included in the Administrative Record of the EIS.

J15. Grant, Linda

Public Hearing Oral Comment (see full transcript in Appendix K)

MS. GRANT: My name is Linda Grant and I'm the
Freestone County Judge. Our county is very excited about this
project. We're excited about the technology. We know that our
area has the resources, that we're going to have some type of
energy generation in this area, and we believe that this
technology will help us in the future to have the cleanest
technology that we can in place. So we welcome you and look
forward to having this project come to our area. Thank you.

J15. Grant, Linda

Response to Comment #1:

Comment noted and will be included in the Administrative Record of the EIS.

J16. City of Mexia (Brenner, Juanita)

Public Hearing Oral Comment (see full transcript in Appendix K)

```
MS. BRENNER: I'm Juanita Brenner. I actually
hail from Houston County, but I do a have service area of
thirteen counties in the general area of home health, and I
have Assisted Living in Mexia, Texas, so I'm speaking on behalf
of Mexia, Texas, at this time. I think FutureGen is a
wonderful thing that will help service the energy needs of our
state and also that if it will reduce emissions from the coal I
Page 36
think that is a wonderful thing. I'm thinking about all the
people that have C.O.P.D., congestive heart failure, and a lot
of other things that happen to people. So I'm here on behalf
of the medical community because if this will help all these
people live a better life, I think that we should be for it,
and thank you FutureGen and the DOE.
```

J16. City of Mexia (Brenner, Juanita)

Response to Comment #1:

Comment noted and will be included in the Administrative Record of the EIS.

J17. Abernathy, Jan

Public Hearing Oral Comment (see full transcript in Appendix K)

	24	MS. ABERNATHY: I'm Jan Abernathy. I live in Limestone County, I own a business in Leon County, a construction services company, a lot of you know me, and I
#1	1	think we're really looking forward to this. I employ a lot of Page 37 people in the area and everyone I know is for it and we're really excited. Thank y'all for coming.

J17. Abernathy, Jan

Response to Comment #1:

Comment noted and will be included in the Administrative Record of the EIS.

J18. Brazos Valley Seven County Regional Workforce Development Board (Ryder, Diane)

Public Hearing Oral Comment (see full transcript in Appendix K)

MS. RYDER: My name is Diane Ryder. I think
many of you know that I wear many hats in the area. I am
chairman of our Brazos Valley Seven County Regional Workforce
Development Board, and I would just like to say that over the
past year we have already been working to put in place programs
to to train the work staff that this plant will require in the
construction phase as well as in the developmental phases of
it, and I just wanted you to know that the whole seven counties
that I represent are very much in favor of this project and
we're looking forward to it coming to our location.

J18. Brazos Valley Seven County Regional Workforce Development Board (Ryder, Diane)

Response to Comment #1: Comment noted and will be included in the Administrative Record of the EIS.

(The complete comment document submitted to DOE is shown in G10.)

- #1 The description incorrectly states that the proposed Jewett plant site is bordered by U.S. Highway 79 (US 79). Please revise the paragraph to indicate the plant site is bordered only by Farm-to-Market (FM) Road 39.
- In Table S-3, the description indicates that the proposed Jewett injection site is located approximately 16 miles east of Fairfield in Freestone County. Please revise the description to also include the proposed injection site on the TDCJ property in Anderson County.
- #3 In Table S-12, regarding Physiography and Soils Up to 73 acres within the Jewett power plant site are reportedly to be disturbed for transportation corridor infrastructure construction. This is almost 5 times more than at any other site and over 40 times higher than at the Odessa site. Please provide an explanation why this site is different from the other candidate sites or revise the estimate.
- #4 In Table S-12, regarding Biological Resources The DEIS indicates that up to 63 miles of "high quality deer and turkey hunting ground" would be lost to utility corridor construction at the Jewett site. Please revise the description to clarify that pipeline construction is common in this area and would result in little or no long-term impact on hunting resources.
- #5 Table S-14 includes proposed power plants that are no longer being considered. Please remove references to Big Brown 3, Tradinghouse 3 & 4, and Lake Creek 3 power plants.
- Potential Cumulative Impacts for Alternative Sites (Jewett) The DEIS states that Texas is continuing to work on the restoration of the Trinity River. While this is true, the segments of the Trinity River near the proposed Jewett plant and sequestration sites are not currently listed as impaired for any water quality standards. Please revise the description to clarify that this portion of the Trinity River is not impaired.
- Under Table 2-3, the "Feature Heading: Sequestration site....", the DEIS fails to identify the secondary seal provided by the Midway Group. Please correct sentences to read: "Both the Woodbine and Travis Peak formations lie beneath a primary seal, the Eagle Ford Shale, which has a thickness of 400 feet (122 meters) and shales of the Midway Group secondary seal, which has a thickness of 700 feet (215 meters).... There are also over 0.4 mile (0.6 kilometer) of low permeability carbonates and shales, including the Midway Group secondary seal, above the Eagle Ford that create additional protection for shallow drinking water aquifers."
- #8 The description incorrectly states that the proposed Jewett plant site is bordered by U.S. Highway 79 (US 79). Please revise the paragraph to indicate the plant site is bordered only by Farm-to-Market (FM) Road 39.
- #9 In Table 2-3, regarding Jewett Site Descriptions Same comments as identified in SUMMARY, Table S-3.
- #10 Physiography and Soils The DEIS suggests that up to 73 acres within the Jewett power plant site are reportedly to be disturbed for transportation corridor infrastructure construction. This is almost 5 times more than at any other site and over 40 times higher than at the Odessa site. Please provide an explanation why this site is different from the other candidate sites or revise the estimate.
- #11 Table 3-7 includes proposed power plants that are no longer being considered. Please remove references to Big Brown 3, Tradinghouse 3 & 4, and Lake Creek 3 power plants.

(The complete comment document submitted to DOE is shown in G10.)

TCEQ - Potential Cumulative Impacts for Alternative Sites (Jewett) - The characterization of the potential for new sources near the proposed Jewett power plant site implies a greater level of certainty than may actually exist. Please revise the DEIS to read, "As listed in Table 3-7, there are five coal-fueled power #12 plants within a 50-mile (80.5-kilometer) radius of the proposed Jewett Power Plant Site in various stages of planning and permitting. In addition, the NRG Limestone Electric Generating Station plans to add a lignitefired boiler and 800-MW electric generating unit. Based on planning data, all of these plants could begin operation before the completion of the FutureGen Project."

TCEQ - Potential Cumulative Impacts for Alternative Sites (Jewett) - The DEIS suggests that a cumulative air quality impact analysis would largely be driven by the combined emissions of the proposed facilities listed in Table 3-12 (proposed coal fired power plants near Jewett). If a full impacts analysis is required, it #13 will be pollutant specific, and the Area of Impact (AOI) will be defined from the project modeling. The emission inventory for the cumulative modeling analysis may include additional sources other than just the proposed coal fired power plant listed in Table 3-12. Please revise the description to indicate that the project modeling analysis will evaluate all sources of applicable pollutants within the AOI.

- Table 3-12 includes data for proposed power plant that are no longer being considered. Please remove references to Big Brown 3, Tradinghouse 3 & 4, and Lake Creek 3 power plants.
- TCEQ Potential Cumulative Impacts for Alternative Sites (Jewett) The DEIS incorrectly implies that the emissions from new sources will necessarily result in adverse air quality impacts. Permit requirements #15 should effectively prevent adverse air quality impacts from new sources. Please revise the description to read, "Table 3-12 summarizes the air emissions estimated for these proposed power plants. Should the projects go forward, they would release tens of thousands of tons of criteria pollutants into the atmosphere."
- TCEQ Potential Cumulative Impacts for Alternative Sites (Jewett) The DEIS suggests that ambient concentrations of PM_{2.5} are much closer to the NAAQS. There is no ambient monitoring data in the Jewett #16 area to support this statement. The Draft EIS misuses the "high ambient concentrations" taken from the urban background monitors (Houston) and states that the PM2.5 NAAQS would be approached at the proposed FutureGen sites. Please revise the description to read, "Cumulative air emission from proposed facilities in the region would likely cause the PM_{2.5} concentrations to increase.
 - TCEQ Potential Cumulative Impacts for Alternative Sites (Jewett) The DEIS incorrectly implies that the emissions from other proposed sources are expected to consume remaining PSD increments. Please revise the description to read, "While the FutureGen Project would emit pollutants, the levels would be very small, and future air quality degradation in the region would be dominated by the other proposed power plants. The State has evaluated these projects and has determined that emissions increases in the ROI would not cause or contribute to a condition of air pollution.
- TCEQ In Table E-8 regarding Air Modeling Protocol The appendix lists the Jewett Land Use #18 Characterization by season. The "winter" table is incomplete (only lists sectors 1,2,5,6 out of a total of 12 sectors). Please revise this table to include all sectors or explain the discrepancy.
- **TCEQ** Air Modeling Protocol The DEIS lists "The nearest ambient monitors to the site and the pollutants monitored at these locations ..." and indicates that "The stations selected are in proximity to the Jewett site." It further includes Table E-11 which "presents the representative yet conservative background for these criteria pollutants for the proposed Jewett site." Please consider the following recommended #19 monitoring locations as more representative alternatives for the Jewett site: Kaufman (SO2, NOx, O3 and PM2.5) - 80 mi.- would probably be the most representative and could replace Dallas North; Fayette County (SO2, NOx, O3 and PM2.5) - 100 mi - would be good second choice and probably should be used instead of Aldine: Tyler Airport (NOx and O3) would also be acceptable: Alabama Coushatta (O3) - 90 mi. - but it has limited use do to the limited number of parameters measured.

13-331 November 2007

(The complete comment document submitted to DOE is shown in G10.)

- **TCEQ -** In Table E-11 regarding Air Modeling Protocol The appendix lists background ambient air quality for Jewett which is not consistent with the corresponding table in Volume 2, Table 6.2-2. Please revise this information to be consistent or explain the discrepancies.
- #21 The DEIS incorrectly cites table references. Please correct second sentence to read "Key features of the Jewett Site are listed in Table 6.1-1."
- #22 The DEIS incorrectly cites table and figure references. Please correct last sentence to read "Following Table 6.1-1, Figures 6.1-1, 6.1-2, and 6.1-3 illustrate..."
- Table 6.1-1, under "Feature Heading: Sequestration site....", fails to identify the secondary seal provided by the Midway Group. Please correct sentences to read: "Both the Woodbine and Travis Peak formations lie beneath a primary seal, the Eagle Ford Shale, which has a thickness of 400 feet (122 meters) and shales of the Midway Group secondary seal, which has a thickness of 700 feet (215 meters).....There are also over 0.4 mile (0.6 kilometer) of low permeability carbonates and shales, including the Midway Group secondary seal, above the Eagle Ford that create additional protection for shallow drinking water aquifers."
- The description incorrectly states that the proposed Jewett plant site is bordered by U.S. Highway 79 (US 79). Please revise the paragraph to indicate the plant site is bordered only by Farm-to-Market (FM) Road 39.
- #25 In Table 6.1-1 regarding Jewett Site Features Same comments as shown for Summary, Table S-3.
- #26 TCEQ Operational Impacts The DEIS notes an amount of annual mercury predicted by AERMOD to be deposited and within a certain distance from the project site. However, given the units presented, this seems to be the annual ground-level concentration predicted by AERMOD. Please revise these statements to reflect "ground-level concentrations" rather than "deposition."
- The DEIS incorrectly indicates that the average annual precipitation at the Jewett site is "about 15 inches." #27 Please revise the average annual precipitation to approximately 43 inches to more accurately reflect meteorological conditions in the area.
- #28 In Table 6.3-1 regarding Seasonal Weather Data The weather precipitation data in the table is incorrectly labeled. Please revise the table to clarify that this reflects "Average Monthly Precipitation" rather than "Precipitation."
- Figure 6.4-1, has been constructed using only those wells that were assigned API numbers by the Railroad Commission of Texas (RCT). BEG identified an additional category of oil and gas wells in the RCT database that have location coordinates, but which have not been assigned an API number. There are 11 non API-numbered wells (shapefile name: Wells_RRC_AreaofInterest_HOB, shp) located within the 50-Year (1.7 mile) radius circles around the three Jewett Site injection wells. Hence there are a total of 46 wells within the defined ROI.
 - Please note that figure 6.4-1 uses the number 35 for wells within the Jewett ROI, whereas all text in the EIS uses the number 57 for wells within the Jewett ROI. In both cases, the number of wells should be 38 for the Woodbine ROI and 46 for the combined Woodbine and Travis Peak ROI. Please locate this data entry error throughout the document and correct.
- The plume radius indicated in the legend of Figure 6.4-1 is inconsistent with Section 6.4.1.1 Region of Influence, where the ROI for subsurface is defined as: Numerical modeling indicates that the plume radius associated with injecting 2.8 million tons (2.5 MMT) per year for 20 years would be 1.7 miles (2.7 kilometers)..., Please correct the legend to read: "Jewett Sequestration Site 20-Yr plume at 2.5 MMT/year (1.7 Mile radius)"

(The complete comment document submitted to DOE is shown in G10.)

- #31 Figure 6.4-2, incorrectly characterizes the Midway Group. The 700 ft (215 meter) thick Midway Group is actually all marine shale except for 10-30 foot thick sands in the top 50-100 feet. Please show that this unit should be depicted as shale in the stratigraphic column shown in Figure 6.4-2.
- #32 Figure 6.4-2, fails to indicate that the Midway Group is a distinctly defined secondary seal or ultimate seal overlying the injection horizons and Eagle Ford primary seal. Please add blue shading on the right hand side of the figure corresponding to the Midway Group to show this as a seal.
- #33 Figure 6.4-2 indicates that the drinking water aquifer extends down to depths of approximately 1,300 feet, which corresponds to the base of the Wilcox strata. The drinking water aquifer does not extend down in to strata of the Midway Group. Please correct this inconsistency.
- In Figure 6.4-2, under Explanation, incorrectly indicates that the information on the geologic column is mostly based on seismic profile of the Northern Injection Site. Please correct the "note" to read: "Note: Geologic column mostly based on a geophysical log of Well 42161316290000"
- The DEIS fails to identify the secondary seal provided by the Midway Group. Under the section heading: "Geological Resources in the Jewett Area," please correct the third paragraph to read: "The primary sequestration reservoir a the site is the Woodbine formation, which is overlain by the Eagle Ford shale primary seal occurring at a depth of approximately 0.8 mile (1.3 kilometers) below the ground surface. The Woodbine is also overlain by the Midway Group secondary seal occurring at a depth of approximately 0.25 mile (0.4 kilometer) below ground surface."
- #36 Under section heading: "Geological Resources in the Jewett Area," third paragraph, please correct sentence to read: "It is reported that up to 46 known wells penetrate the Eagle Ford Shale that lie within the footprint of the 20-year 2.8 million tons (2.5 MMT) per year plume (radius of 1.7 miles [2.7 kilometers]) (FG Alliance, 2006c)."
- #37 The DEIS fails to identify the secondary seal provided by the Midway Group. Under section heading Seals, Penetrations, and Faults, subsection heading Primary Seal, please correct sentence to read: "The primary caprock seal for the Jewett Sequestration Site is the Eagle Ford Shale."
- #38 The DEIS incorrectly identifies the number of known wells that penetrate the primary seal. Under section heading Seals, Penetrations, and Faults, subsection heading Secondary Seals, second paragraph, please correct second sentence to read, "Thirty-eight wells that penetrate the primary seal are located within the maximum plume footprint of the two Woodbine CO₂ injection wells"
- The DEIS fails to identify the secondary seal provided by the Midway Group. Under section heading Seals, Penetrations, and Faults, subsection heading Secondary Seals, third paragraph, please add sentence to end of paragraph: "The ultimate seal at the Jewett Sequestration Site is provided by shales of the Midway Group secondary seal, which is 700 feet (215 meters) thick and lies below the base of the freshwater aquifer."
- #40 The DEIS incorrectly identifies the number of known wells that penetrate the primary seal. Under section "Operational Impacts, subheading Sequestration Site," please correct last paragraph to read: "Forty-six wells are reported to penetrate the primary seal, the Eagle Ford Shale within the 20-Yr, 2.5 MMT per year ROI." Also, please delete the reference because number is incorrect in the FG Alliance (2006) document.
- #41 Physiography and Soils, Transportation Corridors The DEIS indicates that "Approximately 48 to 73 acres (19 to 30 hectares) of soil would be impacted by proposed road construction and improvements" at the Jewett site. Please provide an explanation why this site is different from the other candidate sites or revise the estimate.

(The complete comment document submitted to DOE is shown in G10.)

#42 In Table 2-1 regarding Summary of Surface and Subsurface Features of Four Candidate Sites – The Surface Water Resources information incorrectly identifies the lake near the Jewett site as "Lake Limonite." Please revise the description to correctly name the lake as Lake Limestone, rather than Lake Limonite.

Response to Comment #1:	Reference to U.S. Highway 79 in Section S.4.2.3 was deleted.
Response to Comment #2:	Table S-3 was revised to include the proposed injection site on TDCJ property.
Response to Comment #3:	This was an error in the text. Section S.9, Table S-12 and Table 3-3 were revised as follows: "Existing railroad and road corridors are in place, therefore there would be no soil disturbance through construction of infrastructure within the power plant site." Section 6.5.3.1, Transportation Corridors - The previous text was deleted and replaced with the following: "The proposed site consists of existing road and railroad corridors, therefore no new corridors would need to be constructed and soil would not be directly impacted." Section 3.1.5 - The text was revised as follows: "Jewett - up to 358 acres (145 hectares) of land area for utility corridors and no soil disturbance of land area for transportation corridors."
Response to Comment #4:	Table S-12 was revised to say that up to 63 miles of high quality deer and turkey hunting ground, which is common in the area, would be "temporarily impacted during pipeline construction."
Response to Comment #5:	References to Big Brown 3, Tradinghouse 3 & 4, and Lake Creek 3 power plants were removed from Table S-14.
Response to Comment #6:	While the river may not be listed as impaired by the State for this section, it is still important to acknowledge the restoration of the Trinity River on a regional scale. Furthermore, there are active stream monitoring stations upstream and downstream of the river from the proposed injection site under the Trinity River Restoration Project. The closest segment (#804 Trinity River Above Livingston) is located in a watershed where metals and fecal coliform were identified as contaminants of concern in a 2000 Texas Natural Resource Conservation Commission report (http://www.trinityra.org/BasinPlan/Summarypdf/Executive%20Summary.pdf). Therefore, the text will remain as presented in the EIS.
Response to Comment #7:	The Midway Group, which is illustrated in Figure 6.4-2, is not specially called out as a "secondary seal" in the EIV. However, both the EIV and the EIS acknowledge the additional (secondary) protection provided by the over 0.4 mile (0.6 kilometer) of low permeability carbonates and shales above the Eagle Ford. This includes the Midway Group. Therefore, the text will remain as presented in the EIS. Comment noted and will be included in the Administrative Record of the EIS.

(The complete comment document submitted to DOE is shown in G10.)

Response to Comment #8: Reference to U.S. Highway 79 in Section 2.4.3 was deleted.

Response to Comment #9: Table 2-3 was revised to include the proposed injection site on TDCJ property.

Response to Comment #10:

This was an error in the text. Section S.9, Table S-12, and Table 3-3 were revised as follows: "Existing railroad and road corridors are in place, therefore there would be no soil disturbance through construction of infrastructure within the power plant site." Section 6.5.3.1, Transportation Corridors - The previous text was deleted and replaced with the following: "The proposed site consists of existing road and railroad corridors, therefore no new corridors would need to be constructed and soil would not be directly impacted." Section 3.1.5 - The text was revised as follows: "Jewett - up to 358 acres (145 hectares) of land area for utility corridors and no soil disturbance of land area for transportation corridors."

Response to Comment #11:

References to Big Brown 3, Tradinghouse 3 & 4, and Lake Creek 3 power plants were removed from Table 3-7.

Response to Comment #12:

Section 3.3.4.2 was revised as requested, and Table 3-12 was revised to delete: "projects Big Brown, Lake Creek and Tradinghouse Units 3 and 4."

Response to Comment #13:

Text in Section 3.3.4.2 was revised from: "As new sources, these proposed facilities would be expected to consume PSD increments and may affect emission levels allowed from other new sources, including the FutureGen Project." to "These proposed power plants (already in the permitting stage) and all other proposed sources of air pollutants would be expected to consume PSD increments and may affect emission levels allowed for projects permitted at a later time, including the FutureGen Project."

The following sentence has been deleted: "These conditions would need to be thoroughly considered in the permitting process for the FutureGen Project and other future facilities that may be sited in the area."

Response to Comment #14:

References to Big Brown 3, Tradinghouse 3 & 4, and Lake Creek 3 power plants were removed from Table 3-12.

Response to Comment #15:

Section 3.3.4.2 was revised to reflect that many of the proposed power plants have been withdrawn, and Table 3-12 was revised to delete projects Big Brown, Lake Creek and Tradinghouse Units 3 and 4. However, it is still reasonable to assume that the proposed air emissions of these large power plant projects could have an adverse impact on air quality, even if a regulatory threshold would not be exceeded and the true extent of adverse impacts is unknown.

(The complete comment document submitted to DOE is shown in G10.)

Response to Comment #16:

Text in Section 3.3.4.2 has been revised as follows: "Ambient concentrations of PM_{2.5} may be much closer to the NAAQS (based on the closest PM monitoring station which is located near Houston, a more urban area)."

Response to Comment #17:

Paragraph in Section 3.3.4.2 has been revised as follows to reflect that many of the proposed power plants have been withdrawn: "These proposed power plants (already in the permitting stage) and all other proposed sources of air pollutants would be expected to consume PSD increments and may affect emission levels allowed for projects permitted at a later time, including the FutureGen Project." However, it is still reasonable to assume that the proposed air emissions of these large power plant projects could have an adverse impact on air quality, even if a regulatory threshold would not be exceeded and the true extent of adverse impacts is unknown.

DOE has no information from TCEQ that would indicate that the proposed air emission sources near Jewett would not cause or contribute to air pollution. Furthermore, until FutureGen reaches the PSD permitting stage, projects with air emissions implemented before FutureGen could consume PSD increments that may affect future projects.

Response to Comment #18:

Sectors 3, 4, 7, and 8 through 12 have been added to the "winter" section of Table E-8.

Response to Comment #19:

The issue of representative ambient air monitoring was discussed in detail with the site proponent and DOE used information from data that were present. Since there are no actual monitoring stations within the ROI of the site, it would be making more assumptions as to the representativeness of any monitoring station that would be chosen. As part of the air permitting process, it would be more appropriate to consider monitoring at the site, if it is selected. The text will remain as presented in the EIS. Comment noted and will be included in the Administrative Record of the EIS.

Response to Comment #20:

Table 6.2-2 was revised to be consistent with Table E-11.

Response to Comment #21:

Table references in Section 6.1.3 were revised as requested.

Response to Comment #22:

Table and figure references in Section 6.1.3 were revised as requested.

(The complete comment document submitted to DOE is shown in G10.)

Response to Comment #23:

The Midway Group, which is illustrated in Figure 6.4-2, is not specifically called out as a "secondary seal" in the EIV. However, both the EIV and the EIS acknowledge the additional (secondary) protection provided by the over 0.4 mile (0.6 kilometer) of low permeability carbonates and shales above the Eagle Ford. This includes the Midway Group. The text will remain as presented in the EIS. Comment noted and will be included in the Administrative Record of the EIS.

Response to Comment #24:

Reference to U.S. Highway 79 was deleted from Section 6.1.3.

Response to Comment #25:

Table 6.1-1 was revised to include the proposed injection site on TDCJ property.

Response to Comment #26:

DOE concurs with the comment and thus Section 6.2.3.2 was revised to read "would result" rather than "would be deposited."

Response to Comment #27:

Table 6.3-1 was revised to show "seasonal" precipitation totals. The label "Average Monthly Precipitation" was changed to "Average Precipitation" and the label "Snow" was changed to "Average Snow." Jewett Section 6.3.2.1 was revised as follows: "about 43 inches (109.2 cm)."

Response to Comment #28:

Table 6.3-1 was revised to show "seasonal" precipitation totals. The label "Average Monthly Precipitation" was changed to "Average Precipitation" and the label "Snow" was changed to "Average Snow." In addition, the corresponding tables for the Odessa, Mattoon, and Tuscola sites were similarly revised.

Response to Comment #29:

The comment was discussed in a telephone conversation with the Commentor on July 24, 2007. The Commentor realizes that the estimate of wells penetrating the primary seal cited in the EIV and EIS (57) and the somewhat lower number cited along with other comments both represent best information available to DOE and to the Commentor, respectively, and that uncertainties surround both figures. The Commentor also concurs with DOE that if the Jewett Site were selected, additional site characterization studies would refine and elaborate on the estimate of the number of these wells and their locations.

The text box on Figure 6.4-1 was revised as follows: The note was deleted and replaced with: "Approximately 35 wells with API numbers are shown within the 50-year footprint. Other wells without API numbers may also exist within the plume footprint." Additionally, text in the legend was revised as follows: "Jewett Sequestration Site 50-year plume after 2.5 MMT/year of CO₂ injected for first 20 years (1.7 mile radius)."

(The complete comment document submitted to DOE is shown in G10.)

Response to Comment #30:

Comment J19-30 refers to Figure 6.4-1, not Figure 5.4-1. The text box on Figure 6.4-1 was deleted and revised as follows: "Approximately 35 wells with API numbers are shown within the 50-year footprint. Other wells without API numbers may also exist within the plume footprint." Additionally, the text in the legend was revised as follows: "Jewett Sequestration Site 50-year plume after 2.7 tons/year (2.5 MMT) of CO_2 injected for first 20 years (1.7 mile radius)."

Response to Comment #31:

DOE believes Figure 6.4-2 reasonably illustrates the overall stratigraphy of the Jewett injection area, including the Midway Group, and that the changes recommended in the comment for characterizing the Midway Group are relatively minor. Therefore, Figure 6.4-2 will remain as shown in the EIS.

Response to Comment #32:

The Midway Group, which is illustrated in Figure 6.4-2, is not specifically called out as a "secondary seal" in the EIV. However, both the EIV and the EIS address the additional (secondary) protection provided by the over 0.4 mile (0.6 kilometer) of low permeability carbonates and shales above the Eagle Ford. This includes the Midway Group. Therefore, the figure will remain as presented in the EIS.

Response to Comment #33:

DOE acknowledges that water meeting the quality requirements for protection as a potential source of underground drinking water may not exist as deep as the Midway Group at all locations within the proposed power plant site and proposed water well field. Based on a 1991 report, the depth of drinking water (<3,000 mg/l dissolved solids) varies considerably around the proposed power plant site (between 400 and 1200 feet bgs) with deeper fresh water to the east. The current figure states "drinking water aquifer (up to 1,400 feet)". With the caveat of "up to", the figure is representative of conditions at and near the proposed site. See

http://www.twdb.state.tx.us/publications/reports/GroundWaterReports/GWReports/R332/Figures/Figure18.pdf. Therefore, the text and figure will remain as presented in the EIS.

Response to Comment #34:

Note on Figure 6.4-2 was revised to read: "Note: Geologic column mostly based on a geophysical log of Well 42161316290000."

Response to Comment #35:

The Midway Group, which is illustrated in Figure 6.4-2, is not specifically called out as a "secondary seal" in the EIV. However, both the EIV and the EIS acknowledge the additional (secondary) protection provided by the over 0.4 mile (0.6 kilometer) of low permeability carbonates and shales above the Eagle Ford. This includes the Midway Group. Therefore, the text will remain as presented in the EIS.

Response to Comment #36:

The comment was discussed in a telephone conversation with the Commentor on July 24, 2007. The Commentor realizes that the estimate of wells penetrating the primary seal cited in the EIV and EIS (57) and the somewhat lower number cited along with other comments both represent best information available to DOE and to the Commentor, respectively, and that uncertainties surround both figures. The Commentor also concurs with DOE that if the Jewett Site were selected, additional site characterization studies would refine and elaborate on the estimate of the number of these wells and their location.

(The complete comment document submitted to DOE is shown in G10.)

Response to Comment #37:

The Midway Group, which is illustrated in Figure 6.4-2, is not specifically called out as a "secondary seal" in the EIV. However, both the EIV and the EIS acknowledge the additional (secondary) protection provided by the over 0.4 mile (0.6 kilometer) of low permeability carbonates and shales above the Eagle Ford. This includes the Midway Group. The text will remain as presented in the EIS. Comment noted and will be included in the Administrative Record of the EIS.

Response to Comment #38:

The comment was discussed in a telephone conversation with the Commentor on July 24, 2007. The Commentor realizes that the estimate of wells penetrating the primary seal cited in the EIV and EIS (i.e., 57 wells) and the 38 wells cited by the Commentor, both represent the best information available to DOE and to the Commentor, respectively, and that uncertainties surround both estimates. The Commentor also concurs with DOE that if the Jewett Site were selected, additional site characterization studies would refine and elaborate on the estimate of the number of these wells and their location. The text will remain as presented in the EIS.

Response to Comment #39:

While the Midway Group shales may provide the "last" or "top" or "uppermost" seal encountered by any leaking CO₂ before the leaked CO₂ would reach drinking water supplies, DOE disagrees that the Midway Group should be given special status as the "ultimate" seal. DOE and the Alliance would be depending primarily on the Eagle Ford Shale to provide a seal at this site. Above this primary seal, there are approximately 3200 feet (maybe slightly more) of strata that contain many shale and shaly layers that each will serve as another seal. To say that the Midway Group is the ultimate seal is to convey the message that we would be relying on the shallowest strata, that strata immediately below (and containing) the underground drinking water supplies, to protect the surface environment and the drinking water supplies from any harm that could occur from a leak. This is not a true representation of DOE's and the Alliance's understanding of the geology at this site. The text will remain as presented in the EIS.

Response to Comment #40:

Section 4.1 of the EIV states "There are numerous shallow petroleum exploration wells within five miles of the injection wells (Figure 4.2), and the projected plumes for the FutureGen injection wells would encounter 57 plugged and unplugged wells." The number of wells within the projected plume would vary depending on where on a site an injection well might be placed, and the projected plume itself is not precise. Thus, it is not possible to obtain one precise number. To maintain consistency with the EIV and because of the uncertainties with the data as agreed upon (see Comment #38), DOE has decided to retain the number of wells at 57. The text will remain as presented in the EIS.

Response to Comment #41:

The previous text under 'Transportation Corridors' in Section 6.5.3.1 was deleted and the following was inserted: "The proposed site consists of existing road and railroad corridors, therefore no new corridors would need to be constructed and soil would not be directly impacted."

Response to Comment #42:

In Table 2-1 in the revised Risk Assessment regarding Summary of Surface and Subsurface Features of Four Candidate Sites – The Surface Water Resources information was revised as follows: "Lake Limestone" from "Lake Limonite."

J20. Office of the Governor – Texas (Francis, Denise S.)



OFFICE OF THE GOVERNOR

Tuesday, July 10, 2007

RICK PERRY GOVERNOR

> Mark McKoy, Document Manager U. S. Department of Energy 3610 Collins Ferry Rd., P.O. Box 880 Morgantown, WV 26507-0880

RE: TX-R-20070530-0001-50

Draft EIS - Draft Environmental Impact Statement for FutureGen Project (DOE/EIS-0394D)

Dear Mr. McKoy:

Your application for assistance referenced above has been reviewed. The comments received are summarized below.

The Brazos Valley Council of Governments submits the following: BVCOG Board recommends approval of this project.

No other substantive comments were received.

We appreciate the opportunity to review your proposal. Please let me know if we can be of further assistance.

Sincerely,

Denistrat Tairley or Denise S. Francis

Denise S. Francis, State Single Point of Contact

DSF/dsi

cc: U. S. Department of Energy

#1

J20. Office of the Governor – Texas (Francis, Denise S.)

Response to Comment #1: Comment noted and will be included in the Administrative Record of the EIS.

J21. Baylor University (Lilley, John M.)



John M. Lilley President

May 9, 2007

Mark L. McKoy NEPA Document Manager for the FutureGen Project National Energy Technology Laboratory U.S. Department of Energy P.O. Box 880 Morgantown, WV 26507-0880

RE: FutureGen Site Proposal-Heart of the Brazos, Texas

Dear Mr. McKoy:

I welcome this opportunity to reiterate Baylor University's strong support for the Heart of the Brazos FutureGen Alliance site proposal, a joint effort of the Heart of Texas and Brazos Valley Councils of Government. The geology of the Jewett, Texas, site makes it an ideal location at which to pursue the Alliance's programmatic objective of developing a technologically and economically feasible coal gasification process that harnesses the nation's abundant coal supplies to produce essential energy while at the same time protecting the environment.

The Jewett site's geographic location, in close proximity to Baylor and other research universities, also makes it especially well-suited to achieve the Alliance's goal of combining state-of-the-art production facilities with ongoing energy research and development. Alternative energy resources already are an area of emphasis within the Baylor research portfolio, in terms both of interdisciplinary faculty research and of degree program offerings. We look forward to making that existing expertise available to the FutureGen project, and to expanding our ongoing federal, state, local and university research collaborations to pursue new opportunities with Alliance partners and other FutureGen participants.

We at Baylor are very pleased to be part of the central Texas team and to endorse this Heart of the Brazos FutureGen site proposal. Do not hesitate to contact me if we can provide additional information or be helpful in other ways.

Sincerely

John M. Lilley

cc: Michael J. Mudd

OFFICE OF THE PRESIDENT
One Bear Place #97096 • Waco, Texas 76798-7096 • OFFICE: (254) 710-3555 • FAX: (254) 710-3557

#1

J21. Baylor University (Lilley, John M.)

Response to Comment #1:

Comment noted and will be included in the Administrative Record of the EIS.

INTENTIONALLY LEFT BLANK

Odessa, Texas Table of Comments

O1.	Brown, Jim	
O2.	Trident Environmental (Van Deventer, Gil)	13-352
O3.	Clean Coal Technology Council (LaGrone, Scott)	
O4.	Edwards, Kirk	
O5.	Ward County Teachers Credit Union (Rankin, Kay)	
O6.	University of Texas of the Permian Basin (Watts, David)	
O7.	Woltz, Jeff	13-380
O8.	Gore, Jesse W.	
O9.	Odessa Council Member, District 3 (Bodiford, Royce)	13-384
O10.	Boswell, John	
O11.	McCulloch, Michael J	13-391
O12.	Complex Community Federal Credit Union (Jones, Carolyn)	13-393
O13.	Complex Community Federal Credit Union (Montoya, Grace)	13-395
O14.	Complex Community Federal Credit Union (Rook, Tom)	13-397
O15.	Complex Community Federal Credit Union (Jimenz, Mayra)	13-399
O16.	Complex Community Federal Credit Union (Henry, Beth)	13-401
O17.	Till, Justin	13-403
O18.	Till, Jarred	13-405
O19.	Best Made Designs (DeFranco, Tino)	13-407
O20.	Best Made Designs (Brown, Gene)	13-409
O21.	Best Made Designs (Garcia, Connie)	13-411
O22.	Caulder, KC	13-413
O23.	Shropshire, Catherine	13-415
O24.	Till, Donna	13-417
O25.	Till, Lynn	13-419
O26.	Cobos, Cynthia	13-421
O27.	Ward County (Oyerbides, Patricia)	13-423
O28.	Ward County Commissioner, Precinct 2 (Hanna, Larry J.)	
O29.	Monahans Main Street Association (Walker, Paula)	
O30.	First National Bank (Hunt, Todd)	13-429
O31.	First National Bank (Almanza, Rosie)	13-431
O32.	First National Bank (Fredericks, Jim)	13-433
O33.	West Texas State Bank (Johnson, Sheran)	13-435
O34.	West Texas State Bank (Wells, Robert)	
O35.	West Texas State Bank (Heslin, Frank)	13-439
O36.	Monahans-Wickett-Pyote Independent School District (Richardson, Keith)	13-441
O37.	Monahans Office of the Mayor (Cutbirth, David)	13-443
O38.	City of Monahans (Garica, Mary)	
O39.	City of Monahans (Wilson, Jeppie S.)	
O40.	City of Monahans (Benad, Ken)	
O41.	City of Monahans (Ward, Ted)	13-451
O42.	City of Monahans (Hawkins, Richard)	
O43.	City of Monahans (Mills, David)	
O44.	City of Monahans (Marquez, Lorena)	
O45.	Monahans Economic Development Corporation (Haynes, Morse)	

O46.	Texas Railroad Commissioner (Williams, Michael)	13-462
O47.	U.S. Representative Mike Conaway (Wright, Ricky)	13-464
O48.	Texas State Senator Kel Seliger (Perkins, Denise)	13-467
O49.	Odessa Chamber of Commerce (George, Mike)	13-469
O50.	Heard, Beatrice	13-471
O51.	Mayberry, Michelle	13-473
O52.	Sparkman, Jessica	13-475
O53.	FutureGen Texas Team (Walden, Steven - Walden Consulting) (The complete comm	nent
	document submitted to DOE is shown in G10.)	13-477
O54.	FutureGen Illinois Team (Swager, Ronald - Patrick Engineering) (The complete con	nment
	document submitted to DOE is shown in G8.)	13-484
O55.	City of Coahoma (Read, Bill)	13-486
O56.	Sivalls, Inc. (Sivalls, C. Richard)	13-488
O57.	Raymond James Financial Services, Inc. (McCall, Peggy)	13-490
O58.	San Angelo Chamber of Commerce (Neighbors, Phil)	13-492
O59.	Odessa College (Williams, Gregory D.)	13-494
O60.	Samaritan Cousneling Center of West Texas, Inc. (Jones, Margaret T.)	13-496
O61.	Pecos Economic Development Corp. (Burkholder, Mike A.)	13-498
O62.	Ector County Independent School District (Sollis, Wendell)	13-500
O63.	City of Levelland (Bradley, Hugh)	13-502
O64.	Meteor Crater Friends, Inc. (Rodman, Thomas E.)	13-504
O65.	City of Odessa Housing Authority (Spears, Bernadine H.)	13-506
O66.	McMinn's Furniture (McMinn, Tom)	13-508
O67.	Office of the County Judge (Leck, Bonnie)	13-510
O68.	Ector County Health Department (Solla, Gino)	
O69.	Medical Center Hospital (Webster, William)	13-514
	=	

Commentor (Alphabetical)	Commentor #
Best Made Designs (Brown, Gene)	O20
Best Made Designs (DeFranco, Tino)	O19
Best Made Designs (Garcia, Connie)	O21
Boswell, John	O10
Brown, Jim	O1
Caulder, KC	O22
City of Coahoma (Reed, Bill)	O55
City of Levelland (Bradley, Hugh)	O63
City of Monahans (Marquez, Lorena)	O44
City of Monahans (Benad, Ken)	O40
City of Monahans (Garica, Mary)	O38
City of Monahans (Hawkins, Richard)	O42
City of Monahans (Mills, David)	O43

Commentor (Alphabetical)	Commentor #
City of Monahans (Ward, Ted)	O41
City of Monahans (Wilson, Jeppie S.)	O39
City of Odessa Housing Authority (Spears, Bernadine H.)	O65
Clean Coal Technology Council (LaGrone, Scott)	O3
Cobos, Cynthia	O26
Complex Community Federal Credit Union (Henry, Beth)	O16
Complex Community Federal Credit Union (Jimenz, Mayra)	O15
Complex Community Federal Credit Union (Jones, Carolyn)	O12
Complex Community Federal Credit Union (Montoya, Grace)	O13
Complex Community Federal Credit Union (Rook, Tom)	O14
Ector County Health Department (Solla, Gino)	O68
Ector County Independent School District (Sollis, Wendell)	O62
Edwards, Kirk	O4
First National Bank (Almanza, Rosie)	O31
First National Bank (Fredericks, Jim)	O32
First National Bank (Hunt, Todd)	O30
FutureGen Illinois Team (Swager, Ronald – Patrick Engineering)	O54
FutureGen Texas Team (Walden, Steven – Walden Consulting)	O53
Gore, Jesse W.	O8
Heard, Beatrice	O50
Mayberry, Michelle	O51
McCulloch, Michael J.	O11
McMinn's Furniture (McMinn, Tom)	O66
Medical Center Hospital (Webster, William)	O69
Meteor Crater Friends, Inc. (Rodman, Thomas E.)	O64
Monahans Main Street Association (Walker, Paula)	O29
Monahans Economic Development Corporation (Haynes, Morse)	O45
Monahans Office of the Mayor (Cutbirth, David)	O37
Monahans-Wickett-Pyote Independent School District (Richardson, Keith)	O36
Odessa Chamber of Commerce (George, Mike)	O49
Odessa College (Williams, Gregory D.)	O59
Odessa Council Member, District 3 (Bodiford, Royce)	O9
Office of the County Judge (Leck, Bonnie)	O67

Commentor (Alphabetical)	Commentor #
Pecos Economic Development Corp. (Burkholder, Mike A.)	O61
Raymond James Financial Services, Inc. (McCall, Peggy)	O57
Samaritan Cousneling Center of West Texas, Inc. (Jones, Margaret T.)	O60
San Angelo Chamber of Commerce (Neighbors, Phil)	058
Shropshire, Catherine	O23
Sivalls, Inc. (Sivalls, C. Richard)	O56
Sparkman, Jessica	O52
Texas Railroad Commissioner (Williams, Michael)	O46
Texas State Senator Kel Seliger (Perkins, Denise)	O48
Till, Donna	O24
Till, Jarred	O18
Till, Justin	O17
Till, Lynn	O25
Trident Environmental (Van Deventer, Gil)	O2
U.S. Representative Mike Conaway (Wright, Ricky)	O47
University of Texas of the Permian Basin (Watts, David)	O6
Ward County (Oyerbides, Patricia)	O27
Ward County Commissioner, Precinct 2 (Hanna, Larry J.)	O28
Ward County Teachers Credit Union (Rankin, Kay)	O5
Watts, David	O6
West Texas State Bank (Heslin, Frank)	O35
West Texas State Bank (Johnson, Sheran)	O33
West Texas State Bank (Wells, Robert)	O34
Woltz, Jeff	O7

O1. Brown, Jim

From: Jim Brown [jim747@sbcglobal.net] Sent: Wednesday, June 20, 2007 4:57 PM

To: FutureGen.EIS@netl.doe.gov **Subject:** FutureGen for West Texas

Ladies and Gentlemen:

Unfortunately, I was unable to attend your public forum last night discussing the potential location of the FutureGen Project near Odessa, Texas. As a Midland, Texas resident for the past 10 years, I wanted to accept your invitation for additional public comments.

I am a semi-retired petroleum geologist and former vice president/general manager of a large independent natural gas company. Prior to relocating to Midland, I have lived in North Carolina (home), New Orleans and Lafayette in Louisiana, Houston and Tyler in Texas and Oklahoma City, Oklahoma. In Midland, I currently serve on the City of Midland Water Resources Committee as well as the Museum of the Southwest's Planetarium Advisory Committee.

As you have likely witnessed during your visits, the Midland – Odessa - Andrews Area of West Texas is quite unique –and I don't mean just the landscape. Although Houston is often called the Capital of the Energy Industry, my experience has been that Midland- Odessa is really the true Capital of Energy Entrepreneurship. Oil and gas projects throughout the world are initiated and operated from offices here. In recent years, local individuals and companies have helped Texas become the largest wind energy producing state in the Nation. Local towns here have teamed with UT Permian Basin to initiate an experimental high-temperature nuclear reactor. Additionally, Andrews has invited a nuclear waste disposal site to be built as well as teamed with New Mexico to initiate a large nuclear processing facility. I ask you – How many other regions in the US are this farsighted?

This community is extremely science and engineering oriented. If I wanted, I could spend virtually every day of the week attending science or engineering lectures and luncheons with local professional societies, hearing speakers from around the world. As you have seen, UT Permian Basin, Odessa College and Midland College have excellent resources to support research projects. The Center for Energy and Economic Diversification is an excellent example of the link between industry and academia here. Concerning commercial use of CO2 – including processing, piping and injection - this region literally wrote the book.

I have been in the energy business for over 37 years and firmly believe that we must develop a variety of sources of energy to sustain our modern way of life. I believe that the US should actively pursue coal, nuclear, oil and natural gas, wind and biofuels. Although I'm personally a skeptic concerning anthropogenic greenhouse gas global warming, I am pragmatic enough to realize that we must begin to capture gas from the largest anthropogenic source of CO2 –coal-fired power plants. The greatest reserve of energy in the US is coal. As an amateur astronomer, I overwhelmingly welcome the reduction or elimination of coal's pollutants like Nitrous Oxide, Sulphur Dioxide and Mercury. As a petroleum geologist, I am excited about the potential for increased utilization of CO2 in coaxing more oil and natural gas out of the ground.

Since we are located in an arid environment here, many may worry that our water resources are too meager to use for the FutureGen facility. Although I cannot officially represent the City of Midland or its Water Resources Committee, my four years studying Midland's future water demand and supply has impressed me that this plant should not materially affect this region's resources. Through the Colorado River Municipal Water District as well as its own groundwater reserves, Midland has adequate water resources far into the future. Unlike many cities and despite a decade-long drought, Midland has not been required to restrict water usage. Future groundwater reserves for the City have been purchased and delineated. Wastewater re-use is currently being studied and a pilot plant is being permitted. Additionally, new membrane technology will soon allow expanded commercial use of large brackish and salty groundwater reserves throughout this region.

O1. Brown, Jim

I believe that building FutureGen at the Penwell Site will be in the best interest of all involved. As you have seen in your meetings here, this State and this Region have done everything in their power to welcome you here. We want you!

Sincerely,

Jim Brown

1603 Stanolind Avenue Midland, Texas 79705 432 618-1980

	O1. Brown, Jim
Response to Comment #1:	Comment noted and will be included in the Administrative Record of the EIS.
Response to Comment #2:	Comment noted and will be included in the Administrative Record of the EIS.
Response to Comment #3:	Comment noted and will be included in the Administrative Record of the EIS.
Response to Comment #4:	Comment noted and will be included in the Administrative Record of the EIS.

02.

June 27, 2007

Mr. Mark McKoy
NEPA Document Manager for the FutureGen Project
National Energy Technology Laboratory\
U.S. Department of Energy
P.O. Box 880
Morgantown, WV 26507-0880

RE: FutureGen Site Proposal/ Penwell (Odessa), Texas

Dear Dr. Mc Koy:

There is the perception by many people that Texas is one of our country's' biggest, if not the biggest, emitter of air pollutants. For instance, a recent Associated Press article states: "Texas, the leader in emitting this greenhouse gas [CO2], cranks out more than the next two biggest producers combined, California and Pennsylvania, which together have twice the population of Texas." This may or may not be true depending on how you look at it. However, Texas is one of our largest states, is one of the biggest providers and users of energy, and has a huge consumer base.

Trident Environmental (Van Deventer, Gil)

This perception of Texas, and EPA Region 6, having a disproportionately larger amount of total emissions, particularly carbon dioxide, is an important consideration for choosing the Penwell TX location for the new FutureGen plant because obviously Texas is in more need of reducing its emissions than other states, especially Illinois.

Thank you for your consideration of my comment,

Gil Van Deventer 4915 Tattenham Corner

Midland TX 79707 Home: 432-682-0727

Fax: 413-403-9968 Mobile: 432-638-8740

cc: Michael J. Mudd

Chief Executive Officer FutureGen Alliance International Square 1875 I Street, NW

5th Floor

Washington, DC 20006

#1

Trident Environmental (Van Deventer, Gil) O2.

Public Hearing Oral Comment (see full transcript in Appendix K)

```
MR. GIL VAN DEVENTER: Thank you.
8
9
     was very well stated. He stole some of my thunder, but
10
     I mean, we have the same thoughts there. My name is Gil
11
     Van Deventer. I'm a hydrogeologist with Trident
     Environmental, and we are a local environmental
12
13
     consulting company.
                  Other than being a resident in this great
14
15
    area of West Texas for the past 20 years -- I wasn't
16
    born here, got here quick as I could -- but I come here
17
    as an unbiased citizen. I have no financial interest in
18
    FutureGen. By that, I mean I'm not being paid by anyone
19
     to be here and speak my mind.
20
                  First of all, I'd like to say that I am
21
    very supportive of the Odessa site being chosen as the
22
     site for FutureGen. I read the Draft EIS in its
23
     entirety and I don't foresee any adverse significant
24
```

impacts to the resources of the proposed site, other than improving of the chosen area.

25 0038 1

2

3

6

7

8

9

10

11

12

13

14

15

16

17

18

19

In particular, it will be a very beneficial effect to the division a resources, land use, social, economics, environmental, justice, community services, and utility infrastructure. I believe that the Odessa site is ideally located for environmental impact to environmental and commercial resources and human health issues.

And each of the remaining sites, Texas and Illinois, I'm sure they're going to have some significant impacts or difficult obstacles to overcome if chosen, and -- however, I think it will be well within our ability, especially here, to mitigate these impacts and reduce or eliminate their effects.

In fact, I don't think that's a bad thing to have, you know, some of these challenges, because for FutureGen to be a success, we need to meet these challenges by mitigating the various impacts so that we can learn from them and then transfer this technology to future FutureGens. And so by then, I'm very confident that the Odessa site will serve as the best model for a successful venture of this technology.

Permian Basin has long proven its ability to implement and advance innovative technology, because it has a great resource of educated and friendly people in the industry and accommodating business, governmental

13-353 NOVEMBER 2007

#2

20 21 22

23

24

25

O2. Trident Environmental (Van Deventer, Gil)

```
0039
   1
       and residential atmosphere, well established and
       respected colleges and universities, and the existing
       utility and transportation corridors and other strategic
       qualities. It is these virtues that have made this area
   5
       a successful source for distinguished individuals,
       including those in high public office in Washington.
   7
       You might know of a few and elsewhere, and who are
       dividing our country on the right path forward and this
#2
       is, you know, one of those right paths forward.
  9
  10
                     Meeting challenges, that's commonplace in
  11
       the Permian Basin. I have been for several decades
  12
       since the beginning of the oil and gas industry. Our
  13
       confidence in that regard is why we're becoming a center
  14
       of energy diversification. Like John said, I mean, that
  15
       includes the wind and solar energy, nuclear energy, and
  16
       hopefully soon, near zero emission coal-fired power
  17
       generation. Thank you.
```

O2. Trident Environmental (Van Deventer, Gil)

June 19, 2007

Mr. Mark McKoy - NEPA Document Manager for the FutureGen Project National Energy Technology Laboratory\
U.S. Department of Energy
P.O. Box 880
Morgantown, WV 26507-0880

RE: FutureGen Site Proposal/Penwell (Odessa), Texas

Dear Dr. Mc Koy:

I am a hydrogeologist with Trident Environmental, a local environmental consulting company. Other than being a resident in this great area of west Texas for the past 20 years I come here as an unbiased citizen and have no financial interest in FutureGen. By that I mean I'm not being paid by anyone to be here and speak my mind.

First of all I'd like to say that I am very supportive of the Penwell site being chosen as the site for FutureGen. I have read the draft environmental impact statement in its entirety and do not foresee any adverse significant impacts to the many resources of the proposed Penwell site other than the improvement of the chosen area. In particular, it will have a very beneficial affect to the visual resources, land use, socioeconomics, environmental justice, community services, and utility infrastructure. I believe the Penwell site is ideally located for minimal impact to environmental and cultural resources, and human health issues.

Each of the remaining sites in TX and IL may have some significant impacts or difficult obstacles to overcome if chosen for the FutureGen facilty. However, it will be well within our ability to mitigate these impacts and reduce or eliminate their affects. It is not a bad thing to have these challenges because for FutureGen to be a success at other locations in the future we need to meet these challenges by mitigating the various impacts so that we can learn from them and transfer the new technology to future FutureGens.

I am very confident that the Penwell site will serve as the best model for the successful venture of this technology. The Permian Basin has long proven its ability to implement and advance innovative technology, mostly because it has a great resource of educated and friendly people in the industry, an accommodating business, governmental, and residential atmosphere, well established and respected colleges and universities, existing utility and transportation corridors, and other strategic qualities. It is these virtues that have made this area a successful source for distinguished individuals, including those in high public office in Washington and elsewhere, who are guiding our country on the right path forward. Meeting any challenge is commonplace in the Permian Basin and has been for several decades since the beginning of oil and gas industry. Our competence in that regard is why we are becoming a center of energy diversification that includes wind and solar energy, nuclear energy, and hopefully soon, near zero emission coal-fired power generation.

Sincerely.

Gil Van Deventer (4915 Tattenham Corner Midland TX 79707

Home: 432-682-0727



#3

O2.	Trident Environmental (Van Deventer, Gil)
Response to Comment #1:	Comment noted and will be included in the Administrative Record of the EIS.
Response to Comment #2:	Comment noted and will be included in the Administrative Record of the EIS.
Response to Comment #3:	Comment noted and will be included in the Administrative Record of the EIS.

O3. Clean Coal Technology Council (LaGrone, Scott) Summary Comments

Summary Comments about FutureGen and The Permian Basin Application By F. Scott LaGrone

Introduction

Thank you for this opportunity to comment about my position on the FutureGen Proposal and the Permian Basin site. I am currently a member of Chairman's Williams' Clean Coal Technology Council having been appointed by Governor Rick Perry in 2004.

I sincerely appreciate all of the Chairman's efforts in gathering all of the "Parties at Interest" in Texas in support of the FutureGen Proposal. Of the two Texas' sites currently under consideration, I am here to support the FutureGen efforts in the Permian Basin.

The National Environmental Policy Act (NEPA) requires that all Federal Organizations submit to the Council of Environmental Quality an Environmental Impact Statement demonstrating the impacts of a federally funded project. In addition to the obvious concerns of NEPA about the physical and biological environmental impacts, there is also consideration for the impacts, both positive and negative, on the population.

For example, one excerpt from the instructions to Federal Agencies in preparing an EIS is as follows:

(d) Encourage and facilitate public involvement in decisions which affect the quality of the human environment.

My comments will be directed towards these "Human and Societal" considerations for inclusion in this EIS. It will be the field analyses of the impacts of the biological aspects and the physics and chemistry of the emissions from the facility that determine the other requirements of the NEPA Act.

My belief is that the local and national <u>economic</u> impacts and national energy considerations are very important factors in this specific EIS.

#1

O3. Clean Coal Technology Council (LaGrone, Scott) Summary Comments

In summary, here is a list of my major points:

- 1. FutureGen is a perfect research tool for the West Texas location and will meet the "Societal and Economic Impacts" requirements of the NEPA Act with the following contributions:
 - a. Leaders in this region and the general population are energy "aware" and would welcome such a facility and the economic contribution it will bring.
 - b. IGCC is a chemical process and not a conventional coal operation, it requires a workforce with chemical plant experience to operate, and not pulverized coal experience. The Permian Basin has that capability and experience in its workforce from years of operating Chemical and Gas processing facilities.
 - c. Environmentally, it is an excellent location for such a facility with a history and acceptance by the population of the importance of energy production.
 - d. Western Coal is easily available to this location at reasonable costs from existing rail lines.
 - e. CO2 sequestration is a proven technology in the geology of the producing strata of the Permian Basin and provides real measurable pay offs in energy production.
 - f. Since IGCC plants are chemical plants, they work best when running at a full load capacity, and not when they are trying to follow the load. The electrical grid in this area can accommodate this base load easily of 275 megawatts.
 - g. The Texas grid can not only certainly utilize the base load power that such an IGCC system can provide, it needs much more than the FutureGen project is currently sized for. Hopefully with the CO2 question answered and the remaining unknowns about IGCC resolved at the conclusion of this project, this geographical area could become the location for many needed electrical generation facilities.
 - h. The success of the sequestration aspect of the IGCC project is assured with the demonstrated CO2 injection wells in the Permian Basin.

#1

#1

O3. Clean Coal Technology Council (LaGrone, Scott)

Summary Comments

It is my belief that selecting this site for the FutureGen Project meets the "quality of the human environment" considerations of the NEPA Act.

A "win – win" for DOE and its research goals for promoting National Energy independence through new coal technology

A "win – win" for the Permian Basin economy with its trained workforce and positive attitudes about energy developments

A "win – win" in assisting Texas with its current and future needs in electrical power

And lastly,

A "win – win" for our national needs for assistance with energy independence through more domestic crude production

I do appreciate your time and patience to review my positions on these subjects. I hope some of them strike a cord with the appropriate decision makers.

Scott LaGrone

Scott@LaGrone.net 512 401-9601 11558 Spicewood Pkwy., Unit 6 Austin. TX 78750

O3. Clean Coal Technology Council (LaGrone, Scott) Written Comments

Written Comments about FutureGen and The Permian Basin Application By F. Scott LaGrone

Introduction

Thank you for this opportunity to comment about my position on the FutureGen Proposal and the Permian Basin site. I am currently a member of Chairman's Williams' Clean Coal Technology Council having been appointed by Governor Rick Perry in 2004.

I sincerely appreciate all of the Chairman's efforts in gathering all of the "Parties at Interest" in Texas in support of the FutureGen Proposal. Of the two Texas' sites currently under consideration, I am here to discuss the FutureGen efforts in the Permian Basin.

The National Environmental Policy Act (NEPA) requires that all Federal Organizations submit to the Council of Environmental Quality an Environmental Impact Statement demonstrating the impacts of a federally funded project. In addition to the obvious concerns of NEPA about the physical and biological environmental impacts, there is also consideration for the impacts, both positive and negative, on the population.

For example, one excerpt from the instructions to Federal Agencies in preparing an EIS is as follows:

(d) Encourage and facilitate public involvement in decisions which affect the quality of the human environment.

My comments will be directed towards these "Human and Societal" considerations for inclusion in this EIS. It will be the field analyses of the impacts of the biological aspects and the physics and chemistry of the emissions from the facility that determine the other more recognized requirements of the NEPA Act.

My belief is that the local and national <u>economic</u> impacts and national energy considerations are very important factors in this specific EIS.

#1

O3. Clean Coal Technology Council (LaGrone, Scott) Written Comments

Background

Even though I have been a long time resident of Austin, TX, I was raised here in the Permian Basin. I attended Elementary School and Junior High in Hobbs, NM, and then high school in Odessa at Odessa High School. And yes, that was before there were any other famous high schools in this area.

The energy business here in Permian Basin has afforded me with an excellent high school education that allowed me to go on from here and achieve a couple of degrees in Mathematical and Computational Physics at the University Of Texas.

After college I spent my career in various aspects of the environmental business; consulting, instrumentation and measurements; engineering control systems and in technical management. I was a principal in the founding of a firm where I worked for 25 years. When I retired, our firm had over 1000 scientists and engineers working in various aspects of the environmental business.

My current position is "retired". This means that I am no longer very relevant technically, in any field, especially fields as complex as the energy fields are today. However, I do feel I have some other observations that I would like to share about this proposed project and its impacts.

Economics

The tax revenues from the oil production and related economic activity provided local school districts with the funds to recruit and pay teachers somewhat higher than other districts in the state.

The Mathematics and Physics teachers that I had at Odessa High, back in the fifties, both had Masters Degrees in these fields. They were teaching as a second career after 20 plus years in the military. These two teachers made it clear then, that it was the pay scale that drew them to Odessa. Their inspiration and technical knowledge are definitely what advanced me into the field of physics. Many of my class have been very successful in their fields, certainly in part, from the excellent education offered here.

#1

O3. Clean Coal Technology Council (LaGrone, Scott) Written Comments

Enhanced Oil Recovery in the Permian Basin

I make this point because these oil fields are depleting. This is as expected after all these many years. However, it is having an adverse impact on tax revenues. But these oil fields still have much more product to yield. Using the best available enhanced recovery technologies, these fields have been delivering additional oil production that would otherwise have been left in the ground. Only with technologies of enhanced recovery, like water flood and CO2 flood, (and certainly, later some other exotic techniques), will the Permian Basin continue to feed the economies of West Texas and Southeast NM.

The scientific knowledge of these large, remaining, in-place "reserves," has been well understood for many years. However, without acceptable economic solutions for recovering more of this valuable resource, we are risking both the economies of this area as well as a piece of the energy independence story for our nation.

As discussed earlier, The CO2 Flood has proven its usefulness as a scavenging solvent (CO2) that produces more oil from proven reservoirs. We know that this "CO2 flood" will work in this specific geology and is commercially viable. This process has been underway profitably for many years in these same fields. There is no risk in this aspect of the research project from technological success or are there any environmental unknowns with this record.

Existing Trained Workforce in the Basin

First of all, it needs to be made clear that an IGCC operation is a chemical operation and not a coal-fired steam boiler facility. This is very important when you consider the role of the talent necessary to operate an IGCC facility. The Permian Basin has many Gas processing facilities and chemical plants that can provide trained employees who are intimately familiar with the environment of a chemical operation. They have been well trained in the safety and operational procedures of these kinds of plants.

Furthermore, this industry has always been more than just a livelihood for about energy production and the security and prosperity of this region and of our nation. These workers believed they are currently, and have been in the past, an important contribution to our country's economy and security. In World War II, the strategic nature of the

3

#2

#3

#4

#5

#6

Written Comments

petroleum resource was fully recognized. Ever since, their patriotism has always been strong and sincere. There is a still a very intense feeling in the Permian Basin

Our dependence on foreign oil is more than just problematical, it is critical to the long term economic welfare of our nation. Our country's continued efforts to maintain free markets for international oil supplies from the Middle East are testament of just how important it is to our nation's economy that we keep the oil flowing everywhere.

Attitude and acceptance of such a research facility by the local populous is an important part of the measurement of the "impacts".

Benefits from IGCC installations in Texas

This project can provide several solutions to different concerns here in the Permian Basin, as well as proving out full scale economic operations of the IGCC technology. Everyone in this room is very familiar with the project and its prospects for IGCC systems in the future. So, if many of the things I am going to comment about are redundant for you, I apologize, but sometimes it is important to review the facts from other prospective.

A research project such as FutureGen will prove out the commercial ability to process coal chemically such that the "unwanted airborne chemicals" (i.e., pollutants) can be removed in the generation of synfuel (hydrogen and carbon monoxide). These types of facilities can also provide much needed electricity for the Texas distribution electrical grid, even as small as 275 megawatts. Also important are the potential captured by-products of an IGCC installation: syngas, hydrogen, sulfur, and of course CO2.

The FutureGen Research Project will investigate all of these opportunities and examine the details of cost effectiveness and applications of these by-products at the various locations. The newly developed prototype technology by DOE that effectively utilizes the waste heat from generating system to take out the moisture in the feedstock coal, may also have application to this project and could even further reduce the emissions from this facility and make it more energy efficient.

4

NOVEMBER 2007 13-363

#6

O3. Clean Coal Technology Council (LaGrone, Scott) Written Comments

Natural Gas Electrical Generation Versus Coal based Generation

In 1999, the Governor of Texas, George W. Bush appointed me to the Board for six year term to the State owned Utility in Central Texas known as the Lower Colorado River Authority. In addition to its flood control and water supply mission, LCRA has almost 3000 megawatts of generating capacity. About 10% of this is generated with hydroelectric systems, 1100 megawatts comes from a conventional pulverized western coal facility in LaGrange, TX and the rest from natural gas operations. As expected, and as is true nation wide, LCRA relies mostly on the coal facility for the primary load of its customer base because of the economies of the coal facility.

My Board seat was known as an "Electrical Representative" and I was involved at a detailed level in the electrical needs, prospective generation potentials and improvements to existing facilities. It was through this six year learning period that I was able to understand the serious need for a short term solution, (five to ten years), of the additional power requirements that the electrical grid of Texas needs.

Over the next ten or twenty years, these needs will be met somehow. The most likely solution will be what has been the solution in the past and all around the country. That is, building new power plants using combined cycle technology with natural gas as a fuel and using the excess heat from these gas turbines that fire gas turbines to heat boilers and produce additional power. These units are very efficient compared to the older conventional gas fired steam generating systems. However, with the current price (and projected even higher prices) of natural gas, these combined cycle system produce power that is now much more expensive than the projected costs of generation for IGCC units where the fuel comes from the coal gasification.

Also, these natural gas fired facilities produce more CO2 than an IGCC with CO2 sequestration. These plants consume large amounts of a fuel and a most valuable feed stock, natural gas. Natural gas is difficult to import, (less than 2.5% of our current natural gas supplies are imported) so we only have our domestic reserves to rely on. Of course, like so many other of our natural resources, natural gas is in short supply. Natural gas is an ideal residential heating fuel, as well as an invaluable feedstock for our chemical plants.

5

November *2007* 13-364

#6

Written Comments

Natural gas is not appropriate for firing boilers to generate this required power, we should instead use it for residential applications and in the production of basic chemicals and plastics. If there ever was a resource that needs to be conserved, it is natural gas. The infrastructures that are in place for residential heating and chemical production are too expensive to change out were we to deplete our natural gas resources. It is just not the best use of this limited resource. Coal gasification may be the replacement or an additive fuel to this mix some day.

In 1973 during that energy crisis, the bills passed by Congress in the establishment of the Federal Energy Agency (FEA) eliminated the use of natural gas for boiler applications in future construction. This aspect of the Federal Energy Policy was never implemented before it was deemed unworkable and canceled by the Congress. In the last ten years, natural gas has increased in price over three fold and that means generating electricity in this manner only increases the cost of living significantly for us all.

Here again, we will find ourselves using a very valuable resource, natural gas as a stop gap measure, instead of utilizing our nation's most abundant energy resource, coal. As stated so often, a 200 year supply of coal just cannot be ignored. The FutureGen Project is one of our government's answers to this problem. This project's intended purpose is to use domestic coal reserves to generate electricity in a more environmentally acceptable manner.

Current & Projected Electricity Demand for Texas

Texas is in a unique, but potentially threatening position, **economically**, when it comes to the electrical power needs in the next 20 years or so. Most people are aware of the "rule of 7", that is, 7% a year increase in anything, essentially doubles when compounded for ten years.

Another corollary of this rule is that 3.5% (approximately) doubles every 20 years. Our cities, and the electrical demands of our state, have been growing right at this pace which means that we will have to find some good solutions to doubling our current 60,000 megawatts of capacity (operating margins) in the ERCOT Grid over the next twenty years if we want to continue the healthy economic growth this state has seen in the past 40 or 50 years.

It will only be through technology like IGCC and projects like FutureGen (and all of the other technological improvements for electrical generation

6

#6

Written Comments

that are on the horizon) that we can be successful in maintaining our current standard of living in this state, and probably the nation, as well.

These are several advanced technologies for electrical generation: IGCC systems, new technology nuclear reactors, nanotech solar panels and three megawatt towers for wind power systems. All of these technologies have yet to be implemented to any degree. The risk-reward or guaranteed financial success has not been proven up quite yet. The private sector will have to make huge financial investments to build electrical generating systems on the scale that these devices require for their successful and profitable implementation.

Other areas of Research for DOE to further IGCC

The last and related issue that I would like to raise is the need for material research in all aspects of energy development. One of these technologies is nanotechnology. This is a relatively new field that has great promise as a solution to material problems.

Areas that I would like to see the DOE investigate are solutions to the vast amounts of oxygen required for the coal combustion process in IGCC systems. It takes about 20% of plant generated power to produce the oxygen required to operate an IGCC plant. (Based on the last information I have been able to obtain.) Real savings in the cost of the generation of electrical power with IGCC can be made with breakthroughs in the oxygen plant economics. As I understand it, great promise is being touted by researchers in desalinization of brackish (even sea water) water using this new "nano" capability. Perhaps it wouldn't be too much further from this same type of a solution to take the next step and separate hydrogen from the oxygen in water with a "nano" solution to generate O2 for a lot less than the 20% of plant power estimates that I have read about.

Another area of energy requirements for an IGCC plant with CO2 sequestration is the 5% of power required to separate out the CO2. I am sure that with the research being done in all of the major Texas Universities in this new field of Nanotechnology, this could be another fertile ground for future investment as part of the FutureGen project.

Again, the "miracles" of nanotechnology may have an application in IGCC systems with some <u>directed (and funded)</u> research for coal gasification systems. This research could certainly eliminate the "impact" of depleting further our natural gas supplies.

1

#7

#6

#8

NOVEMBER 2007

Written Comments

In summary, here is a list of my major points:

- FutureGen is a perfect research tool for the West Texas location and will meet the "Societal and Economic Impacts" requirements of the NEPA Act with the following contributions:
 - a. Leaders in this region and the general population are energy "aware" and would welcome such a facility and the economic contribution it will bring.
 - b. IGCC is a chemical process and not a conventional coal operation, it requires a workforce with chemical plant experience to operate, and not pulverized coal experience. The Permian Basin has that capability and experience in its workforce from years of operating Chemical and Gas processing facilities.
 - c. Environmentally, it is an excellent location for such a facility with a history and acceptance by the population of the importance of energy production.
 - d. Western Coal is easily available to this location at reasonable costs from existing rail lines.
 - e. CO2 sequestration is a proven technology in the geology of the producing strata of the Permian Basin and provides real measurable pay offs in energy production.
 - f. Since IGCC plants are chemical plants, they work best when running at a full load capacity, and not when they are trying to follow the load. The electrical grid in this area can accommodate this base load easily of 275 megawatts.
 - g. The Texas grid can not only certainly utilize the base load power that such an IGCC system can provide, it needs much more than the FutureGen project is currently sized for. Hopefully with the CO2 question answered and the remaining unknowns about IGCC resolved at the conclusion of this project, this geographical area could become the location for many needed electrical generation facilities.
 - h. The success of the sequestration aspect of the IGCC project is assured with the demonstrated CO2 injection wells in the Permian Basin.

8

Written Comments

Selecting this site for the FutureGen Project meets the "quality of the human environment" considerations of the NEPA Act.

A "win – win" for DOE and its research goals for promoting National Energy independence through new coal technology

A "win – win" for the Permian Basin economy with its trained workforce and positive attitudes about energy developments

A "win – win" in assisting Texas with its current and future needs in electrical power

And lastly,

A "win – win" for our national needs for assistance with energy independence through more domestic crude production

I do appreciate your time and patience to review my positions on these subjects. I hope some of them strike a cord with the appropriate decision makers.

Scott LaGrone

Scott@LaGrone.net 512 401-9601 11558 Spicewood Pkwy., Unit 6 Austin, TX 78750

NOVEMBER 2007 13-368

#9

O3. Clean Coal Technology Council (LaGrone, Scott)

Public Hearing Oral Comment (see full transcript in Appendix K)

```
22
                   MR. SCOTT LaGRONE: My name is Scott
23
     LaGrone, and I have to say I was raised in the Permian
24
     Basin. I went through high school at Odessa High
25
     School. I spent the last 50 years in Austin, Texas.
0025
 1
     But I wanted to take this opportunity to talk about the
 2
     FutureGen proposal from my perspective. I was not aware
 3
     of some of the information I heard tonight. I will make
 4
     a comment on that in a moment.
 5
                   I'm currently a member of -- Chairman
 6
     Williams is chairman of our Clean Coal Technology
 7
     Council. I was appointed by Governor Rick Perry in
 8
     2004. I have served six years on the Lower Colorado
     River Authority Board of Directors and involved with
 9
10
     3,000 megawatts of power generation during that time
11
    period, as well as coal generation. I do appreciate the
12
     chairman's efforts to promote the FutureGen proposal for
13
     the State of Texas.
14
                   I can't tell you how important it is that
15
     with find some alternative fuels besides natural gas for
16
     our state to use in the generation of electricity, and
17
     certainly, FutureGen is a real hopeful research area. I
18
     spent 35 years in the research area of energy
19
     environment, and so I started with some of the work in
20
     the (inaudible) process which then became the Texaco
     process, which is the now the GE process, which is
21
22
     what's now called integrated gasification combined
23
     cycle.
24
                   The NEPA process, which you heard so much
25
     about, requires not only the classical biological and
0026
1
     physical examination, but it also requires examination
 2
     of the human impacts on the population on the economy.
 3
     And I think that these gentlemen are more than qualified
 4
    to have looked into the biological and physics of the
 5
     emissions, et cetera. But what I would like to comment
 6
     on very quickly is the human and societal considerations
 7
     for the Permian Basin. My belief is that the local and
 8
     national economic factors are very important in this
 9
     specific EIS, because of the nature of what it can
10
     achieve for our nation and for our state.
11
                   In summary, and you should know, I
12
     submitted a 10-page document that has more than you ever
13
     want to know about each of these points, so I will just
14
     give you the summary points and stick within my five
15
    minutes. I believe FutureGen is a perfect research tool
     for the West Texas location and will meet the societal
16
17
     and economic impact requirements of the NEPA act. I
18
    believe that this is because leaders in this region and
19
    the general population are energy aware and would
20
     welcome such a facility and the economic contribution it
21
     will bring.
```

25

O3. Clean Coal Technology Council (LaGrone, Scott)

```
22
                      The IGCC process is a chemical process.
   23
        It's not a conventional coal operation. It requires the
   24
        work force with the chemical plant experience where you
   25
        need chemical plant experience to operate it, not
   0027
       (inaudible) coal experience. We're veterans in the
   1
    2
       Permian Basin where we have years and years of
    3
        experience in personnel in operating the chemical and
    4
       natural gas facilities. I think that is a very
        important point when you start evaluating this location
    5
    6
        against other locations in the country.
    7
                      From my perspective, at least, having been
    8
       raised here, environmentally, it is an excellent
   9
       location for such a facility with a history and
   10
        acceptance by the population of the importance of energy
   11
       production for our nation.
   12
                     Another valuable point is rail by coal,
   13
        especially western coal, is easily available and at a
   14
       reasonable cost to this location. I understand you are
   15
        going to use other coals as well in this research
   16
       facility, but certainly, western coal is -- a line runs
   17
        just north of here and provides all Central Texas coal
   18
       plants with their western coal.
  19
                      I heard the part about the deep saline
   20
       injection, and I've just got to add, I sure hope one of
   21
       the slip streams of the CO2 off of this facility is used
   22
       to produce more oil for this nation. If there ever was
#9|23
        a case where it's needed, we are currently importing it
   24
       from the Four Corners area up in Farmington, New Mexico,
   2.5
       via pipeline. And what better way than to take more
   0028
        than just a slip stream of this million tons a year, but
   1
    2
        let's inject it into our water-flooded oil fields and
    3
       produce more oil for our nation.
    4
                     Since IGCC plants are chemical plants,
    5
       they work best when running at full load capacity or at
    6
       least constant load, not when they try to fall the load
    7
       like natural gas plants do. The electric we get in this
    8
        area can more than accommodate the 275 megawatts this
   9
       plant is going to be, so there is no question about
   10
       operational feasibility of the plant. I'm sure all of
   11
       this is well understood by the scientists and
   12
       technologists who have been involved in this but I came
   13
       into this kind of late, I must admit.
   14
                     The Texas grid not only wants
   15
        275 megawatts, we have a need for 20 or 30,000 megawatts
   16
        of power in the next 20 years in this state and we are
   17
        desperate. And so this technology needs to move as fast
   18
        as it can so that we can get some real-sized plants,
   19
        1,000 megawatts as opposed to 275 megawatts, and get
   20
        them under way and sequester the CO2 at the same time.
   21
                      I guess in summary, I just have to say
   22
       that I believe this project here in the Permian Basin is
   23
        a win-win for DOE and its research goals, promoting
   24
        national energy independence through new coal
```

November *2007* 13-370

technology. I believe it's a win-win for the Permian

```
0029
   1
       Basin economy with its trained work force and positive
       attitude about energy development. I think it's a
       win-win in helping Texas reach its current and future
       needs for electrical power, because we really are in
       need in the next ten years, and I think if we will take
   5
#9 6
       this slip stream of CO2 and put it down in the ground, I
   7
       think it's a win-win in energy independence for more
   8
       domestic crude production.
   9
                     And again, thank you very much for your
       time and patience. I hope I stuck with my five minutes,
  10
       and I will be happy to answer any questions, if it's
  11
  12
       appropriate.
```

Response to Comment #1:

While DOE has addressed the local economic impacts of the proposed project, DOE has not explicitly quantified the national economic impacts of this project for either this particular project individually or for the future employment of a fleet of FutureGen progeny power plants. DOE does not believe that it can assess the future national economic impacts to a degree of accuracy that would justify the effort. With this project, DOE aims to foster a fleet of power plants that can efficiently capture and sequester CO₂ with no more than a 10 percent increase in the cost of electricity, on average, resulting from the CO₂ capture and sequestration. Assuming this goal is reached. DOE envisions a wide variety of potential benefits, including especially those from averted global warming or other (economic and environmental) impacts that may occur with rising CO₂ concentrations in the atmosphere. As with national economic impacts, DOE has not specifically quantified the national energy considerations in this EIS. As reported in Section 1.3, this project was conceived based on the recommendations in the National Energy Policy, issued in May 2001 (NEP, 2001). The project is also a national response to the widely perceived need to reduce significantly the emissions of greenhouse gases from the use of fossil fuels.

Response to Comment #2:

Comment noted and will be included in the Administrative Record of the EIS.

Response to Comment #3:

Comment noted and will be included in the Administrative Record of the EIS.

Response to Comment #4:

Comment noted and will be included in the Administrative Record of the EIS.

Response to Comment #5:

Comment noted and will be included in the Administrative Record of the EIS.

Response to Comment #6:

Comment noted and will be included in the Administrative Record of the EIS.

Response to Comment #7:

This research is not currently planned for FutureGen but may be considered in the future; therefore, no changes are required to the EIS.

Response to Comment #8:

The "energy penalty" for carbon dioxide capture and sequestration as well as oxygen supply may be high, particularly with the use of the readily available commercial technologies that exist today. However, one of the goals of FutureGen is to help foster new technologies that promote energy efficiency, for example, through the minimization of energy penalties associated with the various components of power plants. Therefore, there are no changes required to the EIS.

Response to Comment #9: Comment noted and will be included in the Administrative Record of the EIS.

#1

O4. Edwards, Kirk FutureGen Project

Environmental Impact Statement for Implementation of the FutureGen Project U.S. Department of Energy, National Energy Technology Laboratory

PUBLIC HEARING COMMENT CARD

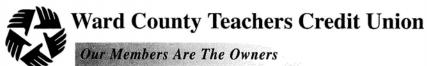
TN AN ARGA THAT IS TOTALLY RECEPTIVE TO THE PROJECT, The PERMIRA BASIN UNDERSTANDS ENERGY IN ALL FORMS AND PROVIDES: A PERFECT ENVIRONMENT WITH KNOWLEDGEABLE WORKERS AND COMMUNITY	ODESSA
BASIN UNDERSTANDS ENERGY IN ALL FORMS AND PROUDSS. A PERFECT ENVIRONMENT WITH KNOWLEDGEABLE WORKERS AND COMMUNITY EXPENTISE. BEING ABLE 70 USE 100% OF THE CO2 AFTER GYEARS IS ANOTHER ADDED BONUS, WE APPRECIATE YOU LETTING ODESSA SHOW NOW PROUD WE ARE TO HAVE YOU HERE, WE NORE WE CAN SHOW YOU WHAT A GREAT HOME WE WOULD BE FOR YOUR FIRST SITE. I MOULD LIKE TO RECEIVE A COPY OF THE FINAL FUTUREGENEIS - HARD COPY & CD/SUMMARY NAME KIRK EDWARDS ORGANIZATION SELF ADDRESS 5030 E, UNIVERSITY D-101 CITY ODESSA STATE TO ZIP 79762	PLEASE PRINT CLEARLY. IF MAILED, PLEASE HAVE THIS CARD POST-MARKED ON OR BEFORE JULY 16, 2007.
TO AN ANGA THAT IS TOTALLY RECEPTIVE TO THE PROJECT, The PERMIRN BASIN UNDERSTANDS ENERGY IN ALL FORMS AND PROVIDES! A PERFECT ENVIRONMENT WITH KNOWLEDGEABLE WORKERS AND COMMUNITY EXPENTISE. BEING ABLE TO USE 100% OF THE CO2 AFTER GYEARS IS ANOTHER ADDED BONUS, WE APPRECIATE YOU LETTING DASSA SHOW NOW PROUD WE ARE TO HAVE YOU HERE, WE NORE WE CAN SHOW YOU WHAT A GREAT HOME WE WOULD BE FOR YOUR FIRST SITE. I WOULD LIKE TO RECEIVE A COPY OF THE FINAL FUTUREGENEIS - HARDCOPY & CD/SUMMARY NAME KIRK EDWARDS ORGANIZATION SELF	I believe our NATION deserves to have the Future gen PLANT BUILT
BASIN UNDERSTANDS ENERGY IN ALL FORMS AND PROUDS. A PERFECT ENVIRONMENT WITH KNOWLEDGEABLE WORKERS AND COMMUNITY EXPENTISE. BEING ABLE 70 USE 100% OF THE CO2 AFTER GYERKS IS ANOTHER ADDED BONUS, WE APPRECIATE YOU LETTING ODESSA SHOW NOW PROUD WE ARE TO HAVE YOU HERE, WE NORE WE CAN SHOW YOU WHAT A GREAT HOME WE WOULD BE FOR YOUR FIRST SITE. I MOULD LIKE TO RECEIVE A COPY OF THE FINAL FUTUREGEN EIS I HARD COPY & CD/SUMMARY NAME KIRK EDWARDS ORGANIZATION SELF ADDRESS 5030 E, UNIVERSITY D-101 CITY ODESSA STATE TO ZIP 79762	
EXPENTISS. BEING ABLE 70 USE 100% OF THE CO2 AFTER GYERNS IS ANDTHER ADED BOWUS, WE APPRELIETE YOU LETTING ODGSSA SHOW NOW PROUD WE ARE TO HAVE YOU HERE, WE HOPE WE CAN SHOW YOU WHAT A GREAT HOME WE WOULD BE FOR YOUR FIRST SITE. I WOULD LIKE TO RECEIVE A COPY OF THE FINAL FUTUREGENES IN HARD COPY & CD / SUMMARY NAME KIRK EDWARDS ORGANIZATION SELF ADDRESS 5030 E, UNIVERSITY D-101 CITY ODESSA STATE TO ZIP 79762	
IS ANOTHER ADDED BONUS, WE APPRELIETE YOU LETTING ODESSA SHOW NOW PROUD WE ARE TO HAVE YOU HERE, WE HOPE WE CAN SHOW YOU WHAT A GREAT HOME WE WOULD BE FOR YOUR FIRST SITE. INVOULDLIKE TO RECEIVE A COPY OF THE FINAL FUTUREGENEIS HARD COPY & CD / SUMMARY NAME KIRK EDWANDS ORGANIZATION SELF ADDRESS 5030 E, UNIVERSITY D-10/ CITY ODESSA STATE / ZIP 79762	PERFECT ENVIRONMENT WITH KNOWLEDGEABLE WORKERS AND COMMUNITY
IS ANOTHER ADDED BENUS, WE APPRELIETE YOU LETTING ODESSA SHOW NOW PROUD WE ARE TO HAVE YOU HERE, WE HOPE WE CAN SHOW YOU WHAT A GREAT HOME WE WOULD BE FOR YOUR FIRST SITE. INVOULD LIKE TO RECEIVE A COPY OF THE FINAL FUTUREGENEIS HARD COPY & CD / SUMMARY NAME KIRK EDWANDS ORGANIZATION SELF ADDRESS 5030 E, UNIVERSITY D-101 CITY ODESSA STATE / ZIP 79762	EXPENTISE. BEING ABLE 70 USE 100% OF THE CO2 AFTER GYEARS
SHOW NOW PROUD WEARE TO HAVE YOU HERE, WE NORE WE CAN SHOW YOU WHAT A GREAT HOME WE WOULD BE FOR YOUR FIRST SITE. I WOULD LIKE TO RECEIVE A COPY OF THE FINAL FUTUREGENEIS D HARD COPY & CD/SUMMARY NAME KIRK EDWANDS ORGANIZATION SELF ADDRESS 5030 E, UNIVERSITY D-101 CITY ODESSA STATE TO ZIP 79762	
SHOW YOU WHAT A GREAT HOME WE WOULD BE FOR YOUR FIRST SITE. IWOULD LIKE TO RECEIVE A COPY OF THE FINAL FUTUREGEN EIS D HARD COPY & CD/SUMMARY NAME KIRK EDWANDS ORGANIZATION SELF ADDRESS 5030 E, UNIVERSITY D-101 CITY ODESSA STATE / ZIP 79762	
IWOULD LIKE TO RECEIVE A COPY OF THE FINAL FUTUREGENEIS IN HARD COPY DE CD/SUMMARY NAME KIRK EDWANDS ORGANIZATION SELF ADDRESS 5030 E, UNIVERSITY D-101 CITY ODESSA STATE 7 ZIP 79762	
NAME KIRK EDWARDS ORGANIZATION SELF ADDRESS 5030 E, UNIVERSITY D-101 CITY ODESSA STATE / ZIP 79762	
NAME KIRK EDWARDS ORGANIZATION SELF ADDRESS 5030 E, UNIVERSITY D-101 CITY ODESSA STATE 7 ZIP 79762	THANKS
NAME KIRK EDWARDS ORGANIZATION SELF ADDRESS 5030 E. UNIVERSITY D-101 CITY ODESSA STATE 7 ZIP 79762	
ADDRESS 5030 E, UNIVENSITY D-10/ CITY ODESSA STATE / ZIP 79762	
ADDRESS 5030 E, UNIVENSITY D-10/ CITY ODESSA STATE / ZIP 79762	NAME KIRK EDWARDS ORGANIZATION SELF
	,

O4. Edwards, Kirk

Response to Comment #1:

Comment noted and will be included in the Administrative Record of the EIS.

O5. Ward County Teachers Credit Union (Rankin, Kay)



301 South Main - Monahans, TX 79756 (432) 943-3445 phone ~ (432) 943-9208 fax www.wctcu.net // creditunion@wctcu.net

April 23, 2007

Mark L McKoy NEPA Document Manager for the Future Gen Project National Energy Technology Laboratory US Department of Energy PO Box 880 Morgantown, W. VA 26507-0880

Future Gen Project Leaders;

As a resident of the Permian Basin I was very excited to learn more about what the Future Gen project could bring to our area economies and to the future of energy in our nation and world!

Any of the four selected areas will have the ability to assure you of a workforce, but to us, experience handling carbon dioxide safely is a vital part of our safety and everyday lives ALREADY!

Local AREA support is what you will find in Penwell, TX and the entire Permian Basin. Along with the natural and human resources you will need for this important project for our nation's future!

I wanted to take the opportunity to again express my support for the Future Gen Project in West Texas. Best of luck in narrowing your site, I hope that anytime you are visiting the Permian Basin you take the opportunity to visit within the area communities and see first hand the support and inter-structure we are so proud of.

Sincerely;

#1

Kay Rankin President WCTCU

O5. Ward County Teachers Credit Union (Rankin, Kay)

Response to Comment #1: Comment noted and will be included in the Administrative Record of the EIS.

O6. University of Texas of the Permian Basin (Watts, David)

FutureGen Project

Environmental Impact Statement for Implementation of the FutureGen Project U.S. Department of Energy, National Energy Technology Laboratory

PUBLIC HEARING COMMENT CARD

PLEASE PRINT CLEARLY. IF MAILED, PLEASE HAVE THIS CARD POST-MARKED ON OR BEFORE JULY 16, 2007.

As President of the University of Texas of the Cerminan Robinson

Please, The June 10 State my university desire to work

with Funturation on a variety of ways. I Reduce to work

with funturation employees and between dependents.

In any service that Reclaration may desire at any stage

for the president and as an individual. I fully support Future for leaves

lectured was a fundamental of fully support Future for leaves

I WOULD LIKE TO RECEIVE A COPY OF THE FINAL FUTUREGEN EIS.

I HARD COPY CO/SUMMARY

NAME NAVID WATTS ORGANIZATION UNIVERSITY OF THE PERMYON RASING

ADDRESS 490 E. UNIVERSITY CITY OLOSSA STATE 1/219 79.76.2

E-MAIL ADDRESS

NOVEMBER *2007* 13-378

O6. University of Texas of the Permian Basin (Watts, David)

Response to Comment #1: Comment noted and will be included in the Administrative Record of the EIS.

#1

O7. Woltz, Jeff

FutureGen Project

Environmental Impact Statement for Implementation of the FutureGen Project U.S. Department of Energy, National Energy Technology Laboratory

PLEASE PRINT CLEARLY. IF MAILED, PLEASE HAVE THIS CARD POSTMARKED ON OR BEFORE JULY 16, 2007. As I have come to understand, the continue of the Congress the geological formation as the Colesca site branch codes. Firstly more, the Colesca site's location in the perman Basin offers the leaders in COngress of the colesca site's location in the perman Basin offers the leaders in COngress of the colesca site's location in the perman Basin offers the leaders in COngress of the colesca site's location in the perman Basin offers the leaders in COngress of the site's location in the permanent of the Colesca scan rank world. With this in mind, I have seen a site of the site of the site, with this in public says of the site, with this in public says of the site, with this in extends into several states and several states and growthy. I have seen a states and several states and several growthy. I would like to receive a copy of the final future general and window. ADDRESS CITY OFFICE STATE IN THE TOTAL STATE TO TOTAL S

The handwritten text as been transcribed as follows:

As I have come to understand, the containment of the CO_2 gas is the most important aspect of the FutureGen Project. No other site offers the geological formation as the Odessa site location does. Furthermore, the Odessa site's location in the Permian Basin offers the leaders in CO_2 injection knowledge throughout the world. With this in mind, I cannot see how any of the other sites can rank ahead of the Odessa location. There is also easy access to Mexico for international partners and an international airport within 25 miles of the site. With this in mind, I hope you will take note of the public support in the area which extends in to several states and surrounding country.

O7. Woltz, Jeff

Response to Comment #1:

Comment noted and will be included in the Administrative Record of the EIS.

O8. Gore, Jesse W.

Jesse W. Gore 3521 Clearmont Ave. Odessa, Texas 79762 432-367-6941

Mr. Mark L. McKoy National Energy Technology Laboratory P.O Box 880, MS No3 Morgan Town, West Virginia 26507-0880

RE: Concerning the proposed site selection of the Future Gen project to be located at Penwell Texas.

Dear Mr. McKoy,

Please allow me the expressed privilege to place my full and unwavering support for the most judicious location among the four final sites. As a native Odessan with a multitude of years and contacts in the multi-faceted energy businesses in the Permian Basin, I can speak with authority, for the unbridled enthusiasm that has engulfed our area with the prospect of acquiring the Future Gen project. I know of no other area that has dedicated the overwhelming majority of it's talemed peoples and resources to the energy businesses of yesterday, today, and to the future of America. Please select Penwell and the Permian Basin as your site of choice that will propel this great project of a near-zero emissions coal-fired power generating plant to its successful conclusion.

With gratitude, I am

Jesse W. Gore

Respectfully,

November 2007

#1

13-382

O8. Gore, Jesse W.

Response to Comment #1:

Comment noted and will be included in the Administrative Record of the EIS.

ROYCE BODIFORD

Councilmember District 3

June 26, 2007

Re: FutureGen Site Proposal-Odessa, Texas

Mr. Mark L. McKoy NEPA Document Manager for the FutureGen Project National Energy Technology Laboratory U.S. Department of Energy P.O. Box 880 Morgantown, WV 26507-0880

Dear Mr. McKoy:

Following your visit this month to the Odessa site, I am writing to express our ongoing support for the FutureGen Project. We are confident that Odessa is the optimal host site for this innovative project and have committed the resources, with plans to commit more if named the final site, needed to ensure that FutureGen is a success.

As I expressed to you during your teams visit here, citizens throughout Odessa and the Permian Basin offer FutureGen wholehearted support. That translates into great community acceptance.

Texas and the Permian Basin is the center of the global energy industry. The technical expertise, skilled workforce and community support we offer are unparalleled. We are proud to be a finalist for this crucial demonstration project and we are eager to collaborate with all those involved in the FutureGen Initiative.

Sincerely.

Royce Bodiford, Mayor Pro Tem

City of Odessa, Texas

cc: Michael J. Mudd

Chief Executive Officer

FutureGen Alliance

International Square

1875 I Street, NW, 5th Floor Washington, D.C. 20006

P. O. BOX 4398

ODESSA, TEXAS 79760-4398

(432) 335-3276

FAX (432) 335-4160

#1

O9. Odessa Council Member, District 3 (Bodiford, Royce)

Response to Comment #1: Comment noted and will be included in the Administrative Record of the EIS.

O10. Boswell, John FutureGen Project

Environmental Impact Statement for Implementation of the FutureGen Project U.S. Department of Energy, National Energy Technology Laboratory

PUBLIC HEARING COMMENT CARD

	ODESSA	
	PLEASE PRINT CLEARLY. IF MAILED, PLEASE HAVE THIS CARD POST-MARKED ON OR BEFORE JULY 16, 2007.	
	NOW THAT THE D.O.E. HAS TRAVOSOD TO ALL FOURSTES,	
	THE D.O.C. HAR (MINOSON) IS ALL FOURSHES,	
	I HOPE YOU ALL UNDERSTAND RETTAN THE BACK THAT	
	THE ODESSA SITE PRODUCT AS FIRE AS ACCESSABILITY.	
#1		
	THIS ALONE SHOULD BE A MAJOR FACTOR IN COLORER.	
	, 0	
	THANK YOU FOR COMING!	
I	THEN YOU FOR COMING!	
	WOULD LIKE TO RECEIVE A COPY OF THE FINAL FUTUREGEN EIS HARD COPY CD / SUMMARY	
	ONDANIZATION ACTION	
	ADDRESS 2600 COUNTRY COURS CITY MIDONO STATE X ZIP 78701	
	E-MAIL ADDRESS TROBOSWOZE WAY HOO. COM	
	1	

25

negative thing.

O10. Boswell, John

Public Hearing Oral Comment (see full transcript in Appendix K)

```
14
                     MR. BOSWELL: Darrell McDonald Realtors
  15
       from Midland. Thank you. I should have looked at the
  16
       names of the people before me before I signed up on the
  17
       list following Michael Williams and everybody. Just
  18
       speaking as a citizen of Midland is what I wanted to do.
       I did not know there was a public meeting from 4 to 6 or
  19
  20
       I would have been here earlier. But I did want to
  21
       comment that I have, in my world of real estate, been
  22
       talking to people around Midland, and as much as we
  23
       might have a rivalry on football, Midland is totally
  24
       behind FutureGen coming to West Texas. And looking at
  25
       the sites that the DOE has chosen, it just makes
  0035
   1
       complete and total sense to come here and it's easy to
   2
       be partial. We live here, we want the business, et
       cetera. But when you have an international airport,
   3
       when you have La Entrada coming in, we have existing
   5
       lines of communications with Mexico and China, as
       Midland and Odessa have sister cities in these
#2
       countries, there is so much going on here.
   8
                     We've been building up just for our own
   9
       sake, let alone for the fact that we would like to have
  10
       FutureGen come here, but Midland and Odessa both cities
  11
       are on an upsurge, the likes of which neither has seen
  12
       for many years. And we're used to booms and busts. The
  13
       oil business has seen it all over and again. But now
  14
       more than ever, Midland and Odessa are both prepared
  15
       beyond belief.
  16
                     We have people moving here from across the
  17
       nation on a daily basis. I manage 200 rental units and
  18
       I get calls and e-mails every day of people looking for
  19
       a place to come to work for every occupation you can
  20
       think of, not just coming here to work for the oil
       industry, and people transferring here from Dallas,
  21
  22
       which is (inaudible), but it's like you're coming here
  23
       from Dallas? Colorado, Utah, Chicago, everywhere. I
  24
       have not heard one negative thing. I can't think of one
```

O10. Boswell, John

```
0036
   1
                     Midland-Odessa is all about energy. We
       have wind turbine farms in Big Spring and McCamey. We
       have the nuclear plant going in up at Andrews. We have
       this. We have oil and gas. You know, Stephanie
   5
       Sparkman has been talking about how Permian Basin is the
   6
       Energy Basin. And that's the absolute truth.
   7
                     We are about as international as a little
   8
       town can get and people are going to want to come to
       FutureGen from all over the world to see it, be a part
   9
       of it, bring it to their country. And how are they
  10
  11
       going to be able to do that from some of the other
#2
  12
       locations? How are they going to be able to reach them?
  13
       Where are they going to stay? Where are they going to
  14
       go eat?
  15
                     Some of the other cities are pretty small.
  16
       Jewett is around larger cities and larger facilities,
  17
       but Eastern Texas, in my opinion, is becoming highly
  18
       congested. And that's why they're wanting to do a
  19
       trans-Texas corridor and do this massive eight-lane
  20
       freeway going north and south. And they're overdoing
  21
       what they need to do, in my opinion, whereas here in
  22
       Midland-Odessa, you've got the interstate, pow, you're
  23
       right on the site. You've got airports ten minutes
  24
       away. It's so easy here.
  25
                     And just speaking as a public person from
  0037
   1
       the City of Midland, I've had some tough acts to follow
   2
       here tonight, but Midland has your full support and you
   3
       know, I'm anxious to see how this all works about and
       would like to see it come here. So that's all I was
       going to say.
```

O10. Boswell, John

Public Hearing Oral Comment (see full transcript in Appendix K)

```
23
                     MR. BOSWELL: I'm John Boswell. I did
  24
       think of one other thing that I wanted to comment. I
  25
       may have touched on this, but I want to hit it again.
  0043
       It's a real big thing for West Texas to hear something
   1
       big coming and then it not happen. We've had, you know,
       various companies rumored to come to Midland, you know,
   3
   4
       oil companies and whatnot, doesn't happen. Walt Disney
   5
       was going to have a Disney World here. Of course, that
   6
       didn't happen. We had a Disney store for a little
   7
       while.
   8
                     You know, Midland and Odessa have heard
   9
       the whole gambit of things coming here, yes, no, maybe
       so. This room is not nearly as full as it ought to be
  10
       with the people who are in support of this. And they
  11
  12
       are skeptical, and with good reason. But they're all in
  13
       favor of it, and I quarantee if this site was chosen,
  14
       the Odessa site were chosen, you'd see support coming
       out of the woodwork. You would see people who have left
  15
       Texas for jobs coming back to Texas just to, you know,
  16
#3
  17
       be a part of it, because it's going -- the synergy that
  18
       this is going to create, this is a one-time plant.
  19
                     We're going to get it off the ground.
  20
       are going to learn a lot from it. But the growth
  21
       potential from all of this, you know, the university is
  22
       going to grow from this. Andrews, the surrounding
  23
       communities there, the airport, the rail system, that's
  24
       going to create La Entrada's real system going north to
  25
       Denver and Colorado. The ramifications of it are
  0044
   1
       monumental.
   2
                     And I have seen the big picture and I have
   3
       tried to communicate it to a lot of people and they're
       all like yeah, that's all good and great, go get it,
   5
       John. And you know, I'm the one who's beating the drum
       and I'm doing the best I can. But I've been to Austin.
   6
   7
       I've met, you know, Mr. Seliger and many others and you
       know, we can only do so much. But you definitely have
   8
       the support of Midland, and I just wanted to reiterate
   9
  10
       that one time.
```

	O10. Boswell, John
Response to Comment #1:	Comment noted and will be included in the Administrative Record of the EIS.
Response to Comment #2:	Comment noted and will be included in the Administrative Record of the EIS.
Response to Comment #3:	Comment noted and will be included in the Administrative Record of the EIS.

NOVEMBER 2007 13-390

#1

O11. McCulloch, Michael J.

Tuesday, June 12, 2007 10:01 AM

Michael J. McCulloch 4323327389

p.02

MICHAEL J. McCULLOCH, D.V.M.
601 N. Grandview
Odessa, Texas 79761
Phone: 432-580-5624
Fax: 432-332-7389
E-Mail: permiansea@cableone.net
June 6, 2007

Mark L. McKoy NEPA Document Manager National Energy Technology Laboratory P.O. Box 880 Morgantown, WV 26507

Dear Mr. McKoy:

As an advocate for the restoration of the Pecos River Watershed, I have limited knowledge of the FutureGen Project. My initial thoughts are that it will have very little negative impact on wildlife, water, or the land at the proposed Penwell site. Theoretically I can envision a major positive impact if desalination is incorporated into the process.

As you may or may not know, our area was part of the ancient Permian Sea, thus the name Permian Basin. When the sea receded it left massive salt formations, consequently we have a large amount of ground and surface water that has a high salinity due to the dissolution of gypsum, halite, and epsomite. Another source of salt water is from oil field activity that has to be disposed of, usually in deep wells.

If a desalination project could be incorporated into the FutureGen Project, then it could eliminate the use of fresh water sources for human consumption and serve a multitude of purposes in the Pecos River Watershed. For brevity sake, I will not list those purposes, but I will be glad to furnish them to you on request. The technology and human resources to accomplish a desalination project is readily available in Texas and New Mexico

In summary, I envision the by-products of the FutureGen project as ash, CO2, sulfur, and most importantly to the Pecos River Watershed additional water with improved quality.

Sincerely,

Michael J. McCulloch D.V.M.

06/12/2007 11:02AM

O11. McCulloch, Michael J.

Response to Comment #1:

DOE oversees numerous projects that are investigating and supporting a wide variety of power plant technologies. Desalination of brine for the purpose of supplying fresh water to the nearby communities has not yet been planned or considered for this project. Project planners and those who would conduct demonstration projects at the FutureGen facility in the future could consider one or more methods of desalinating brines for the purpose of creating a public supply of fresh water. This type of project could be considered after the plant becomes operational during the time period when various R&D projects would be conducted. R&D projects have not yet been identified for this time period.

O12. Complex Community Federal Credit Union (Jones, Carolyn)



4900 East 52nd Street Odessa, Texas 79762

2201 SOUTH GRANDVIEW ODESSA, TEXAS 79766

200 Wal-Mart Court Space A Odessa, Texas 79763

1117 SOUTH STOCKTON MONAHANS, TEXAS 79756

432-550-9126 FAX: 432-550-9128 TOLL FREE: 800-375-2168 WEB: www.comefcu.com April 23, 2007

Mr. Mark L. McKoy NEPA Document Manager for the FutureGen Project National Energy Technology Laboratory U.S. Department of Energy P.O. Box 880 Morgantown, WV 26507-0880

Re: FutureGen Site Proposal / Odessa, Texas

Dear Mr. McKoy:

I am writing today to express again our support for the FutureGen project. We are confident that Odessa is the perfect host community for this vital DOE research project. I can assure you that the 250,000 residents of the Permian Basin region look forward to hosting FutureGen.

We have committed all necessary resources to make the project a success, and we will continue to provide anything you need in the future.

Texas is the epicenter of the global energy industry, and the technical expertise, skilled workforce and community support we offer are unparalleled. We are eager to collaborate with all those involved in the FutureGen Initiative.

Sincerely,

Cc: Michael J. Mudd Chief Executive Officer FutureGen Alliance International Square 1875 I Street, NW 5th Floor Washington, DC 20006

#1

O12. Complex Community Federal Credit Union (Jones, Carolyn)

Response to Comment #1:

Comment noted and will be included in the Administrative Record of the EIS.

O13. Complex Community Federal Credit Union (Montoya, Grace)



4900 EAST 52ND STREET ODESSA, TEXAS 79762

2201 SOUTH GRANDVIEW ODESSA, TEXAS 79766

200 Wal-Mart Court Space A Odessa, Texas 79763

1117 SOUTH STOCKTON MONAHANS, TEXAS 79756

432-550-9126 FAX: 432-550-9128 TOLL FREE: 800-375-2168 WEB: www.comefcu.com April 23, 2007

Mr. Mark L. McKoy NEPA Document Manager for the FutureGen Project National Energy Technology Laboratory U.S. Department of Energy P.O. Box 880 Morgantown, WV 26507-0880

Re: FutureGen Site Proposal / Odessa, Texas

Dear Mr. McKoy:

I am writing today to express again our support for the FutureGen project. We are confident that Odessa is the perfect host community for this vital DOE research project. I can assure you that the 250,000 residents of the Permian Basin region look forward to hosting FutureGen.

We have committed all necessary resources to make the project a success, and we will continue to provide anything you need in the future.

Texas is the epicenter of the global energy industry, and the technical expertise, skilled workforce and community support we offer are unparalleled. We are eager to collaborate with all those involved in the FutureGen Initiative.

Sincerely,

Cc: Michael J. Mudd Chief Executive Officer FutureGen Alliance International Square 1875 I Street, NW 5th Floor

Washington, DC 20006

#1

O13. Complex Community Federal Credit Union (Montoya, Grace)

Response to Comment #1:

Comment noted and will be included in the Administrative Record of the EIS.



4900 EAST 52ND STREET ODESSA, TEXAS 79762

2201 SOUTH GRANDVIEW ODESSA, TEXAS 79766

200 WAL-MART COURT SPACE A ODESSA, TEXAS 79763

1117 SOUTH STOCKTON MONAHANS, TEXAS 79756

432-550-9126 FAX: 432-550-9128 TOLL FREE: 800-375-2168 WeB: www.comcfcu.com April 23, 2007

Mr. Mark L. McKoy NEPA Document Manager for the FutureGen Project National Energy Technology Laboratory U.S. Department of Energy P.O. Box 880 Morgantown, WV 26507-0880

Re: FutureGen Site Proposal / Odessa, Texas

Dear Mr. McKoy:

I am writing today to express again our support for the FutureGen project. We are confident that Odessa is the perfect host community for this vital DOE research project. I can assure you that the 250,000 residents of the Permian Basin region look forward to hosting FutureGen.

We have committed all necessary resources to make the project a success, and we will continue to provide anything you need in the future.

Texas is the epicenter of the global energy industry, and the technical expertise, skilled workforce and community support we offer are unparalleled. We are eager to collaborate with all those involved in the FutureGen Initiative.

Sincerely,

Cc: Michael J. Mudd Chief Executive Officer FutureGen Alliance International Square 1875 I Street, NW 5th Floor Washington, DC 20006

#1

NOVEMBER 2007

O14. Complex Community Federal Credit Union (Rook, Tom)

Response to Comment #1:

Comment noted and will be included in the Administrative Record of the EIS.

O15. Complex Community Federal Credit Union (Jimenz, Mayra)



4900 EAST 52ND STREET ODESSA, TEXAS 79762

2201 SOUTH GRANDVIEW ODESSA, TEXAS 79766

200 WAL-MART COURT SPACE A ODESSA, TEXAS 79763

1117 SOUTH STOCKTON MONAHANS, TEXAS 79756

432-550-9126 FAX: 432-550-9128 TOLL FREE: 800-375-2168 WEB: www.comefcu.com April 23, 2007

Mr. Mark L. McKoy NEPA Document Manager for the FutureGen Project National Energy Technology Laboratory U.S. Department of Energy P.O. Box 880 Morgantown, WV 26507-0880

Re: FutureGen Site Proposal / Odessa, Texas

Dear Mr. McKoy:

I am writing today to express again our support for the FutureGen project. We are confident that Odessa is the perfect host community for this vital DOE research project. I can assure you that the 250,000 residents of the Permian Basin region look forward to hosting FutureGen.

We have committed all necessary resources to make the project a success, and we will continue to provide anything you need in the future.

Texas is the epicenter of the global energy industry, and the technical expertise, skilled workforce and community support we offer are unparalleled. We are eager to collaborate with all those involved in the FutureGen Initiative.

Sincerely,

Cc: Michael J. Mudd Chief Executive Officer FutureGen Alliance International Square 1875 I Street, NW 5th Floor Washington, DC 20006

#1

O15. Complex Community Federal Credit Union (Jimenz, Mayra)

Response to Comment #1:

Comment noted and will be included in the Administrative Record of the EIS.

4900 EAST 52ND STREET ODESSA, TEXAS 79762

2201 SOUTH GRANDVIEW ODESSA, TEXAS 79766

200 WAL-MART COURT SPACE A ODESSA, TEXAS 79763

1117 SOUTH STOCKTON MONAHANS, TEXAS 79756

432-550-9126 FAX: 432-550-9128 TOLL FREE: 800-375-2168 WEB: www.comefcu.com April 23, 2007

Mr. Mark L. McKoy NEPA Document Manager for the FutureGen Project National Energy Technology Laboratory U.S. Department of Energy P.O. Box 880 Morgantown, WV 26507-0880

Re: FutureGen Site Proposal / Odessa, Texas

Dear Mr. McKoy:

I am writing today to express again our support for the FutureGen project. We are confident that Odessa is the perfect host community for this vital DOE research project. I can assure you that the 250,000 residents of the Permian Basin region look forward to hosting FutureGen.

We have committed all necessary resources to make the project a success, and we will continue to provide anything you need in the future.

Texas is the epicenter of the global energy industry, and the technical expertise, skilled workforce and community support we offer are unparalleled. We are eager to collaborate with all those involved in the FutureGen Initiative.

Sincerely,

Cc: Michael J. Mudd Chief Executive Officer FutureGen Alliance

International Square 1875 I Street, NW

5th Floor

Washington, DC 20006

#1

O16. Complex Community Federal Credit Union (Henry, Beth)

Response to Comment #1: Comment noted and will be included in the Administrative Record of the EIS.

O17. Till, Justin

April 23,2007

Justin Till P O Box 516 Monahans, Tx 79756

Re: FutureGen Site Proposal/ Odessa, Texas

Dear Mr. McKoy,

I am writing today to express again our support for the FutureGen project. We are confident that Odessa is the perfect host community for this vital DOE research project. I can assure you that the 250,000 residents of the Permian Basin region look forward to hosting FutureGen.

We have committed all necessary resources to make the project a success, and we will continue to provide anything you need in the future.

Texas is the epicenter of the global energy industry, and the technical expertise, skilled workforce and community support we offer are unparalleled. We are eager to collaborate with all those involved in the FutureGen Initiative.

Sincerely,

Justin Till

Cc: Michael J Mudd Chief Executive Officer FutureGen Alliance International Square 1875 I Street NW 5th Floor Washington, DC 20006

#1

O17. Till, Justin

Response to Comment #1:

Comment noted and will be included in the Administrative Record of the EIS.

O18. Till, Jarred

April 23,2007

Jarred Till P O Box 516 Monahans, Tx 79756

Re: FutureGen Site Proposal/ Odessa, Texas

Dear Mr. McKoy,

I am writing today to express again our support for the FutureGen project. We are confident that Odessa is the perfect host community for this vital DOE research project. I can assure you that the 250,000 residents of the Permian Basin region look forward to hosting FutureGen.

We have committed all necessary resources to make the project a success, and we will continue to provide anything you need in the future.

Texas is the epicenter of the global energy industry, and the technical expertise, skilled workforce and community support we offer are unparalleled. We are eager to collaborate with all those involved in the FutureGen Initiative.

Sincerely,

Jarred Till

Cc: Michael J Mudd Chief Executive Officer FutureGen Alliance International Square 1875 I Street NW 5th Floor Washington, DC 20006

O18. Till, Jarred

Response to Comment #1:

Comment noted and will be included in the Administrative Record of the EIS.

O19. Best Made Designs (DeFranco, Tino)

April 23,2007

Best Made Designs Tino DeFranco 1113 S. Betty APT# 122 Monahans, Texas 79756

Re: FutureGen Site Proposal/ Odessa, Texas

Dear Mr. McKoy,

I am writing today to express again our support for the FutureGen project. We are confident that Odessa is the perfect host community for this vital DOE research project. I can assure you that the 250,000 residents of the Permian Basin region look forward to hosting FutureGen.

We have committed all necessary resources to make the project a success, and we will continue to provide anything you need in the future.

Texas is the epicenter of the global energy industry, and the technical expertise, skilled workforce and community support we offer are unparalleled. We are eager to collaborate with all those involved in the FutureGen Initiative.

to Delans

Sincerely,

Tino DeFranco

Cc: Michael J Mudd Chief Executive Officer FutureGen Alliance International Square 1875 I Street NW 5th Floor Washington, DC 20006

O19. Best Made Designs (DeFranco, Tino)

Response to Comment #1:

Comment noted and will be included in the Administrative Record of the EIS.

O20. Best Made Designs (Brown, Gene)

April 23,2007

Best Made Designs Gene Brown 1300 South Leon Avenue Monahans, Texas 79756

Re: FutureGen Site Proposal/ Odessa, Texas

Dear Mr. McKoy,

I am writing today to express again our support for the FutureGen project. We are confident that Odessa is the perfect host community for this vital DOE research project. I can assure you that the 250,000 residents of the Permian Basin region look forward to hosting FutureGen.

We have committed all necessary resources to make the project a success, and we will continue to provide anything you need in the future.

Texas is the epicenter of the global energy industry, and the technical expertise, skilled workforce and community support we offer are unparalleled. We are eager to collaborate with all those involved in the FutureGen Initiative.

Cc: Michael J Mudd

Chief Executive Officer

FutureGen Alliance

International Square

1875 I Street NW

5th Floor

Washington, DC 20006

O20. Best Made Designs (Brown, Gene)

Response to Comment #1:

Comment noted and will be included in the Administrative Record of the EIS.

O21. Best Made Designs (Garcia, Connie)

April 23,2007

Best Made Designs Connie Garcia 1113 S. Betty #122 Monahans, Texas 79756

Re: FutureGen Site Proposal/ Odessa, Texas

Dear Mr. McKoy,

I am writing today to express again our support for the FutureGen project. We are confident that Odessa is the perfect host community for this vital DOE research project. I can assure you that the 250,000 residents of the Permian Basin region look forward to hosting FutureGen.

We have committed all necessary resources to make the project a success, and we will continue to provide anything you need in the future.

Texas is the epicenter of the global energy industry, and the technical expertise, skilled workforce and community support we offer are unparalleled. We are eager to collaborate with all those involved in the FutureGen Initiative.

Sincerely,

#1

Connie Garcia

Cc: Michael J Mudd Chief Executive Officer FutureGen Alliance International Square 1875 I Street NW 5th Floor

Washington, DC 20006

O21. Best Made Designs (Garcia, Connie)

Response to Comment #1:

Comment noted and will be included in the Administrative Record of the EIS.

O22. Caulder, KC

April 23,2007

KC Caulder 13093 WC Road #122 Odessa, Texas 79765

Re: FutureGen Site Proposal/ Odessa, Texas

Dear Mr. McKoy,

I am writing today to express again our support for the FutureGen project. We are confident that Odessa is the perfect host community for this vital DOE research project. I can assure you that the 250,000 residents of the Permian Basin region look forward to hosting FutureGen.

#1

We have committed all necessary resources to make the project a success, and we will continue to provide anything you need in the future.

Texas is the epicenter of the global energy industry, and the technical expertise, skilled workforce and community support we offer are unparalleled. We are eager to collaborate with all those involved in the FutureGen Initiative.

Sincerely,

KC Caulder

Cc: Michael J Mudd Chief Executive Officer FutureGen Alliance International Square 1875 I Street NW 5th Floor Washington, DC 20006

NOVEMBER 2007 13-413

O22. Caulder, KC

Response to Comment #1:

Comment noted and will be included in the Administrative Record of the EIS.

O23. Shropshire, Catherine

April 23,2007

Catherine Shropshire 604 Darwood Kermit, Tx 79745

Re: FutureGen Site Proposal/ Odessa, Texas

Catherine Shopshie

Dear Mr. McKoy,

I am writing today to express again our support for the FutureGen project. We are confident that Odessa is the perfect host community for this vital DOE research project. I can assure you that the 250,000 residents of the Permian Basin region look forward to hosting FutureGen.

We have committed all necessary resources to make the project a success, and we will continue to provide anything you need in the future.

Texas is the epicenter of the global energy industry, and the technical expertise, skilled workforce and community support we offer are unparalleled. We are eager to collaborate with all those involved in the FutureGen Initiative.

Sincerely,

#1

Catherine Shropshire

Cc: Michael J Mudd Chief Executive Officer FutureGen Alliance International Square 1875 I Street NW 5th Floor Washington, DC 20006

O23. Shropshire, Catherine

Response to Comment #1:

Comment noted and will be included in the Administrative Record of the EIS.

O24. Till, Donna

April 23,2007

Donna Till P O Box 516 Monahans, Texas 79756

Re: FutureGen Site Proposal/ Odessa, Texas

Dear Mr. McKoy,

I am writing today to express again our support for the FutureGen project. We are confident that Odessa is the perfect host community for this vital DOE research project. I can assure you that the 250,000 residents of the Permian Basin region look forward to hosting FutureGen.

We have committed all necessary resources to make the project a success, and we will continue to provide anything you need in the future.

Texas is the epicenter of the global energy industry, and the technical expertise, skilled workforce and community support we offer are unparalleled. We are eager to collaborate with all those involved in the FutureGen Initiative.

Sincerely,

#1

Donna Till

Cc: Michael J Mudd Chief Executive Officer FutureGen Alliance International Square 1875 I Street NW 5th Floor Washington, DC 20006

O24. Till, Donna

Response to Comment #1:

Comment noted and will be included in the Administrative Record of the EIS.

O25. Till, Lynn

April 23,2007

Lynn Till P O Box 516 Monahans, Texas 79756

Re: FutureGen Site Proposal/ Odessa, Texas

Dear Mr. McKoy,

I am writing today to express again our support for the FutureGen project. We are confident that Odessa is the perfect host community for this vital DOE research project. I can assure you that the 250,000 residents of the Permian Basin region look forward to hosting FutureGen.

We have committed all necessary resources to make the project a success, and we will continue to provide anything you need in the future.

Texas is the epicenter of the global energy industry, and the technical expertise, skilled workforce and community support we offer are unparalleled. We are eager to collaborate with all those involved in the FutureGen Initiative.

Sincerely,

Lynn Till

Cc: Michael J Mudd Chief Executive Officer FutureGen Alliance International Square 1875 I Street NW

5th Floor

Washington, DC 20006

NOVEMBER 2007 13-419

O25. Till, Lynn

Response to Comment #1:

Comment noted and will be included in the Administrative Record of the EIS.

O26. Cobos, Cynthia

April 23,2007

Cynthia Cobos 1312 S Elm Pecos, Texas 79772

Re: FutureGen Site Proposal/ Odessa, Texas

Dear Mr. McKoy,

I am writing today to express again our support for the FutureGen project. We are confident that Odessa is the perfect host community for this vital DOE research project. I can assure you that the 250,000 residents of the Permian Basin region look forward to hosting FutureGen.

We have committed all necessary resources to make the project a success, and we will continue to provide anything you need in the future.

Texas is the epicenter of the global energy industry, and the technical expertise, skilled workforce and community support we offer are unparalleled. We are eager to collaborate with all those involved in the FutureGen Initiative.

Sincerely,

whithia Cobos

Cc: Michael J Mudd Chief Executive Officer FutureGen Alliance International Square 1875 I Street NW 5th Floor Washington, DC 20006

O26. Cobos, Cynthia

Response to Comment #1:

Comment noted and will be included in the Administrative Record of the EIS.

Fax: (432) 943-3810

O27. Ward County (Oyerbides, Patricia)



Patricia Oyerbides

District Clerk Ward County P.O. Box 440 Monahans, Texas 79756

April 26, 2007

Phone: (432) 943-2751

Mr. Mark L. McKoy NEPA Document Manager for the Future Gen Project National Energy Technology Laboratory U.S. Department of Energy P. O. Box 880 Morgantown, WV 26507-0880

Re: FutureGen Site Proposal/Odessa, Texas

Dear Mr. McKoy,

I am writing again today to express our support for the FutureGen project. We are confident that Odessa is the perfect host community for this vital DOE research project. I can assure you that the residents of the Permian Basin region look forward to hosting FutureGen.

Texas is the epicenter of the global energy industry, and the technical expertise, skilled workforce and community support we offer are unparalleled. We are eager to collaborate with all those involved in the FutureGen Initiative.

Sincerely,

cc:

Patricia Oyerbides

Michael J. Mudd Chief Executive Officer FutureGen Alliance International Square 1875 I Street, NW 5th Floor Washington, DC 20006

November *2007* 13-423

#1

O27. Ward County (Oyerbides, Patricia)

Response to Comment #1:

Comment noted and will be included in the Administrative Record of the EIS.

O28. Ward County Commissioner, Precinct 2 (Hanna, Larry J.)

Larry J. Hanna

400 E. 4TH

MONAHANS, TEXAS 79756

432-943-6343

April 23, 2007

Mr. Mark L. McKoy NEPA Document Manager for the FutureGen Project National Energy Technology Laboratory U.S. Department of energy P.O. Box 880 Morgantown, WV 26507-0880

Re: FutureGen Site Proposal / Odessa, Texas

Dear Mr. McKoy:

I am writing today to express our support for the FutureGen project. We are confident that Odessa is the perfect host community for this vital DOE research project. I can assure you that the Ward County residents are excited at the possibility of having FutureGen as a part of our regional economy.

We have committed all necessary resources to make the project a success, and we will conti8nue to provide anything you need in the future.

Texas is the epicenter of the global energy industry, and the technical expertise, skilled workforce and community support we offer are unparalleled. We the citizens of Ward County are eager to collaborate with all those involved in the FutureGen Initiative.

Sincerely,

Larry J. Hanna

Ward County Commissioner, Pct. 2

Cc: Michael J. Mudd Chief Executive Officer FutureGen Alliance

#1

O28. Ward County Commissioner, Precinct 2 (Hanna, Larry J.)

Response to Comment #1: Co

Comment noted and will be included in the Administrative Record of the EIS.

O29. Monahans Main Street Association (Walker, Paula)



April 24, 2007

Mr. Mark L. McKoy NEPA Document Manager for the FutureGen Project National Energy Technology Laboratory U.S. Department of Energy P.O. Box 880 Morgantown, WV 26507-0880

Re: FutureGen Site Proposal / Odessa, Texas

Dear Mr. McKoy:

I am writing today to express again our support for the FutureGen project. We are confident that Odessa is the perfect host community for this vital DOE research project. The 250,000 residents of the Permian Basin look forward to hosting FutureGen.

We have committed all necessary resources to make the project a success, and we will continue to provide anything you need for the future.

Texas is the epicenter of the global energy industry, and the technical expertise, skilled workforce and community support we offer are unparalleled. We are eager to collaborate with all those involved in the FutureGen Initiative.

Sincerely,

Paula Walker Director

Monahans Main Street Association

City of Monahans ★ P.O. Box 1381 ★ Monahans, TX 79756 ★ (432) 943-3418 ★ Fax (432) 943-6868

#1

NOVEMBER 2007

O29. Monahans Main Street Association (Walker, Paula)

Response to Comment #1: Comment noted and will be included in the Administrative Record of the EIS.

O30. First National Bank (Hunt, Todd)



April 23, 2007

Mr. Mark L. McKoy NEPA Document Manager for the FutureGen Project National Energy Technology Laboratory U.S. Department of Energy P.O. Box 880 Morgantown, WV 26507-0880

Re: FutureGen Site Proposal / Odessa, Texas

Dear Mr. McKoy:

I am writing today to express again our support for the FutureGen project. We are confident that Odessa is the perfect host community for this vital DOE research project. I can assure you that the 250,000 residents of the Permian Basin region look forward to hosting FutureGen.

We have committed all necessary resources to make the project a success, and we will continue to provide anything you need in the future.

Texas is the epicenter of the global energy industry, and the technical expertise, skilled workforce and community support we offer are unparalleled. We are eager to collaborate with all those involved in the FutureGen Initiative.

Sincerely,

Todd Hunt President

cc: Michael J. Mudd Chief Executive Officer

> FutureGen Alliance International Square 1875 I Street, NW

5th Floor

Washington, DC 20006

#1

FIRST NATIONAL BANK • 307 S. MAIN • P.O. BOX 170 • MONAHANS, TEXAS 79756 (432) 943-2503 • (888) 303-8298 • FAX (432) 943-5865

O30. First National Bank (Hunt, Todd)

Response to Comment #1:

Comment noted and will be included in the Administrative Record of the EIS.

O31. First National Bank (Almanza, Rosie)



April 23, 2007

Mr. Mark L. McKoy NEPA Document Manager for the FutureGen Project National Energy Technology Laboratory U.S. Department of Energy P.O. Box 880 Morgantown, WV 26507-0880

Re: FutureGen Site Proposal / Odessa, Texas

Dear Mr. McKoy:

I am writing today to express again our support for the FutureGen project. We are confident that Odessa is the perfect host community for this vital DOE research project. I can assure you that the 250,000 residents of the Permian Basin region look forward to hosting FutureGen.

We have committed all necessary resources to make the project a success, and we will continue to provide anything you need in the future.

Texas is the epicenter of the global energy industry, and the technical expertise, skilled workforce and community support we offer are unparalleled. We are eager to collaborate with all those involved in the FutureGen Initiative.

Sincerely,

Rosje Almanza

Vice President

cc: Michael J. Mudd

Chief Executive Officer FutureGen Alliance International Square

1875 I Street, NW

5th Floor

Washington, DC 20006

FIRST NATIONAL BANK • 307 S. MAIN • P.O. BOX 170 • MONAHANS, TEXAS 79756 (432) 943-2503 • (888) 303-8298 • FAX (432) 943-5865

#1

O31. First National Bank (Almanza, Rosie)

Response to Comment #1:

Comment noted and will be included in the Administrative Record of the EIS.

O32. First National Bank (Fredericks, Jim)



April 23, 2007

Mr. Mark L. McKoy NEPA Document Manager for the FutureGen Project National Energy Technology Laboratory U.S. Department of Energy P.O. Box 880 Morgantown, WV 26507-0880

Re: FutureGen Site Proposal / Odessa, Texas

Dear Mr. McKoy:

I am writing today to express again our support for the FutureGen project. We are confident that Odessa is the perfect host community for this vital DOE research project. I can assure you that the 250,000 residents of the Permian Basin region look forward to hosting FutureGen.

We have committed all necessary resources to make the project a success, and we will continue to provide anything you need in the future.

Texas is the epicenter of the global energy industry, and the technical expertise, skilled workforce and community support we offer are unparalleled. We are eager to collaborate with all those involved in the FutureGen Initiative.

Sincerely

Jim Fredericks

Senior Vice President

cc: Michael J. Mudd

Chief Executive Officer

FutureGen Alliance

International Square 1875 I Street, NW

5th Floor

Washington, DC 20006

FIRST NATIONAL BANK • 307 S. MAIN • P.O. BOX 170 • MONAHANS, TEXAS 79756 (432) 943-2503 • (888) 303-8298 • FAX (432) 943-5865

#1

O32. First National Bank (Fredericks, Jim)

Response to Comment #1:

Comment noted and will be included in the Administrative Record of the EIS.

#1

O33. West Texas State Bank (Johnson, Sheran)

West Texas State Bank

April 26, 2007

Mr. Mark L. Mckoy NEPA Document Manager for the FutureGen Project National Energy Technology Laboratory U.S. Department of Energy P.O. Box 880 Morgantown, WV 26507-0880

Re: FutureGen Site Proposal/ Odessa, Texas

Dear Mr. McKoy:

The purpose of the letter is to express West Texas State Bank's support for the FutureGen Project. We feel that the Permian Basin is the perfect location for this vital DOE research project. The residents of the Permian Basin region look forward to hosting FutureGen.

Texas is the epicenter of the global energy industry, and the technical expertise, skilled workforce and community support offered are unparalleled.

Sincerely,

Sheran Johnson

Executive Vice-President

Robert Wells

Sr. Vice-President

Frank Heslin

Sr. Vice-President



P.O. Box 410 • Monahans, Texas 79756-0410 • (432) 943-7561

O33. West Texas State Bank (Johnson, Sheran)

Response to Comment #1:

Comment noted and will be included in the Administrative Record of the EIS.

O34. West Texas State Bank (Wells, Robert)

West Texas State Bank

April 26, 2007

Mr. Mark L. Mckoy NEPA Document Manager for the FutureGen Project National Energy Technology Laboratory U.S. Department of Energy P.O. Box 880 Morgantown, WV 26507-0880

Re: FutureGen Site Proposal/ Odessa, Texas

Dear Mr. McKoy:

The purpose of the letter is to express West Texas State Bank's support for the FutureGen Project. We feel that the Permian Basin is the perfect location for this vital DOE research project. The residents of the Permian Basin region look forward to hosting FutureGen.

Texas is the epicenter of the global energy industry, and the technical expertise, skilled workforce and community support offered are unparalleled.

Sincerely,

Sheran Johnson

Executive Vice-President

Robert Wells

Sr. Vice-President

Frank Heslin

Sr. Vice-President



P.O. Box 410 • Monahans, Texas 79756-0410 • (432) 943-7561

O34. West Texas State Bank (Wells, Robert)

Response to Comment #1:

Comment noted and will be included in the Administrative Record of the EIS.

#1

O35. West Texas State Bank (Heslin, Frank)

West Texas State Bank

April 26, 2007

Mr. Mark L. Mckoy NEPA Document Manager for the FutureGen Project National Energy Technology Laboratory U.S. Department of Energy P.O. Box 880 Morgantown, WV 26507-0880

Re: FutureGen Site Proposal/ Odessa, Texas

Dear Mr. McKoy:

The purpose of the letter is to express West Texas State Bank's support for the FutureGen Project. We feel that the Permian Basin is the perfect location for this vital DOE research project. The residents of the Permian Basin region look forward to hosting FutureGen.

Texas is the epicenter of the global energy industry, and the technical expertise, skilled workforce and community support offered are unparalleled.

Sincerely,

Sheran Johnson

Executive Vice-President

Robert Wells

Sr. Vice-President

Frank Heslin

Sr. Vice-President



P.O. Box 410 • Monahans, Texas 79756-0410 • (432) 943-7561

O35. West Texas State Bank (Heslin, Frank)

Response to Comment #1:

Comment noted and will be included in the Administrative Record of the EIS.

O36. Monahans-Wickett-Pyote Independent School District (Richardson, Keith)

Monahans-Wickett-Pyote Independent School District

606 SOUTH BETTY AVENUE • MONAHANS, TEXAS 79756

PHONE 432/943-6711 • FAX 432/943-2307

KEITH RICHARDSON Superintendent

April 25, 2007

Mr. Mark L. McKoy NEPA Document Manager for the FutureGen Project National Energy Technology Laboratory U.S. Department of Energy P.O. Box 880 Morgantown, WV 26507-0880

Re: FutureGen Site Proposals / Odessa, Texas

Dear Mr. McKoy:

I am writing to express again our support for the FutureGen project. We are confident that Odessa is the perfect host community for this vital DOE research project. I can assure you that the 250,000 residents of the Permian Basin Region look forward to hosting FutureGen.

We have committed all necessary resources to make the project a success, and we will continue to provide anything you need in the future.

Texas is the epicenter of the global energy industry, and the technical expertise, skilled workforce and community support we offer are unparalleled. We are eager to collaborate with all those involved in the FutureGen Initiative.

Sincerely,

Keith Richardson

KR/ms

cc: Michael J. Mudd Chief Executive Officer FutureGen Alliance International Square 1875 J Street, NW 5th Floor

Washington, DC 20006

November 2007

13-441

O36. Monahans-Wickett-Pyote Independent School District (Richardson, Keith)

Response to Comment #1:

Comment noted and will be included in the Administrative Record of the EIS.

O37. Monahans Office of the Mayor (Cutbirth, David)



OFFICE OF THE MAYOR

April 25, 2007

-Monahans

112 W. Second St. - Telephone 943-4343 Monahans, Texas 79756

Mr. Mark L. McKoy NEPA Document Manager for the FutureGen Project National Energy Technology Laboratory U.S. Department of Energy P.O. Box 880 Morgantown, WV 26507-0880

Re: FutureGen Site Proposal / Odessa, Texas

Dear Mr. McKoy:

I am writing today to express again our support for the FutureGen project. We are confident that Odessa is the perfect host community for this vital DOE research project. I can assure you that the 250,000 residents of the Permian Basin region look forward to hosting FutureGen.

We have committed all necessary resources to make the project a success, and we will continue to provide anything you need in the future.

Texas is the epicenter of the global energy industry, and the technical expertise, skilled workforce and community support we offer are unparalleled. We are eager to collaborate with all those involved in the FutureGen Initiative.

David B. Cuthith

David B. Cutbirth City of Monahans

Mayor

cc: Michael J. Mudd

Chief Executive Officer FutureGen Alliance International Square 1875 I Street, NW

5th Floor

Washington, DC 20006

November 2007

13-443

#1

O37. Monahans Office of the Mayor (Cutbirth, David)

Response to Comment #1:

Comment noted and will be included in the Administrative Record of the EIS.

-///cnahans-

112 W. Second St. - Telephone 432-943-4343 Monahans, Texas 79756

April 25, 2007

Mr. Mark L. McKoy NEPA Document Manager for the FutureGen Project National Energy Technology Laboratory U.S. Department of Energy P.O. Box 880 Morgantown, WV 26507-0880

Re: FutureGen Site Proposal / Odessa, Texas

Dear Mr. McKoy:

I am writing today to express again our support for the FutureGen project. We are confident that Odessa is the perfect host community for this vital DOE research project. I can assure you that the 250,000 residents of the Permian Basin region look forward to hosting FutureGen.

We have committed all necessary resources to make the project a success, and we will continue to provide anything you need in the future.

Texas is the epicenter of the global energy industry, and the technical expertise, skilled workforce and community support we offer are unparalleled. We are eager to collaborate with all those involved in the FutureGen Initiative.

Sincerely, May & Darcia

Mary S. Garica City of Monahans

Council Member District No. 1

cc: Michael J. Mudd

Chief Executive Officer FutureGen Alliance International Square 1875 I Street, NW

5th Floor

Washington, DC 20006

#1

O38. City of Monahans (Garica, Mary)

Response to Comment #1:

Comment noted and will be included in the Administrative Record of the EIS.



-///onahans=

112 W. Second St. - Telephone 432-943-4343 Monahans, Texas 79756

April 25, 2007

Mr. Mark L. McKoy NEPA Document Manager for the FutureGen Project National Energy Technology Laboratory U.S. Department of Energy P.O. Box 880 Morgantown, WV 26507-0880

Re: FutureGen Site Proposal / Odessa, Texas

Dear Mr. McKoy:

I am writing today to express again our support for the FutureGen project. We are confident that Odessa is the perfect host community for this vital DOE research project. I can assure you that the 250,000 residents of the Permian Basin region look forward to hosting FutureGen.

We have committed all necessary resources to make the project a success, and we will continue to provide anything you need in the future.

Texas is the epicenter of the global energy industry, and the technical expertise, skilled workforce and community support we offer are unparalleled. We are eager to collaborate with all those involved in the FutureGen Initiative.

Sincerely,

Jeppie S. Wilson City of Monahans

Council Member District No. 2

spie S. Welson, J

cc: Michael J. Mudd

Chief Executive Officer FutureGen Alliance International Square 1875 I Street, NW

5th Floor

Washington, DC 20006

#1

O39. City of Monahans (Wilson, Jeppie S.)

Response to Comment #1:

Comment noted and will be included in the Administrative Record of the EIS.



-Monahans-

112 W. Second St. - Telephone 432-943-4343 Monahans, Texas 79756

April 25, 2007

Mr. Mark L. McKoy NEPA Document Manager for the FutureGen Project National Energy Technology Laboratory U.S. Department of Energy P.O. Box 880 Morgantown, WV 26507-0880

Re: FutureGen Site Proposal / Odessa, Texas

Dear Mr. McKoy:

I am writing today to express again our support for the FutureGen project. We are confident that Odessa is the perfect host community for this vital DOE research project. I can assure you that the 250,000 residents of the Permian Basin region look forward to hosting FutureGen.

We have committed all necessary resources to make the project a success, and we will continue to provide anything you need in the future.

Texas is the epicenter of the global energy industry, and the technical expertise, skilled workforce and community support we offer are unparalleled. We are eager to collaborate with all those involved in the FutureGen Initiative.

Sincerely,

Ken Benad City of Monahans

Council Member District No. 3

cc: Michael J. Mudd

Chief Executive Officer FutureGen Alliance International Square 1875 I Street, NW

5th Floor

Washington, DC 20006

#1

O40. City of Monahans (Benad, Ken)

Response to Comment #1:

Comment noted and will be included in the Administrative Record of the EIS.

O41. City of Monahans (Ward, Ted)



-///onahans-

112 W. Second St. - Telephone 432-943-4343 Monahans, Texas 79756

April 25, 2007

Mr. Mark L. McKoy NEPA Document Manager for the FutureGen Project National Energy Technology Laboratory U.S. Department of Energy P.O. Box 880 Morgantown, WV 26507-0880

Re: FutureGen Site Proposal / Odessa, Texas

Dear Mr. McKoy:

I am writing today to express again our support for the FutureGen project. We are confident that Odessa is the perfect host community for this vital DOE research project. I can assure you that the 250,000 residents of the Permian Basin region look forward to hosting FutureGen.

We have committed all necessary resources to make the project a success, and we will continue to provide anything you need in the future.

Texas is the epicenter of the global energy industry, and the technical expertise, skilled workforce and community support we offer are unparalleled. We are eager to collaborate with all those involved in the FutureGen Initiative.

Sincerely,

Ted Ward

City of Monahans

Council Member District No. 4

cc: Michael J. Mudd

Chief Executive Officer FutureGen Alliance International Square 1875 I Street, NW

5th Floor

Washington, DC 20006

#1

O41. City of Monahans (Ward, Ted)

Response to Comment #1:

Comment noted and will be included in the Administrative Record of the EIS.



-/y/fonghans-

112 W. Second St. - Telephone 432-943-4343 Monahans, Texas 79756

April 25, 2007

Mr. Mark L. McKoy NEPA Document Manager for the FutureGen Project National Energy Technology Laboratory U.S. Department of Energy P.O. Box 880 Morgantown, WV 26507-0880

Re: FutureGen Site Proposal / Odessa, Texas

Dear Mr. McKoy:

I am writing today to express again our support for the FutureGen project. We are confident that Odessa is the perfect host community for this vital DOE research project. I can assure you that the 250,000 residents of the Permian Basin region look forward to hosting FutureGen.

We have committed all necessary resources to make the project a success, and we will continue to provide anything you need in the future.

Texas is the epicenter of the global energy industry, and the technical expertise, skilled workforce and community support we offer are unparalleled. We are eager to collaborate with all those involved in the FutureGen Initiative.

Sincerely,

Richard Hawkins City of Monahans

Council Member District No. 5

cc: Michael J. Mudd

Chief Executive Officer FutureGen Alliance International Square 1875 I Street, NW

5th Floor

Washington, DC 20006

#1

O42. City of Monahans (Hawkins, Richard)

Response to Comment #1:

Comment noted and will be included in the Administrative Record of the EIS.

O43. City of Monahans (Mills, David)



DAVID MILLS City Manager

April 25, 2007

-Nyonahans-

112 W. Second St. - Telephone 432-943-4343

Monahans, Texas 79756 email: monahansed@aol.com website: www.cityofmonahans.org

Mr. Mark L. McKoy NEPA Document Manager for the FutureGen Project National Energy Technology Laboratory U.S. Department of Energy P.O. Box 880 Morgantown, WV 26507-0880

Re: FutureGen Site Proposal / Odessa, Texas

Dear Mr. McKoy:

I am writing today to express again our support for the FutureGen project. We are confident that Odessa is the perfect host community for this vital DOE research project. I can assure you that the 250,000 residents of the Permian Basin region look forward to hosting FutureGen.

We have committed all necessary resources to make the project a success, and we will continue to provide anything you need in the future.

Texas is the epicenter of the global energy industry, and the technical expertise, skilled workforce and community support we offer are unparalleled. We are eager to collaborate with all those involved in the FutureGen Initiative.

Sincerely,

City of Monahans City Manager

cc:

Michael J. Mudd Chief Executive Officer FutureGen Alliance International Square 1875 I Street, NW 5th Floor Washington, DC 20006

#1

O43. City of Monahans (Mills, David)

Response to Comment #1:

Comment noted and will be included in the Administrative Record of the EIS.



112 W. Second St. - Telephone 432-943-4343 Monahans, Texas 79756

April 25, 2007

Mr. Mark L. McKoy NEPA Document Manager for the FutureGen Project National Energy Technology Laboratory U.S. Department of Energy P.O. Box 880 Morgantown, WV 26507-0880

Re: FutureGen Site Proposal / Odessa, Texas

Dear Mr. McKoy:

I am writing today to express again our support for the FutureGen project. We are confident that Odessa is the perfect host community for this vital DOE research project. I can assure you that the 250,000 residents of the Permian Basin region look forward to hosting FutureGen.

We have committed all necessary resources to make the project a success, and we will continue to provide anything you need in the future.

Texas is the epicenter of the global energy industry, and the technical expertise, skilled workforce and community support we offer are unparalleled. We are eager to collaborate with all those involved in the FutureGen Initiative.

Sincerely,

City of Monahans
City Secretary

cc: Michael J. Mudd Chief Executive Officer FutureGen Alliance International Square 1875 I Street, NW 5th Floor Washington, DC 20006

#1

O44. City of Monahans (Marquez, Lorena)

Response to Comment #1:

Comment noted and will be included in the Administrative Record of the EIS.

Monahans Economic Development Corporation

David Cutbirth, President

Daryl Skinner, Vice President

Camilla Blum, Secretary/Treasurer

Mark Smith, Director

Arlice Wittie, Director

City of Monahans

David Mills, City Manager

David Cutbirth, Mayor

Mary Garcia, Council Member District #1

Jeppie Wilson, Council Member District #2

Ken Benad, Council Member District #3

Ted Ward, Council Member District #4/Mayor Pro Tem

Richard Hawkins, Council Member

May 1, 2007

Mr. Mark L. McKoy NEPA Document Manager for the FutureGen Project National Energy Technology Laboratory U. S. Department of Energy PO Box 880 Morgantown, WV 26507-0880

Re: FutureGen Site Proposal Odessa, Texas

Dear Mr. McKoy:

I am writing this letter in regards to my support for the FutureGen project and West Texas. We are very confident that the Odessa site is an ideal location to host the DOE research project. I know that the Monahans area as well as the entire Permian Basin is very supportive of the FutureGen Project.

We have committed all necessary resources to make the project a success, and will continue to provide any support you need in the future.

The Permian Basin is the center of the global energy industry. We have a skilled workforce, technical expertise, great year round climate, easy access to the site, and have great support for the project. We are anxiously awaiting the opportunity to be involved with FutureGen.

Sincerely,

Morse Haynes

Director

Monahans Economic Development Corporation

CC: Michael J. Mudd

Chief Executive Officer FutureGen Alliance International Square 1875 I Street, NW, 5th Floor

Washington, DC 20006

P.O. Box 61 303 S. Allen Monahans, Texas 79756 432.943.2062 (fax) 432.943.6868 www.monahans.org

#1



O45. Monahans Economic Development Corporation (Haynes, Morse)

Public Hearing Oral Comment (see full transcript in Appendix K)

```
MR. MORSE HAYNES: Morse Haynes,
  13
  14
       M-O-R-S-E. Didn't really plan to talk today, but I
  15
       thought any time I get an opportunity to talk about
  16
       Monahans and this region, I thought I would go ahead and
       take advantage of that. And what I would like to stress
  17
       on this is how it is a regional project and Odessa and
  18
  19
       Midland have been very strong in this. And all the
  20
       communities around it are very supportive of them in
  21
       this venture. And I know Monahans is and we have a
  22
       great support there.
  23
                     Just today, everywhere I go, well, what do
       you think about FutureGen? Well, I spend 20 minutes at
#2 24
  25
       the post office talking about how important FutureGen is
  0049
   1
       and what it's going to do for this region. And anyway,
   2
       not that we have -- what I would like to say is we have
       options. Midland-Odessa, quality of school systems,
       quality of communities, Monahans, Crane, Wink, Kermit,
   5
       Andrews, all of them are quality. I think what the
       difference would be, you have communities around the
   7
       other sites but here you have quality, and I think that
   8
       is a very important to the project. And again, as a
   9
       region, we are very supportive of FutureGen. Thank you.
```

O45. Monahans Economic Development Corporation (Haynes, Morse)	
Response to Comment #1:	Comment noted and will be included in the Administrative Record of the EIS.
Response to Comment #2:	Comment noted and will be included in the Administrative Record of the EIS.

NOVEMBER 2007 13-461

15

Texas Railroad Commissioner (Williams, Michael)

Public Hearing Oral Comment (see full transcript in Appendix K)

```
MR. MICHAEL WILLIAMS: Mark, thank you.
  16
       Understanding the admonition to all of us elected
  17
       officials to be short and recognizing the proverb that
  18
       says, "Blessed is he with little to say and refrains
  19
       from saying it," I will be short. I want to do a couple
       of things. First of all, to so I thank you, Jerry, to
  20
       folks from the Alliance for the way that you worked with
  21
  22
       us and the way you have allowed us to make the best
  23
       presentation that we could have.
  24
                     And second, obviously, it's to DOE for the
  25
       same and I want to do the same thing to Hoxie, to you
  0030
       and your group here locally for doing what you could on
   1
       behalf of West Texas. It is a pleasure for me as a son
   2
       of Midland and Odessa to have a chance to come back home
       and then to also welcome all of you here, from myself
   5
       and from Governor Rick Perry for all the work that you
   6
       have done.
   7
                     And as it specifically relates, Mark, to
       the EIS, let me do this from the State of Texas. We
   8
       appreciate the thoroughness, the accuracy of the work
   9
  10
       that you did, and we appreciate the fact that Gretchen,
  11
       I think we left the scoping meeting and I said that I
  12
       looked forward to you coming back to Texas in November,
  13
       so let me leave this podium the way I left it the last
#1
  14
       time. I look forward to you coming back to Texas in
  15
       November, because in Texas, in November, one of those
       two sites will be the site that you select. As I tell
  16
       folks, right now because officially on behalf of both of
  17
  18
       them, I am a parent with two kids. I want both my kids
  19
       to succeed and look forward to one of them succeeding.
  20
       Thank you.
```

13-462 NOVEMBER 2007

O46. Texas Railroad Commissioner (Williams, Michael)

Response to Comment #1: Comment noted and will be included in the Administrative Record of the EIS.

24

O47. U.S. Representative Mike Conaway (Wright, Ricky)

MR. RICKY WRIGHT: I think it's a little

Public Hearing Oral Comment (see full transcript in Appendix K)

```
25
       unfair to make me follow a first-class act like Michael,
  0031
   1
       not much I can add to that. But on behalf of
   2
       Congressman Conaway, he regrets the fact he can't be
       here tonight. He sent a quick statement, basically to
   3
       address the good folks from the DOE and welcome you to
   4
   5
       West Texas.
   6
                     As it begins, "Welcome to Odessa, Texas,
   7
       and the Permian Basin. I am disappointed I could not be
   8
       here to join you today for this very important first
   9
       step in making FutureGen a reality. I appreciate the
  10
       opportunity you have given me to brag on the excellent
  11
       efforts of the Odessa community and the efforts they
  12
       have put in bringing FutureGen to the Permian Basin.
  13
                      "The Permian Basin has long been a leader
  14
       in energy production in research, both traditional and
  15
       alternatives forms of energy. Generally known for oil
  16
       and gas, the community has put together a tremendous
  17
       effort in looking toward the future with the efforts to
  18
       bring FutureGen to West Texas. The statement of having
  19
       a traditional oil and gas center push for an alternative
  20
       energy source is a testament to the dedication of this
  21
       community to improve our nation's energy security and
  22
       lead us into an independent energy source.
  23
                     "In regard to the environmental concerns
  24
       of FutureGen, I am confident that the Penwell-Odessa
  25
       site has the most positive impact on the environment.
#1 0032
       In addition to natural advantages of the remoteness of
   1
       the site, FutureGen will receive support from the area's
   2
   3
       years of expertise in handling CO2 sequestering and
       enhanced oil recovery. This provides the infrastructure
   5
       to continue such efforts and will also help in assuring
       that CO2 is always handled in an
   6
   7
       environmentally-sensitive manner.
   8
                     In addition, the FutureGen committee and
   9
       the supporting communities have addressed all the issues
  10
       in relation to the EIS, including concerns regarding the
       availability of water to the site.
  11
  12
                     Again, thank you for your efforts in
  13
       making the FutureGen a reality. I continue to believe
  14
       that the Penwell-Odessa site is far the best site for
  15
       energy production." No offense there, Michael.
  16
                      "And I hope you will enjoy some of West
  17
       Texas' fine hospitality during your stay and please call
  18
       on me or my office if there is anything or any
  19
       assistance I can be. Sincerely, Michael Conaway, US
  20
       Congressman." Thank you.
  21
                     MR. McKOY: We have certainly been
  22
       enjoying the West Texas hospitality.
  23
                     MR. RICKY WRIGHT: We've got some more.
```

O47. U.S. Representative Mike Conaway (Wright, Ricky)

```
MR. RICKY WRIGHT: I will add a little bit
  20
  21
       there, if you don't mind. I really didn't want to do
  22
       this, but Mike and I have traveled this district. And
  23
       as most of you know, District 11 stretches from Loving
  24
       County, which is just west of here a hundred or million
  25
       miles, wherever that is, we have been there several
  0042
  1
       times, and it runs all the way over to Comanche County,
  2
       which is where I'm from.
   3
                     And as we have traveled, we have not heard
   4
       one comment from any area within our district that is
   5
       not for FutureGen and the project coming to Texas. And
      our district in Odessa has done a great job. Folks from
#1 7
      my hometown, small communities like Goldthwaite and San
       Saba have even made comments, "Are you guys going to get
       this project? We think it's great. We'd love to see it
  10
       happen. Texas needs it. We think Odessa is the place
  11
       to put it." They believe in the Permian Basin and they
  12
       believe in its ability to do things with energy.
  13
                    So just as a side comment, Odessa is doing
  14
       a great job. So is Midland and the Permian Basin as a
  15
       whole, Monahans, Andrews, Big Lake, and so forth,
  16
       they're all behind it. But there are even parts of
  17
       Texas that probably won't see it unless they come out
  18
       here and visit, and they're for it. So you have got a
  19
       strong support in Texas. And Michael, your oldest son
  20
       in Texas wants it out here.
```

O47. U.S. Representative Mike Conaway (Wright, Ricky)

Response to Comment #1:

Comment noted and will be included in the Administrative Record of the EIS.

O48. Texas State Senator Kel Seliger (Perkins, Denise)

Public Hearing Oral Comment (see full transcript in Appendix K)

```
0033
   1
                     MS. DENISE PERKINS: I'm Denise Perkins,
   2
       and I'm with Senator Seliger's office and he could not
   3
       be here tonight, but he sends this comment. He says,
       "Texas is completely committed to the FutureGen project.
       It has been one of my legislative priorities in the
#1 6
       Senate. I believe the Permian Basin is the best
       location for the project, because of its unique ability
   8
       to sequester the CO2 and represent a future of
   9
       environmentally sensitive projects."
  10
                     Thank you.
```

O48. Texas State Senator Kel Seliger (Perkins, Denise)

Response to Comment #1: Comment noted and will be included in the Administrative Record of the EIS.

O49. Odessa Chamber of Commerce (George, Mike)

Public Hearing Oral Comment (see full transcript in Appendix K)

```
14
                     MR. MICHAEL GEORGE: I didn't officially
  15
       sign up. I will be more than happy to speak.
  16
                     I'm Mike George, G-E-O-R-G-E. I'm
  17
       president and CEO of the Odessa Chamber of Commerce. I
  18
       would just like to say that we would concur that the
  19
       Odessa-Penwell site, in our opinion, is the best place
  20
       for this project, because all of the components of
  21
       FutureGen, including the chemistry and the gas plant
  22
       construction, the handling, the CO2, all the components
  23
       that make up the FutureGen project are all layered
#1 24
       together here in one place where we have been doing all
  25
       of those components individually for decades. And I
  0034
   1
       don't think you will find that anywhere else in the
   2
       country.
   3
                     And we've welcomed FutureGen to Odessa and
   4
       we think we have the work force that can handle it and
   5
       the community is certainly very supportive, the entire
       region. So we welcome it. Thank you.
```

O49. Odessa Chamber of Commerce (George, Mike)

Response to Comment #1:

Comment noted and will be included in the Administrative Record of the EIS.

O50. Heard, Beatrice

Public Hearing Oral Comment (see full transcript in Appendix K)

```
18
                     MS. BEATRICE HEARD: Can someone say
  19
       something from here?
                     MR. McKOY: You need to come here and
  20
  21
       speak to make sure everyone can hear you and the
  22
       transcriptionist can hear you. You need to come up here
  23
       and state your name.
  24
                     MS. BEATRICE HEARD: My name is Beatrice
  25
       Heard, and I am a Midlander. And when they had the last
  0045
   1
       meeting, I came to the meeting and I work for MISD and I
   2
       work for -- work with a man, he is a retired engineer.
       And he retired and became certified as a teacher and I
       was telling him, I said you know, I'm kind of interested
   5
       in finding out more about FutureGen. And so he said,
   6
       well, why don't you go to the meeting? So I said, oh,
   7
       okay. So he finally talked me into it and when I drove
   8
       up, I sat in my car for a few minutes. I said, oh God,
   9
       I say, give me the strength, I said. I'm going in here
  10
       with all these sorehead men. I said there will not be
       women there. I said first thing they're going to know
  11
  12
       why I'm out here. So I said, okay, God, you've got to
  13
       give me the strength.
  14
                     So I walked in and this pleasant lady was
  15
       standing at the door, and I run up to her and I said,
  16
       "Oh, thank God you're here." And so she said, "Why?"
  17
       And I said, "I just thought I was going to be the only
       woman here." And so she said, "Come on in, come in
  18
#1|19
       here." So I came and she was very nice and the
       reception was very nice. And I picked up some
  20
  21
       information and everything and I've been keeping up with
  22
       it.
  23
                     As a matter of fact, I have every article
  24
       on FutureGen I have cut out of the paper, trying to keep
  25
       up with what's going on. But I just feel like the last
  0046
       meeting I was there, it was 11 ladies. So it's about 30
   2
       of us now. I don't know what you all are here for, but
   3
       I have a little reason but I can't tell my little reason
   4
       right now. But I am so pleased that this will come to
   5
       Midland.
   6
                     I hope -- I hope that you all will decide
   7
       Midland will be -- Midland for the Permian Basin will be
   8
       the site. And I don't know what you women are here for,
   9
       but I know you're here for a reason, because they said
  10
       behind every good man there is a woman. So there you
  11
       see these women. And I just wanted to say, I appreciate
  12
       you all considering Midland and I hope it comes to
  13
       Midland. Thank you, very much.
```

O50. Heard, Beatrice

Response to Comment #1:

Comment noted and will be included in the Administrative Record of the EIS.

O51. Mayberry, Michelle

Public Hearing Oral Comment (see full transcript in Appendix K)

```
23
                     MS. MICHELLE MAYBERRY: Hello. My name is
  24
       Michelle Mayberry, and a good person just left. His
  25
       name is Michael Williams. He's the Railroad
  0047
       Commissioner. My mother didn't tell you, he's our
   1
   2
       cousin. And so as you can see, we all have the gift for
       talking. But I truly love my cousin and I highly
       endorse what he supports. So we in Midland and Odessa
       and the Permian Basin area, we truly would love to see
#1
   6
       you guys come to West Texas. This is a great
   7
       opportunity for all of us to make West Texas more
   8
       diversified and provide more opportunities,
       employment-wise. And just wouldn't it be great for us
  10
       to be the first location in the world to have something
  11
       like this?
  12
                     So I look forward to it. I hope and pray
  13
       that you guys will decide to come to West Texas, and we
  14
       look forward to seeing you. Thank you and glad everyone
  15
       is here.
```

O51. Mayberry, Michelle

Response to Comment #1:

Comment noted and will be included in the Administrative Record of the EIS.

O52. Sparkman, Jessica

Public Hearing Oral Comment (see full transcript in Appendix K)

```
16
                     MS. JESSICA SPARKMAN: I just had a really
  17
       quick statement. And actually, I'm related to the
  18
       environmental -- my name is Jessica Sparkman,
  19
       S-P-A-R-K-M-A-N. I have seen the artistic
  20
       representations of what the actual site will look like
  21
       for the facility and I know that you guys went to the
  22
       site yesterday and saw it. I haven't been to the other
       three, but I do know that I would guess that of the
  23
#1
       four, we would probably be the one that would have the
  25
       best environmental impact locally. I think it would
  0048
   1
       improve our beautification of the area quite a bit.
   2
                     So I want to make sure that you understand
   3
       that that's actually, environmentally, that's a big plus
   4
       here that you can actually add to the beautification of
   5
       the area. So I just wanted to add that comment.
```

O52. Sparkman, Jessica

Response to Comment #1:

Comment noted and will be included in the Administrative Record of the EIS.

(The complete comment document submitted to DOE is shown in G10.)
Public Hearing Oral Comment (see full transcript in Appendix K)

```
25
                      MR. WALDEN: Hello. I'm Steven Walden,
   0040
    1
        and I'm here to represent the FutureGen Texas team. And
        primarily, what I'm trying to do is let you know that a
        lot of work has gone into this project, and I'm here
        primarily to congratulate the DOE and their contractors.
    5
        They have done a marvelous job, and my tasks for the
    6
        FutureGen Texas team, my role has been to oversee the
#1
    7
        environmental accumulation of the information and pass
    8
        it on to them.
    9
                      We sent them a mountain. They have melted
   10
        and synthesized it and done all the risk analysis and
   11
        have done a spectacular job of putting it together. I
        commend you on this effort. It's Herculean. Good job.
   12
   13
        And unlike Jerry Oliver who was here earlier, he said he
   14
        thought this time had passed fast. To me, it seems like
   15
        we have been working on this since the Eisenhower
   16
        administration. Good job, good job.
```

(The complete comment document submitted to DOE is shown in G10.)

The last entry in Table S-4 on this page mentions that the proposed injection targets are a "lower interval of the Delaware Mountain Group sandstones and an upper interval of Queen formation sandstones." This is ambiguous and could be misconstrued. Please clarify that the lower target is the Delaware Mountain Group (not a lower interval of the DMG) and the upper target is the lower part of the Queen Formation.

In Table S-4, the description incorrectly states that the proposed sequestration site for the Odessa site is "3 miles (4.8 kilometers) east of Fort Stockton." Please revise the description to state that the outer boundary of the injection reservoir area is more than 8 miles (12.9 kilometers) east of Fort Stockton, and the actual injection sites will be farther.

In Table S-12, regarding Surface Water – The DEIS indicates that anticipated pipeline construction for the Odessa site will require approximately 3 to 6 stream crossings. No perennial streams exist within any of the proposed corridors for this site, and only a limited number of ephemeral draws could potentially be impacted by construction. There will be no CO2 pipeline crossings of perennial streams, except potentially along the ROW for the existing commercial CO2 pipeline from the plant site to the sequestration site. Please revise the description to distinguish between perennial stream crossings and intermittent or ephemeral stream crossings and if these occur within existing or new ROW.

In Table S-12 regarding Biological Resources – The DEIS incorrectly suggests that primarily row crops would be lost to any new corridor construction for the Odessa site. Please revise the description to indicate that the affected area is primarily non-arable, brush lands.

The last entry in Table 2.4 on this page mentions that the proposed injection targets are a "lower interval of the Delaware Mountain Group sandstones and an upper interval of Queen formation sandstones." This is ambiguous and could be misconstrued. Please clarify that the lower target is the Delaware Mountain Group (not a lower interval of the DMG) and the upper target is the lower part of the Queen Formation.

|In Table 2-4, regarding Odessa Site Description – Same comments as identified in SUMMARY, Table S-#7 |4.

#8 In Figure 2.14, the number of injection wells and plumes shown (10) doesn't match any injection scenario. Please clarify the discrepancies.

On the last bulleted item on the page, the EIS mentions Lower Delaware Mountain Group and upper interval of Queen formation. Please clarify that the lower target is the Delaware Mountain Group (not a lower interval of the DMG) and the upper target is the lower part of the Queen Formation.

Surface Water – The DEIS suggests that the "...Odessa sites would include underground crossings of surface waters by CO2 pipelines. In the unlikely event of a CO2 pipeline leak near one of these crossings, surface water impacts could include a reduction in pH and localized high concentrations of CO2 and H2S." There will be no CO2 pipeline crossings of perennial streams, except potentially along the ROW for the existing commercial CO2 pipeline from the plant site to the sequestration site. Please revise the description to distinguish between perennial stream crossings and intermittent or ephemeral stream crossings and if these occur within existing or new ROW.

The target sequestration formation shown as "Lower Delaware Mountain Group and upper interval of the Queen Formation" is incorrect. Please clarify that these should be Delaware Mountain Group (primary) and Lower Queen Formation (secondary)

(The complete comment document submitted to DOE is shown in G10.)

- #12 Table 3-13 incorrectly indicates that "Some surface water use would occur in Odessa, Jewett, and Tuscola. Impacts of water use are likely to be more important for the Odessa Site." No surface water will be used for either the Jewett or Odessa sites. Please revise the table to remove references to Jewett and Odessa surface water use.
- #13 | TCEQ In Table E-9 regarding Air Modeling Protocol In Table E-9 for Odessa, the "annual" table lists an average Bowen Ratio value that does not seem consistent with the 12 sector average values. Please revise the table to correct the annual average Bowen Ratio value.
- #14
 #14

 TCEQ Air Modeling Protocol The DEIS lists "The nearest ambient monitors to the site and the pollutants monitored at these locations ..." and indicates that "The stations selected are in proximity to the Odessa site." It further includes Table E-12 which "presents the representative yet conservative background for these criteria pollutants for the proposed Odessa site." Please consider the following recommended monitoring locations as more representative alternatives for the Odessa site: Although Odessa and Hobbs NM sites are good choices, El Paso is not. Other sites that might be used are Carlsbad NM (NOx, O3 and PM2.5) -110 mi, Artesia NM (SO2 and NOx) -130 mi., Lawton OK (O3) 300 mi, and Big Bend (O3 and PM2.5) 200 mi.
- #15 | TCEQ In Table E-12 regarding Air Modeling Protocol The appendix lists background ambient air quality Odessa which is not consistent with the corresponding table in Volume 2, Table 7.2-2. Please revise this information to be consistent or explain the discrepancies.
- #16
 The second entry in Table 7.1-1 on this page mentions that the proposed injection targets are a "lower interval of the Delaware Mountain Group sandstones and an upper interval of Queen formation sandstones." This is ambiguous and could be misconstrued. Please clarify that the lower target is the Delaware Mountain Group (not a lower interval of the DMG) and the upper target is the lower part of the Queen Formation."
- #17 In Table 7.1-1 regarding Odessa Site Features Same comments as shown for Summary, Table S-4
- #18 In Figure 7.1-3, the number of injection wells and plumes shown (10) doesn't match any injection scenario. Please clarify discrepancies.
- #19 Affected Environments The DEIS incorrectly indicates "The proposed (Odessa) injection site is located ... approximately 3 miles (4.8 kilometers) east of Fort Stockton." Please revise the description to clarify that the outer boundary of the injection reservoir area is actually more than 8 miles from Fort Stockton, and actual injection wells will be farther.
- #20 | TCEQ Operational Impacts The DEIS notes an amount of annual mercury predicted by AERMOD to be deposited and within a certain distance from the project site. However, given the units presented, this seems to be the annual ground-level concentration predicted by AERMOD. Please revise these statements to reflect "ground-level concentrations" rather than "deposition."
- #21 The DEIS incorrectly indicates that the average annual precipitation at the Odessa site is "about 5 inches." Please revise the average annual precipitation to approximately 15 inches to more accurately reflect meteorological conditions in the area.
- #22 In Table 7.3-1 regarding Seasonal Weather Data The weather precipitation data in the table is incorrectly labeled. Please revise the table to clarify that this reflects "Average Monthly Precipitation" rather than "Precipitation."
- #23 The meaning of "sandstone carbonate" in the third paragraph is unclear. Please clarify if this is referring to sandstones and carbonates (separate units) of the Trinity Group.

(The complete comment document submitted to DOE is shown in G10.)

- #24 The meaning of the statement "The depth interval of the injection reservoir for the lower Queen Formation is between approx. 0.5 to 1.0 mile for the Delaware Mountain Group." Is unclear. Please clarify statement.
- #25 This section states that 4 wells are required for lower injection rate and 10 for higher; summary document says at least 3 wells are required for lower rate and at least 8 for higher rate. Please clarify this inconsistency.
- #26
 Wetlands The DEIS states "No areas potentially subject to Section 404 jurisdiction are located within the CO2 pipeline corridor east or west of the proposed (Odessa) power plant site." However, only one CO2 pipeline is proposed to connect to the existing pipeline located east of the plant site. This Ector County pipeline segment should not be confused with the two pipeline corridors that have been proposed coming from existing CO2 pipelines east and west of the injection reservoir in Pecos County. Please revise the text to clarify this description.
- #27 In Table 2-3 regarding Weather Information for Odessa, TX The table incorrectly labels the weather data. Please revise the table to clarify that the values represent "Average Monthly Precipitation" rather than Precipitation; and "Average Wind Speed" rather than Wind Speed for each season.
- #28 Offsite Populations The DEIS states that for the Odessa site "Fort Stockton is about 8 miles (13 kilometers) west of the injection site, although there may be a shorter distance between the nearest of the 10 injection wells and the town, depending on the exact location of the wells." Please revise the description to clarify that Fort Stockton is actually more than 8 miles from the outer boundary of the estimated maximum extent of the injection reservoir and that the exact well locations will be farther, not nearer, to the town.
- Key Factors Affecting Risk Assessment The DEIS incorrectly states that populated areas are within 8 miles of the CO2 injection site for Odessa. Please revise the description to clarify that Fort Stockton is the closest populated area and is more than 8 miles from the outer boundary of the estimated maximum extent of the projected injection reservoir and that the exact well locations will be farther, not nearer to town.

FutureGen Texas Team (Walden, Steven – Walden Consulting) (The complete comment document submitted to DOE is shown in G10.) O53.

Response to Comment #1:	Comment noted and will be included in the Administrative Record of the EIS.
Response to Comment #2:	Table S-4 has been revised as follows: "Proposed injection targets for this site include a lower interval (the Delaware Mountain Group sandstones) and an upper interval (the lower part of Queen formation sandstones)."
Response to Comment #3:	Table S-4 has been revised as follows: "The proposed injection site would be approximately 13 miles (21 kilometers) east of Fort Stockton, Texas."
Response to Comment #4:	Table S-12 and Table 3-3 were revised to specify that the 3 to 6 crossings are ephemeral draws not perennial streams.
Response to Comment #5:	Table S-12 has been revised as follows: "Up to 128.5 miles (207 kilometers) total, of which 68.7 miles (111 kilometers) within new ROW, primarily non-arable brush lands would be impacted."
Response to Comment #6:	Table 2-4 has been revised as follows: "Proposed injection targets for this site include a lower interval (the Delaware Mountain Group sandstones) and an upper interval (the lower part of Queen formation sandstones)."
Response to Comment #7:	Table 2-4 has been revised as follows: "The proposed injection site would be approximately 13 miles (21 kilometers) east of Fort Stockton, Texas."
Response to Comment #8:	Figure 2-14 shows 10 wells. This is consistent with text in Table 2-4 which states that a minimum of eight wells would be needed to support a 2.8 million tons (2.5 MMT) per year injection rate. The figure illustrates a scenario using two more wells than the minimum required to support a 2.8 million tons (2.5 MMT) per year injection rate. If Odessa were selected, the final number and position of wells will reflect more detailed site characterizations. The text also points out that a lower injection rate could require only three wells. Therefore, the text will remain as presented in the EIS.
Response to Comment #9:	The last bulleted item in Section 3.1.4 has been revised as follows: "0.4 to 1 mile (0.6 to 1.6 kilometers) for Odessa lower target (the Delaware Mountain Group) and Odessa upper target (lower part of the Queen formation)."
Response to Comment #10:	Section 3.1.7 was revised to specify the Odessa crossings are ephemeral draws not perennial streams.
Response to Comment #11:	Table 3-3 was revised as follows: "Formation: Delaware Mountain Group (primary) and Queen Formation (secondary)." Table S-12 in the Summary was also revised.

O53. FutureGen Texas Team (Walden, Steven – Walden Consulting) (The complete comment document submitted to DOE is shown in G10.)		
Response to Comment #12:	Table 3-13 has been revised as follows: "Some surface water use would occur at Tuscola."	
Response to Comment #13:	The annual average Bowen Ratio value in Table E-9 has been revised to "4.392708."	
Response to Comment #14:	The issue of representative ambient air monitoring site was discussed in detail with the Site Proponent and DOE used information from data that were available. Since there are no actual monitoring stations within the ROI of the site, it would be making more assumptions as to the representativeness of any monitoring station that would be chosen. As part of the air permitting process, it would be more appropriate to consider monitoring at the site, if it is selected. Therefore, the text will remain as presented in the EIS.	
Response to Comment #15:	Table 7.2-2 was revised to be consistent with Table E-11.	
Response to Comment #16:	Table 7.1-1 has been revised as follows: "Proposed injection targets for this site include a lower interval (the Delaware Mountain Group sandstones) and an upper interval (the lower part of Queen formation sandstones)."	
Response to Comment #17:	Table 7.1-1 has been revised as follows: "The proposed injection site would be approximately 13 miles (21 kilometers) east of Fort Stockton, Texas."	
Response to Comment #18:	Figure 7.1-3 shows 10 wells. This is consistent with text in Table 7.1-1 which states that a minimum of eight wells would be needed to support a 2.8 million tons (2.5 MMT) per year injection rate. The figure illustrates a scenario using two more wells than the minimum required to support a 2.8 million tons (2.5 MMT) per year injection rate. If Odessa were selected, the final number and position of wells will reflect more detailed site characterizations. The text also points out that a lower injection rate could require only three wells. Therefore, the text will remain as presented in the EIS.	
Response to Comment #19:	Text in Tables 7.1-1, 2-4, and S-4 was revised. The following sentence was added: "The proposed injection site would be approximately 13 miles (21 kilometers) east of Fort Stockton, Texas."	
Response to Comment #20:	DOE concurs with the comment and thus, Section 7.2.3.2 was revised to read "would result" rather than "would be deposited."	
Response to Comment #21:	Precipitation data from the monitoring station at Penwell was consulted. This indicated the annual average rainfall of 13.2 inches per year. Subsequently, the text in Section 7.3.2.1 was revised to: "Average annual precipitation is about 13 inches (33 centimeters) (at Penwell), and measurable precipitation occurs about 64 days per year."	

NOVEMBER 2007 13-482

O53. FutureGen Texas Team (Walden, Steven – Walden Consulting) (The complete comment document submitted to DOE is shown in G10.)	
Response to Comment #22:	Table 7.3-1 was revised as requested, changing the label from: "Average Monthly Precipitation" to "Average Precipitation" (e.g., total seasonal average). As indicated in the Response to Comment No. 21, data from the monitoring station at Penwell was used, resulting in an annual average rainfall of approximately 13 inches per year.
Response to Comment #23:	Section 7.4.2.1 was revised as follows: "Cretaceous-aged carbonates and sandstone that are approximately"
Response to Comment #24:	The text cited in the comment was deleted based on its being unclear and unessential.
Response to Comment #25:	Section 7.4.2.3 was revised as follows: "Numerical modeling results indicate that a minimum of three wells would be required to support the proposed injection rate for the lower injection rate and a minimum of eight wells for the higher rate."
Response to Comment #26:	Section 7.8.2.1 was revised as follows: "No areas potentially subject to Section 404 jurisdiction are located within the CO ₂ pipeline corridor east of the proposed power plant site that would connect to the existing CO ₂ pipeline."
Response to Comment #27:	Table 2-1 in the revised Risk Assessment regarding Summary of Surface and Subsurface Features of Four Candidate Sites was revised under: "climate" to show the headings "Average Seasonal Daily Temperatures", "Average Seasonal Precipitation" and "Annual Precipitation" and values were updated accordingly. Specifically, annual precipitation was revised to 42.6 inches for Jewett and 14.9 inches for Odessa.
Response to Comment #28:	The Response and the text has been revised in Section S-4, Table S-4; Section 2.4.4, Table 2-4; Section 7.1.3, Table 7.1-1 of the EIS; and Section 4.3.1.2 in the Risk Assessment as follows: "The proposed Odessa Sequestration Site area is located in a semi-arid, sparsely populated area adjacent to (i.e., north and south of) I-10 in Pecos County, Texas. The proposed injection site is located on an approximately 42,320-acre (17,126-hectare) property approximately 58 miles (93.3 kilometers) south of the proposed Odessa Power Plant Site, and approximately 13 miles (21 kilometers) east of Fort Stockton, Texas."
Response to Comment #29:	The specific locations for the injection wells have not been selected. However,

NOVEMBER 2007 13-483

the potential location of the closest well is 13 miles from Fort Stockton.

O54. FutureGen Illinois Team (Swager, Ronald – Patrick Engineering)

(The complete comment document submitted to DOE is shown in G8.)

Tornado frequency

"The Odessa region has the lowest historical tornado activity, with one tornado greater than F1 intensity occurring every 200 years."

Section 7.3.2.2 of the EIS reports 7 tornadoes of intensity F1 or greater in Ector county in the last 56 years. That is certainly a higher rate than one every 200 years. Was the same methodology used for all four sites to obtain a predicted tornado frequency?

O54. FutureGen Illinois Team (Swager, Ronald – Patrick Engineering)

(The complete comment document submitted to DOE is shown in G8.)

Response to Comment #1:

The DEIS included tornado information from both the EIVs and from NOAA. However, to ensure consistency, the EIS has been revised so that tornado data is based solely on NOAA sources and not information in the EIVs. The same methodology was applied to each site: 1) a query of the NOAA database was performed on a county basis (e.g., Ector County) for the 57.3 year time interval between January 1950 and March 2007; 2) the land area of the county was determined from a web search; 3) the number of F1 or higher tornadoes per 50 years (possible operating timeframe of the power plant) was calculated for each county (total multiplied by (50/57); 4) to be able to compare the normalized tornado frequency for each candidate site across the same amount of land area (to account for differences of the sizes of the counties), the average area of the counties was calculated (850 square miles); and 5) the normalized tornado frequency over 50 years was estimated for a standardized 850 square mile area by multiplying the number in step 3 by 850 sq. mi divide by the/county area in sq.mi.).

O55. City of Coahoma (Read, Bill) CITY OF COAHOMA

P.O. Box 420 Coahoma, Texas 79511-0420 Phone (432) 394-4287

May 17, 2007

Mark L. McCoy NEPA Document Manager for the FutureGen Project National Energy Technology Laboratory U.S. Department of Energy P.O. Box 880 Morgantown, WV 26507-0880

RE: FutureGen site proposal - Odessa, Texas

Dear Mr. McCoy:

I wrote to you by letter dated April 24, 2006, on behalf of the City of Coahoma, Texas, concerning our support of Odessa, Texas, as the site for the FutureGen Project. The purpose of this letter is to renew our support of Odessa as the site for this project. The citizens of Coahoma believe that Odessa would be the ideal community for this vital research project and in fact all of the 250,000 residents of the Permian Basin region of Texas look forward to hosting this project.

We understand that Odessa has committed all necessary resources to insure the success of this project and that Odessa will continue to provide all necessary support in the future.

West Texas in general, and Odessa in particular, has all the technical expertise and skilled personnel necessary to support this project, and the citizens of Coahoma are confident that the entire country will benefit from the location of this important project in Odessa, Texas.

Yours very truly,

City of Coahoma

By: Bill Read, Mayor

cc: Michael J. Mudd CEO, FutureGen Alliance International Square 1875 I Street, NW 5th Floor Washington, DC 20006

November *2007* 13-486

#1

O55. City of Coahoma (Read, Bill)

Response to Comment #1:

Comment noted and will be included in the Administrative Record of the EIS.

O56. Sivalls, Inc. (Sivalls, C. Richard)



May 22, 2007

Mr. Mark L. McKoy NEPA Document Manager for the Futuregen Project National Energy Technology Laboratory U.S. Department of Energy P.O. Box 880 Morgantown, WV 26507-0880

Dear Mr. McKoy:

We in Odessa, TX are excited and ready to insure the success of the Futuregen Project if and when Odessa is selected as the site for the project. With a long history of oil and gas development in the Permian Basin area we have the expertise to aid in the research, construction, and support for the Futuregen Project.

A skilled workforce is here and the infrastructure of manufacturing, supply, and support services are readily available. A long oil patch history of handling and using CO2 is also within our area of expertise. The community wholeheartedly supports the prospect of the Futuregen Project and welcomes the opportunity to show the country and the world of our knowledge and capabilities.

We are proud to be a finalist in the site selection process and are eager to show you what we can do.

Very truly yours,

Sivalls, Inc.

C. Richard Sivalls, P.E.

President

cc: Michael J. Mudd Chief Executive Officer Futuregen Alliance International Square 1875 I Street, NW, 5th Floor Washington, DC 20006

Sivalls, Inc. • Box 2792 • Odessa, Texas 79760 • 432/337-3571

#1

O56. Sivalls, Inc. (Sivalls, C. Richard)

Response to Comment #1:

Comment noted and will be included in the Administrative Record of the EIS.

O57. Raymond James Financial Services, Inc. (McCall, Peggy)

FINANCIAL SERVICES, INC.

May 24, 2007

Mr. Mark L. McKoy NEPA Document Manager for the Futuregen Project National Energy Technology Laboratory U.S. Department of Energy P.O. Box 880 Morgantown, WM 26507-0880

RE: Futuregen Site Proposal

Dear Mr. McKoy:

I would like to emphasize the comments sent to you by Mr. Tom McMinn, a friend who has urged me to write to you;

"You will not find a community more squarely behind the Futuregen project than Odessa, Texas". Not only does this community offer the support for this project in terms of community cooperation, but in also in the areas of skilled labor and technical expertise.

Our local Optimist Club had the honor of listening to a presentation by Jill Sparkman, representative for the committee to bring Futuregen to our area. She and her group have tirelessly coordinated efforts both on a State and National Level. Her presentation drove home the advantages our area has in making this project a success and demonstrated the capacity for mutual growth. West Texas remains committed to the growth and diversification of the energy industry.

I add my name to the many in the West Texas area who ask that you consider the Penwell, Texas site as a finalist in the location of the Futuregen project.

Sincerely,

Peggy McCall Financial Advisor

Cc: Michael J. Mudd

BANK ONE BUILDING 3800 E. 42ND ST., SUITE 330 ODESSA, TEXAS 79762 432.367.5500 FAX 432.368.4145 TOLL FREE 888.797.4141

November *2007* 13-490

#1

O57. Raymond James Financial Services, Inc. (McCall, Peggy)

Response to Comment #1:

Comment noted and will be included in the Administrative Record of the EIS.

May 24, 2007

Mr. Mark L. McKoy NEPA Document Manager National Energy Technology Laboratory U.S. Department of Energy P.O. Box 880 Morgantown, WV 26507-0880

Dear Mr. McKoy:

Having followed the process for establishing the FutureGen Project, I am pleased to support the bid of Odessa, Texas, to become the final site.

Although San Angelo is approximately 120 miles from Odessa, our sparsely populated region of West Texas is closely interconnected economically, and the FutureGen Project would undoubtedly benefit San Angelo and all of the other communities in West Texas. More germane to your needs, everything that I have read and heard indicates that Odessa is strongly committed to the project, willing to provide the community resources to help make the project succeed, and rich in the technical and workforce skills required for an undertaking of this magnitude.

While San Angelo is working to establish itself in the wind-power energy sector, we are equally excited about the prospects of Odessa, the center of the Permian Basin oil industry, hosting the nation's and the world's first zero-emissions fossil fuel plant.

Please include our support for Odessa as you give every possible consideration to Odessa for the location of the FutureGen Project.

Sincerely.

Phil Neighbors, CCE

President

cc: Michael J. Mudd

San Angelo Chamber of Commerce 418 West Ave. B San Angelo, TX 76903 www. sanangelo.org Bus: 325.655.4136 Fax: 325.658.1110

#1

O58. San Angelo Chamber of Commerce (Neighbors, Phil)

Response to Comment #1: Comment noted and will be included in the Administrative Record of the EIS.

O59. Odessa College (Williams, Gregory D.)



201 W. University • Odessa, Texas 79764 (432) 335-6400

May 22, 2007

Mr. Mark L. McKoy NEPA Document Manager for FutureGen Project National Energy Technology Laboratory U. S. Department of Energy P. O. Box 880 Morgantown, WV 26507-0880

Re: FutureGen Site Proposal / Odessa, Texas

Dear Mr. McKoy:

I am writing today to once again express the support of Odessa College for the FutureGen project. We are confident that Odessa is the perfect host community for this vital DOE research project. I can assure you that the 250,000 residents of the Permian Basin region look forward to and are excited by the possibility of hosting FutureGen.

Our community has committed all necessary resources to make the project a success, and we will continue to provide anything you need in the future. Additionally, Odessa College and its Board of Trustees stand strongly behind the project and will offer any and all appropriate services to the FutureGen team.

Texas is the epicenter of the global energy industry, and the technical expertise, skilled workforce, and community support we offer are unparalleled. We are eager to collaborate with all those involved in this history making project.

Sincerely.

#1

Gregory D. Williams, Ed.D.

President

c: Michael J. Mudd Chief Executive Officer FutureGen Alliance International Square 1875 I Street, NW 5th Floor Washington, DC 20006

O59. Odessa College (Williams, Gregory D.)

Response to Comment #1:

Comment noted and will be included in the Administrative Record of the EIS.

O60. Samaritan Cousneling Center of West Texas, Inc. (Jones, Margaret T.)



Samaritan Counseling Center of West Texas, Inc.

10008 WCR 116 • P.O. Box 60312 Midland, Texas 79711-0312 432/563-4144 • 800/329-4144 Fax 432/561-8611 www.samaritanccwtx.org

EXECUTIVE DIRECTOR
Margaret T. Jones

BOARD OF DIRECTORS

Midland
Jann Bash
J. Kip Boyd
Monsignor Larry Droll
Jerry Hertel
Edna Hibbitts
Dean Jarrett
Julie LeMond
Carolyn Rhode, M.D.
Charles Swift

Odessa
Gayle Carlton
Brenda Denton
Holly Hardin
Rev. Cheryl-Homsher
Tatum Hubbard
Kristi Muñoz
Christopher C. Plpes
Terry Richey
The Hon. Stacy Trotter

Big Spring Pamela Steel

CONSULTANTS Gregory W. Bartha, MD Wilbur Lineback, MD Perry Marchioni, Ph.d

CLINICAL STAFF
Becky Cagle, LPC
Amanda Cochran, LPC-S
Brian Edwards, LPC, LCDC
Alexandria Rose, LPC
Thomas W. Wynne, LCSW

April 26, 2007

RE: FutureGen Site Proposal -Odessa, Texas

Mr. Mark L. McKoy NEPA Document Manager for the FutureGen Project National Energy Technology Laboratory U.S. Department of Energy P. O. Box 880 Morgantown, WV 26507-0880

Dear Mr. McKoy,

As the leading outpatient, faith-based counseling center in the Permian Basin, the Samaritan Counseling Center of West Texas, Inc., strongly supports the location of the U.S. Department of Energy FutureGen Project in Odessa, Texas.

Serving the Permian Basin for over 34 years, Samaritan will play a role in providing quality counseling services by a team of master's level, state licensed therapists to complement the lives of the FurtureGen employees and families that will find a new home in the Permian Basin. The Center is just one of many quality of life components that will make Odessa THE location of choice for The Project. Our workforce, climate, economy, educational opportunities with the University of Texas at the Permian Basin and "can do" attitude of the Odessa Chamber of Commerce and the FutureGen Task Force of West Texas are additional enhancements.

The citizens of the Permian Basin stand united in their support of the FutureGen Project and will offer our endorsement and support in any way we can. The resources have been committed to ensure that FutureGen will be a very successful endeavor if Odessa is the selected site.

This community stands ready to assist the DOE and the Alliance in whatever way is needed. Look forward to working with you.

Sincerely yours,

Margaret T. Jones

Executive Director

CC Michael J. Mudd, CEO of FutureGen Alliance

#1

#2

#1

NOVEMBER 2007

13-496

O60. Samaritan Cousneling Center of West Texas, Inc. (Jones, Margaret T.)		
Response to Comment #1:	Comment noted and will be included in the Administrative Record of the EIS.	
Response to Comment #2:	Comment noted and will be included in the Administrative Record of the EIS.	

NOVEMBER 2007 13-497

O61. Pecos Economic Development Corp. (Burkholder, Mike A.)



PECOS ECONOMIC DEVELOPMENT CORP.

MIKE A. BURKHOLDER, PRESIDENT!

P.O. BOX 1493 ♦ PECOS, TX 79772 ♦ Ph. (432) 445-9960, (432) 445-4929, Fax (432) 445-9945 ♦ E-mail: pecosedcorp@cebridge.net

April 19, 2007

Mark L. McKoy NEPA Document Manager for the FutureGen Project National Energy Technology Laboratory U.S. Department of Energy P.O. Box 880 Morgantown, WV 26507-0880

Re: FutureGen Site Proposal/ Odessa, Texas

Dear Mr. McKoy,

Pecos, Texas is located 70 miles west of Odessa but we share a great number of mutual interests. People from here do a lot of their shopping, health care, and work in Odessa so what is good for them is good for us. We are experiencing a huge surge in fossil based energy exploration in our area at this time and it is facilitated by the vast technological, intellectual, and financial resources of that community. In a lifetime of observing the pioneering spirit of the Permian Basin Community and the Get The Job Done attitude of our people, FutureGen is a nobrainer when selecting Odessa as the site for this monumental project.

Pecos, and every one of the communities within major portion of West Texas with whom I have talked, supports this initiative. The expertise, resources, and energy required for making FutureGen a success have been pledged by our citizens.

BRING ON THE JOB!

Cc: Michael J. Mudd

Cordiall

Chief Executive officer FutureGen Alliance International Square 1875 I Street, NW

5th Floor

Washington, DC 20006

#1

O61. Pecos Economic Development Corp. (Burkholder, Mike A.)

Response to Comment #1: Comment noted and will be included in the Administrative Record of the EIS.

O62. Ector County Independent School District (Sollis, Wendell)



ECTOR COUNTY INDEPENDENT SCHOOL DISTRICT
Phone: (432) 332-9151 • Fax: (432) 335-8984
P.O. Box 3912 • 802 N. Sam Houston Ave • Odessa, Texas 79760
www.ector-county.k12.tx.us

April 23, 2007

Mr. Mark L. McKoy NEPA Document Manager for the FutureGen Project National Energy Technology Laboratory U.S. Department of Energy PO Box 880 Morgantown, W. VA. 26507-0880

RE: FutureGen Site Proposal/Odessa, Texas

Dear Mr. McKoy:

I am writing today to express again our support for the FutureGen project. We are confident that Odessa is the perfect host community for this vital DOE research project. I can assure you that the 250,000 residents of the Permian Basin region look forward to hosting FutureGen.

We have committed all necessary resources to make this project a success, and we will continue to provide anything you need in the future.

Texas is the epicenter of the global energy industry, and the technical expertise, skilled workforce, and community support we offer are unparalleled. We are eager to collaborate with all those involved in the FutureGen Initiative.

Sincerely,

#1

Wendell Sollis

Superintendent of Schools

C: Michael J. Mudd, Chief Executive Officer FutureGene Alliance - International Square 1875 I Street, NW - 5th Floor Washington, DC 20006

O62. Ector County Independent School District (Sollis, Wendell)

Response to Comment #1:

Comment noted and will be included in the Administrative Record of the EIS.



April 23, 2007

Mark L. McKoy NEPA Document Manager for the FutureGen Project National Energy Technology Laboratory U.S. Department of Energy PO Box 880 Morgantown, WV 26507-0880

Dear Mr. McKoy:

I am once again writing to express my support for the FutureGen project to be located in Odessa, TX. Odessa is the perfect location for this important DOE research project. I can assure that the entire Texas High Ground region supports and looks forward to having the FutureGen in Odessa. Odessa and the region have committed the necessary resources to make the project successful, and will continue to do so in the future.

Odessa Texas is a key component in the global energy industry, with technical expertise, skilled workforce and community support. They are eager to collaborate with all those involved in the FutureGen Initiative.

Sincerely,

11/1/1

City of Levelland

Mayor

cc: Michael J. Mudd Chief Executive Officer FutureGen Alliance International Square 1875 I Street, NW 5th Floor Washington, DC 20006

Discover a Texas Treasure

1709 Avenue H • P.O. Box 1010 • Levelland, TX 79336 • (806) 894-0113 • Fax (806) 894-0119

#1

O63. City of Levelland (Bradley, Hugh)

Response to Comment #1:

Comment noted and will be included in the Administrative Record of the EIS.

O64. Meteor Crater Friends, Inc. (Rodman, Thomas E.)

Meteor Crater Friends, Inc. 620 North Grant Avenue Suite 1204 Odessa, Texas 79761 (432) 332-1666 FAX (432) 332-1667

May 3, 2007

Mr. Mark L. McKoy NEPA Document Manager for the FutureGen Project National Energy Technology Laboratory U.S. Department of Energy P.O. Box 880 Morgantown, WV 26507-0880

RE: FutureGen Site Proposal / Odessa, Texas

Dear Mr. McKoy:

Meteor Crater Friends, Inc. a support group for the Odessa Meteor Crater and Museum, enthusiastically support FutureGen coming to the Odessa area.

The Odessa Meteor Crater, a meteorite impact site, is within a few miles of the proposed FutureGen location. It was formed some 63,000 years ago by impact of an iron meteorite estimated to weigh some 250 tons.

Like FutureGen, the Odessa Meteor Crater is on the cutting edge of scientific research. Personnel from Texas A&M, Texas University and Alabama University are currently considering the possibility of the Odessa Crater being formed by a low angle impact resulting in a glancing blow with some material rebounding back into outer space. This is the first crater to be so considered.

We know FutureGen personnel will find the Crater of great scientific interest, and we look forward to welcoming them into our community of the Permian Basin.

Respectfully submitted,

Thomas E. Rodman, Fellow

The Meteoritical Society

cc: Michael J. Mudd Chief Executive Officer FutureGen Alliance International Square 1875 I Street, NW 5th Floor Washington, DC 20006

TER/hh

#1

O64. Meteor Crater Friends, Inc. (Rodman, Thomas E.)

Response to Comment #1: Comment noted and will be included in the Administrative Record of the EIS.

May 4, 2007

Mark L. McKoy
NEPA Document Management for the FutureGen Project
National Energy Technology Laboratory
U.S. Department of Energy
P.O. Box 880
Morgantown, WV 26507-0880

Reference: FutureGen Site Proposal - Odessa Texas

Dear Mr. McKoy:

In regards to the referenced caption above, the following comments are offered.

As one of the Affordable Housing Providers of the City of Odessa Texas, this letter is written to offer our support of the FutureGen Project for this community.

Our community has committed the necessary resources to ensure the success of FutureGen and we are prepared to commit even more if the award is granted to us. We have the support of the entire Permian Basin; we are ready, willing and able to assist the DOE and Alliance in whatever way that is deemed appropriate. Also, because of the groundwork that has already been laid since the shortlist announcement, we will make it a priority to see that your arrival this fall will be as seamless as possible.

Thank you in advance for your assistance and if further information is needed or required, please so advise.

As always, I remain.

Sincerely,

Bernadine H. Spears Executive Director

Odessa Housing Authority

xc:

Michael J. Mudd, CEO of the Alliance

Chuck McDonald, McDonald Public Relation, Inc.

OHA Board of Commissioners

Housing Authority City of Odessa

City of Odessa P. O. DRAWER 154 / ODESSA, TX. 79760 / OFF. (432) 333-1088 / FAX (432) 337-8712

#1

O65. City of Odessa Housing Authority (Spears, Bernadine H.)

Response to Comment #1:

Comment noted and will be included in the Administrative Record of the EIS.

McHINN'S Furniture

May 17, 2007

RE: Futuregen Site Proposal - Odessa, Texas

Mr. Mark L. McKoy NEPA Document Manager for the Futuregen Project National Energy Technology Laboratory U.S. Department of Energy P.O. Box 880 Morgantown, WV 26507-0880

Dear Mr. McKoy:

You will not find a community more squarely behind the Futuregen project than Odessa, Texas. In my business, and also in my capacity as President of the Odessa Development Corporation, I come in contact with large and diverse groups of citizens on a daily basis. I can truly say I have yet to find a resident from this area that has anything but glowing praise for the Futuregen project.

Mr. McKoy, all the pieces are in place in Odessa to make the Futuregen project not only a reality, but a tremendous success. We have the skilled workforce, the technical expertise, and most importantly an unprecedented level of community cooperation. We are committed to provide all the support the Alliance requires to locate here.

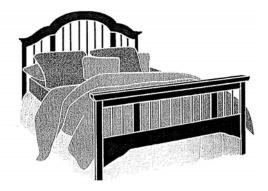
We are proud to have been chosen as a finalist, and are eager to prove that we represent your best choice for the final site for this crucial project.

Sincerely,

Tom McMinn President

cc: Michael J. Mudd Chief Executive Officer Futuregen Alliance International Square 1875 I Street, NW 5th Floor Washington, DC 20006

3323 Andrews Hwy. • Odessa, Texas 79762 432-550-2338 • 1-800-223-6852 Email: askus@mcminns.com



#1

O66. McMinn's Furniture (McMinn, Tom)

Response to Comment #1:

Comment noted and will be included in the Administrative Record of the EIS.

O67. Office of the County Judge (Leck, Bonnie)

OFFICE of the COUNTY JUDGE BONNIE LECK ~ WINKLER COUNTY



P.O. Drawer Y Kermit, TX 79745 (432) 586-6658 Fax (432) 586-3223

Vida Simpson Administrative Assistant

May 14, 2007

Mr. Mark L. McKoy NEPA Document Manager for the FutureGen Project National Energy Technology Laboratory U.S. Department of Energy P.O. Box 880 Morgantown,WV 26507-0880

RE: Odessa FutureGen Project

Dear Mr. McKoy:

Please accept this letter as my hope that you will favorably consider the selection of the City of Odessa, County of Ector, Texas as the site for the FutureGen Project. Placing this Project in the Permian Basin of Texas will prove to be of benefit to FutureGen and this area. Winkler County borders Ector County and has joined with them in encouraging your support for this proposal.

There is an extremely diversified workforce in this area that has risen to the challenges of the oil and gas industries for many years. The citizens of this area desire new industries that offer stability and will utilize the talents developed by the West Texas economy. Our young people are choosing the field of energy as their field of study and employment, and we foresee a workforce that will be available now and in the future.

We believe that this area of West Texas offers the benefits that this project requires and the community support that is evident from all areas of the Permian Basin.

Very truly yours,

Bonnie Leck County Judge

Winkler County, Texas

BL/vs

CC: Mr. Hoxie Smith, Midland College PPDC

#1

November 2007

O67. Office of the County Judge (Leck, Bonnie)

Response to Comment #1:

Comment noted and will be included in the Administrative Record of the EIS.

O68. Ector County Health Department (Solla, Gino)

ECTOR COUNTY HEALTH DEPARTMENT 221 N. TEXAS ODESSA, TEXAS 79761



TELEPHONE AREA CODE (432) 498-4141 FAX 498-4143

ECTOR COUNTY, TEXAS

May 7, 2007

Mr. Mark L. McKoy NEPA Document Manager for the FutureGen Project National Energy Technology Laboratory U.S. Department of Energy P.O. Box 880 Morgantown, WV 26507-0880

Dear Mr. McKoy,

The City of Odessa/Ector County along with the Permian Basin and even southwest New Mexico are very excited at prospect of hosting this most important energy project. The entire Permian Basin is committed to working together to bring this project to our area.

The Permian Basin is a leader of CO2 technology use for the purpose of enhanced oil recovery. This project will allow us to show that we have the expertise in carbon dioxide to utilize our oil and coal resources in a more responsible way.

We feel that our site near Penwell offers the best value for the federal-private initiative due to the fact that we have safely used carbon dioxide for 30 years. We also have the infrastructure in place for its use and experienced people to do the work.

The State of Texas as well as the City of Odessa/Ector County have taken measures to ensure that FutureGen is a success and are committed to making the Permian Basin the perfect site for the project.

Our community welcomes the opportunity to be a part of this selection process. If I can be of any assistance to you please do not hesitate to contact me.

Sincerely,

Gino Solla, Director

Ector County Health Department

ECTOR COUNTY IS AN EEO / AA EMPLOYER

#1

O68. Ector County Health Department (Solla, Gino)

Response to Comment #1:

Comment noted and will be included in the Administrative Record of the EIS.

O69. Medical Center Hospital (Webster, William)



yourhospital yourchoice

P.O. Box 7239 Odessa, Texas 79760-7239 (432) 640-4000 www.mchodessa.com

ADMINISTRATION

William Webster, FACHE Chief Executive Officer (432) 640-2404 (432) 640-2494 (fax) bwebster@echd.org

April 30, 2007

Mr. Mark L. McKoy NEPA Document Manager for the FutureGen Project National Energy Technology Laboratory U.S. Department of Energy P.O. Box 880 Morgantown, WV 26507-0880

Re: FutureGen Site Proposal/Odessa, TX

Dear Mr. McKoy:

I am writing to express once again, Medical Center Hospital's (MCH) support for the FutureGen project. We are confident that Odessa is the perfect host community for this vital DOE research project. I can assure you that the 250,000 residents of the Permian Basin region look forward to hosting FutureGen.

Medical Center Hospital of Odessa, Texas, is a Lead Level III Trauma Facility and a full-service, general, acute-care hospital, which serves as the primary referral center for the seventeen county Permian Basin region of West Texas. Our CareStar emergency flight service which began in June 2003, provides emergency helicopter service within a 150 mile radius. MCH is in close proximity to the proposed FutureGen site and would be available to provide emergency services to the employees and contractors at the site.

We have committed all necessary resources to make this project a success and will continue to provide support in the future. The groundwork we have laid since the shortlist announcement will make your arrival this fall as seamless as possible.

Texas is the epicenter of the global energy industry. The technical expertise, skilled workforce and community support we offer are unparalleled. Our community is eager to collaborate with all those involved in the FutureGen initiative.

Sincerely,

Cc:

William Webster, FACHE Chief Executive Officer

Michael J. Mudd, Chief Executive Officer

FutureGen Alliance International Square 1875 I Street, NW, 5th Floor Washington, DC 20006

NOVEMBER 2007 13-514

#1

#2

#1

O69.	Medical Center Hospital (Webster, William)
Response to Comment #1:	Comment noted and will be included in the Administrative Record of the EIS.
Response to Comment #2:	Comment noted and will be included in the Administrative Record of the EIS.

INTENTIONALLY LEFT BLANK

Texas – Both Sites Table of Comments

TX1.	Trainor, Eileen	13-519
TX2.	Calhoun County Resource Watch (Wilson, Diane)	13-521
TX3.	Sembritzky, David	13-523
TX4.	Texas Department of Transportation (Barta Jr., James P.)	13-525
TX5.	FutureGen Texas Team (Walden, Steven – Walden Consulting) (The complete	
	comment document submitted to DOE is shown in G10.)	13-527
TX6.	Illinois State Federation of Labor and Congress of Industrial Organizations	
	(Carrigan, Michael T.)	13-531
TX7.	FutureGen Illinois Team (Swager, Ronald – Patrick Engineering) (The complete	
	comment document submitted to DOE is shown in G8.)	13-533
TX8.	Texas Commision on Environmental Quality (Weber, Thomas W.)	13-535

Commentor (Alphabetical)	Commentor #
Calhoun County Resource Watch (Wilson, Diane)	TX2
FutureGen Illinois Team (Swager, Ronald – Patrick Engineering)	TX7
FutureGen Texas Team (Walden, Steven – Walden Consulting)	TX5
Illinois State Federation of Labor and Congress of Industrial Organizations (Carrigan, Michael T.)	TX6
Sembritzky, David	TX3
Texas Commision on Environmental Quality (Weber, Thomas W.)	TX8
Texas Department of Transportation (Barta Jr., James P.)	TX4
Trainor, Eileen	TX1

INTENTIONALLY LEFT BLANK

TX1. Trainor, Eileen

From: Eileen Trainor [et02@rocketmail.com] Sent: Saturday, June 23, 2007 2:08 AM To: FutureGen.EIS@netl.doe.gov Subject: No More Coal in Texas

The Associated Press analyzed state-by-state emissions of carbon dioxide from 2003, the latest U.S. Energy Department numbers available.

The review shows startling differences in states' contribution to climate change. The biggest reason? The burning of high-carbon coal to produce cheap electricity.

#2 Texas, the leader in emitting this greenhouse gas, cranks out more than the next two biggest producers combined, California and Pennsylvania, which together have twice Texas' population.

#3 No more coal. We have natural resources that we are not using: solar energy, wind energy, geothermal power, power from biomass, power from methane.

You have children or nieces, nephews, God children, children of family friends. Would you burn coal in your fireplace with these people present?

If we start now, we MAY make a difference to the future health of our children in Texas.

Thank you.

Eileen Trainor 503 Picasso Drive San Marcos, TX 78666 512 353 4870

TX1. Trainor, Eileen	
Response to Comment #1:	Comment noted and will be included in the Administrative Record of the EIS.
Response to Comment #2:	Comment noted and will be included in the Administrative Record of the EIS.
Response to Comment #3:	DOE oversees numerous projects that are investigating and supporting a wide variety of renewable energy generation technologies, including wind, solar and hydro. However, the particular goal of the FutureGen Project is to demonstrate an advanced power generation facility based on fossil fuels, specifically coal. Hence, technologies that would not be based on coal use are not within the scope of the FutureGen Project.

TX2. Calhoun County Resource Watch (Wilson, Diane)

From: WilsonAlamobay@aol.com **Sent:** Thursday, June 21, 2007 2:56 PM **To:** FutureGen.EIS@netl.doe.gov

Subject: Comments on the proposed Future Gen Project, DEIS

I am a citizen and President of an environmental group. We are concerned about clean air in Texas. Due to our extremely low air quality, we are not interested in the addition of ANY coal related plants in Texas no matter what form they may take. In light of the recent approval of the Oak Grove plant, one of the dirtiest plants in the country that will significantly deteriorate further our currently unacceptable air quality, action must escalate if there is to be any hope of protecting the air and water of Texas. We oppose any and all additions of coal technology as it has become abundantly clear that the powers designed to protect us have failed. As citizens we want clean alternative energy development such as wind and solar power generation. Just the mining of coal destroys and pollutes our land.

Thank you very much Diane Wilson Calhoun County Resource Watch Box 1001 Seadrift, Texas 77983t

TX2. Calhoun County Resource Watch (Wilson, Diane)

Response to Comment #1:

Oak Grove is addressed in Section 3.3.3.2 and Section 3.3.4.2 of the EIS.

Additionally, DOE oversees numerous programs that are investigating and supporting a wide variety of renewable energy generation technologies, including winds, solar and hydro. However, the particular goal of the FutureGen Program is to demonstrate an advanced power generation facility based on fossil fuels, specifically coal, and will use state-of-the-art technologies to minimize air emissions. Technologies that would not be based on coal use are not within the scope of this EIS. Therefore, the text will remain as presented in the EIS.

TX3. Sembritzky, David

From: David Sembritzky [sembritzky@iname.com]

Sent: Thursday, June 21, 2007 2:05 PM
To: FutureGen.EIS@netl.doe.gov

Subject: Solar power

To Whom it May Concern,

#1 |Solar power is the only way to go!

Sincerely, David

David Sembritzky 3349 Wilshire Ave Grapevine, Texas 76051-8727 sembritzky@iname.com

(817) 416-4234 (H) (817) 280-3786 (W) (817) 278-3786 (FAX)

TX3. Sembritzky, David

Response to Comment #1:

DOE oversees numerous projects that are investigating and supporting a wide variety of renewable energy generation technologies, including wind, solar and hydro. However, the particular goal of the FutureGen Project is to demonstrate an advanced power generation facility based on fossil fuels, specifically coal. Hence, technologies that would not be based on coal use are not within the scope of the FutureGen Project.

TX4. Texas Department of Transportation (Barta Jr., James P.)



June 13, 2007

Draft Environmental Impact Statement U.S. Department of Energy

FutureGen Project (DOE/EIS-0394D)

Mr. Mark McKoy NEPA Document Manager National Energy Technology Laboratory 3610 Collins Ferry Road P.O. Box 880 Morgantown, WV 26507

Dear Mr. McKoy:

Thank you for the opportunity to review the Draft Environmental Impact Statement (DEIS) for the Department of Energy's FutureGen project. There are no identified concerns for planned highway improvements within the State of Texas regions indicated within the DEIS. However, proposed transmission and utility lines which cross state roadways will require permits from the Texas Department of Transportation (TxDOT). Permits are obtained from the TxDOT District office in which the crossing will occur. For more information about permitting in the site specific locations, contact:

Odessa, Texas Site TxDOT Odessa District 3901 East US Highway 80 Odessa, Texas 79761 (432) 332-0501 Jewett, Texas Site TxDOT Bryan District 1300 N. Texas Avenue Bryan, Texas 77803 (979) 778-9600

If you have questions or require additional information, please contact Bryan Phillips at (512) 416-2534.

Sincercity,

James P. Barta, Jr., P.E.

Project Management Section Director Environmental Affairs Division

THE TEXAS PLAN

REDUCE CONGESTION • ENHANCE SAFETY • EXPAND ECONOMIC OPPORTUNITY • IMPROVE AIR QUALITY INCREASE THE VALUE OF OUR TRANSPORTATION ASSETS

An Fauel Opportunity Employer

NOVEMBER 2007

TX4. Texas Department of Transportation (Barta Jr., James P.)

Response to Comment #1:

The EIS addresses transportation and traffic impacts and anticipated required road improvements; for example, see Summary Table S-12. Although not specifically called out in Table C.1-3 (Permit or Approval Requirements), DOE agrees that utility road crossing permits from cognizant TxDOT District Offices may be required and, if so, would be obtained. The text will remain as presented in the EIS.

TX5. FutureGen Texas Team (Walden, Steven – Walden Consulting)

(The complete comment document submitted to DOE is shown in G10.)

In Figure S-14, the number of injection wells and plumes shown (10) doesn't match injection scenario mentioned in summary (at least 3 or 8 wells, depending on injection rate). Please clarify the discrepancies.

TCEQ - In Table S-12, regarding Air Quality – Modeling results suggest a relatively higher probability of exceedances of the SO2 PSD increments and Annual PM2.5 levels that approach the NAAQS at the Jewett site. These are higher than would be expected for the rural East Texas area. The ambient air quality data used for this analysis, described in Appendix E, indicates that all monitors are located in highly urbanized areas not representative of the Jewett area. Please consider the following recommended monitoring locations as more representative alternatives for the Jewett site: Kaufman (SO2, NOx, O3 and PM2.5) - 80 mi.- would probably be the most representative and could replace Dallas North; Fayette County (SO2, NOx, O3 and PM2.5) - 100 mi - would be good second choice and probably should be used instead of Aldine; Tyler Airport (NOx and O3) would also be acceptable; Alabama Coushatta (O3) - 90 mi. - but it has limited use do to the limited number of parameters measured.

TCEQ - In Table S-12 regarding Air Quality – The Table lists predicted concentrations from each of the four sites, and Tables E-17 and E-18 of Appendix E list the same information for Jewett and Odessa, respectively, with additional information included as footnotes to the tables. For Jewett, the 3-hr concentration is noted to be the 618th maximum concentration, and the 24-hr concentration is noted to be the 88th maximum concentration. Probabilities of exceeding the short-term SO₂ increment (both 3-hr and 24-hr) are also presented with the listed concentrations. The same approach with different ranked concentrations is also presented for Odessa (33rd maximum concentration for the 3-hr concentration). Please clarify the rationale for selecting the predicted concentrations listed for the SO₂ plant upset scenarios.

#4 Incomplete and Unavailable Information – The DEIS incorrectly suggests that the disposition of the wastewater from the on-site sanitary wastewater treatment plants for the Jewett and Odessa sites is undetermined. Please revise the information to clarify that the on-site wastewater systems will be designed according to standard industry practice to ensure that no discharge occurs.

#5 TCEQ - Under the heading, "Annual Monitoring Methods section," the DEIS incorrectly describes the LiDAR technology. Please correct sentence to read "LiDAR is an aerial technique that uses laser pulse travel times from aircraft to land surface...."

#6 In Table 3-3, regarding Summary Comparison of Impacts – Same comments as Table S-12 in SUMMARY

TCEQ - Air Quality – The DEIS indicates that "Air modeling was conducted to assess the potential for impacts to ambient air quality conditions at each site from operating the proposed power plant. Because local air quality monitoring data were not available for any of the alternative sites, monitoring data from the closest attainment area to each site were used as a surrogate data for the local background ambient air quality." Information regarding the ambient air data provided in Appendix E indicates that all of the monitoring stations are located in urban areas which are not representative of the rural plant sites in Texas. The Draft EIS then misuses the "high ambient concentrations" taken from the urban background monitors and states that the PM_{2.5} NAAQS would be approached at the proposed FutureGen sites. Please revise the Draft EIS to clarify how unlikely this scenario would be considering the very conservative estimates of ambient background concentrations. Please consider the following recommended monitoring locations as more representative alternatives for the Jewett site: Kaufman (SO2, NOx, O3 and PM2.5) - 80 mi. - would probably be the most representative and could replace Dallas North; Fayette County (SO2, NOx, O3 and PM2.5) - 100 mi - would be good second choice and probably should be used instead of Aldine; Tyler Airport (NOx and O3) would also be acceptable; Alabama Coushatta (O3) - 90 mi. - but it has limited use do

FutureGen Texas Team (Walden, Steven – Walden Consulting) TX5.

(The complete comment document submitted to DOE is shown in G10.)

to the limited number of parameters measured. Also, please consider the following recommended monitoring locations as more representative alternatives for the Odessa site: Although Odessa and Hobbs NM sites are good choices, El Paso is not. Other sites that might be used are Carlsbad NM (NOx, O3 and PM2.5) -110 mi, Artesia NM (SO2 and NOx) -130 mi., Lawton OK (O3) - 300 mi, and Big Bend (O3 and PM2.5) - 200 mi.

In Table C.1-3 regarding State and Federal Regulatory and Permitting Requirements – Table C.1-3 incorrectly indicates that 30 TAC 122 would require a state Air Operating Permit to be issued to a minor source if it is determined that a Title V operating permit under the federal CAA would not be required. Please revise the table to clarify that while 30 TAC 122 codifies the Texas rules necessary to implement the delegated federal Title V program, Texas has not established any additional state operating permit requirements not mandated by federal statute.

In Table C.1-3 regarding State and Federal Regulatory and Permitting Reguirements – Table C 1-3 cites requirements for a Hydrostatic Test Discharge Permit for Texas but does not include any similar requirement for Illinois. Please revise the table to show comparable regulatory information for both states. as applicable.

In Table C.1-3 regarding State and Federal Regulatory and Permitting Requirements – Upon delegation of #10 the NPDES program, Texas adopted the Texas Pollution Discharge Elimination System (TPDES) program. Please revise the table to reference TPDES, rather than NPDES, requirements.

In Table C.1-3 regarding State and Federal Regulatory and Permitting Requirements – Table C 1-3, in reference to Solid Waste Management, On-Site Disposal of Nonhazardous Industrial Solid Waste (30 TAC Ch. 335), inappropriately describes requirements for the permitting of hazardous waste disposal. The #11 disposal or treatment of hazardous waste is not anticipated on the FutureGen site, and associated permitting should not be applicable. Please revise the table to clarify that on-site disposal of nonhazardous waste does not require a permit in Texas.

RRC - In Table C.1-3 regarding State and Federal Regulatory and Permitting Requirements – Table C 1-3, in reference to Underground Injection Control Permit includes typographical errors. Please revise the table to change "Texas Council on Environmental Quality" to "Texas Commission on Environmental Quality" and the term "projective" of oil, gas or geothermal resources in the second sentence to "productive."

TCEQ - Air Modeling Protocol - The appendix notes that the TCEQ pre-processed AERMET data are required in AERMOD modeling analyses. These AERMET pre-processed data are not required. The meteorology used for Texas is conservative screening meteorology--predicted concentrations, particularly long-term averages, will be higher than would be expected if more refined surface roughness length values were used. An applicant can always run AERMET with the proper technical justification for representative selections of Albedo, Bowen Ratio, and surface roughness length in AERMET.

#13 Please revise the following text in section E.3.2.1:

"The Texas Commission on Environmental Quality's (TCEQ) Air Dispersion Modeling Team (ADMT) has prepared AERMOD meteorological data sets that can be used for air dispersion modeling in the state of Texas."

"The preprocessed meteorological data sets provided by TCEQ incorporate conservative values of the above three surface characteristics."

In Table 2-1 regarding Summary of Surface and Subsurface Features of Four Candidate Sites – The #14 Climate data for the Jewett and Odessa sites, labeled as "Range of Seasonal Precipitation," is incorrect and actually reflects monthly seasonal averages. Please revise the table to reflect actual annual averages. comparable to the Illinois data, of approximately 42.6 inches for Jewett and 14.9 inches for Odessa.

FutureGen Texas Team (Walden, Steven – Walden Consulting) (The complete comment document submitted to DOE is shown in G10.) TX5.

Response to Comment #1:	Figure S-14 shows 10 wells. This is consistent with text in Table S-4 which states that a minimum of eight wells would be needed to support a 2.8 million tons (2.5 MMT) per year injection rate. The figure illustrates a scenario using two more wells than the minimum required to support a 2.8 million tons (2.5 MMT) per year injection rate. If Odessa were selected, the final number and position of wells will reflect more detailed site characterizations. The text also points out that a lower injection rate could require only three wells. Therefore, the text will remain as presented in the EIS.
Response to Comment #2:	The issue of representative ambient air monitoring site was discussed in detail with the Site Proponent and DOE used information from data that were available. Since there are no actual monitoring stations within the ROI of the site, it would be making more assumptions as to the representativeness of any monitoring station that would be chosen. As part of the air permitting process, it would be more appropriate to consider monitoring at the site, if it is selected. Therefore, the text will remain as presented in the EIS.
Response to Comment #3:	DOE used the same analytical approach for all sites as described in Appendix E. As described in Appendix E, the different maximum concentrations were used to show at what stage the increments were exceeded and to calculate the probability of that exceedance occurring. Therefore, the text will remain as presented in the EIS.
Response to Comment #4:	In Section S.9.1, the text was revised as follows: "Design and construction details of the on-site wastewater systems that will employ standard industry practices to achieve zero liquid discharge at Jewett and Odessa."
Response to Comment #5:	Text in Section 2.5.2.2 has been revised as follows: "LiDAR is an aerial technique that uses laser pulse travel times from an aircraft to the land surface to obtain high resolution topography data."
Response to Comment #6:	Table 3-3 was revised to reflect changes made to Table S-12 in the Summary.
Response to Comment #7:	The issue of representative ambient air monitoring site was discussed in detail with the Site Proponent and DOE used information from data that were available. Since there are no actual monitoring stations within the ROI of the site, it would be making more assumptions as to the representativeness of any monitoring station that would be chosen. As part of the air permitting process, it would be more appropriate to consider monitoring at the site, if it is selected. Therefore, the text will remain as presented in the EIS.
Response to Comment #8:	Table C.1-3 was revised as requested. In Table C.1-3, the description for the Air Operating Permit was changed to read: "Required for non-major sources designated by EPA, through rulemaking, and as specified by federal requirements. If EPA designated the FutureGen facility as a non-exempt, non-major source, it would be required to obtain a federal, not a state, operating permit. Texas has no State Operating Permit program."

TX5. FutureGen Texas Team (Walden, Steven – Walden Consulting) (The complete comment document submitted to DOE is shown in G10.)		
Response to Comment #9:	Table C.1-3 was revised as requested. Text for Hydrostatic Test Discharge Permit was added under Illinois State Permitting as follows: "NPDES Temporary Discharge Permit (General Forms 1 and 2E and Form ILG67)."	
Response to Comment #10:	Table C.1-3 was revised to reference TPDES, not NPDES, requirements.	
Response to Comment #11:	Table C.1-3 was revised as requested. The words "permitting under" were replaced with "requirements of."	
Response to Comment #12:	Table C.1-3 has been revised as follows: "Authorization from the Texas Commission on Environmental Quality is required for injection below the base of usable quality water and that is not productive of oil, gas, or geothermal resources."	
Response to Comment #13:	Although not a regulatory requirement the AERMET data is required by the AERMOD modeling software for a complete analysis. The text was modified as requested to provide clarity and better describe the state's role in the modeling data.	
Response to Comment #14:	Table 2-1 in the revised Risk Assessment regarding Summary of Surface and Subsurface Features of Four Candidate Sites was revised under "climate" to show the headings: "Average Seasonal Daily Temperatures," "Average Seasonal Precipitation" and "Annual Precipitation" and values were updated accordingly. Specifically, annual precipitation was revised to 42.6 inches for Jewett and 14.9 inches for Odessa.	

TX6. Illinois State Federation of Labor and Congress of Industrial Organizations (Carrigan, Michael T.)

Jul 16 07 01:58p

IL AFLCIO

2175440225

р.3

534 South Second Street Springfield, Illinois 62701-1705 217/544-4014 • FAX: 217/544-0225

July 16, 2007



55 West Wacker Drive, Suite 716 Chicago, Illinois 60601-1609 312/251-1414 • FAX: 312/251-1420

OFFICERS

Michael T. Carrigan, President Tim Drea, Secretary-Treasurer

www.ilafl-cio.org

Mr. Mark L. McKoy NEPA Document Manager P.O. Box 880 Morgantown, WV 26507-0880 Attn: FutureGen Project EIS

SENT VIA FAX: (304) 285-4403

Dear Mr. McKoy:

Following up on the formal comment made by staff member Mr. William Looby at the Tuscola Public Hearing held June 28, 2007, the Illinois AFL-CIO would like to request that the U.S. Department of Energy investigate further the wages presented by the Texas sites in the Socioeconomics portion of the Environmental Impact Statement.

Our research shows that both the Jewett and Odessa-area wages for construction trades are significantly higher than indicated in the draft EIS.

For example, using Texas Workforce Development Board statistics, construction workers in the Jewett area make anywhere from 40 percent to 90 percent more by trade that what is indicated in the EIS. In the Odessa area, the range is smaller but not by much – from 25 percent more to 90 percent by trade.

While we acknowledge Illinois is a higher wage state than Texas and the numbers will bear that out, we believe through our ample and highly skilled workforce our construction trades will make this project a complete success.

We implore the DOE to make sure the wage rates are accurate in order to provide a complete picture of what the two states have to offer. Thank you for your time and attention to this matter and don't hesitate to contact me with any questions.

Sincerely,

Michael T. Carrigan

President

ILLINOIS STATE FEDERATION OF LABOR AND CONGRESS OF INDUSTRIAL ORGANIZATIONS

ï.

A ... British

07/16/2007 03:05PM

November 2007

13-531

#1

TX6. Illinois State Federation of Labor and Congress of Industrial Organizations (Carrigan, Michael T.)

Response to Comment #1:

Wage rates included in the EIS have been reviewed and are accurate. The Davis-Bacon Wage Determination rates were used and are issued by the Department of Labor under the Davis-Bacon and related Acts. The Wage and Hour Division of the U.S. Department of Labor determines prevailing wage rates to be paid on federally funded or assisted construction projects. Therefore, the text will remain as presented in the EIS.

TX7. FutureGen Illinois Team (Swager, Ronald – Patrick Engineering)

(The complete comment document submitted to DOE is shown in G8.)

Monitoring

"Although injection-induced seismicity is unlikely, monitoring methods discussed in Section 6.4.4 would further reduce the possibility of accidentally inducing seismicity"

The referenced section 6.4.4 (7.4.4) does not exist in the EIS. In fact, no section of the document thoroughly addresses the means and methods that will be used to monitor the injected CO2 plume or to provide early detection of leaks from the CO2 pipelines and storage formations.

Wage rates

"Table 6.19-3 (7.19-3) provides 2003 average hourly wages for Freestone, Leon, and Limestone counties (Ector County) for trades that would be required for construction of the proposed project. The minimum and maximum wages for these trades were not available.

Wage rates for these areas of Texas <u>are</u> available at the Texas Workforce Commission website: http://www.tracer2.com/cgi/dataanalysis/AreaSelection.asp?tableName=Oeswage. Also, the wages sited by this source seem significantly higher than those given in the corresponding tables.

November 2007 13-533

#2

#1

TX7. FutureGen Illinois Team (Swager, Ronald – Patrick Engineering)

(The complete comment document submitted to DOE is shown in G8.)

Response to Comment #1:

The referenced Sections 4.4.4; 5.4.4; 6.4.4; and 7.4.4 were typographical errors and the correct Section reference is 2.5.2.2. A discussion of continuous monitoring methods proposed for the FutureGen Project has been inserted into Section 2.5.2.2. These monitoring methods include the use of micro-tiltmeters that would continuously record measurable changes in surface tilt from the CO₂ plume. Also, monitoring wells would be drilled to the top of the primary seal and would house a permanent microseismic array for monitoring faint earth tremors (microseisms). Therefore, these sentences have been revised in Sections 4.4.3.2; 5.4.3.2; 6.4.3.2; and 7.4.3.2 to state "Although injection-induced seismicity is unlikely, monitoring methods discussed in Section 2.5.2.2 would alert the operator of pressure build-up that could lead to induced seismicity, where appropriate remediation strategies could be employed to prevent or minimize adverse impacts."

The text describing continuous monitoring methods (including use of microtiltmeters) was added to the Response and to Section 2.5.2.2. as follows: "Continuous Monitoring Methods

A Supervisory Control and Data Acquisition (SCADA) system would continuously monitor and transmit flow rate, pressure, and temperature information from the injection wells to a central data collection point. An Eddy Covariance tower(s) would measure atmospheric CO₂ concentrations over a large area using an infrared gas analyzer and measure local meteorological variables such as wind velocity, relative humidity, and temperature. Using detectors installed at the wellheads, continuous CO₂ monitoring would also be conducted at existing wells that are within a predicted five-year plume footprint and that penetrate into the injection reservoir. An array of borehole microtiltmeters would be installed in shallow (25 foot [7.6 meter]) boreholes arranged in transects extending away from each injection well to the edge of the five-year plume footprint. The micro-tiltmeters would continuously record measurable changes in surface tilt from the CO₂ plume. Monitoring wells would be installed that contain instrumentation for continuously monitoring and recording pressure and temperature in or above the injection reservoir. Additional monitoring wells would be drilled to the top of the primary seal and would house a permanent microseismic array for monitoring faint earth tremors (microseisms)."

Response to Comment #2:

Wage rates included in the EIS have been reviewed and are accurate. The Davis-Bacon Wage Determination rates were used and are issued by the Department of Labor under the Davis-Bacon and related Acts. The Wage and Hour Division of the U.S. Department of Labor determines prevailing wage rates to be paid on federally funded or assisted construction projects. Therefore, the text will remain as presented in the EIS.

TX8. Texas Commission on Environmental Quality (Weber, Thomas W.)

Kathleen Hartnett White, Chairman Larry R. Soward, Commissioner H. S. Buddy Garcia, Commissioner Glenn Shankle, Executive Director



TEXAS COMMISSION ON ENVIRONMENTAL QUALITY

Protecting Texas by Reducing and Preventing Pollution
August 1, 2007

Mr. Mark L. McKoy NEPA Document Manager National Energy Technology Laboratory P.O. Box 880 Morgantown, WV 26507-0880

Re: TCEQ Grant and Texas Review and Comment System (TRACS) #7740, Future Gen Project (DOE/EIS-0394D)

Dear Mr. McKoy:

The Texas Commission on Environmental Quality (TCEQ) has reviewed the above-referenced project and offers following comments:

A review of the project for General Conformity impact in accordance with 40 CFR Part 93 and Title 30, Texas Administrative Code § 101.30 indicates that the proposed action is located in Ector and Leon Counties, which is currently unclassified or in attainment of the National Ambient Air Quality Standards for all six criteria air pollutants. Therefore, general conformity does not apply.

Although any demolition, construction, rehabilitation or repair project will produce dust and particulate emissions, these actions should pose no significant impact upon air quality standards. Any minimal dust and particulate emissions should be easily controlled by the construction contractors using standard dust mitigation techniques.

We do not anticipate significant long term environmental impacts from this project as long as construction and waste disposal activities are completed in accordance with applicable local, state, and federal statutes and regulations. We agree with a finding of no significant impact and have no objection to the release of funds for this project. We recommend that best management practices to control runoff from construction sites be utilized to prevent impact to surface and groundwater.

It has been determined from a review of the information provided that an Application for TCEQ Approval of Floodplain Development Project need not be filed with TCEQ. Our records show that the community is a participant in the National Flood Insurance Program and as such has a Flood Hazard Prevention Ordinance / Court Order. Accordingly, care should be taken to ensure that the proposed construction takes into account the possible Flood Hazard Areas within the community's floodplains. Please notify the community floodplain administrator to ensure all construction is in compliance with the community's Flood Hazard Prevention Ordinance / Court Order.

P.O. Box 13087 • Austin, Texas 78711-3087 • 512-239-1000 • Internet address: www.tceq.state.tx.us

November 2007 13-535

#1

#2

#3

TX8. Texas Commission on Environmental Quality (Weber, Thomas W.)

Mr. Mark L. McKoy Page 2

August 1, 2007

Re: TCEQ Grant and Texas Review and Comment System (TRACS) #7740, Future Gen Project (DOE/EIS-0394D)

Thank you for the opportunity to review this project. If you have any questions, please call Ms. Betty Thompson at (512) 239-1627.

Thomas W. Webler

Thomas W. Weber, Manager

Water Programs, Chief Engineer's Office Texas Commission on Environmental Quality

TX8. Texas Commision on Environmental Quality (Weber, Thomas W.)		
Response to Comment #1:	Comment noted and will be included in the Administrative Record of the EIS.	
Response to Comment #2:	Best management practices (BMPs) will be implemented for the FutureGen Project. Table 3-14 lists BMPs to prevent impacts to surface and groundwater resources.	
Response to Comment #3:	The FutureGen Project will obtain all federal, state, and local permitting/approvals required for site construction and operation. This would also include Flood Hazard Area approvals and coordination with the community floodplain administrator.	

INTENTIONALLY LEFT BLANK