
DOE/EA - 0943

ENVIRONMENTAL ASSESSMENT FOR THE DOMESTIC WATER SUPPLY UPGRADES AND CONSOLIDATION ON THE SAVANNAH RIVER SITE



JUNE 1994

UNITED STATES DEPARTMENT OF ENERGY SAVANNAH RIVER OPERATIONS OFFICE SAVANNAH RIVER SITE



DISTRIBUTION OF THIS DOCUMENT IS UNLIMITED

TABLE OF CONTENTS

			Page	
1.0	INTRODUCTION AND NEED FOR ACTION			
2.0	PROPOSED ACTION AND ALTERNATIVES			
	2.1 2.2	Proposed Action Alternatives to the Proposed Action	1 3	
3.0	AFFE	CTED ENVIRONMENT	3	
4.0	ENVI	ENVIRONMENTAL CONSEQUENCES OF THE PROPOSED ACTION4		
	4.1 4.2 4.3	Construction Operations Cumulative Impacts	5	
5.0	REGU	LATORY AND PERMITTING PROVISION CONSIDERATIONS	7	
6.0	LIST OF ORGANIZATIONS CONSULTED			
7.0	REFERENCES			
APPE	NDIX	ES:		

APPENDIX A: Floodplain/Wetlands Assessment

1.0 INTRODUCTION AND NEED FOR ACTION

The domestic water systems on the Savannah River Site (SRS) are currently in need of upgrading to ensure compliance with the Safe Drinking Water Act and South Carolina Department of Health and Environmental Control (SCD/IEC) Drinking Water Regulations, R61-58.

The SRS has 28 separate groundwater-based drinking water systems in use across the site. These aging systems were designed and constructed in the 1950s and are now facing increasing difficulties in meeting current regulations. Audits of the systems conducted by SCDHEC in 1986, 1988, 1991, and 1993 identified shortfalls in meeting the requirements for secondary maximum containment levels (MCLs) and SCDHEC design standards (Brownlow, 1993). Secondary MCLs are those items, such as odor or appearance, that do not pose a direct health impact. SRS has committed to SCDHEC to correct the drinking water discrepancies and construct two new consolidated inter-area drinking water systems (Spence, 1991, 1993).

Upgrading the SRS drinking water systems would be necessary to support site activities regardless of the makeup or the mission at SRS. As such, the proposed upgrade and consolidation of SRS domestic water systems is treated as part of the "No Action" alternative for the **Programmatic Environmental Impact** Statement for Reconfiguration of the Nuclear Weapons Complex (DOE, 1991, 1991a).

2.0 PROPOSED ACTION AND ALTERNATIVES

2.1 Proposed Action

The proposed action is to improve the SRS domestic water facilities and consolidate the existing SRS drinking water systems into two new consolidated systems. The proposed consolidation would combine 10 of the 28 systems to form the two new systems. These upgrade and consolidation activities would include: well modifications to correct deficiencies, chemical treatment facility construction and upgrades, distribution system upgrades, new looped domestic water supply lines (both inter-area and intra-area), new domestic water tie-in-lines, and new elevated water storage tanks. The remaining 18 systems include 17 small systems which are scattered across the site, and the K Area system. The 17 small systems currently meet all primary MCLs. Since they serve less than 25 people each, SCDHEC regulations for public water systems do not apply and no modifications are required. The K Area system was previously upgraded under the plantwide fire protection project (DOE 1991b).

The proposed consolidation activity would install approximately 38 km (24 mi) of looped underground piping to connect A, B, C, F, H, N, S, Z and the Savannah River Forest Station (SRFS) drinking water systems into one consolidated loop system (Figure 1). Approximately 2 km (1.25 mi) of piping would connect the D and T Area systems into a single consolidated system. The proposed piping would provide treated water from D to T area, thus eliminating the need to upgrade the storage and chemical treatment systems in T Area. New piping would be installed along existing SRS right-of-ways.

Existing wells in A-Area would be backed up by B-Area wells and supply water to the new consolidated loop system. Existing wells in D-Area would supply water to the smaller consolidated system. Within these new consolidated systems the proposed upgrading actions would install some 14.7 km (9.1 mi) of distribution piping and some 7.1 km (4.4 mi) of connecting building tap piping. In addition, upgrades within the area systems in A, B, D, N, T Areas, and the SRFS would include corrosion resistant looped piping, blow-off valves on dead-end mains, isolation flush valves, air relief valves, chemical treatment facility construction and upgrades, and well modifications to correct deficiencies. In A Area, well modifications would consist of installing new piping to route the supply water to the new A Area water treatment facility. The well modifications in the remaining SRS Areas would consist primarily of separating the wells from the domestic water systems and capping the existing domestic water piping.

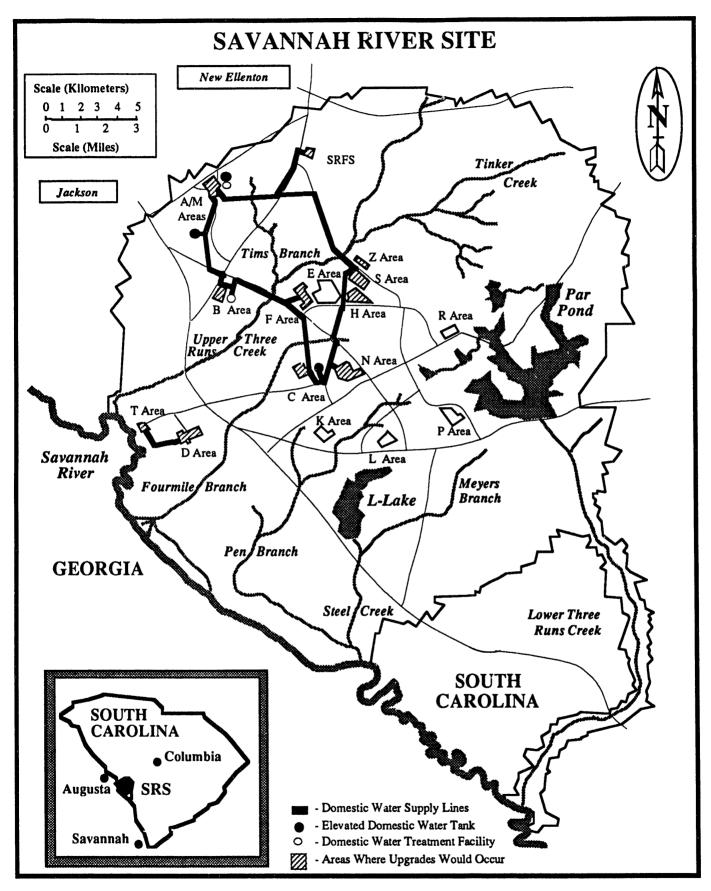


Figure 1. Location of Water Supply Facilities and Distribution Systems

Two elevated water storage tanks would be installed on the consolidated loop (Figure 1). One 1,892,500liter (500,000-gallon) elevated storage tank would be installed between A and B Areas, and a second 2,460,250-liter (650,000-gallon) elevated storage tank would be installed between C and N Areas. An additional 946,250-liter (250,000-gallon) elevated storage tank in A Area would also be utilized.

A new domestic water chemical treatment facility would be constructed in A Area and the treatment facility in B Area would be upgraded to serve as a backup for the A Area plant. The proposed A Area water treatment facility would be capable of providing a maximum flow rate of 0.19 cubic meters per second (cms) (3,000 gpm), and the B Area water treatment facility would be upgraded to provide a 0.06 cms (1,000 gpm) flow. Specific upgrades to the B Area treatment facility would include the addition of bulk chemical storage capabilities, booster pumps, flowmeters, HVAC upgrades, and other minor upgrades. Control and monitoring instrumentation would be installed to allow electronic communication among the water treatment facility.

The proposed action is scheduled to begin detailed design in July of 1994 and construction in March of 1995. Project completion is scheduled by September of 1997.

2.2 Alternatives to the Proposed Action

An alternative to the proposed action is to take no action. In accordance with NEPA (40 CFR 1502.14(d)), the "No Action" alternative is included to provide a baseline condition from which to evaluate the potential environmental impacts of the proposed action. This alternative, by definition, would consist of taking no action to upgrade the existing SRS domestic water supply systems and failing to comply with the Safe Drinking Water Act or SCDHEC Regulations.

Another alternative to the proposed action would be the separate upgrade of the individual SRS Area domestic water facilities and systems. This alternative was reviewed and rejected because of the unnecessary expense and unreliability associated with the operation of 28 separate domestic water supply systems (Metcalf & Eddy, 1993). The operation of 28 separate domestic water systems greatly increases the costs and chances of system failure, mechanical breakdown, and accidental chemical releases to the environment. It also fails to take advantage of economies of scale. It was therefore found to be less favorable than the preferred action.

In addition to the proposed action, 14 alternatives for upgrading and consolidating the domestic water systems on SRS were examined and rejected because of various expense and reliability factors. These alternative recommendations ranged from a single sitewide consolidated domestic water system that serviced all operational areas, guard posts, and pump houses to a segmented partially looped domestic water supply system that would tie in with the adjacent town of Jackson, South Carolina (Metcalf & Eddy, 1993). The majority of these alternatives were rejected because they called for unnecessarily upgrading many of the 17 smaller domestic water systems referenced in section 2.1. The remainder of the alternatives were dismissed because of elevated operational and construction costs and increased environmental impacts to the SRS.

3.0 AFFECTED ENVIRONMENT

The SRS encompasses approximately 199,000 acres in southwestern South Carolina approximately 25 miles southeast of Augusta, GA. SRS contains five nuclear production reactor areas; two chemical separations areas; waste processing, storage, and disposal facilities; and various supporting facilities. More than 21,000 people work at SRS in the various operating areas and would be served by the new systems and upgraded facilities. A comprehensive discussion of SRS and associated environs is presented in the **Reactor Operation Environmental Impact Statement** (DOE, 1990), and in the **Reactor Operation Environmental Information Documents, Volumes I-III** (WSRC, 1989a, b, and c). The most recent socioeconomic survey of the six-county SRS area of influence contains additional information (NUS, 1992).

4.0 ENVIRONMENTAL CONSEQUENCES OF THE PROPOSED ACTION

4.1 Construction

The proposed upgrades and consolidation of the SRS domestic water supply systems would occur within the fenced confines of previously developed and existing SRS operational areas, and within the right-of-way of existing SRS roadways, steam lines, and power lines. Figure 1 shows the Areas on SRS slated for domestic water upgrades and the proposed route for the domestic water consolidation pipeline. The proposed action would include the clearing of a small number of selected trees to minimize routing through floodplain and wetlands areas. Other than the temporary disturbance associated with construction, the long term impact of this timber clearing would result in the replacement of about 0.6 total acres of loblolly pine and bottomland hardwoods with grass and briars.

Construction impacts would be minimized through use of sedimentation and erosion control measures. Operation of construction equipment in wetlands and floodplain areas would be minimized. Silt fences and other erosion control structures as needed would be installed to ensure there is no deposition in down slope wetland areas. Long-term construction impacts in the floodplain and wetland areas would be minimized through the removal of excess excavated sidefill and restoration to the original contours following completion of construction. The wetland soils would require the use of platform support mats in order to install the support pillars that would anchor the line over the streams and floodplain. The mats would be removed when the line is completed. An erosion control plan would be developed to comply with applicable State and local floodplain protection standards. Additionally, those standards outlined by the South Carolina Wildlife and Marine Resources Department (Timmerman, 1994) to protect the floodplain/wetlands and biotics characteristics of the proposed project area would be followed to ensure that no additional impacts would occur. Best management practices would be employed during construction and maintenance activities associated with this proposed action.

Domestic water system upgrades would result in some soil disturbance as trenches are excavated to lay new pipe. The minimization and mitigation of this potential source of sedimentary pollution would be documented under a pollution prevention plan meeting South Carolina Land Resources Commission (SCLRC) and SCDHEC requirements. Typical methods employed at SRS to minimize and mitigate potential erosion sources include: the use of silt fences to prevent transport of sediment; the seeding of soil stockpiles to prevent erosion; and the development of siltation basins to trap sediments in construction site runoff.

A Floodplain/Wetlands Assessment (Appendix A) was prepared in compliance with 10 CFR Part 1022 for those areas encompassed by the proposed pipelines. This Floodplain/Wetlands Assessment determined that wetlands did exist along the proposed pipeline route and delineated the best possible routes to minimize impact on the floodplain/wetlands at SRS. The Floodplain/Wetlands Assessment stated that the project could be expected to cause a temporary increase in the sediment load levels of impacted SRS streams less than that experienced due to a rain storm.

The proposed domestic water upgrades would result in the generation of some construction related debris. This debris composed primarily of soil and rubble would be disposed of in the SRS sanitary landfill or an erosion control pit.

Any contaminated soil generated during construction would be disposed of onsite in waste disposal areas in accordance with applicable regulations and site procedures. Any soils contaminated with hazardous materials would be handled and disposed of in accordance with Resource Conservation and Recovery Act (RCRA) regulations. Normal construction and operation of the proposed domestic water facilities would not involve radioactive materials.

When viewed in light of the present SRS employment of about 21,000 workers, the socioeconomic effect of a construction workforce of 100 workers, is negligible. The proposed action was examined for any potential transportation impacts on air quality, traffic load, or traffic flow and no impacts are expected.

Cultural resources at SRS are managed under the terms of a Programmatic Memorandum of Agreement (PMOA) among DOE, the South Carolina State Historic Preservation Officer (SHPO), and the Advisory Council on Historic Preservation (DOE, 1990a). DOE uses this PMOA to identify cultural resources, assess these in terms of National Register eligibility, and develop mitigation plans for affected resources in consultation with the SHPO. DOE would comply with the stipulations of the PMOA for all activities related to the construction and operation of the proposed domestic water supply upgrades.

It is highly unlikely that any aspect of the proposed project would affect SRS archeological resources as all project actions would occur within the fenced confines of previously developed and operational industrial areas, and along the right-of-way of existing SRS roadways, steam lines, and powerlines. To ensure that no resources are infringed upon, a survey of the prospective sites was conducted by the University of South Carolina Department of Archaeology and Anthropology as part of the routine SRS site use permit system.

The management and utilization of SRS forests, soils, watersheds, and wildlife are described in the SRS Natural Resources Management Plan (DOE, 1991c) and defined under the terms of a Memorandum Of Agreement (MOA) between DOE, the SRFS, the Soil Conservation Service (SCS), and the Westinghouse Savannah River Company (WSRC). DOE uses this MOA to define the roles and responsibilities of the various agencies and organizations in the management of natural resources on SRS.

It is also highly unlikely that any aspect of the proposed project would affect SRS biotic resources as all project actions would occur within the fenced confines of previously developed and operational industrial areas, and along the right-of-way of existing SRS roadways, steam lines, and powerlines. To ensure that no resources are infringed upon, a survey was conducted by the Savannah River Forest Station (SRFS) as part of the routine SRS site use permit system. The location of the proposed action was assessed under a biological assessment for threatened and endangered species and under a biological evaluation which reviewed sensitive species (Hyatt, 1994 & 1994a). These evaluations addressed the potential effects of the proposed action on threatened, endangered, and sensitive plant and animal species. No effect on any federally or state listed protected species would be expected as a result of the proposed action. This determination of no impact on threatened, endangered, and sensitive species was concurred with by the U.S. Fish and Wildlife Service after reviewing the SRFS reports (Banks, 1994).

4.2 Operations

Once completed, the proposed facilities would be operated with a staff of properly trained and certified personnel. These personnel are currently employed by SRS. Thus, there would be no socioeconomic impact associated with normal operations.

The proposed action calls for existing wells and pumps in A Area to supply the domestic water from the lower water-bearing Cretaceous sediments (Middendorf Aquifer) for use throughout the consolidated system. The increased usage of the A Area wells does not represent a real increase in usage of the Middendorf Aquifer. Under normal circumstances, as the usage rate of the A Area wells increase, there would be an reciprocal decrease in water usage rates by the wells located in the Areas to be supported by the consolidated systems.

The project would install a 30 kW back-up diesel-driven generator at the proposed A Area water treatment facility to provide power in the event of an outage or required maintenance. Prior to operation, this dieseldriven generator would be required to undergo review by SCDHEC. If it operates less than 250 hours per year, a permit would not be required. The existing domestic water diesel-driven generators which are in place across the SRS in the individual operational areas would remain in place to support the area fire water systems. These diesel generators are permitted for operation through SCDHEC.

Sodium hypochlorite (NaOCl), liquid zinc orthophosphate (PO4), and soda ash/carbonate (Na2CO3) would be stored at the domestic water treatment facilities in A and B Areas. These chemicals would be used to chemically treat groundwater so that the pH, clarity, and MCLs all meet SCDHEC Drinking Water Regulations. The anticipated annual usage rates of these chemicals at the A and B Area treatment facilities are listed in Table 1. The chemicals discussed above are presently being stored and used at comparable amounts and rates across the SRS at the various individual domestic water treatment facilities. The proposed action would serve to consolidate their storage at the two proposed treatment facilities.

Past history has shown no worker impacts resulting from use of these chemicals. The workers employed at the treatment facilities would be trained in accordance with OSHA Standards for the proper handling and precautionary measures to be taken when working with the chemicals listed above. Workers would be required to wear the protective clothing and equipment appropriate for the materials at hand (WSRC, 1993).

Table 1

A and B Area Treatment Facilities Chemical Usage Rates

Chemical	Annual Usage Rate
sodium hypochlorite	27,745 liters (7,330 gal)
zinc orthophosphate	26,359 liters (6,964 gal) 66,498 kilograms (146,600 lbs)
soda ash/carbonate	66,498 kilograms (146,600 lbs)

A 30 day chemical supply of 2,271 liters (600 gal) of sodium hypochlorite; 2,157 liters (570 gal) of zinc orthophosphate; and 5,443 kilograms (12,000 lbs) of soda ash/carbonate would be stored at the A Area treatment facility. Accidental liquid releases from the chemical storage tanks would be prevented from reaching the environment by curbs and dikes designed to contain such spills. Workers could suffer irritation to respiratory passages, including coughing or inhalation difficulties, from such spills. Ventilation would be provided in the facilities to keep fumes from such spills to a minimum. Respiratory equipment, eyewash fountains, and safety showers would be located in the facilities, in conformance with safety regulations. The facilities would also be equipped with high/low level alarms, sump pumps, and overflow alarms to minimize the effects of an accidental spill.

4.3 Cumulative Impacts

The principal cumulative impact of the proposed project would be the potential for erosion/sediment transport into SRS streams and waterways. However, this potential pollutant source would be minimized by following an approved pollution prevention plan that meets all SCLRC and SCDHEC requirements prior to beginning any construction activity.

There would be no adverse impact on the local groundwater levels from the increased usage of the A Area wells for the consolidated system. In past operations, these wells have supplied groundwater at rates in excess of those which would be required by the proposed action (Calloway, 1987, 1988; Wise, 1989). The projected usage of these wells to supply the consolidated domestic water supply system would not adversely impact the aquifer (Price, 1993). All existing SRS wells have check valves in place for backflow prevention in accordance with SCDHEC regulations.

No plans exist for any SRS wells to be abandoned. The SRFS and N Areas wells would remain in service to provide fire water. The wells in F, H, S, and T Areas would remain in service to provide a combination of fire water, service water, and process water. The D Area wells would continue to provide domestic water for D and T Areas. Z Area currently has no wells and is provided with water from S Area wells. The B Area wells would remain in service to provide firewater and to serve as a backup to the A Area domestic water treatment facility. In C Area the area piping and upgrades would be installed under the plantwide fire protection project under separate National Environmental Policy Act (NEPA) documentation (DOE, 1991b).

No adverse impacts are expected from the increased levels of stored chemicals in the A and B Area treatment facilities based on past SRS history These facilities would be designed and constructed with standard protective measures necessary to prevent accidental spills from reaching the surrounding environment (i.e., curbs and dikes, sump pumps, over flow alarms, etc.). These chemicals are currently in use at individual area domestic water treatment facilities across SRS and their consolidation would serve to tighten the control and accountability over these chemicals.

5.0 REGULATORY AND PERMITTING PROVISION CONSIDERATIONS

DOE policy is to perform its operations in compliance with all existing applicable federal, state, and local laws and regulations and with all DOE orders. This section discusses the major regulatory permit programs that might be applicable to the proposed action.

This EA was prepared to comply with National Environmental Policy Act (NEPA); the Council on Environmental Quality Regulations on Implementing NEPA (40 CFR Parts 1500-1508); DOE National Environmental Policy Act; Implementing Procedures and Guidelines Revocation, Final Rule and Notice (10 CFR Part 1021); and DOE Order 5440.1E.

The Floodplain/Wetlands Assessment was prepared in accordance with DOE Regulations for Compliance with Floodplain/Wetlands Environmental Review Requirements (10 CFR Part 1022), which implement the procedural provisions of Executive Order 11988, Floodplain Management, and Executive Order 11990, Protection of Wetlands.

Disposal of any hazardous or mixed waste (low-level radioactive hazardous waste) would comply with RCRA requirements and the South Carolina Hazardous Waste Management Regulations (SCHWMR) R.61-79.

All domestic water system upgrades and improvements would require a public water works construction and operating permits from the State of South Carolina and are required to meet SCDHEC Primary Drinking Water Regulations, R61-58.

As necessary, Army Corps of Engineers Permits (Section 404) would be obtained for stream crossings or any construction activity in the Floodplain/Wetlands. It is probable that the Corps would qualify the project under an approved nationwide permit based on the findings in the Floodplain/Wetlands Assessment. Any permit applications would be filed and granted prior to initiating any construction activity.

A permit from the South Carolina Budget and Control Board (Regulation 19-450) would be obtained for crossing navigable streams. This permit would be required for both crossings (Road C and Road F) of Upper Three Runs Creek.

South Carolina Land Resource Commission Regulations 72-300 (which establishes the procedures and minimal standards for all land disturbing activities) and SCDHEC/National Pollutant Discharge Elimination System (NPDES) General Permit SCR 100000 (which authorizes storm water discharges associated with industrial activity that would result in the disturbance of five or more acres of total land area) would regulate project erosion control activity and must be followed with respect to the implementation of the proposed pollution prevention plan.

All operational permits (i.e., SCDHEC Air Quality; WSRC Power Services Utilization, Parts B and C; SCDHEC Domestic Water Tie-In) would be required prior to operational start up of the proposed action.

6.0 LIST OF ORGANIZATIONS CONSULTED

1 A A

This document was compiled in part from information contained in the Reactor Operation Environmental Impact Statement (DOE, 1990). Information was provided by, discussed with, and/or reviewed by personnel in the following organizations;

- U. S. Department of Interior, Fish and Wildlife Service, Charleston Office
- U. S. Department of Agriculture, Forest Service, Savannah River Forest Station
- University of South Carolina, Department of Archaeology and Anthropology

.

. .

7.0 REFERENCES

- Banks, R. L., 1994. Memorandum to P. K. Stone, May 24, 1993, re: Upgrade and Consolidation of the Domestic Water Supply Savannah River Site, FWS Log No. 4-6-94-282, United States Department of the Interior, Fish and Wildlife Service, Charleston, South Carolina.
- Brownlow, J. J., 1993. Memorandum to W. D. Dunaway, June 14, 1993, re: Sanitary Survey of 11 Domestic Water Supply Systems, South Carolina Department of Health and Environmental Control (SCDHEC), Columbia, South Carolina.
- Calloway, M. K. & Turner, R. D., 1987. Memorandum to W. B. Holt, July 20, 1987, re: Performance Test Results of Well 905-113G, Westinghouse Savannah River Company, Savannah River Site, Aiken, South Carolina.
- Calloway, M. K., 1988. Memorandum to W. B. Holt, February 9, 1988, re: Performance Testing of Well 905-82A, Westinghouse Savannah River Company, Savannah River Site, Aiken, South Carolina.
- DOE (U. S. Department of Energy), 1990. Final Environmental Impact Statement, Continued Operation of K-, L-, and P-Reactors, Savannah River Site, DOE/EIS-0147, Savannah River Operations Office, Aiken, South Carolina.
- DOE (U.S. Department of Energy), 1990a. Programmatic Memorandum of Agreement Among Savannah River Operations Office, U.S. Department of Energy, The South Carolina State Historic Preservation Officer, and the Advisory Council on Historic Preservation Concerning the Management of Archaeological sites on the Savannah River Site, Aiken, Allendale and Barnwell Counties, South Carolina. August 24, 1990. Savannah River Operations Office, Aiken, South Carolina.
- DOE (U. S. Department of Energy), 1991. Nuclear Weapons Complex Reconfiguration Study. DOE Defense Programs 0083, U. S. Department of Energy, Washington, DC.
- DOE (U. S. Department of Energy), 1991a. Intent to Prepare Programmatic Environmental Impact Statement for Reconfiguration of the Nuclear Weapons Complex, <u>Federal Register</u> 56 FR 5590-5596.
- DOE (U. S. Department of Energy), 1991b. Environmental Assessment for the Installation and Operation of the Plantwide Fire Protection Systems and Related Domestic Water Supply Systems, DOE/EA-0476, Savannah River Field Office, Aiken, South Carolina.
- DOE (U. S. Department of Energy), 1991c. Natural Resources Management Plan: Strategic Guidance for the Savannah River Site's Natural Resources Programs, Savannah River Field Office, Aiken, South Carolina.
- Hyatt, P. E., 1994. Biological Assessment for Threatened and Endangered Species, April 26, 1994, United States Department of Agriculture, Forest Service, Southern Region, Savannah River Forest Station, Aiken, South Carolina.
- Hyatt, P. E., 1994a. Biological Evaluation for Sensitive Species, April 26, 1994, United States Department of Agriculture, Forest Service, Southern Region, Savannah River Forest Station, Aiken, South Carolina.
- Metcalf & Eddy, Inc., 1993. Domestic Water Consolidation Study, JAMIS# 010225, February 1, 1993, Savannah River Site, Aiken, South Carolina.
- NUS (NUS Corporation), 1992. Socioeconomic Characteristics of Selected Counties and Communities Adjacent to the Savannah River Site, NUS Report No. 5234, Savannah River Center, Aiken, South Carolina.

- Price, V., 1993. Memorandum to S. C. Kozemko, November 12, 1993, re: Ground Water Supply in A/M Area of SRS, Westinghouse Savannah River Company, Aiken, South Carolina.
- Spence, D. R., 1991. Memorandum to E. H. Jenings, October 21, 1991, re: Letter of Commitment on the Savannah River Site (SRS) Domestic Water Systems, Savannah River Operations Office, Aiken, South Carolina.
- Spence, D. R., 1993. Memorandum to J. L. Rucker, May 21, 1993, re: Consolidation of Domestic Water Systems at SRS, Savannah River Operations Office, Aiken, South Carolina.
- Timmerman, J. A., 1994. Memorandum to R. Grizzle, May 12, 1994, re: P/N EIS-9404-009 Department of Energy, Aiken/Barnwell County, South Carolina Wildlife and Marine Resources Department, Columbia, South Carolina.
- Wise, R. S., 1989. Memorandum to H. R. Main & J. T. Holland, March 17, 1989, re: Well 905-112G Sand Pumpage and Performance Test Results, Westinghouse Savannah River Company, Savannah River Site, Aiken, South Carolina.
- WSRC (Westinghouse Savannah River Company), 1989a. Reactor Operation Environmental Information Document, Volume I: Geology, Seismology and Subsurface Hydrology (U), WSRC-89-815 Savannah River Site, Aiken, South Carolina.
- WSRC (Westinghouse Savannah River Company), 1989b. Reactor Operation Environmental Information Document, Volume II: Ecology (U), WSRC-89-816 Savannah River Site, Aiken, South Carolina.
- WSRC (Westinghouse Savannah River Company), 1989c. Reactor Operation Environmental Information Document, Volume III: Meteorology, Surface Hydrology, Transport and Impacts (U), WSRC-89-817, Savannah River Site, Aiken, South Carolina.
- WSRC (Westinghouse Savannah River Company), 1993. Industrial Hygiene, Procedure Manual 4Q, Savannah River Site, Aiken, South Carolina.

APPENDIX A: Floodplain/Wetlands Assessment

.

Floodplain/Wetlands Assessment for the Domestic Water Supply Upgrades and Consolidation on the Savannah River Site

1.0 DESCRIPTION OF PROJECT

This Floodplain/Wetlands Assessment is prepared in compliance with 10 CFR Part 1022 as an Appendix to the Environmental Assessment for the Domestic Water Supply Upgrades and Consolidation on the Savannah River Site. The proposed project activities would involve domestic water supply pipelines crossing of floodplain/wetlands along the route of the proposed pipeline. These impacted areas would include:

- A domestic water supply pipeline crossing of the Savannah River Site (SRS) stream Upper Three Runs Creek at two separate locations in the vicinity of Road C and Road F.
- A domestic water supply pipeline crossing of the SRS stream Fourmile Branch at two separate locations in the vicinity of Road 4 and Road C-4.
- A domestic water supply pipeline crossing of the SRS stream Tims Branch in the vicinity of a 115 KV Electrical Power Transmission Line intersection.

2.0 EFFECT ON FLOODPLAIN OR WETLANDS

2.1 Floodplain/Wetlands - Upper Three Runs Creek Crossing at Roads C and F

The domestic water pipeline is planned to run along a field road about 120 to 240 meters (m) (400 to 800 ft) south southwest of SRS Road C (Figure A-1). This route will cross about 914 m (3,000 ft) of floodplain and about 91 m (300 ft) of wetlands. The pipeline is to be buried along the field road right-of-way to the point where the road ends about 183 m (600 ft) west of the Upper Three Runs channel. At this point the pipeline will be placed on piles and pillars to cross about 91 m (300 ft) of wetlands and floodplain and the stream. The pipeline would "bridge" the stream channel and cross the stream aboveground with the pipeline suspended above the stream by pillars located on either side of the stream channel. Construction impacts would be minimized through the use of portable platform mats to support workers and equipment. Excess excavated soils would be removed. After crossing the stream channel the pipeline will then be placed on piles and continue on to intersect with SRS Road C. The erosion control plan will be carefully followed to avoid sediments moving into the wetlands as a result of construction along this route. The approximate acreage of wetlands to be impacted is 0.3 acres and the floodplain area is less than 2.0 acres. There should be no loss of wetlands associated with the pipeline crossing at this location and impact is expected to be minor. No clearing of trees would be needed if the pipeline is routed along the road bed of the abandoned roadway. At the end of the road a route would be selected that would avoid the loss of bottomland hardwood by cutting a small amount of local sweetgum growth. To minimize the potential for impact to the wetlands if the trees are cut and the stumps would be left in the ground.

The domestic water pipeline is planned to run along the shoulder of Road F (Figure A-2). At Upper Three Runs Creek the proposed route crosses about 1,219 m (4,000 ft) of floodplain and wetlands. Current project plans are to install the pipeline along the shoulder of the road about 4 to 8 m (12 to 25 ft) from the asphalt surface. Along the side of Road F at the base of the steep slope, there are wetlands in most places; however, placing the pipeline on the shoulder would avoid any impact to the wetlands. At about 99 m (325 ft) northwest from the bridge the pipeline would turn away from the road and down into the floodplain and then run parallel to the road at about 21 m (70 ft) west of the bridge. The pipeline would be suspended above ground on pillars during this section of the route. This area has had sufficient fill added during road

and bridge construction to change the hydrology to one of non-wetland. The overstory vegetation in this area consists of 30 year old loblolly pine. The pipeline would "bridge" the stream channel and cross the stream aboveground with the pipeline suspended above the stream by pillars located on either side of the stream channel. Once across the stream the pipeline would then angle back up to the shoulder of Road F some 99 m (325 ft) southeast of the bridge. Impact to the area would consist of clearing of an approximately 6 m (20 ft) right-of-way through the 30 year old loblolly pine within the 100 year floodplain (a DOE set aside area). Two or three pillars would be placed in the stream to support the pipeline. Long term impact on the floodplain would be the replacement of about 0.3 acres of loblolly pine with grass and briars. Sediment from installation of the pillars in the stream channel could cause a short term impact to aquatic studies down stream. This impact would be very minor compared to the regular sediment load of Upper Three Runs Creek resulting from a rain storm, and should not last more than a few days following completion of the work. It is possible that the pipeline could be attached to the bridge and not impact the set-aside area, but this is still pending a decision on whether or not the bridge would be replaced.

2.3 Floodplain/Wetlands -Tims Branch Crossing Along 115 KV Line

Plans are for the pipeline to run from A Area along Steed Pond Road, and other right-of-ways, until it intersects with the right-of-way for a 115 KV electrical power transmission line (Figure A-3). From this point the pipeline would travel down the right-of-way which is maintained on either side of the power lines until it intersected with SRS Road 2. The pipeline would "bridge" the stream channel and cross the stream aboveground with the pipeline suspended above the stream by pillars located on either side of the stream channel. The first wetlands along this route occur about 61 m (200 ft) west of Tims Branch and extend an estimated 122 m (400 ft) to the east. The floodplain is about 183 m (600 ft) wide and includes all of the wetlands. If the pipeline can be constructed upon the right-of-way there should be no long term impact to the wetlands.

2.4 Floodplain/Wetlands - Fourmile Branch Crossing Roads 4 and C-4

The pipeline would travel south from H Area along the side of SRS Road 4, within 9 m (30 ft) of the asphalt surface, where it would cross Fourmile Branch and continue on to SRS Road C (Figure A-4). The route would cross about 30 m (100 ft) of wetlands at the channel. The pipeline would likely be placed on pillars rather than attached to the bridge. The pipeline would "bridge" the stream channel and cross the stream aboveground with the pipeline suspended above the stream by pillars located on either side of the stream channel. Wetland impact would involve the installation of two pillars in the wetlands. Removal of a small amount of trees along the 30 m (100 ft) of the route through the wetlands would be required. Impact to the wetlands and the floodplain is considered short term.

Coming from C Area the pipeline would travel along the utilities right-of-way (SRS Road C-4) where it would cross Fourmile Branch and continue on to F Area (Figure A-4). The pipeline would "bridge" the stream channel and cross the stream aboveground with the pipeline suspended above the stream by pillars located on either side of the stream channel. No wetlands impact is anticipated. The pipeline would travel 91 m (300 ft) through the floodplain, but is expected to cause only short term impact in this area.

3.0 ALTERNATIVES CONSIDERED

Alternatives to the proposed action are covered in Section 2 in the Environmental Assessment for the Domestic Water Supply Upgrades and Consolidation on the Savannah River Site. One of the alternative actions covered in the EA included upgrading the individual area domestic water facilities, thus eliminating the need for consolidation piping. This alternative was not considered favorable due to cost and reliability concerns. In addition to the proposed action, 14 alternative methods for upgrading and consolidating the domestic water systems on SRS were examined and rejected because of various expense and reliability factors.

mayor Some

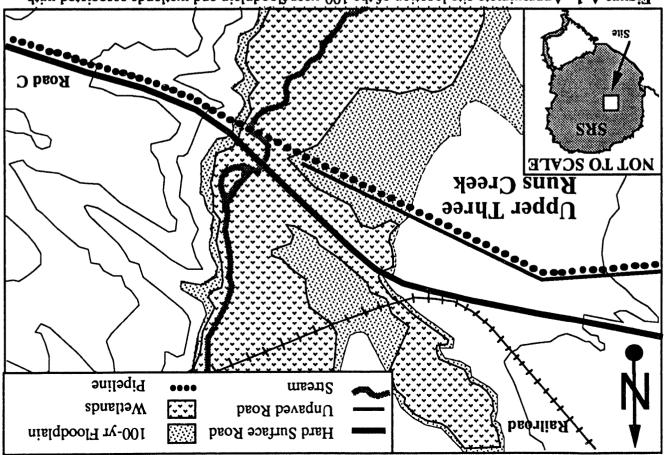


Figure A-1. Approximate site location of the 100-year floodplain and wetlands associated with the domestic water pipeline crossing of Upper Three Runs Creek at SRS Road C.

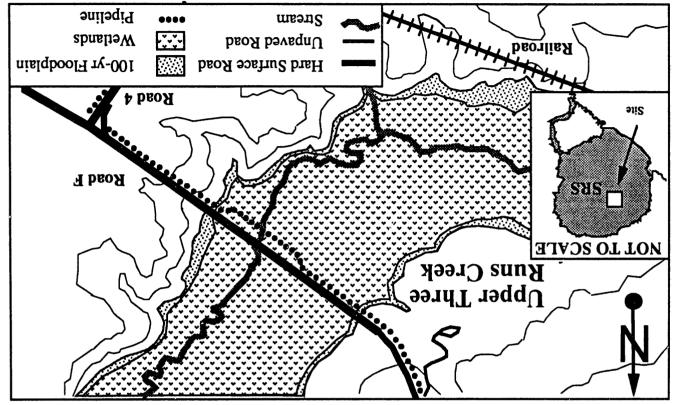


Figure A-2. Approximate site location of the 100-year floodplain and wetlands associated with the domestic water pipeline crossing of Upper Three Runs Creek at SRS Road F.

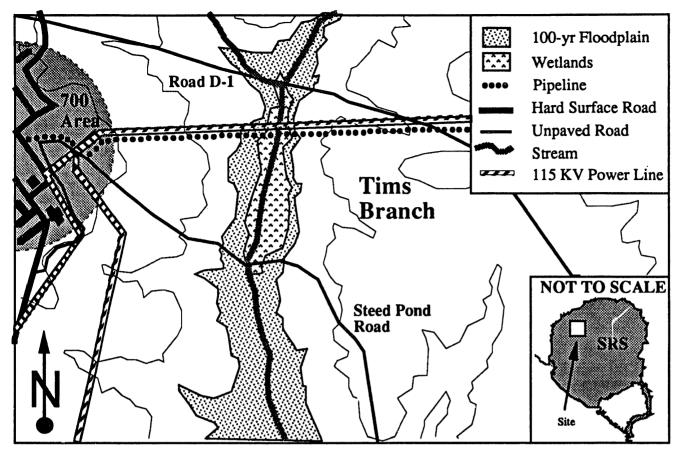


Figure A-3. Approximate site location of the 100-year floodplain and wetlands associated with the domestic water pipeline crossing of Tims Branch at 115KV Transmission Line.

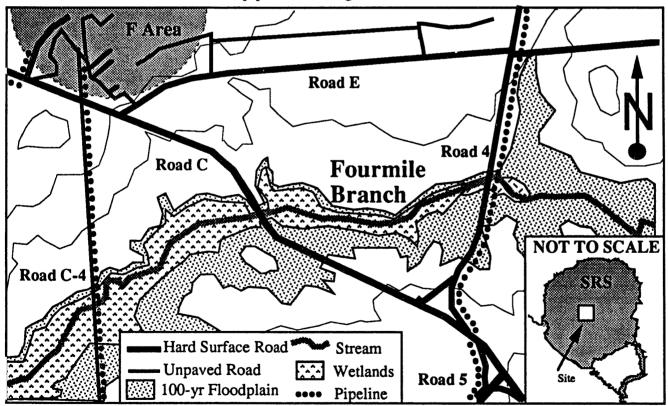


Figure A-4. Approximate site location of the 100-year floodplain and wetlands associated with the domestic water pipeline crossing of Fourmile Branch at SRS Roads C-4 and 4.

FINDING OF NO SIGNIFICANT IMPACT AND FLOODPLAIN STATEMENT OF FINDINGS FOR THE DOMESTIC WATER UPGRADES AND CONSOLIDATION SAVANNAH RIVER SITE, AIKEN, SC

AGENCY: U.S. Department of Energy

ACTION: Finding of No Significant Impact and Floodplain Statement of Findings

SUMMARY: The Department of Energy (DOE) has prepared an Environmental Assessment (EA),

DOE/EA-0943, for the proposed upgrades and consolidation of the domestic water supply systems on the Savannah River Site (SRS), near Aiken, South Carolina. Based on the analyses in the EA, DOE has determined that the proposed action is not a major Federal action significantly affecting the quality of the human environment within the meaning of the National Environmental Policy Act (NEPA). Therefore, an environmental impact statement (EIS) is not required, and DOE is issuing this Finding of No Significant Impact and Floodplain Statement of Findings.

PUBLIC AVAILABILITY: Copies of the EA are available from:

Mr. Karl E. Goodwin Office of Processing and Reactor Facilities Office of Defense Programs, DP-636 U.S. Department of Energy 1000 Independence Avenue, S.W. Washington, D.C. 20585 Phone: (301) 903-5498

For further information on the DOE NEPA process, contact:

Ms. Carol Borgstrom Office of NEPA Oversight, EH-25 U.S. Department of Energy 1000 Independence Avenue, S.W. Washington, D.C. 20585 Phone: (202) 586-4600 or (800) 472-2756 BACKGROUND: Most of the domestic water facilities on SRS were originally constructed during the 1950's and are now experiencing difficulty in complying with current domestic water regulations. Specifically, these facilities face an ever increasing difficulty in complying with the Safe Drinking Water Act and South Carolina Department of Health and Environmental Control (SCDHEC) Drinking Water Regulations (R61-58). Audits of ground water based domestic water systems conducted by SCDHEC in 1986, 1988, 1991, and 1993 identified shortfalls in SRS domestic water systems meeting the requirements for secondary maximum containment levels (MCL's), as well as shortfalls in SCDHEC design standards. Secondary MCL's are those items that do not pose a direct health impact, such as odor or appearance.

PROPOSED ACTION: The proposed action would correct the discrepancies in SRS domestic water facilities by upgrading and consolidating existing domestic water facilities. The proposed upgrades would include replacement of existing domestic water distribution systems in A, B, D, N, T Areas, and the U.S. Forestry Service Station with corrosion resistant looped piping, installation of blow-off valves, and installation of isolation flush, and air relief valves. In addition, the project would also include installation of looped underground piping to consolidate the supply systems for A, B, C, F, H, N, S, Z Areas, and the U.S. Forestry Service Station into a single operational system. A domestic water tie-in-line to consolidate D and T Areas into one operational system would also be installed.

Two elevated water storage tanks would be installed on the consolidated loop. A new domestic water chemical treatment facility in B Area would be upgraded to serve as a backup for the A Area plant. Control and monitoring instrumentation would be installed to allow communication from the water treatment facilities, the consolidated loop system, and the elevated storage tanks.

2

ALTERNATIVES CONSIDERED: In addition to the proposed action, DOE considered the following alternatives:

- (1) No-Action (i.e., continued use of the existing SRS domestic water facilities).
- (2) Upgrade of the individual operational area domestic water facilities.
- (3) 14 separate upgrade and consolidation alternatives.

The no-action alternative would not comply with applicable State and Federal regulations and is therefore not a reasonable alternative. The other alternatives that would meet the need for DOE action were analyzed and were not selected. Upgrading of the individual area domestic water facilities would be too costly and unreliable. The 14 alternative upgrade and consolidation scenarios were all rejected because of various expense and reliability factors. These alternative upgrade and consolidation scenarios ranged from a single site-wide consolidated domestic water system that serviced all operational areas, guard posts, and pump houses, to a segmented partially-looped domestic water supply systems that would tie in with the adjacent two of Jackson, South Carolina.

ENVIRONMENTAL IMPACTS: The construction of the new A Area domestic water treatment facility, installation of upgrade piping within operational areas, and installation of consolidation piping between operational areas would not result in the discernable loss of any agricultural resources. All activities connected with the proposed action would occur within previously developed areas, or within the right-of-way of existing roadways, power lines, and steam lines. No threatened or endangered species would be affected by the proposed project. Facilities operation would have no adverse environmental impacts due to hazardous chemical or material use. There would be minor, temporary disturbance of floodplains/wetlands during the construction phase, and original contours would be restored after construction. There would be no impact to cultural resources, transportation, or local socioeconomic conditions. No health or safety

3

concerns would be created. No cumulative impacts to the environment would be expected as a result of the proposed action.

FLOODPLAIN STATEMENT OF FINDINGS: This is a Floodplain Statement of Findings prepared in accordance with 10 CFR Part 1022. A Notice of Floodplain and Wetlands Involvement was published in May 18, 1994 (59 <u>Fed. Reg.</u> 25898), and a Floodplains and Wetlands Assessment was incorporated into the Environmental Assessment. As part of the upgrades and consolidation of domestic water facilities at SRS, DOE would install domestic water pipelines to consolidate 10 operational areas of SRS into 2 consolidated systems. These pipelines would cross through or near the floodplains of Upper Three Runs Creek, Fourmile Branch, and Tims Branch. An erosion control plan would be developed as part of the Project Pollution Prevention Plan to ensure that erosion and sedimentation would not cause adverse impacts to the floodplains. DOE would allow at least 15 days or public review after publication of this statement of findings before implementing the proposed action.

DETERMINATION: Based on the information and analyses in the EA, DOE has determined that the proposed upgrade and consolidation of the existing domestic water facilities at SRS does not constitute a major Federal action significantly affecting the quality of the human environment with the meaning of NEPA. Therefore, an environmental impact statement is not required.

Issued at Washington, D.C., this _____ day of ______, 1994.

Assistant Secretary Environment, Safety and Health

A01 US SENATE THE HONORABLE PAUL COVERDELL 204 RUSSELL SENATE OFFICE BUILDING WASHINGTON DC 20510

.

.

A01 US SENATE THE HONORABLE ERNEST F HOLLINGS 112 CUSTOM HOUSE 200 EAST BAY STREET CHARLESTON SC 29401

A01 US SENATE THE HONORABLE SAM NUNN 75 SPRING STREET SW ATLANTA GA 30303

A01 US SENATE THE HONORABLE STROM THURMOND 1558 STROM THURMOND FEDERAL BUILDING 1835 ASSEMBLY STREET COLUMBIA SC 29201

A02 US HOUSE OF REPRESENTATIVES THE HONORABLE BUTLER DERRICK 315 SOUTH MCDUFFIE STREET PO BOX 4126 ANDERSON SC 29622

A02 US HOUSE OF REPRESENTATIVES THL HONORABLE FLOYD SPENCE 220 STONERIDGE DR #202 COLUMBIA SC 29210-8018

B01 SC SENATE THE HONORABLE HOLLY A CORK SOUTH CAROLINA SENATE 3 RAINBOW ROW HILTON HEAD ISLAND SC 29938

B01 SC SENATE THE HONORABLE JOHN MATTHEWS SOUTH CAROLINA SENATE PO BOX 401 SANTEE SC 29142

B01 SC SENATE THE HONORABLE THOMAS L MOORE SOUTH CAROLINA SENATE PO BOX 684 CLEARWATER SC 29822

B01 SC SENATE THE HONORABLE NIKKI G SETZLER SOUTH CAROLINA SENATE 1309 CANARY DRIVE COLUMBIA SC 29169 B01 SC SENATE THE HONORABLE MARSHALL WILLIAMS SOUTH CAROLINA SENATE PO BOX 1084 ORANGEBURG SC 29116

B01 SC SENATE THE HONORABLE ADDISON JOE WILSON SOUTH CAROLINA SENATE 606 GRESSETTE BUILDING COLUMBIA SC 29202

B02 SC HOUSE OF REPRESENTATIVES THE HONORABLE WILLIAM S HOUCK JR 314A BLATT BUILDING COLUMBIA SC 29211

B02 SC HOUSE OF REPRESENTATIVES THE HONORABLE THOMAS E HUFF 1751 GREGORY LAKE ROAD NORTH AUGUSTA SC 29841

B02 SC HOUSE OF REPRESENTATIVES THE HONORABLE BILLY KEYSERLING PO BOX 2145 BEAUFORT SC 29901

B02 SC HOUSE OF REPRESENTATIVES THE HONORABLE DOUGLAS E MCTEER BOX 97 EARLY BRANCH SC 29916

B02 SC HOUSE OF REPRESENTATIVES THE HONORABLE SCOTT RICHARDSON 52 NORTH ACLIBOGUE ROAD HILTON HEAD ISLAND SC 29928

B02 SC HOUSE OF REPRESENTATIVES THE HONORABLE THOMAS ROAD RFD2 BOX 108A BRANCHVILLE SC 29432

B02 SC HOUSE OF REPRESENTATIVES THE HONORABLE TIMOTHY FOLK ROGERS 530A BLATT BUILDING COLUMBIA SC 29211

B02 SC HOUSE OF REPRESENTATIVES THE HONORABLE IRENE K RUDNICK PO BOX 544 AIKEN SC 29802

B02 SC HOUSE OF REPRESENTATIVES THE HONORABLE CHARLES SHARPE PO BOX 652 WAGENER SC 29164 B02 SC HOUSE OF REPRESENTATIVES THE HONORABLE J ROLAND SMITH 310A BLATT BUILDING COLUMBIA SC 29211

•

.

B02 SC HOUSE OF REPRESENTATIVES THE HONORABLE MOLLY SPEARMAN ROUTE 1 BOX 151 SALUDA SC 29138

B02 SC HOUSE OF REPRESENTATIVES THE HONORABLE CHARLES STONE ROUTE 3 BOX 109 EDGEFIELD SC 29824

B02 SC HOUSE OF REPRESENTATIVES THE HONORABLE CANDY Y WAITES 310B BLATT BUILDING COLUMBIA SC 29211

B02 SC HOUSE OF REPRESENTATIVES THE HONORABLE JUANITA M WHITE RT 1 BOX 184A HARDEEVILLE SC 29927

B02 SC HOUSE OF REPRESENTATIVES THE HONORABLE JOSEPH B WILDER BOX 447 BARNWELL SC 29812

B05 SC STATEWIDE OFFICES ATTN NUCLEAR ADVISORY COUNCIL 1205 PENDLETON STREET COLUMBIA SC 29201

B05 SC STATEWIDE OFFICES THE HONORABLE CARROLL A CAMPBELL GOVERNOR OF SOUTH CAROLINA BOX 11369 COLUMBIA SC 29211

B05 SC STATEWIDE OFFICES THE HONORABLE T TRAVIS MEDLOCK ATTORNEY GENERAL STATE OF SOUTH CAROLINA PO BOX 11549 COLUMBIA SC 29211

B05 SC STATEWIDE OFFICES THE HONORABLE NICK A THEODORE LIEUTENANT GOVERNOR OF SOUTH CAROLINA BOX 142 COLUMBIA SC 29202 B08 SOUTH CAROLINA MAYORS THE HONORABLE FRED B CAVANAUGH JR MAYOR OF AIKEN PO BOX 1177 AIKEN SC 29802

B08 SOUTH CAROLINA MAYORS THE HONORABLE OLIVIA COHEN MAYOR OF FAIRFAX PO BOX 405 FAIRFAX SC 29827

B08 SOUTH CAROLINA MAYORS THE HONORABLE HARVEY W EWING JR MAYOR OF HILTON HEAD ISLAND PO BOX 22779 HILTON HEAD ISLAND SC 29925

B08 SOUTH CAROLINA MAYORS THE HONORABLE THOMAS W GREENE MAYOR OF NORTH AUGUSTA PO BOX 6400 NORTH AUGUSTA SC 29841

B08 SOUTH CAROLINA MAYORS THE HONORABLE PAUL K GREENE MAYOR OF JACKSON 106 MAIN STREET PO BOX 386 JACKSON SC 29831

B08 SOUTH CAROLINA MAYORS THE HONORABLE ART HANNA MAYOR OF NEW ELLENTON PO BOX DRAWER 479 NEW ELLENTON SC 29809

B08 SOUTH CAROLINA MAYORS THE HONORABLE WILLIAM HOLMES MAYOR OF ALLENDALE CTTY HALL PO BOX 551 ALLENDALE SC 29810

B08 SOUTH CAROLINA MAYORS THE HONORABLE RICHARD E LAMAR MAYOR OF BLACKVILLE PO BOX 305 BLACKVILLE SC 29817

B08 SOUTH CAROLINA MAYORS THE HONORABLE HAROLD MCMILLEN MAYOR OF HAMPTON 608 FIRST STREET WEST HAMPTON SC 29924 B08 SOUTH CAROLINA MAYORS THE HONORABLE ET MOORE MAYOR OF SNELLING P O BOX 392 BARNWELL SC 29812-9330

.

.

B08 SOUTH CAROLINA MAYORS THE HONORABLE THOMAS R RIVERS MAYOR OF WILLISTON PO BOX 414 WILLISTON SC 29853

B08 SOUTH CAROLINA MAYORS THE HONORABLE H CREECH SANDERS MAYOR OF BARNWELL PO BOX 776 BARNWELL SC 29812

B08 SOUTH CAROLINA MAYORS THE HONORABLE DA VID M TAUB MAYOR OF BEAUFORT 414 NEW STREET BEAUFORT SC 29902

C01 SOUTH CAROLINA STATE/LOCAL AGENCIES DIVISION OF ENERGY AGRICULTURE AND NATURAL RESOURCES EDGAR A BROWN BUILDING SUITE 333 1205 PENDLETON STREET COLUMBIA SC 29201

C01 SOUTH CAROLINA STATE/LOCAL AGENCIES DIRECTOR AIKEN COUNTY PLANNING COMMISSION 828 RICHLAND AVENUE W AIKEN SC 29801

C01 SOUTH CAROLINA STATE/LOCAL AGENCIES ALLENDALE COUNTY ADMINISTRATOR PO BOX 677 ALLENDALE SC 29810

C01 SOUTH CAROLINA STATE/LOCAL AGENCIES COUNTY ADMINISTRATOR AIKEN COUNTY 828 RICHLAND A VENUE W AIKEN SC 29801

C01 SOUTH CAROLINA STATE/LOCAL AGENCIES DIRECTOR PUBLIC SAFETY OFFICE CITY OF AIKEN PO BOX 1177 AIKEN SC 29802 C01 SOUTH CAROLINA STATE/LOCAL AGENCIES CITY ADMINISTRATOR CITY OF NORTH AUGUSTA PO BOX 6400 NORTH AUGUSTA SC 29841

C01 SOUTH CAROLINA STATE/LOCAL AGENCIES BUREAU OF SOLID AND HAZARDOUS WASTE DIVISION OF HYDROGEOLOGY SOUTH CAROLINA DEPARTMENT OF HEALTH AND ENVIRONMENTAL CONTROL 2600 BULL STREET COLUMBIA SC 29201

C01 SOUTH CAROLINA STATE/LOCAL AGENCIES CHIEF BUREAU OF ENVIRONMENTAL QUALITY CONTROL LABS SOUTH CAROLINA DEPARTMENT OF HEALTH AND ENVIRONMENTAL CONTROL 2600 BULL STREET COLUMBIA SC 29201

C01 SOUTH CAROLINA STATE/LOCAL AGENCIES CHAIRMAN JACKSON TOWN COUNCIL BOX 102 JACKSON SC 29831

C01 SOUTH CAROLINA STATE/LOCAL AGENCIES COMMISSIONER SOUTH CAROLINA DEPARTMENT OF HEALTH AND ENVIRONMENTAL CONTROL 2600 BULL STREET COLUMBIA SC 29201

C01 SOUTH CAROLINA STATE/LOCAL AGENCIES CHIEF BUREAU OF WATER POLLUTION CONTROL SOUTH CAROLINA DEPARTMENT OF HEALTH AND ENVIRONMENTAL CONTROL 2600 BULL STREET COLUMBIA SC 29201

C01 SOUTH CAROLINA STATE/LOCAL AGENCIES LEGAL COUNSEL WATER RESOURCES COMMISSION STATE OF SOUTH CAROLINA 1201 MAIN STREET SUITE 1100 CAPITOL CENTER COLUMBIA SC 29201

C01 SOUTH CAROLINA STATE/LOCAL AGENCIES DIRECTOR LOW COUNTRY COUNCIL OF GOVERNMENTS PO BOX 98 YEMASSEE SC 29945 C01 SOUTH CAROLINA STATE/LOCAL AGENCIES CHIEF BUREAU OF DRINKING WATER PROTECTION SOUTH CAROLINA DEPARTMENT OF HEALTH AND ENVIRONMENTAL CONTROL 2600 BULL STREET COLUMBIA SC 29201

.

.

C01 SOUTH CAROLINA STATE/LOCAL AGENCIES COORDINATOR AIKEN COUNTY CIVIL DEFENSE 828 RICHLAND AVENUE W AIKEN SC 29801

C01 SOUTH CAROLINA STATE/LOCAL AGENCIES GENERAL MANAGER BEAUFORT-JASPER WATER & SEWER AUTHORITY PO BOX 2149 BEAUFORT SC 29901-2149

C01 SOUTH CAROLINA STATE/LOCAL AGENCIES STATE GEOLOGIST SOUTH CAROLINA GEOLOGICAL SURVEY 5 GEOLOGY ROAD COLUMBIA SC 29210

C01 SOUTH CAROLINA STATE/LOCAL AGENCIES CHIEF BUREAU OF AIR QUALITY CONTROL SOUTH CAROLINA DEPARTMENT OF HEALTH AND ENVIRONMENTAL CONTROL 2600 BULL STREET COLUMBIA SC 29201

C01 SOUTH CAROLINA STATE/LOCAL AGENCIES CHAIRMAN OF THE BOARD BEAUFORT-JASPER WATER & SEWER AUTHORITY PO BOX 2149 BEAUFORT SC 29901-2149

C01 SOUTH CAROLINA STATE/LOCAL AGENCIES RICHLAND COUNTY COUNCIL 3333 HEYWARD STREET COLUMBIA SC 29205

CO1 SOUTH CAROLINA STATE/LOCAL AGENCIES BEAUFORT-JASPER WATER & SEWER AUTHORITY PO BOX 2149 BEAUFORT SC 29901-2149

CO1 SOUTH CAROLINA STATE/LOCAL AGENCIES DEPUTY COMMISSIONER ENVIRONMENTAL QUALITY CONTROL SOUTH CAROLINA DEPARTMENT OF HEALTH AND ENVIRONMENTAL CONTROL 2600 BULL STREET COLUMBIA SC 29201 C01 SOUTH CAROLINA STATE/LOCAL AGENCIES CHIEF BUREAU OF RADIOLOGICAL HEALTH SOUTH CAROLINA DEPARTMENT OF HEALTH AND ENVIRONMENTAL CONTROL 2600 BULL STREET COLUMBIA SC 29201

C01 SOUTH CAROLINA STATE/LOCAL AGENCIES DEPUTY DIRECTOR WATER RESOURCES COMMISSION STATE OF SOUTH CAROLINA 1201 MAIN STREET SUITE 1100 CAPITOL CENTER COLUMBIA SC 29201

C01 SOUTH CAROLINA STATE/LOCAL AGENCIES DIRECTOR SOUTH CAROLINA STATE DEVELOPMENT BOARD PO BOX 927 COLUMBIA SC 29202

C01 SOUTH CAROLINA STATE/LOCAL AGENCIES CHIEF BUREAU OF SOLID AND HAZARDOUS WASTE MANAGEMENT SOUTH CAROLINA DEPARTMENT OF HEALTH AND ENVIRONMENTAL CONTROL 2600 BULL STREET COLUMBIA SC 29201

C01 SOUTH CAROLINA STATE/LOCAL AGENCIES EXECUTIVE DIRECTOR WATER RESOURCES COMMISSION STATE OF SOUTH CAROLINA 1201 MAIN STREET SUITE 1100 CAPITOL CENTER COLUMBIA SC 29201

C01 SOUTH CAROLINA STATE/LOCAL AGENCIES CHAIRMAN ALLENDALE CITY COUNCIL PO BOX 338 FAIRFAX SC 29827

C01 SOUTH CAROLINA STATE/LOCAL AGENCIES CITY MANAGER CITY OF AIKEN PO BOX 1177 AIKEN SC 29802

C01 SOUTH CAROLINA STATE/LOCAL AGENCIES CITY MANAGER CITY OF BEAUFORT CITY HALL 302 CARTERET STREET BEAUFORT SC 29901 C01 SOUTH CAROLINA STATE/LOCAL AGENCIES CHAIRMAN AIKEN COUNTY COUNCIL 828 RICHLAND A VENUE W AIKEN SC 29801

.

.

C01 SOUTH CAROLINA STATE/LOCAL AGENCIES ADMINISTRATOR BEAUFORT COUNTY PO DRAWER 1228 BEAUFORT SC 29901

C01 GEORGIA STATE/LOCAL AGENCIES CHAIRMAN COLUMBIA COUNTY COMMISSION 630 WASHINGTON WEST DR PO BOX 498 EVANS GA 30809

C01 GEORGIA STATE/LOCAL AGENCIES ADMINISTRATOR COLUMBIA COUNTY PO BOX 498 EVANS GA 30809

C01 SOUTH CAROLINA STATE/LOCAL AGENCIES CHAIRMAN BEAUFORT COUNTY COUNCIL PO DRAWER 7923 HILTON HEAD ISLAND SC 29938

C01 SOUTH CAROLINA STATE/LOCAL AGENCIES ADMINISTRATOR HAMPTON COUNTY 201 JACKSON STREET W HAMPTON SC 29924

C01 SOUTH CAROLINA STATE/LOCAL AGENCIES ADMINISTRATOR CITY OF NORTH AUGUSTA PO BOX 6400 NORTH AUGUSTA SC 29841

C01 SOUTH CAROLINA STATE/LOCAL AGENCIES MR DANNY BLACK CHAIRMAN BARNWELL COUNTY COUNCIL COUNTY OFFICE BUILDING PO BOX 443 BARNWELL SC 29812

C01 SOUTH CAROLINA STATE/LOCAL AGENCIES MR ROBERT T BOLAND ADMINISTRATOR BARNWELL COUNTY COUNCIL ROOM 101 COUNTY OFFICE BUILDING BARNWELL SC 29812 C01 SOUTH CAROLINA STATE/LOCAL AGENCIES MR LEE S BOWERS CHAIRMAN HAMPTON COUNTY COUNCIL PO BOX 40 ESTILLSC 29918

C01 SOUTH CAROLINA STATE/LOCAL AGENCIES SHARON CRIBB SOUTH CAROLINA DEPARTMENT OF HEALTH AND ENVIRONMENTAL CONTROL NUCLEAR EMERGENCY PLANNING BUREAU OF SOLID AND HAZARDOUS WASTE 2600 BULL STREET COLUMBIA SC 29201

C01 SOUTH CAROLINA STATE/LOCAL AGENCIES MR. JOE DENNIS SOUTH CAROLINA WATER RESOURCES COMMISSION SOUTH CAROLINA PROJECT NOTIFICATION AND REVIEW 1201 MAIN STREET SUITE 1100 COLUMBIA SC 29201

C01 SOUTH CAROLINA STATE/LOCAL AGENCIES MR IAN D HILL INTERGOVERNMENTAL REVIEW COORDINATOR STATE HISTORIC PRESERVATION OFFICE SOUTH CAROLINA DEPARTMENT OF ARCHIVES AND HISTORY 1430 SENATE STREET PO BOX 11669 COLUMBIA SC 29211

C01 SOUTH CAROLINA STATE/LOCAL AGENCIES MRS PEGGY REINHART C/O BARNWELL COUNTY OFFICE BUILDING BARNWELL SC 29812

C01 SOUTH CAROLINA STATE/LOCAL AGENCIES STACY RICHARDSON SOUTH CAROLINA DEPARTMENT OF HEALTH AND ENVIRONMENTAL CONTROL EQC ADMINISTRATION 2600 BULL STREET COLUMBIA SC 29201

C01 SOUTH CAROLINA STATE/LOCAL AGENCIES MR STEVE RICHARDSON SOUTH CAROLINA DEPARTMENT OF HEALTH AND ENVIRONMENTAL CONTROL EQC ADMINISTRATION 2600 BULL STREET COLUMBIA SC 29201 C01 SOUTH CAROLINA STATE/LOCAL AGENCIES MR CARLISLE ROBERTS JR GOVERNORS DIVISION OF NATURAL RESOURCES C/O JOHN KEMP SOUTH CAROLINA PROJECT NOTIFICATION AND REVIEW 1205 PENDLETON STREET COLUMBIA SC 29201

.

•

C01 SOUTH CAROLINA STATE/LOCAL AGENCIES DR JAMES A TIMMERMAN JR EXECUTIVE DIRECTOR SOUTH CAROLINA WILDLIFE AND MARINE RESOURCES DEPARTMENT PO BOX 167 COLUMBIA SC 29202

CAB01 CITIZENS ADVISORY BOARD MEMBER MS JULIE ARBOGAST RT 2 BOX 371 BARNWELL SC 29812

CAB01 CTTIZENS ADVISORY BOARD MEMBER MS ANNE N BROWN 275 DUNCAN ROAD NORTH AUGUSTA SC 29841

CAB01 CITIZENS ADVISORY BOARD MEMBER MS LENOLA COOKS 1715 OLD EDGEFIELD RD NORTH AUGUSTA SC 29841

CAB01 CTITZENS ADVISORY BOARD MEMBER MR THOMAS W COSTIKYAN 6 DOE POINT DATAW ISLAND SC 29920

CAB01 CITIZENS ADVISORY BOARD MEMBER

MR BRIAN COSTNER ENERGY RESEARCH FOUNDATION 537 HARDEN STREET COLUMBIA SC 29205

CAB01 CITIZENS ADVISORY BOARD MEMBER MR JEFF CRANE US ENVIRONMENTAL PROTECTION AGENCY REGION IV SRS REMEDIAL PROJECT MANAGER

345 COURTLAND STREET NE ATLANTA GA 30365

CAB01 CITIZENS ADVISORY BOARD MEMBER MR MILES N GRANT 806 HILL PLACE BRUNSWICK GA 31520 CAB01 CTITZENS ADVISORY BOARD MEMBER MR THOMAS GREENE 1919 BYRNES ROAD NORTH AUGUSTA SC 29841

CAB01 CTITZENS ADVISORY BOARD MEMBER MS RACHAEL KEARSE HARPER PO BOX 98 ESTILL SC 29918

CAB01 CITIZENS ADVISORY BOARD MEMBER MR THOMAS F HEENAN ASSISTANT MANAGER FOR ENVIRONMENTAL RESTORATION AND SOLID WASTE US DEPARTMENT OF ENERGY PO BOX A AIKEN SC 29802

CAB01 CTITZENS ADVISORY BOARD MEMBER MS ALICE HOLLINGSWORTH STAR RT BOX 294 1/2 BEAUFORT SC 29902

CAB01 CITIZENS ADVISORY BOARD MEMBER MR THELONIOUS A JONES 2010 LANIER ROAD AUGUSTA GA 30909

CAB01 CITIZENS ADVISORY BOARD MEMBER REVEREND WALTER JONES 3637 NASSAU DRIVE AUGUSTA GA 30909

CAB01 CITIZENS ADVISORY BOARD MEMBER MR HARRY JUE WATER AND WASTEWATER OPERATIONS CITY OF SAVANNAH PO BOX 1027 SAVANNAH GA 31402

CAB01 CITIZENS ADVISORY BOARD MEMBER MS ANN G LOADHOLT PO BOX 365 BARNWELL SC 29812

CAB01 CITIZENS ADVISORY BOARD MEMBER MS KATHERINE MAY 3597 PEBBLE BEACH DRIVE MARTINEZ GA 30907

CAB01 CITIZENS ADVISORY BOARD MEMBER MS MILDRED MCCLAIN 720 MAUPAS AVENUE SAVANNAH GA 31401 CAB01 CITIZENS ADVISORY BOARD MEMBER MS JOSEPHINE A NESTOR 3371 LAKE FOREST VILLAS HILTON HEAD ISLAND SC 29928

.

.

CAB01 CITIZENS ADVISORY BOARD MEMBER MR LANE D PARKER 110 GREENLAND DRIVE NORTH AUGUSTA SC 29841

CAB01 CITIZENS ADVISORY BOARD MEMBER MS FRANCIS ANN RAGAN FEDERAL FACILITY LIAISON ENVIRONMENTAL QUALITY CONTROL SC DEPARTMENT OF HEALTH AND ENVIRONMENTAL CONTROL 2600 BULL STREET COLUMBIA SC 29201

CAB01 CITIZENS ADVISORY BOARD MEMBER DR KAMALAKAR B RAUT 708 PENN WALLER ROAD SAVANNAH GA 31410

CAB01 CITIZENS ADVISORY BOARD MEMBER MS MYRA REECE DIRECTOR LOWER SAVANNAH DISTRICT OFFICE SC DEPARTMENT OF HEALTH AND ENVIRONMENTAL CONTROL 218 BEAUFORT ST NE AIKEN SC 29801

CAB01 CITIZENS ADVISORY BOARD MEMBER MR STEVEN D RICHARDSON ASSISTANT MANAGER FOR HIGH LEVEL WASTE US DEPARTMENT OF ENERGY PO BOX A AIKEN SC 29802

CAB01 CITIZENS ADVISORY BOARD MEMBER MR ROBERT H SLAY PO BOX 192 BEECH ISLAND SC 29842

CAB01 CITIZENS ADVISORY BOARD MEMBER MS PERJETTA K SMITH 128 WINDY MILL DRIVE NORTH AUGUSTA SC 29841

CAB01 CITIZENS ADVISORY BOARD MEMBER MR MOSES TODD RICHMOND COUNTY BOARD OF COMMISSIONERS COUNTY MUNICIPAL BLDG ROOM 605 530 GREENE STREET AUGUSTA GA 30911 CAB01 CITIZENS ADVISORY BOARD MEMBER MS CAMILLA WARREN CHIEF DOE REMEDIAL SECTION US ENVIRONMENTAL PROTECTION AGENCY 345 COURTLAND STREET NE ATLANTA GA 30365

CAB01 CITIZENS ADVISORY BOARD MEMBER MS BEAURINE H WILKINS 2524 RHODES DRIVE AUGUSTA GA 30906

D01 GEORGIA SENATE THE HONORABLE FRANK A ALBERT GEORGIA SENATE PO BOX 1461 AUGUSTA GA 30903

D01 GEORGIA SENATE THE HONORABLE DONALD E CHEEKS 3047 WALTON WAY AUGUSTA GA 30909

D01 GEORGIA SENATE THE HONORABLE J TOM COLEMAN GEORGIA SENATE PO BOX 22398 SAVANNAH GA 31403

D01 GEORGIA SENATE THE HONONABLE CHARLES W WALKER GEORGIA SENATE 1143 LANEY WALKER BLVD AUGUSTA GA 30901

D02 GEORGIA HOUSE OF REPRESENTATIVES THE HONORABLE GEORGE M BROWN PO BOX 1114 AUGUSTA GA 30903

D02 GEORGIA HOUSE OF REPRESENTATIVES THE HONORABLE JACK CONNELL PO BOX 308 AUGUSTA GA 30903

D02 GEORGIA HOUSE OF REPRESENTATIVES THE HONORABLE SONNY DIXON 74 BAZEMORE AVENUE PO BOX 18266 GARDEN CITY GA 31408

D02 GEORGIA HOUSE OF REPRESENTATIVES THE HONORABLE MARTHA MOORE 12 PLANTATION HILLS DRIVE EVANS GA 30809 D02 GEORGIA HOUSE OF REPRESENTATIVES THE HONORABLE MIKE PADGETT 1140 BENNOCK MILL ROAD AUGUSTA GA 30906

.

.

D02 GEORGIA HOUSE OF REPRESENTATIVES THE HONORABLE ROBIN L WILLIAMS 3322 WHEELER ROAD AUGUSTA GA 30909

D05 GA STATEWIDE OFFICES THE HONORABLE PIERRE HOWARD LIEUTENANT GOVERNOR OF GEORGIA 240 STATE CAPITAL ATLANTA GA 30334

D05 GEORGIA STATEWIDE OFFICES THE HONORABLE ZELL MILLER GOVERNOR OF GEORGIA 240 STATE CAPITAL ATLANTA GA 30335

D08 GEORGIA MAYORS THE HONORABLE GEORGE L DELOACH MAYOR OF WAYNESBORO 628 MYRICK STREET WAYNESBORO GA 30830

D08 GEORGIA MAYORS THE HONORABLE CHARLES A DEVANEY MAYOR OF AUGUSTA CITY COUNTY BUILDING 530 GREENE STREET AUGUSTA GA 30911

E01 GEORGIA STATE/LOCAL AGENCIES DIRECTOR AUGUSTA-RICHMOND COUNTY PLANNING COMMISSION 525 TELFAIR STREET AUGUSTA GA 30911

E01 GEORGIA STATE/LOCAL AGENCIES BURKE COUNTY COUNTY ADMINISTRATOR PO BOX 62 WAYNESBORO GA 30830

E01 GEORGIA STATE/LOCAL AGENCIES CHAIRMAN BURKE COUNTY COMMISSIONERS BURKE COUNTY COURTHOUSE PO BOX 62 WAYNESBORO GA 30830 E01 GEORGIA STATE/LOCAL AGENCIES DIRECTOR CENTRAL SAVANNAH RIVER AREA PLANNING AND DEVELOPMENT COMMISSION 2123 WRIGHTSBORO ROAD PO BOX 2800 AUGUSTA GA 30904

E01 GEORGIA STATE/LOCAL AGENCIES MR J L SETSER PROGRAM COORDINATION BRANCH ENVIRONMENTAL RADIATION PROGRAMS ENVIRONMENTAL PROTECTION DIVISION GEORGIA DEPARTMENT OF NATURAL RESOURCES SUITE 1152 EAST TOWER FLOYD BUILDING 205 BUTLER STREET ATLANTA GA 30334

E01 GEORGIA STATE/LOCAL AGENCIES MR J D TANNER GEORGIA DEPARTMENT OF NATURAL RESOURCES SUITE 1152 EAST TOWER FLOYD BUILDING 205 BUTLER STREET ATLANTA GA 30334

F01 FEDERAL AGENCIES US ENVIRONMENTAL PROTECTION AGENCY REGION IV 3-AIR ATTN JOHN RICHARDS 345 COURTLAND STREET NE ATLANTA GA 30365

F01 FEDERAL AGENCIES MR WILLIAM ABERCROMBIE STATE CONSERVATIONIST SOIL CONSERVATION SERVICE US DEPARTMENT OF AGRICULTURE 1835 ASSEMBLY STREET ROOM 950 COLUMBIA SC 29201

F01 FEDERAL AGENCIES MR JOHN E ALCOCK REGIONAL FORESTER SOUTHERN REGIONAL OFFICE FOREST SER VICE US DEPARTMENT OF AGRICULTURE 1720 PEACHTREE ROAD NW ATLANTA GA 30367 F01 FEDERAL AGENCIES MR ROGER L BANKS FIELD OFFICE SUPER VISOR ENDANGERED SPECIES OFFICE FISH AND WILDLIFE SER VICE US DEPARTMENT OF THE INTERIOR PO BOX 12559 CHARLESTON SC 29412

.

.

F01 FEDERAL AGENCIES MR DAVID COLEMAN SAVANNAH DISTRICT SAS-PD-E1 US ARMY CORPS OF ENGINEERS PO BOX 889 SAVANNAH GA 31402

F01 FEDERAL AGENCIES MR STEVE GILBERT FISH AND WILDLIFE SERVICE US DEPARTMENT OF THE INTERIOR PO BOX 12559 CHARLESTON SC 29412

F01 FEDERAL AGENCIES MR CLARENCE HAM CHARLESTON DISTRICT SAC CO-P US ARMY CORPS OF ENGINEERS PO BOX 919 CHARLESTON SC 29402-0919

F01 FEDERAL AGENCIES MR DAVID HOPKINS DOE COORDINATOR FEDERAL ACTIVITIES BRANCH US ENVIRONMENTAL PROTECTION AGENCY REGION IV 345 COURTLAND STREET ATLANTA GA 30365

F01 FEDERAL AGENCIES MR ARTHUR G LINTON FEDERAL FACILITIES COORDINATOR FEDERAL ACTIVITIES BRANCH OFFICE OF POLICY AND MANAGEMENT US ENVIRONMENTAL PROTECTION AGENCY REGION IV 345 COURTLAND STREET NE ATLANTA GA 30365

F01 FEDERAL AGENCIES MR WARREN T PARKER FIELD OFFICE SUPER VISOR ENDANGERED SPECIES OFFICE FISH AND WILDLIFE SER VICE US DEPARTMENT OF THE INTERIOR 330 RIDGEFIELD CT ASHEVILLE NC 28806-2210 F01 FEDERAL AGENCIES MR GLENN G PATTERSON DISTRICT CHIEF WATER RESOURCES DIVISION US GEOLOGICAL SURVEY STROM THURMOND FEDERAL BUILDING STEPHENSON OFFICE CENTER SUITE 129 720 GRACERN ROAD COLUMBIA SC 29210-7655

F01 FEDERAL AGENCIES MR JAMES W PULLIAM JR REGIONAL DIRECTOR (AE) OFFICE OF THE ENVIRONMENT FISH AND WILDLIFE SERVICE US DEPARTMENT OF THE INTERIOR RICHARD RUSSELL BUILDING 75 SPRING STREET ATLANTA GA 30303

F01 FEDERAL AGENCIES LT COLONEL JAMES T SCOTT DISTRICT ENGINEER CHARLESTON DISTRICT SAC CO-P US ARMY CORPS OF ENGINEERS PO BOX 919 CHARLESTON SC 29402

F01 FEDERAL AGENCIES MR GREER C TIDWELL ADMINISTRATOR US ENVIRONMENTAL PROTECTION AGENCY REGION IV 345 COURTLAND STREET NE ATLANTA GA 30365

G01 SC ENVIRONMENTAL GROUPS AND OTHER INTEREST GROUPS PRESIDENT BARNWELL CHAMBER OF COMMERCE 2004 FINLEY DRIVE BARNWELL SC 29812

G01 SC ENVIRONMENTAL GROUPS AND OTHER INTEREST GROUPS THE AUDUBON SOCIETY 2210 DEVINE STREET PO BOX 5923 COLUMBIA SC 29205

G01 SC ENVIRONMENTAL GROUPS AND OTHER INTEREST GROUPS EXECUTIVE DIRECTOR THE SOUTH CAROLINA WILDLIFE FEDERATION PO BOX 61159 COLUMBIA SC 29260-1159 G01 SC ENVIRONMENTAL GROUPS AND OTHER INTEREST GROUPS MR WALTER T AHEARN THE SOUTH CAROLINA WILDLIFE FEDERATION 4512 OAKWOOD RD COLUMBIA SC 29260-1159

.

.

G01 SC ENVIRONMENTAL GROUPS AND OTHER INTEREST GROUPS DR HOWARD T GILCHRIST FRIENDS OF THE SAVANNAH RIVER SITE 127 GREEN DRIVE WILLISTON SC 29853

G01 SC ENVIRONMENTAL GROUPS AND OTHER INTEREST GROUPS DR MARY T KELLY LEAGUE OF WOMEN VOTERS OF SOUTH CAROLINA 4018 SAND WOOD DR COLUMBIA SC 29206

G02 GA ENVIRONMENTAL GROUPS AND OTHER PUBLIC INTEREST GROUPS MR TOM CLEMENTS GREENPEACE USA INC 20 13TH STREET ATLANTA GA 30309

G02 GA ENVIRONMENTAL GROUPS AND OTHER INTEREST GROUPS DR JUDITH E GORDON NUCLEAR COORDINATOR SOUTH CAROLINA CHAPTER SIERRA CLUB PO BOX 3434 AUGUSTA GA 30904-1434

G02 GA ENVIRONMENTAL GROUPS AND OTHER INTEREST GROUPS MR A K HASAN FRIENDS OF THE SAVANNAH RIVER SITE PO BOX 1837 AUGUSTA GA 30903-1837

G02 GA ENVIRONMENTAL GROUPS AND OTHER PUBLIC INTEREST GROUPS MR ALBERT M HODGE JR METRO AUGUSTA CHAMBER OF COMMERCE PO BOX 657 AUGUSTA GA 30913

G02 GA ENVIRONMENTAL GROUPS AND OTHER PUBLIC INTEREST GROUPS
MS CHERYL D JAY
COASTAL CITIZENS FOR A CLEAN ENVIRONMENT
10 HOPECREST AVENUE
SAVANNAH GA 31406

H02 U.S. DEPARTMENT OF ENERGY - SR **MR RICHARD D BROOKS** PROGRAM MANAGER USC DEPARTMENT OF ARCHAEOLOGY AND ANTHROPOLOGY US DEPARTMENT OF ENERGY SAVANNAH RIVER OPERATIONS OFFICE BUILDING 760-11G P.O. BOX A AIKEN SC 29802 101 NEWSPAPERS AIKEN STANDARD ATTN RODDIE BURRIS STAFF WRITER 124 RUTLAND DRIVE AIKEN SC 29801 **101 NEWSPAPERS** ALLENDALE COUNTY CITIZEN LEADER ATTN EDITOR PO BOX 98 ALLENDALE SC 29810 **I01 NEWSPAPERS** THE AUGUSTA CHRONICLE ATTN MANAGING EDITOR 725 BROAD STREET **PO BOX 1928** AUGUSTA GA 30901 101 NEWSPAPERS AUGUSTA CHRONICLE ATTN JOHN WINTERS STAFF WRITER 619 MORRIS PLACE NE WASHINGTON DC 20002 **101 NEWSPAPERS** SOUTH CAROLINA BLACK MEDIA ATTN EDITOR 1310 HARDEN STREET PO BOX 11128 COLUMBIA SC 29204 101 NEWSPAPERS THE CHARLOTTE OBSERVER ATTN NEWS EDITOR 1338 MAIN STREET COLUMBIA SC 29201 101 NEWSPAPERS THE COLUMBIA STATE/RECORD ATTN NEWS EDITOR 1401 SHOP ROAD **PO BOX 1333** COLUMBIA SC 29202

I01 NEWSPAPERS THE HILTON HEAD ISLAND PACKET ATTN EDITOR NUMBER 1 POPE EXECUTIVE MALL PO BOX 5727 HILTON HEAD ISLAND SC 29928

.

.

I01 NEWSPAPERS NORTH AUGUSTA POST ATTN MS. JOANNE RAINSFORD 509 GEORGIA AVE PO BOX 7800 NORTH AUGUSTA SC 29841

IO1 NEWSPAPERS THE SAVANNAH MORNING NEWS ATTN EDITOR PO BOX 1088 SAVANNAH GA 31402

I01 NEWSPAPERS THE SAVANNAH MORNING NEWS ATTN BRAD SWOOPE REPORTER 111 WEST BAY STREET SAVANNAH GA 31401

IO1 NEWSPAPERS THE STAR ATTN NEWS EDITOR 106 BUENA VISTA AVE EAST PO BOX 6095 NORTH AUGUSTA SC 29841

I01 NEWSPAPERS THE STATE ATTN CHARLES POPE STAFF WRITER 1401 SHOP ROAD PO BOX 1333 COLUMBIA SC 29202

IO1 NEWSPAPERS THE STATESBORO HERALD ATTN EDITOR 1 HERALD SQUARE STATESBORO GA 30458

IO1 NEWSPAPERS THE WILLISTON WAY ATTN NEWS EDITOR PO BOX 1255 BARNWELL SC 29812-1255 101 NEWSPAPERS THE CHARLOTTE OBSERVER ATTN JACK HORAN STAFF WRITER 600 S TRYON STREET PO BOX 2138 CHARLOTTE NC 28202

I02 TELEVISION EXECUTIVE DIRECTOR GEORGIA ETV NETWORK 1540 STEWARD A VENUE SW ATLANTA GA 30310

IO2 TELEVISION MR BRIAN ROBERTS WAGT-TV CHANNEL 26 PO BOX 1526 AUGUSTA GA 30903

I02 TELEVISION NEWS DIRECTOR WIS-TV CHANNEL 10 1111 BULL STREET COLUMBIA SC 29202

I02 TELEVISION MR MICHAEL FRANK WJBF-TV CHANNEL 6 PO BOX 1404 AUGUSTA GA 30903

IO2 TELEVISION NEWS DIRECTOR WLTX-TV CHANNEL 19 PO DRAWER M COLUMBIA SC 29250

IO2 TELEVISION NEWS DIRECTOR WOLO-TV CHANNEL 25 PO BOX 4217 COLUMBIA SC 29240

IO2 TELEVISION MS ESTELLE PARSLEY WRDW-TV CHANNEL 12 PO DRAWER 1212 AUGUSTA GA 30903 • • •

102 TELEVISION DIRECTOR PROGRAM OPERATIONS WRLK-TV SC ETV 2712 MILLWOOD AVENUE COLUMBIA SC 29205

M01 STATE SINGLE POINTS OF CONTACT ADMINISTRATOR GEORGIA STATE CLEARINGHOUSE OFFICE OF PLANNING AND BUDGET 254 WASHINGTON STREET ATLANTA GA 30334

M01 STATE SINGLE POINT OF CONTACT MS OMEAGIA BURGESS GRANT SERVICES OFFICE OF THE GOVERNOR EDGAR A BROWN BUILDING 1205 PENDLETON STREET ROOM 477 COLUMBIA SC 29201