## **Environmental Management - Grand Junction Office**



# 2007 Annual Site Environmental Report Moab UMTRA Project

August 2008



## Office of Environmental Management

# **Annual Site Environmental Report For Calendar Year 2007**

**Moab UMTRA Project** 

August 2008

## **Contents**

Exec	cutive S	Summary	1
1.0	Intro	duction	7
	1.1	Background	7
	1.2	Site History	11
	1.3	Current Status of the Moab UMTRA Project	12
2.0	Com	pliance Summary	13
	2.1	Compliance Status	13
		2.1.1 Floyd D. Spence Act	13
		2.1.2 Uranium Mill Tailings Radiation Control Act	13
		2.1.3 National Environmental Policy Act	14
		2.1.4 Clean Air Act/National Emission Standards for Hazardous Air Pollutants.	15
		2.1.5 Clean Water Act/National Pollutant Discharge Elimination System	17
		2.1.6 Clean Water Act/Executive Order 11990, Protection of Wetlands	18
		2.1.7 Resource Conservation and Recovery Act	18
		2.1.8 Executive Order 13101: Greening the Government through Waste	
		Prevention, Recycling, and Federal Acquisition, and Executive	
		Order 13148: Greening the Government through Leadership in	
		Environmental Management	18
		2.1.9 Toxic Substances Control Act	
		2.1.10 Superfund Amendments and Reauthorization Act, Title III: Executive	
		Order 12856 Federal Compliance with Right-to-Know Laws and	
		Pollution Prevention Requirements	19
		2.1.11 Endangered Species Act and Migratory Bird Treaty Act	20
		2.1.12 Executive Order 11988: Floodplain Management	21
		2.1.13 Safe Drinking Water Act	21
		2.1.14 National Historic Preservation Act	21
		2.1.15 Utah Water Rights Law	22
		2.1.16 Federal Insecticide, Fungicide, and Rodenticide Act	23
		2.1.17 Surface Remediation of Moab Site	
	2.2	Current Issues and Actions	23
		2.2.1 Summary of Moab UMTRA Project	23
3.0	Envi	ronmental Management System	25
	3.1	General Requirements	25
	3.2	Environmental Policy Statement	25
	3.3	Self-Declaration Process	25
	3.4	Environmental Aspects, Objectives, and Targets	26
	3.5	Training, Awareness, and Competence	27
	3.6	Communication	27
	3.7	EMS Documentation	29
	3.8	Document Control	
	3.9	Operational Control	29
	3.10	Emergency Preparedness and Response	29

4.0	Env	ironmeı	ntal Program Information	31
	4.1	Envir	conmental Air Monitoring	31
		4.1.1	Atmospheric Radon	33
			Direct Gamma Radiation	
		4.1.3	Airborne Radioparticulates	37
		4.1.4	Fugitive Dust.	38
		4.1.5	Meteorological Monitoring	38
	4.2	Surfa	ce and Ground Water Monitoring	39
		4.2.1	Surface Water	39
		4.2.2	Ground Water	39
	4.3	4.3 Sediment and Soil Characterization		
	4.4		e Management	
		4.4.1	Residual Radioactive Materials	43
		4.4.2	Low-Level Waste Management	44
			Best Management Practice Area	
	4.5	Pollut	tion Prevention	44
		4.5.1	Source Reduction	44
		4.5.2	Reuse and Recycling.	45
		4.5.3	Affirmative Procurement	45
		4.5.4	Energy Conservation.	45
5.0	Air	Monito	ring Summary	46
	5.1	Envir	onmental Air Monitoring	46
		5.1.1	Atmospheric Radon	46
		5.1.2	Direct Gamma Radiation	48
		5.1.3	Air Particulates	49
		5.1.4	Public Radiological Dose/Exposure Summary	51
6.0	Wat	er Mon	itoring Program	54
	6.1		ogeology	
	6.2	Surfa	ce Water Analytical Results	54
7.0	Quality Assurance			
	7.1 Sampling			
	7.2	2 Laboratory Analysis		
	7.3	Data	and Records Management	58
9.0	Dof	rangas		50

## **Tables**

Table 2–1. Permits/Agreements Active in 2007 at the Moab UMTRA Project	. 24
Table 3–1. Environmental Management System (EMS) Significant Aspects, Objectives,	
and Targets for the DOE/EnergySolutions Management Team – FY 2007	. 28
Table 4–1. Summary of Environmental Air Monitoring Locations at the Moab and Crescent	
Junction Sites	. 32
Table 5–1. Summary of Environmental Radon and Gamma Monitoring Data for the Moab and	
Crescent Junction Sites for Calendar Year 2007	. 47
Table 5–2. Summary of Derived Concentration Guides for Inhaled Air Radionuclides	
Monitored at the Moab Site	. 49
Table 5–3. Summary of Radioparticulate Air Monitoring Data for the Moab Site for	
Calendar Year 2007	. 50
Table 5–4. Summary of Radioparticulate Air Monitoring Data for the Crescent Junction	
Site for Calendar Year 2007	. 51
Table 5–5. Meteorological Data Summary for the Moab Site for Calendar Year 2007	
Table 6–1. Comparison of State of Utah Water Quality Standards with 2007	
Maximum Concentrations in Colorado River.	. 55
Table 6–2. Surface Locations with Ammonia Concentrations Exceeding Two Times	
Background During 2007	. 56
Figures	
Figure 1–1. Location of the Moab and Crescent Junction Sites in Grand County, Utah	8
Figure 1–2. Location of the Moab Site in Relation to the City of Moab, Utah	9
Figure 1–3. Moab Site Features Map	
Figure 4–1. Onsite Air and Direct Gamma Monitoring Locations	. 34
Figure 4–2. Offsite Air and Direct Gamma Monitoring Locations	. 35
Figure 4–3. Sampling Location Map for the Crescent Junction Site	. 36
Figure 4-4. Interim Action Surface Water and Ground Water Sampling Locations in 2007	. 41
Figure 4–5. Routine Ground Water and Surface Water Monitoring Locations in 2007	. 42
Appendices	
Appendix A. 2007 Ammonia Sampling Results for Surface Water	63
Appendix B. Acronyms	68

#### **Executive Summary**

This Annual Site Environmental Report (ASER) presents information pertaining to environmental activities conducted under the Moab Uranium Mill Tailings Remedial Action (UMTRA) Project during calendar year (CY) 2007. This report includes Moab UMTRA Project activities at both the Moab Site located in Moab, Utah, and the Crescent Junction Site, located northeast of the junction of Interstate 70 (I-70) and State Highway 191 (US-191) approximately 30 miles north of the Moab Site. The Moab Site is owned by the U.S. Department of Energy (DOE). Jurisdiction of the Crescent Junction Site has been transferred to DOE through a permanent land transfer action from the Bureau of Land Management (BLM). DOE's Office of Environmental Management (EM), located in Grand Junction, Colorado, operates both sites.

EnergySolutions, the Remedial Action Contractor (RAC) for DOE-EM, prepared this ASER in cooperation with S&K Aerospace, Inc., the Technical Assistance Contractor (TAC), and in accordance with the requirements of DOE Order 231.1A, Environment, Safety, and Health Reporting, DOE Order 5400.5, Radiation Protection of the Public and the Environment, and supplemental guidance from DOE Headquarters. All DOE facilities that conduct significant environmental protection programs shall prepare an annual site report, the purpose of which is to present summary environmental data that characterize site environmental management performance, confirm compliance with environmental standards and requirements, and highlight significant programs and efforts. The ASER is a key component of DOE efforts to keep the public informed of environmental conditions at DOE sites. Consequently, this report contains the most accurate and complete monitoring data available and current compliance information for CY 2007.

DOE took possession of the Moab Site in October 2001, and as the new custodian of this property, one of DOE's first actions was to secure the property boundary and any onsite facilities that presented an imminent risk or hazard to the public, site workers, or the environment. Primary site activities in 2007 included site management, security, and maintenance actions; continued site assessment, characterization, and remediation; waste management and pollution prevention; continued operation of the Initial and Interim Action ground water remediation projects; and environmental compliance monitoring (air and surface water). Baseline air monitoring and meteorological data collection continued at Crescent Junction during CY 2007.

All activities performed at the Moab UMTRA Project during 2007 were conducted in compliance with applicable federal, state, and local regulations and requirements, and with applicable DOE orders. During CY 2007, the Moab and Crescent Junction sites received no notices of violation and did not have any occurrences that required reporting to outside agencies.

#### Project Accomplishments and Activities for Calendar Year 2007

The following are significant accomplishments, and activities conducted for the Moab UMTRA Project during 2007:

#### Site Management, Security, and Maintenance

- Physical security of the site perimeter was maintained (e.g., upgraded and repaired existing perimeter fencing, posted current applicable warning signs, implemented institutional controls as appropriate).
- DOE continued its general "housekeeping" efforts to improve the site's safety and environmental conditions, and to clean up and repair facilities and structures.
- Site conditions and facilities were stabilized (implemented fugitive dust controls and storm water runoff controls, established radiological barriers, locked former mill buildings, and improved onsite roads and ponds).
- Repairs were made following localized storm events that caused erosion damage.
- A site access-control facility consisting of a decontamination trailer, office trailers, and several sea-land equipment storage units was maintained.
- General ongoing maintenance of roads, utilities, fences, water-diversion structures, pipelines, and pumps were maintained.
- A new badging system was implemented following the award of the Remedial Action Contract and Technical Assistance Contract in June 2007.

#### Site Remediation and Construction Activities

- Removal of contaminated soil from the Moab Site and adjacent vicinity properties continued. Approximately 62,800 cubic yards of soil were remediated. The surface soil contamination was mainly from a wind-blown source.
- The contaminated footprint at or near the Moab Site was reduced by 32 acres through remediation of contaminated soil.
- Remediation of contaminated soils associated with the planned lid/de-lid area was performed, along with a drainage improvement project adjacent to US-191.

#### Waste Management and Pollution Prevention

- Approximately 150 gallons of non-radioactive waste oil was consumed in a waste oil burner at the Moab Site.
- The Best Management Practice Area (BMPA) was maintained. This area is a lined and bermed impoundment designed to safely store and isolate potential waste materials until they can be permanently disposed.
- DOE participates in a program offered by the Rocky Mountain Power to purchase electricity generated by a renewable source (wind power) for the site's electrical needs.

 Approximately 500 pounds of paper, 200 pounds of plastic, and 200 pounds of aluminum cans were recycled.

#### **Environmental Compliance**

- Site dust controls were maintained in accordance with the *Moab Site Fugitive Dust Control Plan* (DOE 2002b).
- Site storm water controls were maintained and inspections were conducted at least monthly in accordance with the *Moab Site Storm Water Pollution Prevention Plan* (DOE 2002c).
- Three *Temporary Change Applications* were prepared and submitted to the Utah Division of Water Rights for the temporary change in use of existing water rights to support the remediation of the private property south of the tailings pile and the Initial and Interim Action ground water remediation projects.

#### **Environmental Air Monitoring**

- Both onsite and offsite environmental air monitoring activities were conducted in accordance with the *Environmental Air Monitoring Sampling and Analysis Plan* (DOE 2007) for the Moab and Crescent Junction Sites. Parameters monitored at both sites include radon-222, direct gamma radiation, and radioparticulate matter (polonium-210, radium-226, thorium-230, and total uranium). For the Moab Site, the air monitoring network is designed to collect data from the Moab Site, the surrounding community, and background locations. At the Crescent Junction Site, the air-monitoring network is designed to collect initial baseline data at and near the site before disposal of radioactive materials commence.
- Meteorological monitoring data continued to be collected from a monitoring station that was installed at the Moab Site in 2002. Baseline meteorological monitoring continued at a monitoring station installed near the Crescent Junction Site in 2005.
- Quarterly environmental air monitoring reports were prepared that summarize and trend
  the air monitoring data collected from the Moab and Crescent Junction sites and
  surrounding communities and compare the monitoring data to exposure limits and
  guidelines.
- Interior radon monitoring was conducted at the Maximally Exposed Individual (MEI) locations, the closest continuously occupied residences to the Moab and Crescent Junction sites. The MEI locations represent the worst-case exposure scenario to a member of the general public.

#### **Ground Water and Surface Water Monitoring**

- Extensive ground water and surface water monitoring and field investigations were conducted throughout 2007.
- A total of 41 remediation wells were utilized for the Interim Action ground water program in 2007, and monthly performance data was collected.

- Technical reports associated with assessment of Interim Action performance (e.g., calculation sets and data validation packages) and of ground water and surface water conditions and contaminants were prepared.
- Surface water samples were collected from potential endangered fish habitat to evaluate effects from discharge of contaminated ground water. The Initial Action to flush river backwater with fresh water was implemented in late May.
- Biota monitoring was conducted in 2007 to visually monitor potential site-related impacts in fish habitat areas. No adverse effects were observed.

#### **Compliance Summary for Calendar Year 2007**

#### Ground Water/Surface Water

The principle surface water feature in the vicinity of the Moab Site is the Colorado River, which flows adjacent to the east boundary of the site. Ground water discharge from the Moab Site has caused localized degradation of surface water quality in the Colorado River. Ammonia is the contaminant of greatest concern that is discharging to the river; other contaminants have been detected (e.g., uranium and sulfate). There are no perennial surface water features at Crescent Junction and minimal ground water.

The primary purpose for conducting active ground water remediation is to improve surface water quality. Throughout 2007, the DOE operated the ground water Interim Action system and conducted extensive ground water and surface water monitoring to assess system performance. Ten surface water samples collected in 2007 exceeded ambient water quality criteria (acute, chronic, or both) for ammonia, however, only one sample exceeded the acute criteria, which is important for seasonal aquatic use of backwater. Results indicating that discharge of site ground water are having only a very local and temporary effect on surface water quality. Sampling was biased toward areas where highest ammonia concentrations discharge to the river. The highest concentrations of all contaminants were in shallow, low velocity portions of the river; contaminant concentrations in the main channel were at background concentrations.

#### Environmental Air Monitoring

DOE's environmental air monitoring strategy for the Moab UMTRA Project is designed to monitor public and environmental exposures to airborne contaminants that are directly attributable to the uranium mill tailings and other contaminated materials stockpiled at the Moab Site. Specifically, DOE's air monitoring strategy targets concentrations of radon-222 gas, airborne radioparticulates, exposure levels to direct gamma radiation, and fugitive dust emissions. The Moab and Crescent Junction sites' environmental air-monitoring networks consist of onsite, offsite, and background sampling locations.

#### Moab Site

During 2007, DOE ambient air monitoring data for public exposure (offsite) indicated there was one radon concentration that exceeded DOE indoor guidelines immediately south of the DOE property boundary on vacant land. Because the land is vacant, the indoor guideline is not relevant. However, data also indicated that radon concentrations and direct gamma radiation levels (attributable to the mill tailings) attenuate to near background levels within ½ mile of the

Moab Site boundary. Monitoring data from the MEI location (both interior and exterior measurements), which represents the worst-case public exposure scenario, indicate that both radon and gamma levels at all offsite monitoring locations within the Moab community were below public exposure guidelines specified by DOE guidelines.

Although onsite radon and direct gamma readings were higher than offsite readings, initial health and safety radiation results indicate that with proper Personal Protective Equipment and by limiting exposure, employees can safely work within the Contamination Area. Employees will continue to be carefully monitored to ensure safe working conditions are maintained.

Radioparticulate monitoring data at the Moab Site indicate that concentrations of airborne contaminants are several orders of magnitude below DOE public exposure limits. These data demonstrate that there were no public exposures to airborne radioparticulates that exceeded regulatory limits.

#### **Crescent Junction**

Evaluation of baseline monitoring data at the Crescent Junction Site continued in 2007. This data will be used for comparison with data that will be collected during tailings transport and disposal. Although data collection at Crescent Junction and nearby Thompson Springs has been for baseline purposes and does not represent the effect from mill tailings, data from one private residence has indicated higher than EPA recommended levels of naturally occurring radon are present. DOE is working with the individual to determine the source and possible remedial actions.

DOE aggressively controls visible emissions of fugitive dust through implementation of dustsuppression techniques and various engineering and procedural controls.

#### Public Radiological Dose/Exposure Summary

Radiological exposures to the public resulting from uranium mill tailings stored at the Moab Site consist primarily of two components: direct gamma radiation and airborne emissions of radioparticulates. Radiation associated with radon exposures (and its decay products) is addressed independently.

The direct gamma radiation exposure limit for DOE activities and operations at the Moab Site is calculated to be 181 millirem per year (mrem/yr). Although direct gamma radiation exposures were elevated at several locations along the DOE property boundary, all offsite locations were observed to be near the background concentration, which is 81 mrem/yr.

DOE must also monitor airborne radioactive materials released to the atmosphere. The DOE airborne emissions limit is 10 mrem/yr. DOE conducted continuous air particulate sampling at various onsite and offsite monitoring locations during 2006. DOE's radioparticulate monitoring targeted specific radionuclides that are common constituents of uranium mill tailings. Radioparticulate monitoring data collected at all sampling locations at the Moab Site during 2007 were below the 10 mrem/yr emissions limit.

In summary, environmental data collected for direct gamma radiation and radioparticulate air emissions during 2007 were below the public dose limits applicable to the Moab Site at all offsite monitoring locations.

#### Waste Management/Pollution Prevention

During 2007, DOE continued to manage radioactively contaminated legacy wastes to better protect the public, site workers, and the environment. These materials included industrial products and used oil. Certain legacy materials were identified for reuse, while others were disposed of onsite. Legacy used oil was safely stored within the site's BMPA. Both nonradioactive legacy used oil and nonradioactive used oil generated during 2007 was burned during colder months in onsite oil-burning space heaters.

Materials such as paper, clear plastic, aluminum cans, and automotive batteries were collected and recycled within the Moab community, and a nonhazardous solvent was used to clean grease from equipment.

Electricity generated by a pollution-free source (wind power) was purchased from the site's electric utility provider to support renewable energy. In addition, bio-based lubricants and greases were used.

#### **Distribution of This Document**

This document may be viewed in its entirety on the DOE Moab UMTRA Project website at http://www.gjem.energy.gov/moab. Hard copies may be obtained by contacting Donald Metzler, DOE Moab Federal Project Director, at (970) 257-2115 or at the address below.

U.S. Department of Energy 200 Grand Avenue, Suite 500 Grand Junction, CO 81501

Comments or questions regarding this document also may be directed to the Moab UMTRA Project toll free phone number, 1-800-637-4575 or by email at moabcomments@gjem.doe.gov.

#### 1.0 Introduction

#### 1.1 Background

The Moab UMTRA Project includes two sites: (1) the Moab Site, which is owned by the DOE; and (2) the Crescent Junction Disposal Site, which was transferred from the BLM to DOE.

#### Moab Site

The Moab Site is located in Grand County, Utah about 3 miles northwest of the city of Moab (Figure 1–1). The 439-acre site is located (Figure 1–2) on the west bank of the Colorado River at the confluence with Moab Wash. The site is bordered on the north and southwest by steep sandstone cliffs. The Colorado River forms the eastern boundary of the site. US-191 parallels the northern site boundary, and State Road 279 (SR-279) transects the west and southwest portion of the property. The Union Pacific Railroad traverses a small section of the site just west of SR-279, then enters a tunnel and emerges several miles to the southwest. Arches National Park has a common property boundary with the Moab Site on the north side of US-191, and the park entrance is located less than 1 mile northwest of the site. Canyonlands National Park is located about 12 miles to the southwest.

The Moab Site is a former uranium-ore processing facility that operated under various owners from 1956 through 1984. Uranium tailings from the milling operation were slurried to an unlined impoundment that now occupies approximately 130 acres of the western portion of the property. Uranium mill tailings are a sand like material containing radioactive material and other other contaminants that result from the processing of uranium ore. Although the milling process recovered about 95 percent of the uranium, these residues, or tailings, contain several naturally occurring radioactive elements, including uranium, thorium, radium, polonium, and radon. The tailings at the Moab Site contain contaminants in concentrations that could be hazardous to the environment and public health, and which exceed the EPA standards in Title 40 *Code of Federal Regulations* Part 192 (40 CFR 192), "Health and Environmental Protection Standards for Uranium and Thorium Mill Tailings."

The tailings pile rises 94 feet above the surrounding ground at its highest point and lies in the 100-year floodplain 750 feet from the Colorado River. The pile consists of an outer compact embankment of coarse tailings, an inner impoundment of both coarse and fine tailings, and an interim cover of uncontaminated soil. DOE estimates the total contaminated material at the Moab Site has a total mass of approximately 16 million tons and a volume of approximately 12 million cubic yards. Debris from the dismantling the mill buildings and associated structures was placed in an area at the southern toe of the pile and was covered with contaminated soils and fill. Evidence indicates that historical building materials may contain asbestos.

Radiological surveys indicate that soils off the pile also contain radioactive contaminants at concentrations above EPA standards. Besides tailings, contaminated soils, and debris, other contaminated materials requiring cleanup include ponds used during ore-processing activities, disposal trenches, other locations used for waste management during mill operation, and buried septic tanks that are assumed to be contaminated. Figure 1–3 shows the basic Moab Site features (e.g., site boundary, buildings, tailings pile and roads).

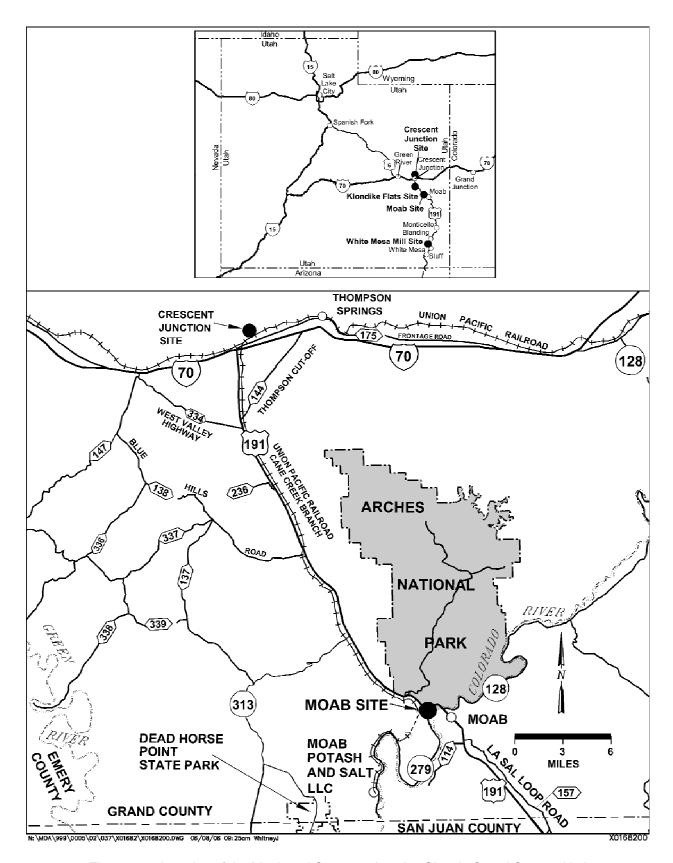


Figure 1-1. Location of the Moab and Crescent Junction Sites in Grand County, Utah

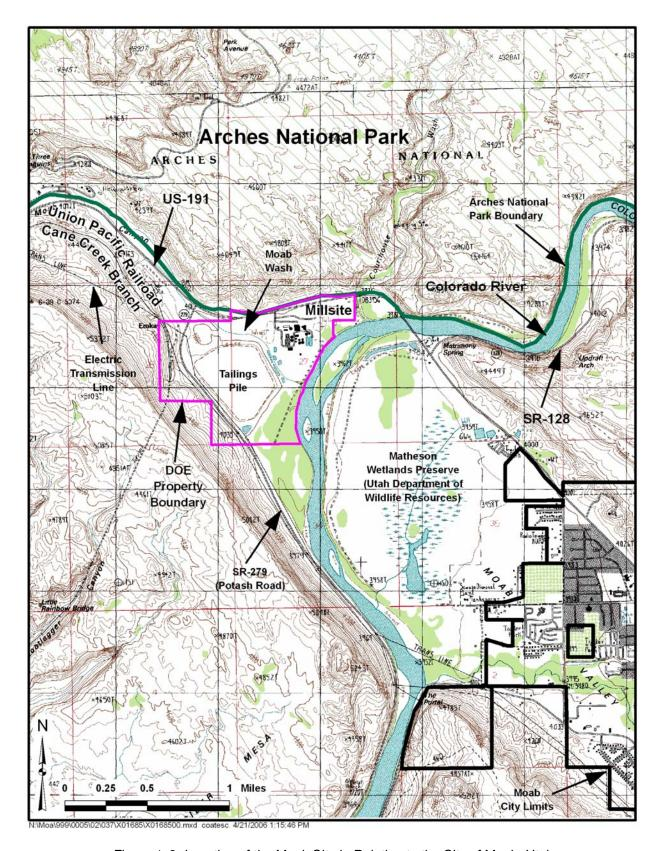


Figure 1-2. Location of the Moab Site in Relation to the City of Moab, Utah

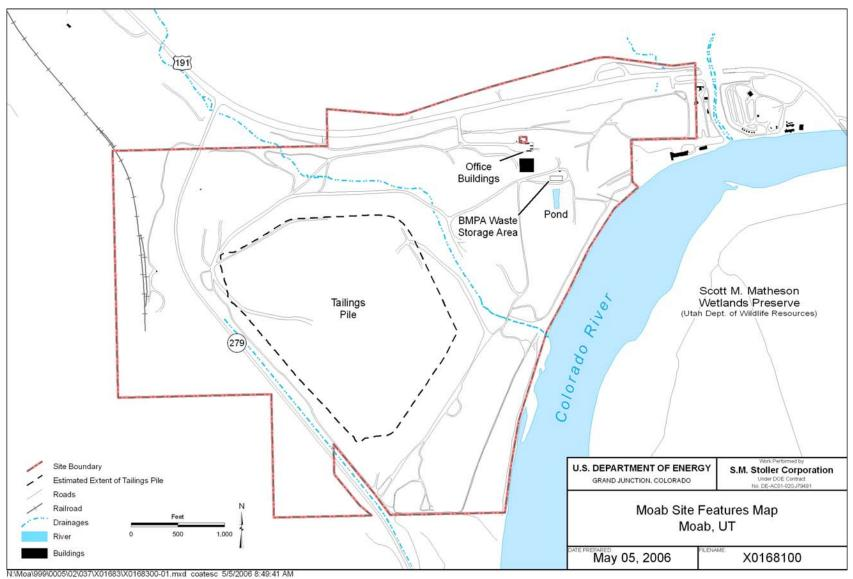


Figure 1–3. Moab Site Features Map

The surface water quality in some low-velocity areas of the Colorado River adjacent to the site has been negatively affected as a result of site-related contamination. The primary constituents of concern in ground water and surface water are ammonia and, to a lesser extent, uranium. The primary airborne contaminants of concern from the tailings pile are radon-222 gas (associated with the radioactive decay of uranium mill tailings) and fugitive dust emissions.

#### **Crescent Junction**

The Crescent Junction Site is located Approximately 1 mile northeast of the junction I-70 and US-191, and approximately 30 miles north of the Moab Site and is the location selected as the disposal cell for the uranium mill tailings.

#### 1.2 Site History

The Moab Site is a former uranium-ore processing facility that was owned and operated by the Uranium Reduction Company and later by the Atlas Minerals Corporation (Atlas) under a license issued by the U.S. Nuclear Regulatory Commission (NRC). The processing facility, which was used for processing uranium, has been dismantled except for one building that is currently used by DOE as a repair/maintenance shop and warehouse.

By 1984, all milling operations at the Moab Site had ceased. Decommissioning of the mill began in 1988, and an interim cover was placed on the tailings pile between 1989 and 1995. Atlas proposed to reclaim the tailings pile for permanent disposal in its current location but declared bankruptcy in 1998 and, in doing so, relinquished its license and forfeited its reclamation bond.

The Floyd D. Spence National Defense Authorization Act for Fiscal Year 2001 (Public Law No. 106-398) gave DOE responsibility for remediation of the Moab Site. This legislation also mandated that the Moab Site be remediated in accordance with Title I of the Uranium Mill Tailings Radiation Control Act (UMTRCA). NRC is the regulator for the Moab UMTRA Project.

To minimize potential adverse effects to human health and the environment in the short term, former site operators, custodians, and DOE have instituted environmental controls and interim actions at the Moab Site. Controls have included storm water management, dust suppression, pile-dewatering activities, and placement of an interim cover on the tailings to prevent contaminated materials from blowing off the pile. Interim actions have included restricting site access, monitoring ground water and surface water, and managing legacy chemicals to minimize the potential for releases to the environment. In addition, DOE designed a ground water extraction system (implemented in the summer of 2003) to intercept ground water contaminants (mostly ammonia and uranium) before they discharge to the Colorado River. The ground water extraction system has been expanded and now includes 41 remediation wells.

DOE developed an Environmental Impact Statement (EIS) to fulfill the National Environmental Policy Act (NEPA) requirement of considering the full range of reasonable alternatives and associated environmental effects of significant federal actions. In July 2005, DOE published the final EIS that presented the preferred alternatives of active ground water remediation and off-site disposal of the tailings pile and other contaminated materials at the proposed Crescent Junction, Utah, disposal site using predominantly rail transportation. The preferred alternatives included

cleanup and reclamation of the mill site property and certain off-site properties known as vicinity properties. DOE issued the Record of Decision (ROD) in September 2005, which detailed the selection of the preferred alternatives and the basis for that decision.

During CY 2006, DOE prepared the *Draft Remedial Action Plan and Site Design for Stabilization of Moab Title I Uranium Mill Tailings at the Crescent Junction, Utah, Disposal Site* (RAP; DOE 2006f) for the construction of a disposal cell at the Crescent Junction Site. A series of meetings were held by DOE for the NRC to brief the regulators on key elements of the RAP. The draft RAP was submitted to the NRC in September 2006, initiating NRC's 1-year review process.

#### 1.3 Current Status of the Moab UMTRA Project

The purpose of the ASER is to provide DOE, state officials, and interested members of the public with current information regarding DOE activities of the Moab UMTRA Project. This report summarizes project activities and environmental monitoring data collected during 2007, and highlight noteworthy milestones and accomplishments. This report is structured as follows:

- Section 2.0 defines the laws and regulations that govern site operations and includes information about the site's compliance status.
- Section 3.0 describes the site's environmental management system.
- Section 4.0 describes the environmental programs operating at the site.
- Section 5.0 summarizes the data collected through the various environmental air monitoring programs.
- Section 6.0 provides an overview of the water monitoring program and data.
- Section 7.0 discusses the quality assurance (QA) measures implemented at the site.
- Section 8.0 provides a list of references used in the preparation of this document.

#### 2.0 Compliance Summary

This section describes the compliance status of the Moab UMTRA Project with applicable federal environmental regulations, describes current issues and actions, and contains a summary of the permits held by the project.

#### 2.1 Compliance Status

The Moab and Crescent Junction Sites operated during CY 2007 without receiving any notices of violation and did not have any occurrences that required reporting to outside agencies.

#### 2.1.1 Floyd D. Spence Act

The primary regulatory driver for the remediation of the Moab Site is the Floyd D. Spence National Defense Authorization Act for Fiscal Year 2001 (Public Law 106-398), which amended UMTRCA. This Act specifies that the license for the radioactive materials at the Moab Site issued by the NRC be terminated, and the title and responsibility for cleanup be transferred to the Secretary of Energy. The Act further designates that the Moab Site undergo remediation in accordance with Title I of UMTRCA.

#### 2.1.2 Uranium Mill Tailings Radiation Control Act

In 1978, Congress passed UMTRCA, 42 U.S.C. §§ 7901 *et seq.*, in response to public concern regarding potential health hazards of long-term exposure to radiation from uranium mill tailings. Title I of UMTRCA requires DOE to establish a remedial action program and authorizes the DOE to stabilize, dispose of, and control uranium mill tailings and other contaminated material at 24 uranium-ore processing sites and approximately 5,200 associated vicinity properties (properties where uranium mill tailings were used as construction material or landfill before the hazards associated with this material were known). UMTRCA also directed EPA to promulgate cleanup standards (now codified at 40 CFR 192) and assigned NRC to oversee the cleanup and issue licenses to the completed disposal cells. Remediation of the Moab Site will comply with EPA standards.

Uranium mill tailings fit within the larger description for residual radioactive material (RRM). For purposes of this document, "contaminant" or "contamination" refers to RRM, unless specified otherwise. RRM is defined by UMTRCA and its implementing regulations in 40 CFR 192 as (1) waste that DOE determines to be radioactive in the form of tailings resulting from the processing of ores for the extraction of uranium and other valuable constituents of the ores; and (2) other wastes that DOE determines to be radioactive at a processing site that relate to such processing, including any residual stock of unprocessed ores or low-grade materials. RRM includes soils, tailings, facility components, buildings or building materials, equipment, legacy chemicals, and other wastes. Contaminated ground water is ground water in the uppermost aquifer that is contaminated with RRM.

UMTRCA (and the Floyd D. Spence Act [see Section 2.1.1]) and its implementing regulations are the primary regulatory drivers at the Moab Project because RRM is the predominant waste. During 2007, RRM was managed in accordance with regulatory requirements. RRM in the form

of uranium mill tailings and contaminated soils and associated materials were remediated as described in Section 2.1.17.

#### 2.1.3 National Environmental Policy Act

Remedial actions performed pursuant to UMTRCA are considered to be major federal actions that are subject to the requirements of NEPA (42 U.S.C. 4321, et seq.). Regulations of the Council on Environmental Quality (CEQ) to implement NEPA are codified in 40 CFR 1500; these regulations require each federal agency to develop its own implementing procedures (40 CFR 1507.3). DOE-related NEPA regulations are established in 10 CFR 1021, National Environmental Policy Act Implementing Procedures. DOE prepared site-specific NEPA documentation (either an Environmental Assessment or an EIS) to address surface remediation (i.e., cleanup of tailings, residual processing materials, soil, and buildings) at each UMTRCA Title I site.

In October 1996, DOE issued the Programmatic Environmental Impact Statement for the Uranium Mill Tailings Remedial Action Ground Water Project (PEIS) (DOE 1996). The purpose of the PEIS was to analyze the potential impacts of implementing four programmatic alternatives for ground water compliance at the designated processing sites. The preferred alternative for the UMTRA Ground Water Project was published in an ROD in 1997. The ROD provides three basic options for achieving compliance with ground water standards: no remediation, natural flushing, or active remediation. The standards that may be met include background, maximum concentration limits (as stipulated in 40 CFR 192, Subpart A), alternate concentration limits, or supplemental standards. The applicable standards are determined on a site-specific basis. The ROD also implemented a framework to select the appropriate compliance strategies for ground water remediation at Title I sites. The framework considers risks to human health and environment, costs, and stakeholder input and therefore satisfies the requirements of the Floyd D. Spence Act in the selection of a ground water compliance strategy for the Moab Site.

In 2005, DOE issued the final EIS for the Moab Site. The EIS identified DOE's preferred alternatives for the Moab Site based on comments received during the public comment period on the draft EIS, the analysis documented in the EIS, and other factors. The EIS also identified DOE's preferred alternatives as offsite disposal of the uranium mill tailings pile, combined with active ground water remediation at the Moab Site. The preferred offsite disposal location was identified as the Crescent Junction Site, and the preferred method of transportation was rail. A ROD for the Moab Site was issued in September 2005 announcing DOE's decision to implement the preferred alternatives identified in the EIS.

Offsite disposal of mill tailings was selected as the preferred alternative primarily because of the uncertainties related to long-term performance of a capped pile at the Moab Site. The Crescent Junction Site was identified as the preferred offsite disposal location over other potential sites because it has the longest isolation period (time it would take for contaminants to reach the ground water); the lowest land-use conflict potential; access to existing rail lines; the shortest haul distance from the rail line into the disposal cell (reducing the size of the radiological control area); and flat terrain, making operations easier and safer. DOE identified rail as the preferred mode of transportation because compared to truck transportation, rail has a lower accident rate, lower potential impacts to wildlife, and lower fuel consumption.

In 2007, DOE continued operation of the ground water interim action to capture site-related ground water contamination (e.g., ammonia) that is currently discharging to the Colorado River. In addition, the surface water initial action was implemented for a few days in May to reduce ammonia concentrations in backwater areas of the river that could be potentially harmful to endangered fish species. Initial and interim actions in 2007 were conducted in accordance with DOE and NEPA requirements.

#### 2.1.4 Clean Air Act/National Emission Standards for Hazardous Air Pollutants

Regulatory requirements associated with the Clean Air Act establish emission standards for hazardous air pollutants associated with various industrial processes. The primary air emissions associated with the Moab Project are fugitive dust emissions and radon, a gas created during the radioactive decay of uranium mill tailings.

#### Fugitive Dust

Most of the surface area at the Moab and Crescent Junction sites consists of exposed clay to sandy soils. With the exception of a narrow strip of land adjacent to the bank of the Colorado River where tamarisk and willows are abundant, vegetation at the sites is relatively sparse and offers little protection or stabilization to the site's sandy soils. Consequently, controlling windblown sand, soils, and dust is a recognized concern.

In the state of Utah, Clean Air Act requirements are implemented by an equivalent set of state regulations. To comply with the State of Utah Division of Air Quality regulations for the control of fugitive dust (Utah Administrative Code [U.A.C.] Section R307-309-6), DOE prepared the *Moab Project Site Fugitive Dust Control Plan* (DOE 2002b). A similar plan was prepared for the disposal site entitled *Crescent Junction Project Site Fugitive Dust Control Plan* (DOE 2006g). These plans outline specific areas of the sites that are particularly vulnerable to wind erosion, and describe the engineering and procedural controls DOE has implemented at the sites to control fugitive dust emissions.

During 2007, DOE diligently implemented the controls outlined in the plans and controlled fugitive dust emissions at the sites to the greatest extent practicable. On an annual basis, DOE applies approximately 200,000 gallons of calcium chloride, a dust suppressant, to the Moab tailings pile and site roads in an effort to stabilize those areas that are susceptible to wind erosion. Minimal dust control was required at Crescent Junction as activities were minor. In addition to the application of dust suppressants, DOE restricts travel in off-road areas and limits vehicular speed to minimize the generation of fugitive dust. As areas are remediated, DOE seeds and mulches the areas to establish vegetative cover to control windblown dust. Over 30 acres were revegetated in 2007.

Dust suppression activities will increase as construction intensifies.

#### Radon

During 2007, DOE continued its environmental air monitoring program at the Moab Site to monitor radon emissions and radiological exposures at various locations along the mill site property boundary and throughout the Moab community. Background monitoring locations have also been established to provide a baseline against which site exposure data may be compared. At Crescent Junction, DOE completed the second full year of baseline monitoring. In addition to radon, DOE also collects radioparticulate and direct gamma radiation data as part of its environmental air monitoring program.

EPA has promulgated various radon control standards through its National Emission Standards for Hazardous Air Pollutants (NESHAP) regulations in 40 CFR 61. DOE and the state of Utah have reviewed the applicability of the Subparts Q and T of NESHAP regulations and have determined that these subparts are not applicable to the Moab Project Sites (Moab and Crescent Junction) in its current non remediated condition. These subparts apply to flux rates for radon released from disposal sites that have an engineered radon barrier and cover. Similarly, design standards and regulations intended to control the release of radon have also been promulgated by NRC and the state of Utah, and are aimed at sites that are currently licensed by NRC. In its current non remediated condition, the Moab Site does not meet the definition of a facility that is subject to these regulations. These regulations will likely apply to the Crescent Junction Site in the future.

DOE Order 5400.5, *Radiation Protection of the Public and Environment*, provides guidelines for all DOE facilities, operations, and activities and offers the best guidance with respect to controlling radon emissions at the Moab Site, given its current status. This DOE order established an indoor guideline for radon-222 concentrations and this guideline is used at monitoring locations along DOE's property boundary and at offsite locations with concentrations of 3.0 picocuries per liter (pCi/L) above background. Environmental air monitoring data collected by DOE at the Moab Site during CY 2007 indicated that radon concentrations were elevated above this guideline at several onsite locations along the mill site property boundary. Offsite monitoring data indicated that these concentrations attenuated rapidly to background concentrations within 0.5 mile of the mill site boundary. During 2007, DOE also conducted radon monitoring at the MEI for the Moab Site. DOE's monitoring data indicate that radon concentrations at this location during 2007 were consistently below the radon guideline in DOE Order 5400.5.

One data anomaly was noted at the remote Crescent Junction MEI location (beyond any possible Moab site influence) where a baseline indoor concentration of radon was above EPA guidelines. Follow-up data will be used to confirm the high reading.

#### Radioparticulates/Direct Gamma Radiation

In addition to controlling fugitive dust and monitoring radon levels at the Moab Project Sites, DOE also conducts environmental air monitoring for airborne radioparticulates (thorium-230, radium-226, polonium-210, and total uranium) and direct gamma radiation. Data collected during 2007 indicate that concentrations of airborne radioparticulates were several orders of magnitude below the inhaled air-derived concentration guides (DCGs) outlined in DOE Order

5400.5. DOE concluded from these data that there were no public exposures to airborne radioparticulates that exceeded regulatory limits in 2007.

As with the radon data for CY 2007, the direct gamma radiation monitoring data also indicate that direct gamma radiation levels are elevated at several onsite locations along the DOE property boundary; however, exposure rates near the MEI and at all offsite monitoring locations throughout the Moab community were below the acceptable exposure limits specified by DOE order and by state of Utah radiation protection requirements (U.A.C Section R313-15-301, *Standards for Protection Against Radiation, Dose Limits for Individual Members of the Public*). Section 5.0 of this document provides more detail regarding DOE's environmental air monitoring activities at the Moab Project Sites during 2007.

#### 2.1.5 Clean Water Act/National Pollutant Discharge Elimination System

Under the Clean Water Act, the National Pollutant Discharge Elimination System (NPDES) program was designed to regulate and control pollutants from industrial wastewater and storm water discharges, both of which can have negative effects on the quality of surface waters of the United States. In Utah, the federal NPDES discharge requirements are implemented by an equivalent state system known as the Utah Pollutant Discharge Elimination System (UPDES).

The Moab Project Sites have no wastewater point source discharges that are subject to UPDES regulations; however, storm water discharges from the site are regulated by UPDES requirements. In compliance with UPDES storm water discharge regulations in Section R317-8-3.9 of the U.A.C., DOE submitted a Notice of Intent to the State of Utah, Department of Environmental Quality, Division of Water Quality in September 2006. In response to this Notice of Intent, the state of Utah issued a *General Permit for Storm Water Discharges Associated with Industrial Activity* (permit number UTR105820) in September 2006. As required by the storm water discharge permit, DOE also prepared and implemented the *Moab Project Site Storm Water Pollution Prevention Plan* (SWP³) (DOE 2002c and 2006h). These SWP³ outline the engineering controls and best management practices that DOE has implemented at the Moab and Crescent Junction sites to control and minimize storm water discharges from the site. Copies of the SWP³ and the storm water discharge permit are maintained at the site. To ensure that the storm water controls and best management practices are performing as designed, DOE conducts at least one storm water inspection per month and documents the inspection results on a site-specific checklist.

Several localized heavy storm events occurred at the Moab Site during 2007. Erosion was repaired by filling the eroded areas with clean fill material, re-contouring damaged areas with heavy equipment, and reseeding with native vegetation. Erosion logs and blanket material were also used in clean areas to control storm water that was entering the site from US-191 and collecting in a depression onsite created during remediation. All storm water controls functioned as designed, and no contaminated materials were discharged offsite.

There is no sewer effluent associated with operations at either site. Bottled water is provided for onsite drinking water needs at both sites and city water is trucked to the Moab Site for other domestic requirements. Crescent Junction has a domestic water line from Thompson Springs.

#### 2.1.6 Clean Water Act/Executive Order 11990, *Protection of Wetlands*

DOE regulation 10 CFR 1022 implements the requirements of Executive Order 11990, *Protection of Wetlands*, for actions that may affect wetlands. Jurisdictional wetlands were delineated at the Moab Site in 2004 and verified by the U.S. Army Corps of Engineers (USACE) in 2005.

Activities accomplished in 2007 with the potential to affect jurisdictional wetlands include upland soils remediation, storm water controls, road improvements, temporary access roads, revegetation activities, and dredging operations to maintain the water-intake structure supplying the onsite holding pond used for site activities such as dust control and equipment washing. All of these activities were permitted under the USACE 404 permitting program or by the state of Utah's Streambank Alteration permit program through a cooperative agreement with USACE.

#### 2.1.7 Resource Conservation and Recovery Act

The Resource Conservation and Recovery Act (RCRA), established in 1976 and subsequently amended several times, is the nation's primary law governing the proper management of nonhazardous and hazardous solid waste from the point of generation to final disposal.

As noted in Sections 2.1.1 and 2.1.2, the primary regulatory driver at the Moab Site is the Floyd D. Spence National Defense Authorization Act for FY 2001, and through it, UMTRCA. This is because the primary waste generated at the Moab Site is RRM in the form of uranium mill tailings and associated materials, the cleanup and management of which is regulated by UMTRCA, not RCRA. All waste generated within the boundary of the site contaminated area is considered RRM. Waste generated outside the contaminated area is considered non-RRM and, therefore, can be regulated by RCRA. No RCRA wastes were generated in 2007.

# 2.1.8 Executive Order 13101: Greening the Government through Waste Prevention, Recycling, and Federal Acquisition, and Executive Order 13148: Greening the Government through Leadership in Environmental Management

Executive Order 13101, *Greening the Government through Waste Prevention, Recycling, and Federal Acquisition*, requires federal agencies to generate less waste, perform recycling activities, use recycled products, and procure environmentally preferable goods and services. Executive Order 13148, *Greening the Government through Leadership in Environmental Management*, requires federal agencies to integrate environmental accountability into day-to-day operations and long-term planning through such means as reducing the use or release of toxic chemicals and ozone-depleting substances, using environmentally beneficial landscaping, and establishing environmental management systems.

DOE has implemented the requirements of Executive Order 13148 through issuance of DOE Order 450.1, *Environmental Protection Program*. The objective of this Order is to implement sound stewardship practices that are protective of the air, water, land, and other natural and cultural resources. Order 450.1 requires that DOE develop and implement an Environmental Management System (EMS). In 2005-2007, the Moab Site was integrated into the EMS that is partially managed by DOE-EM in Grand Junction, Colorado. The EMS is designed to integrate environmental protection, environmental compliance, pollution prevention, and continual

improvement into work planning and execution. The document establishes a framework for identifying measurable environmental goals, objectives, and targets, which are reviewed and updated annually. The EMS is further discussed in Section 3.0.

In addition, during 2007, DOE adhered to the requirements of these executive orders by burning used oil generated from equipment maintenance in onsite oil-burning space heaters; recycling office paper, clear plastic, aluminum cans, and automotive batteries; purchasing electricity generated by a pollution-free source (wind power); purchasing bio-based lubricants and grease; and purchasing a non-hazardous solvent to clean grease from equipment.

#### 2.1.9 Toxic Substances Control Act

The Toxic Substances Control Act (TSCA) was enacted in 1976 to regulate the manufacturing and distribution of certain chemical substances. TSCA provides EPA with authority to require testing of chemical substances, both new and old, entering the environment and to regulate their production, sale, and management as a waste, where necessary. TSCA specifically addresses the use and management of polychlorinated biphenyls (PCBs) and asbestos.

Historical records indicate various types of asbestos-containing materials (ACM) have been disposed of in the onsite tailings pile. These ACM wastes, such as transit pipes, insulation, siding, roofing, and floor tiles, were generated from the demolition of mill site structures when Atlas terminated milling operations. It is unknown whether PCB-contaminated materials, such as discarded electrical transformers, were also disposed of in the tailings pile. It is suspected that ACM is present in remaining onsite historical buildings and utilities, and PCB wastes may be present in fluorescent light ballasts in the warehouse/shop building. All of these materials were associated with past milling operations conducted at the Moab Site. Any ACM and PCB-contaminated materials that remain within the site's contaminated area are considered RRM and are therefore subject to UMTRCA regulation, not TSCA regulation.

During 2007, no PCBs or ACM required management at the Moab or Crescent Junction sites.

# 2.1.10 Superfund Amendments and Reauthorization Act, Title III: Executive Order 12856 Federal Compliance with Right-to-Know Laws and Pollution Prevention Requirements

Title III of the Superfund Amendments and Reauthorization Act (SARA), which is the *Emergency Planning and Community Right-to-Know Act of 1986*, and Executive Order 12856, *Federal Compliance with Right-to-Know Laws and Pollution Prevention Requirements*, established requirements for industry and the government to provide the public with information about the hazardous and toxic chemicals in their communities, and to do emergency planning and notifications to protect the public in the event of a release of extremely hazardous substances. DOE reviews the Moab Site chemical inventory and activities annually to determine if any SARA Title III reporting is required.

During 2007, one hazardous chemical, calcium chloride, was stored at the Moab Site in an amount exceeding its threshold planning quantity, as established in Section 312 of SARA. Therefore, as required by Section 312, a *Tier Two Emergency and Hazardous Chemical Inventory* report was submitted in 2007 for the 2006 reporting period for the calcium chloride to the state emergency response commission, the local emergency planning committee, and the

local fire department. No other SARA Title III reporting requirements applied to the Moab Site during 2007.

#### 2.1.11 Endangered Species Act and Migratory Bird Treaty Act

#### **Endangered Species Act**

The Endangered Species Act (ESA) requires federal agencies to consult with the USF&WS prior to any ground-disturbing activities that may impact protected species (threatened or endangered) or their habitat. There are four endangered fish species (Colorado pikeminnow, razorback sucker, humpback chub, and bonytail chub) present in the Colorado River, with the pikeminnow and razorback sucker found near the Moab Site; and one endangered avian species (southwestern willow flycatcher) that may inhabit tamarisk areas on or near the site.

As part of the EIS process, formal and informal consultation has taken place with USF&WS. The final EIS, released in July 2005, included a Biological Assessment (BA) and Biological Opinion (BO) that evaluated proposed actions related to either removing or stabilizing the uranium mill tailings onsite and the potential impacts to protected species that may be present. Various mitigative or protective measures were included as part of the BO, including monitoring backwater habitats for potential impacts to fish, using 0.25-inch screens on all pumps, and developing a biota monitoring plan, among others. DOE continues to meet the required mitigation stated in the BO.

In addition to specific habitat protective measures, the BO required DOE to make a one-time payment of \$3,917.45 (based on a current depletion charge of \$16.67 per acre-foot) to the National Fish and Wildlife Foundation to offset the impact related to use of Colorado River water. DOE requested a water-depletion allowance of 235 acre-feet per year for use of the Colorado River water to meet project needs.

A biota monitoring plan to evaluate site-related impacts on fish was prepared as required by the BO. The biota monitoring plan was implemented during the summer of 2007. No adverse impacts on fish were observed.

#### Other Surveys Conducted

As a part of characterization and cleanup of windblown materials both on the Moab Site and on adjacent properties with windblown materials, surveys were conducted to locate the southwestern willow flycatcher prior to vegetation removal. None were found to be present. Additionally, a botanical survey was completed at the Crescent Junction Site, and no protected plant species were present.

#### Migratory Birds Treaty Act

The presence of migratory birds in the Moab area was evaluated in the BA. The BO concurred that the potential consultation migratory bird species that may inhabit the Moab Site area included the bald eagle (threatened), the southwestern willow flycatcher (endangered), and the yellow-billed cuckoo (candidate species). They have been known to frequent nearby areas. None were found to be present at the Moab Site.

At the Crescent Junction Site, the burrowing owl, a Utah "sensitive" species, was identified as potentially present. During a survey conducted by the Utah Division of Natural Resources in July 2005, one confirmed burrowing owl nest was located within the withdrawal area. Construction work conducted during the 2006 season did not affect the nesting site. There are a large number of prairie dog burrows present, which are associated with the burrowing owl habitat needs. The nesting burrowing owl identified in 2005 was not observed in 2006 or 2007. If a nesting burrowing owl is determined to be present, DOE is committed to a 0.25-mile buffer area around the nest and to avoid activities in these areas until August. Hawks are known to hunt in the Crescent Junction Site area; however no nests are known to be present.

#### 2.1.12 Executive Order 11988: Floodplain Management

DOE's implementing regulations in 10 CFR 1022 identifies the requirements of Executive Order 11988, *Floodplain Management*, for actions that may affect floodplains. Portions of the Moab Site fall within the 100-year and 500-year floodplains (DOE 2005a).

Interim actions implemented in the floodplain during 2007 included soils remediation and revegetation. Revegetation activities included planting and seeding of desirable, native species, and weed control. Prior to commencement of work, a floodplain and wetlands assessment was prepared for the interim actions at the Moab Site.

Minor erosion-control actions were taken in 2007 to prevent sedimentation to the river, and all wetlands were avoided.

#### 2.1.13 Safe Drinking Water Act

The provisions of the Safe Drinking Water Act (40 CFR 141) are not directly relevant to the Moab or Crescent Junction sites because neither ground water nor surface water at or near the site is used as a public drinking water supply. DOE did not engage in any activities that affected drinking water supply sources; therefore, the requirements of this statute are not applicable to the activities occurring at the Moab or Crescent Junction sites during CY 2007.

#### 2.1.14 National Historic Preservation Act

In 2006 and 2007, Memorandum of Agreements (MOA) between DOE, the State Historic Preservation Office (SHPO), and the Utah Department of Transportation concerning the mitigation of cultural resources on the Moab and Crescent Junction sites were approved. The remaining mill site features (warehouse building, water pump station, ore loadout structure, and scale house), a 1930s-vintage log cabin, a section of historic U.S. Highway 160, a stock driveway sign, and prehistoric art and a rock shelter are all located on DOE property and are

eligible for inclusion in the National Register of Historic Places. Because these sites could potentially be affected by remediation activities, the MOAs describe how each site will be protected or mitigated. In accordance with the MOAs, mitigation was performed and annual reports were submitted.

In 2007 additional cultural resource inventories were performed at the Crescent Junction Site for the construction water pipeline.

#### 2.1.15 Utah Water Rights Law

Section R655, *Natural Resources, Water Rights*, of the U.A.C. provides regulations relative to the diversion and use of water resources within the state of Utah. All water rights associated with the former Atlas mill site were transferred to DOE in 2002. Currently, DOE uses water from the Colorado River for onsite dust suppression. Water is pumped from the mill site intake structure to an onsite holding pond, where another pump is used to fill water trucks. In conjunction with the application of dust suppressants, river water is used to control dust on site roads and for construction activities for compaction. No water rights filings were made for Crescent Junction in 2007.

In addition to dust suppression activities, DOE conducts various ground water remedial actions that require the use of water rights. During 2007, DOE continued operation of the Interim Action ground water remediation project. This effort consisted of a gallery of extraction/infiltration wells between the tailings pile and the Colorado River. The well gallery intercepts and collects contaminated ground water before it reaches the river and pumps the contaminated water to a lined evaporation pond that was constructed on top of the mill tailings pile. Because this ground water remediation strategy consumes water through evaporation, a *Temporary Change Application* was submitted and received from the state of Utah, Department of Natural Resources, Division of Water Rights. During 2007, the Interim Action ground water remediation system pumped and treated (through evaporation) approximately 30 million gallons of contaminated ground water. Through the end of 2007, a total of approximately 105 million gallons of contaminated ground water have been extracted and evaporated. Approximately 487,000 pounds of ammonia and 2,100 pounds of uranium have been removed to date.

Also during 2007, DOE continued the Initial Action ground water remediation project. The Initial Action is designed to be a non-consumptive water use activity wherein clean river water is used to dilute "hot spots" of ammonia where they are most likely to be seeping into the Colorado River. This action is expected to provide immediate relief to critical fish habitat in the backwater areas of the Colorado River immediately adjacent to the Moab Site. In 2007, DOE submitted to the state of Utah, Department of Natural Resources, Division of Water Rights two *Temporary Change Application* to appropriate water. Approval for the *Temporary Change Applications* was received from the state of Utah, Department of Natural Resources, Division of Water Rights in 2007. *Temporary Change Applications* are approved only in 1-year increments, and must be renewed annually for the Interim Action and Initial Action remediation systems.

#### 2.1.16 Federal Insecticide, Fungicide, and Rodenticide Act

The Federal Insecticide, Fungicide, and Rodenticide Act (FIFRA) governs the use, storage, registration, and disposal of pesticides. FIFRA categorizes pesticides as either "restricted use" or "general use". EPA may classify a pesticide as restricted use (1) if it is determined that substantial adverse effects to the applicator or environment may occur without additional regulatory restrictions or (2) if unreasonable harm to humans or the environment may occur, even if the pesticide is used as directed by the label instructions. FIFRA regulations require that restricted-use pesticides be used or applied only by a certified private or commercial applicator or under the direct supervision of a certified applicator. A certified applicator was utilized to apply nonrestricted-use herbicides at the Moab Site in 2007 to control noxious weeds.

#### 2.1.17 Surface Remediation of Moab Site

To support remediation of the Moab Site, DOE has assessed Moab Site soils for radiological contamination. This assessment provided a general sense of where the highest concentrations of radiological contaminants in soil exist. Interim soils remediation is part of DOE's cleanup strategy and one of the ongoing measures to address contamination resulting from historical uranium-ore processing at the site to reduce potential health and environmental risks.

During 2007, the Moab UMTRA Project performed remediation projects on adjacent US-191 utility lines and future DOE loadout facility and near SR-279. The contaminated soil was surface contamination probably originating from a windblown source and uranium ore. Excavated contaminated soil was transported to the tailings pile for future removal to the permanent disposal site. As soils are remediated, DOE is replanting native plant communities in those areas. The contaminated footprint at the Moab Site and adjacent properties was reduced by an additional 32 acres in 2007 for a total of 105 acres since the start of soil remediation. Areas included in the DOE site acreage numbers include RRM cleanup plus areas where supplemental standards have been applied.

#### 2.2 Current Issues and Actions

DOE uses external and internal environmental audits and management compliance assessments to evaluate environmental compliance and to implement corrective actions. The QA organization performed surveillances and management assessments to verify system descriptions and compliance with internal procedures.

Mitigation and compliance requirements in the EIS and ROD are tracked for compliance.

#### 2.2.1 Summary of Moab UMTRA Project Permits

Table 2–1 shows the permits and agreements that were active on the Moab UMTRA Project during 2007.

Table 2–1. Permits/Agreements Active in 2007 at the Moab UMTRA Project

Permits/Agreements	Issuing Agency	No. of Permits
UPDES Storm Water Discharge Permit (permit number UTR100971)	state of Utah, Department of Environmental Quality, Division of Water Quality	1
Ground Water Monitor Well Authorizations	state of Utah, Department of Natural Resources, Division of Water Rights	50°
Access agreements providing ingress/egress to wells and air monitoring equipment for data collection purposes	BLM, Private Landowners	16
EPA Hazardous Waste Generator Identification Number (UTP 000001244) <sup>b</sup>	EPA	1
Stream Channel Alteration Permits for the Colorado River intake structure and for structures and well fields to support the initial and interim ground water actions	state of Utah, Department of Natural Resources, Division of Water Rights	3
Scientific Research and Collecting Permit Number ARCH- 2005-SCI-001 to collect background air samples at the Arches National Park	National Park Service	1
Water rights applications to change points of diversion to support ground water actions and a non-use application to extract water from the Colorado River	state of Utah, Department of Natural Resources, Division of Water Rights	2
Ingress and egress to railroad property to construct and maintain access road, potable water line, and electric power line	Union Pacific Railroad	4
Highway right-of-way encroachment permits to conduct surveys and perform remediation	state of Utah, Department of Transportation	2
Withdrawals of 11,985 and 2,300 acres, respectively, of federal land to consider building a uranium mill tailings disposal cell	BLM	2
Right-of-way to conduct radiological survey and remediation at the BLM vicinity properties 023 and 024	BLM	1
Vicinity property access agreements for radiological survey and remediation	National Park Service, McClatchy and Policaro	3
Special Permit to transport mill tailings	U.S. Department of Transportation	1
Stormwater Discharge Permit for Crescent Junction: UTR105820	state of Utah, Department of Environmental Quality	1
Fugitive Dust Control Plans: Moab DAQC-626-2002 Crescent Junction DAQC-1110-2006	state of Utah, Department of Environmental Quality	2
404 Nationwide General Permit for Pump Inlet, realignment of Moab Wash and domestic water line	USACE	3

<sup>a</sup>This is the number of monitor wells that were authorized and installed by DOE in 2005. Since taking over the site, DOE has installed 107 authorized wells. This number does not reflect the total number of monitor wells that DOE uses to support its ground water monitoring program at the Moab Site.

<sup>b</sup>Acquired previously for offsite disposal of non-RRM hazardous legacy chemicals.

#### 3.0 Environmental Management System

Implementation of an EMS was mandated for all federal agency facilities by Executive Order 13148. The EMS establishes a framework for identifying measurable environmental goals, objectives, and targets, which are reviewed and updated annually. The EMS for the Moab and Crescent Junction site is described in detail in (DOE 2006a) and summarized below.

#### 3.1 General Requirements

An EMS is a systematic and structured approach to address the environmental consequences of an organization's activities, products, and services. DOE Order 450.1A defines an EMS as "a continuous cycle of planning, implementing, evaluating, and improving processes and actions undertaken to achieve environmental missions and goals." Most federal facilities have adopted the ISO 14001 EMS standard as the framework upon which their EMS programs are built. Similarly, DOE's EMS is based on the standard elements identified in ISO 14001 and integrates these elements into the core functions of the contractor's Integrated Safety Management System (ISMS) Program.

#### 3.2 Environmental Policy Statement

DOE is committed to achieving the highest standards of environmental quality in performing its work, and to providing a safe and healthful workplace for employees and contractors. Daily operations and activities must be performed in compliance with applicable federal and state laws, regulations, permits, and other applicable DOE Orders and requirements.

This philosophy is reinforced through an Environmental Policy Statement, and promotes a workplace culture that is founded upon the values of safety, compliance, integrity, and quality.

The Environmental Policy Statement is a declaration of senior management's commitment to protection of the environment, and serves as the foundation for this EMS. This policy is aligned with DOE's core mission and includes a commitment to continual environmental improvement, pollution prevention, and regulatory compliance.

#### 3.3 Self-Declaration Process

DOE has chosen to use the Self-Declaration procedure outlined in DOE Guidance 450.1-1 to document that this EMS complies with DOE Order 450.1. Self-declaration is a mechanism whereby a site publicly asserts that it conforms to the Order. Self-declaration provides for effective and objective assessment of the integrated ISMS/EMS in a manner that not only ensures a system that meets the requirements of DOE Order 450.1, but that is also designed for ongoing evaluation and continual improvement.

#### 3.4 Environmental Aspects, Objectives, and Targets

In accordance with DOE Guidance 450.1-2A, DOE and its contractors evaluate their activities, products, and services to identify the significant environmental aspects of work activities that have the potential to negatively impact the environment, the public, or to result in a noncompliance with regulatory requirements. This EMS is designed to control and reduce, where possible, the impacts associated with the identified aspects.

Environmental aspects will be identified annually, and determination of aspects will be initiated during the project planning, as specific work tasks are negotiated between DOE and its contractor(s). Determining the significant environmental aspects during the task order process ensures that resources will be dedicated to addressing those aspects that have a potential impact upon the environment or health and safety. Additionally, the EMS provides a framework whereby environmental performance is continually evaluated and the activities having impacts may be periodically adjusted to bring its performance into alignment with stated goals and mission objectives.

Objectives and targets are based on the environmental policy, legal and other requirements, and consideration of significant environmental aspects, stated goals and mission, and the views of affected stakeholders. Although DOE and the contractor(s) are operating jointly under this EMS, the objectives and targets that are appropriate to their respective significant environmental aspects are determined independently; that is to say, DOE and the contractor are each responsible for determining the objectives and targets that apply to its own respective work activities. This separation is necessitated by the fact that the nature of the work performed by DOE and the work performed by the contractor is inherently and significantly different. Therefore, it follows that the environmental objectives and targets likewise may be different; however, the *process* or *system* for identifying these objectives and targets is the same for either entity.

At a minimum, objectives and targets shall be reviewed and updated as appropriate. As with the identification of significant environmental aspects, DOE and the contractor rely on the planning process as the primary planning tool for the identification of objectives and targets. Once significant environmental aspects have been determined, the EMS Core Team and project staff will develop objectives and targets for each significant aspect for approval by senior management. The EMS objectives describe the goals for environmental performance and, if possible, should be measurable. The EMS targets are specific and measurable immediate steps that can be implemented to obtain the objectives. Once the objectives are established, they are broken down into more specific, subordinate targets. Table 3–1 identifies significant aspects, objectives, and targets for the DOE/Energy*Solutions/S&K Aerospace* Management Team for FY 2007.

#### 3.5 Training, Awareness, and Competence

Environmental training is provided to ensure that all employees possess the knowledge and skills that are necessary to:

- Perform their jobs in a safe, effective, and environmentally responsible manner;
- Comply with federal, state, and local environmental laws, regulations and permits, and company requirements and policies;
- Increase their awareness of environmental protection practices and pollution prevention/waste minimization opportunities; and
- Take appropriate actions in the event of an emergency.

Two types of training are required under this EMS: General EMS Awareness and Competence training.

Line management/hiring supervisors may only hire people sufficiently qualified and skilled to perform the duties to which they are being hired. Line management is responsible for ensuring that all employees are competent, skilled, and appropriately trained to safely and efficiently perform their respective duties and job assignments. Basic qualifications and competence requirements are defined in the job descriptions developed for each position.

#### 3.6 Communication

Effective integrated environmental management demands effective communications to coordinate staff internally and to maintain open, clear lines of communication with external stakeholders. DOE, the RAC, and the TAC are committed to communicating project information with project employees, the public, and other external stakeholders. DOE conducts regular public meetings describing the project's mission and goals, progress, and status. Additionally, DOE regularly solicits feedback from state and local government, the local population, and other interested parties to ensure that the project considers all input.

DOE works hand-in-hand with regulatory agencies to ensure that the project meets appropriate regulatory requirements. During this past year, the project worked with the NRC to design and reach approval for the project's RAP. DOE is also committed to fully disclosing environmental issues to regulatory agencies and working with them to remedy any deficient or non-compliant conditions that may arise.

Table 3–1. Environmental Management System (EMS) Significant Aspects, Objectives, and Targets for the DOE Management Team – FY 2007

Significant Aspects		Impacts	Objectives	TD 4
Significant Aspects	Activities/Products/Services	(Environmental/Worker	Objectives	Targets
		Health and Safety)		
Paper Consumption	<ul> <li>Preparation of reports/documents</li> <li>General Office Work</li> <li>Use of printers, faxes, copiers, business machines</li> <li>Cleaning / maintaining office space</li> <li>Sampling activities</li> </ul>	Depletion of natural resources     Office clutter     Impacts local landfill space     Non-hazardous waste generation	Reduce paper consumption	<ul> <li>Reduce paper use at the DOE Grand Junction site by 5% (per employee)</li> <li>Establish paper use tracking system</li> </ul>
Staff Travel (Ground and Air)	Travel to and from office (essential work activities) Travel to and from remote sites (essential work activities)	Fuel consumption/ depletion of natural resources     Air emissions / waste generation     Employee accident / injury and property damage	Eliminate non-essential vehicle and air travel and optimize use of GSA vehicles	Reduce travel by 5% through the use of televideo and teleconferencing technology (actual travel compared to budget)
Energy Consumption (Electricity, Natural Gas, etc.)	General office work  Use of printers, PC's, copiers, business machines, etc.  Office lighting.  Heating / cooling workspaces  Use of appliances, testing equipment, chargers  Outside security lighting  Operation of Ground Water treatment systems  Operation of environmental monitoring equipment (wells, air samplers, pumps, etc.)	Depletion of natural resources     Air emissions / waste generation at power plants	Reduce energy consumption and increase use of renewable energy sources	Increase renewable sources usage by 5%     Provide energy conservation awareness training to employees
Use More Green Product	Use an additional green product at Moab site	Accumulation of toxic chemicals in the environment (soil and water)     Worker exposure     Wildlife exposure	Reduce the use of toxic chemicals	Identify alternative, more environmentally friendly chemicals

#### 3.7 **EMS Documentation**

Maintaining proper documentation of DOE's EMS program provides a source of information to interested external parties in how the EMS program was designed and implemented. This information is essential for enabling external parties such as registrars, regulators, potential customers, and stakeholders to understand the processes and operational controls whereby DOE manages their work activities and mitigates environmental impacts.

#### 3.8 **Document Control**

Contractors (Energy Solutions and S&K Aerospace) are responsible for ensuring that controlled documents receive an annual review. The Contractors are responsible for incorporating any changes and for reviewing the EMS annually and updating the document as needed.

#### 3.9 **Operational Control**

Operational controls are established for those activities that affect significant environmental aspects. Operational controls consist of policies and procedures, trained personnel, physical or administrative controls, process monitoring and specific acceptance criteria stated in procedures. Operational controls exist in contractor manuals, desk instructions, and plans that are generated, produced, and controlled according to established contractor protocols. Specific operational controls are applied through planning, procurement, subcontracting, design, construction, and facility operation. Language is included in all statements of work to inform subcontractors of the environmental requirements. Safety, environmental, and quality reviews of plans and procedures ensure all needed controls are included.

#### 3.10 **Emergency Preparedness and Response**

The Emergency Response Plan (DOE-EM/GJ1520-2008) provides for (a) identifying and categorizing potential accidents and emergencies; (b) responding to accidents and emergencies, including the prevention or mitigation of adverse environmental impacts; (c) testing the adequacy of emergency response procedures, personnel training, and equipment through periodic drill and exercises; (d) evaluating emergency drills, exercises, and actual accidents or emergencies for lessons learned; and (e) reviewing and, when necessary, revising emergency preparedness and response plans and procedures to incorporate applicable lessons learned from conducted drills and exercises or from actual accidents and emergency events. Required qualifications and training for emergency response personnel are identified, implemented, and maintained.

In support of the *Emergency Response Plan*, individual projects and programs may have either a Integrated Safety Plan (for construction activities) or Health and Safety Plans (for hazardous waste operations) to provide site specific direction related to emergency response actions.

Emergency response resources and actions are based on the degree of risk posed by the unique operations for the particular site or project for which the plan was developed. It should be noted that the current scope of work addressed by this EMS is low hazard, non-nuclear, and the Emergency Response Plan uses a graded approach based on this hazard potential.

### 4.0 Environmental Program Information

Environmental programs for the Moab UMTRA Project include environmental air/radiological monitoring, surface water and ground water monitoring, waste management, and pollution prevention. This section provides descriptions of all program elements of the Moab UMTRA Project. This section also presents brief discussions of data associated with soil and sediment characterization, waste management, and pollution prevention.

In addition to the environmental programs, the DOE has a comprehensive Integrated Safety Management System and radiological control program to minimize workplace hazards and to ensure protection of employees and the public. These programs are described in the *Radiation Protection Program*, (DOE-EM/GJ610-2007), the 851 Worker Safety & Health Program Description, DOE-EM/GJ3002-2007 and Integrated Safety Management System, System Program Description, DOE-EM/GJ3001-2007

#### 4.1 Environmental Air Monitoring

During 2002, DOE initiated environmental air monitoring at the Moab Site to assess the potential for radiation dose to members of the public that could result from site operations and to demonstrate compliance with applicable radon concentration guidelines established by DOE Order 5400.5 Chg. 2, *Radiation Protection of the Public and Environment*. In late 2005, air monitoring was also initiated at the Crescent Junction Site to collect initial baseline data before construction begins. Preliminary baseline monitoring data from the Crescent Junction Site are included in this report.

DOE established the air monitoring network at the Moab Site to measure atmospheric radon, airborne radioparticulate matter, and direct gamma radiation at various onsite, offsite, and background locations. The monitoring network was established after considering prevailing wind directions and the proximity of the site to the general population center of the city of Moab. Offsite monitoring locations were located such that any emissions or releases of airborne contaminants would be detected before they reached the city of Moab. This strategy enables DOE to quantify any public exposures that may be associated with the Moab Site.

Nine background monitoring locations have been established and two on-site locations provide continuous radio-particulate readings of airborne dust. Both on-site and background locations are similar in terms of geological and physiographical features; however, background locations are sufficiently removed from the Moab and Crescent Junction disposal sites that the air quality is not influenced by airborne contaminants associated with the mill site. Background monitoring locations provide ambient air quality conditions and are necessary because they provide a baseline against which site monitoring data may be compared. During 2007, the monitoring network included radon and direct gamma monitoring locations at the Moab and Crescent Junction sites. Table 4–1 summarizes the types of data collected at the various monitoring locations.

Table 4–1. Summary of Environmental Air Monitoring Locations at Moab and Crescent Junction Sites

	Sites	Downwoodow.
Monitoring Station	Location	Parameter: Radioparticulate (RP), Atmospheric Radon (Rn), Environmental Gamma (G).
Onsite Locations		
0101	Mill site, Perimeter	Rn, G
0102	Mill site, Perimeter	Rn, G, RP
0103	Mill site, Perimeter	Rn, G
0104	Mill site, Perimeter	Rn, G
0105	Mill site, Perimeter	Rn, G, RP
0106	Mill site, Perimeter	Rn, G
0107	Mill site, Perimeter	Rn, G
0108	Mill site, Perimeter	Rn, G
0109	Mill site, Perimeter	Rn, G
0110	Mill site, Perimeter	Rn, G
0111	Mill site, Perimeter	Rn, G
0112	Mill site, Perimeter	Rn, G
0113	Mill site, Perimeter	Rn, G
Offsite Locations	•	
0117	Bar-M Chuckwagon (background location, ~5½ miles north of former mill site)	Rn, G, RP
0118	Arches National Park Entrance	Rn, G, RP
0119	Utah Division of Wildlife Resources (Matheson Wetlands Preserve)	Rn, G, RP
0120	Portal RV Park	Rn, G, RP
0121	Moab Wastewater Treatment Plant	Rn, G, RP
0122	Grand County Recycle Center	Rn, G, RP
0123	Kane Creek Road (background location, ~2¾ miles south of former mill site)	Rn, G, RP
0124	Utah Division of Wildlife Resources (Matheson Wetlands Preserve)	Rn, G
0125	Utah Division of Wildlife Resources (Matheson Wetlands Preserve)	Rn, G
0126	Private property (~1/4 mile south of former mill site)	Rn, G
0127	Private property (~3/4 mile south of former mill site)	Rn, G
0301	West side of Disposal Cell	Rn, G
0302	Within Disposal Cell	Rn, G
0303	Within Disposal Cell	Rn, G
0304	Within Disposal Cell	Rn, G
0305	Within Disposal Cell	Rn, G
0306	Private Property 1 mile south of cell	Rn, G, RP
0307	Private Property 5 miles east of cell	Rn, G, RP
Maximally Exposed Individ	ual Location	
MEI (caretaker's residence)	Tex's River Tours, immediately east of site	Rn, G

Summary: Moab and Crescent Junction
Total onsite monitoring locations:
Total offsite monitoring locations: 18 13 Total MEI locations: 1 Total radon monitoring locations:
Total gamma monitoring locations: 32 25

Total radioparticulate monitoring locations: 11 (two onsite and nine offsite) Meteorological data are collected at the Moab Site and near the Crescent Junction Site. The meteorological monitoring parameters include wind speed and direction, evaporative transpiration potential, solar radiation, relative humidity, temperature, and precipitation.

Sections 4.1.1 through 4.1.5 discuss DOE's sampling plan for each of the parameters monitored.

## 4.1.1 Atmospheric Radon

During 2007, atmospheric radon was measured at 32 locations (18 onsite, 12 offsite, and 2 MEI) using Landauer Radtrak<sup>®</sup> alpha-sensitive detectors (i.e., radon cups). Each radon cup was housed in a PVC canister that was placed at approximately 1-meter above the ground surface. Radon cups were exposed for a period of approximately 3 months (i.e., quarterly exposures). Upon quarterly collection, the radon cups are sent to an offsite laboratory for analysis. Analytical results were typically received from the laboratory within 30 days. These data were compiled along with other environmental air monitoring data and published in DOE's *Quarterly Environmental Air Monitoring* reports. These reports compare monitoring data to exposure limits and guidelines, and are posted on the DOE Moab UMTRA Project website: http://gjem.energy.gov/Moab.

DOE has determined that the "background" radon concentration in the Moab region is approximately 0.7 pCi/L. This value was derived from averaging monitoring data collected at the two background monitoring locations. Onsite, offsite (including background), and MEI radon monitoring locations are shown in Figure 4– and in Figure 4–3 for Moab and Crescent Junction

In the absence of a federal or state environmental radon standard that is directly applicable to the Moab Site in its current condition, the DOE guideline for atmospheric radon emissions at the site boundary (and at any offsite location) is approximately 3.7 pCi/L. This site-specific goal combines the applicable radon guideline of 3.0 pCi/L (from DOE Order 5400.5) and the average background radon value measured for the Moab region (0.7 pCi/L). It should be noted that this value is an indoor guideline, or goal, for radon emissions; it is not an enforceable environmental standard. This value may change as additional data are collected and background values are revised.

The caretaker's residence for Tex's River Tours near the Moab Site and the Asay residence near the Crescent Junction Site have been identified as the MEI sites (Table 4-1). These locations have special significance with respect to environmental monitoring because they represents the members of the public potentially receiving the largest dose from all sources of radionuclide emissions combined and are considered to be the worst-case exposure scenario for a continuously occupied residential property. The MEI locations are closest inhabited private properties near DOE's property boundaries at Moab and Crescent Junction project sites.

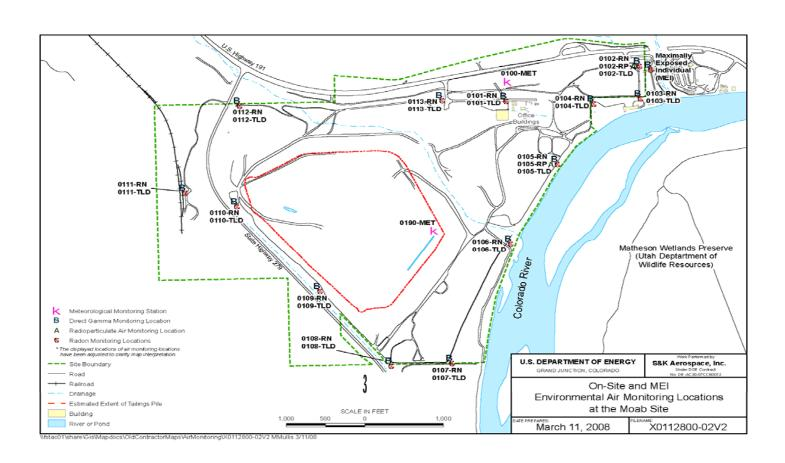


Figure 4-1. Onsite Air and Direct Gamma Monitoring Locations

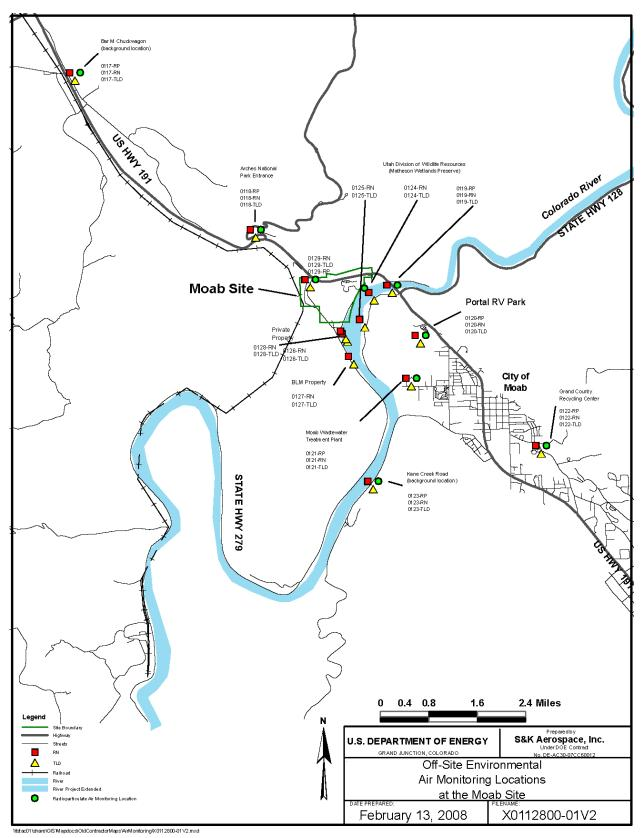


Figure 4–2. Offsite Air and Direct Gamma Monitoring Locations

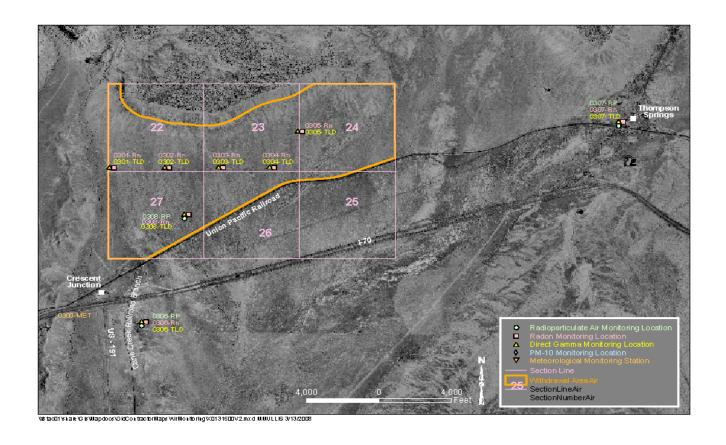


Figure 4-3. Sampling Location Map for the Crescent Junction Site

#### 4.1.2 Direct Gamma Radiation

The uranium mill tailings stockpiled at the Moab Site are a source of direct gamma radiation. As uranium decays, several of the decay products emit gamma radiation. Gamma radiation has sufficient energy to penetrate body tissues; therefore, protection against elevated exposure levels is of utmost importance to DOE. DOE public dose limits applicable to the Moab Site are outlined in DOE Order 5400.5, *Radiation Protection of the Public and the Environment*. This order establishes standards and requirements for DOE operations (and DOE contractors) with respect to protection of members of the public and environment against undue risk from radiation. The public dose limit (for all exposure modes) as a consequence of all routine DOE activities shall not cause an effective dose equivalent greater than 100 mrem/yr (DOE Order 5400.5, Chapter II[1][a]). Contributions from radon are excluded from the dose limit and are addressed independently.

Direct gamma radiation monitoring is conducted to assess the potential gamma radiation dose to persons on and near the Moab and Crescent Junction sites. During 2007, direct gamma radiation was measured at 32 locations (18 onsite, 12 offsite, and 2 MEI) using a single calcium sulfate dysprosium thermoluminscent dosimeter (TLD). TLDs are attached to a fence line or a metal t-post at approximately 1-meter above the ground surface. The TLDs are exposed for a period of approximately 3 months (i.e., quarterly exposures). Upon quarterly collection, the TLDs are sent to an offsite laboratory for analysis. Analytical results are typically received from the laboratory within 30 days. These data are compiled along with other environmental air monitoring data and published in DOE's Quarterly Environmental Air Monitoring reports. These reports compare monitoring data to exposure limits and guidelines, and are posted on DOE's Moab Project website at: http://gjem.energy.gov/moab.

DOE has determined that the background gamma radiation is approximately 81 mrem/yr for the Moab region. This value was derived by averaging monitoring data collected at the two background monitoring locations. The DOE site standard for direct gamma radiation at the site boundary (and at any offsite location) is approximately 181 mrem/yr. Onsite, offsite (including background), and MEI radon monitoring locations are shown in Figures 4–1 and 4-3.

## 4.1.3 Airborne Radioparticulates

In 2007, DOE's air sampling network also included eleven low-volume air samplers that operated continuously at two onsite locations and nine offsite (including two background) monitoring locations (see Figures 4-2 and 4-3). These samplers consist of a low-volume air sampling pump that draws air (at a prescribed rate of 60 liters per minute) through a glass-fiber filter. As air passes through the filter, particulate matter suspended in the air is captured on the surface of the filter. Air filters were collected weekly and submitted as a composite sample on a quarterly (every three months) basis. The filters were then analyzed for specific radioisotopes characteristically associated with uranium mill tailings. These radioisotopes include radium-226 (Ra-226), thorium-230 (Th-230), polonium-210 (Po-210), and total uranium (U-natural).

Radioparticulate data were compiled along with other environmental air monitoring data, and published in DOE's quarterly environmental air monitoring reports. The analytical data (the annual average values) were compared to DOE's DCGs (for inhaled air) as published in Chapter III of DOE Order 5400.5, *Radiation Protection of the Public and the Environment*.

A DCG represents the concentration (from a specified radionuclide) that would cause a member of the public, residing at the point of collection, to receive a dose of 100 mrem/yr. Exposures above this limit are considered unacceptable.

### **4.1.4 Fugitive Dust**

In compliance with Section R307-205, *Emissions Standards: Fugitive Emissions and Fugitive Dust* of the U.A.C., DOE monitors fugitive dust emissions that result from all construction activities at the Moab and Crescent Junction sites. state of Utah regulations require that fugitive dust emissions from construction activities shall not exceed 20-percent opacity. When necessary, opacity determinations are documented according to EPA Method 9 protocols and provided to the construction project manager.

As required by the state of Utah regulations for the control of fugitive dust (Sections R307-309-6, *Fugitive Dust Control Plan*, of the U.A.C.), DOE prepared the *Moab Project Site Fugitive Dust Control Plan* (DOE 2002b). This plan outlines specific areas of the Moab Site that are particularly vulnerable to wind erosion and describes the engineering controls that DOE has implemented at the Moab Site to control fugitive dust emissions. This plan was provided to the state of Utah Division of Air Quality on April 2, 2002.

The additional *Crescent Junction Project Site Fugitive Dust Control Plan* (DOE 2006d) was submitted and approved in August 2006 for the Crescent Junction Site.

#### 4.1.5 Meteorological Monitoring

DOE has installed two meteorological monitoring stations at the Moab Site and a meteorological monitoring station installed near the Crescent Junction Site. Meteorological monitoring is an important element in the design of environmental monitoring networks. Not only do these data enable DOE to monitor site-specific climatic conditions and events, but they also provide a valuable resource for assessing impacts resulting from any unplanned release of airborne contamination.

Meteorological parameters monitored at the Moab and Crescent Junction Sites include air temperature, relative humidity, solar radiation, evaporative transpiration potential, wind speed, wind direction, standard deviation of wind speed, and total rainfall.

# 4.2 Surface and Ground Water Monitoring

The 2007 water monitoring program for the Moab Site was extensive. Routine water monitoring was conducted 3 times during the year along with monthly sampling of the four Interim Action systems that were operated during the year. A baseline area outside the influence of the Interim Action was also sampled to evaluate natural variability of the ground water and surface water systems based on changes in Colorado River stage. Several calculation sets were completed that analyzed the data collected (DOE 2007b).

#### 4.2.1 Surface Water

The principle surface water feature in the vicinity of the Moab Site is the Colorado River, which flows adjacent to the east boundary of the site. Another significant surface water feature, across the river from the site, is the Scott M. Matheson Wetlands Preserve (Matheson Wetlands Preserve). This is the only sizeable wetlands area on the Colorado River in the state of Utah. A study of the water quality of the Matheson Wetlands Preserve was conducted by DOE in 2006 (DOE 2006a). The study indicated that contamination from the site was not affecting water quality of the wetland area.

Surface water sampling in 2007 focused on understanding the effects of ground water discharge and ground water remediation activities on the quality of surface water in areas of potential fish habitat. Most samples were analyzed for the site-related analytes uranium, ammonia, chloride, sulfate, and total dissolved solids. In addition, alkalinity, dissolved oxygen, oxidation-reduction potential, pH, specific conductance, temperature, and turbidity were measured in the field at most locations. Surface and ground water locations sampled during 2007 are shown in Figure 4–4 and Figure 4-5.

#### 4.2.2 Ground Water

Ground water sampling and analysis conducted during 2007 was extensive, but focused on purposes other than environmental compliance with ground water or drinking water standards (see discussion below). Routine sampling events took place 3 times in 2007. Interim Action sampling occurred as frequently as monthly. Most samples were analyzed for the site-related analytes uranium, ammonia, chloride, sulfate, and total dissolved solids. In addition, alkalinity, dissolved oxygen, oxidation-reduction potential, pH, specific conductance, temperature, and turbidity were measured in the field at most locations. Interim Action, routine surface and ground water locations sampled during 2007 are shown on Figure 4-4 and Figure 4-5.

Ground water sampling and analysis were not actually performed for the purposes of assessing compliance with ground water standards or other numerical criteria for ground water. Because ground water at the site is saline and qualifies for supplemental standards under 40 CFR 192 ground water regulations, ground water is only required to be protective where it discharges to the surface (i.e., the Colorado River); therefore, ground water data are not presented here. Data are available at: http://gjem.energy.gov/Moab. However, surface water data were collected to evaluate the effect of ground water discharge on surface water quality, particularly in sensitive habitat areas. One purpose for operating the Interim Action well field was to determine if active ground water remediation could effectively improve surface water quality. Selected surface water data

are presented applicable st	l in Section 6 andards.	for purposes	s of evaluat	ing surface	water qual	ity against	

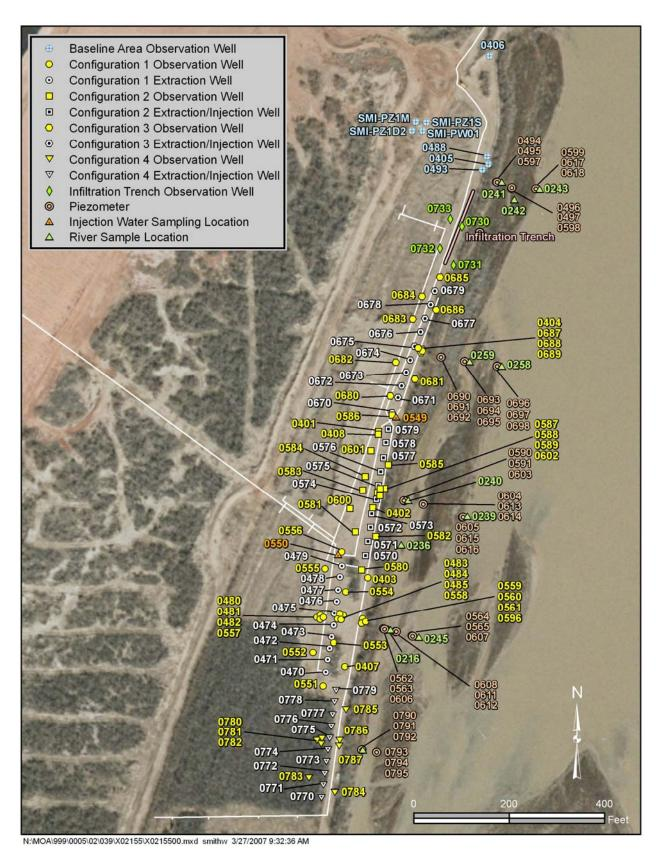


Figure 4-4. Interim Action Surface Water and Ground Water Sampling Locations in 2007

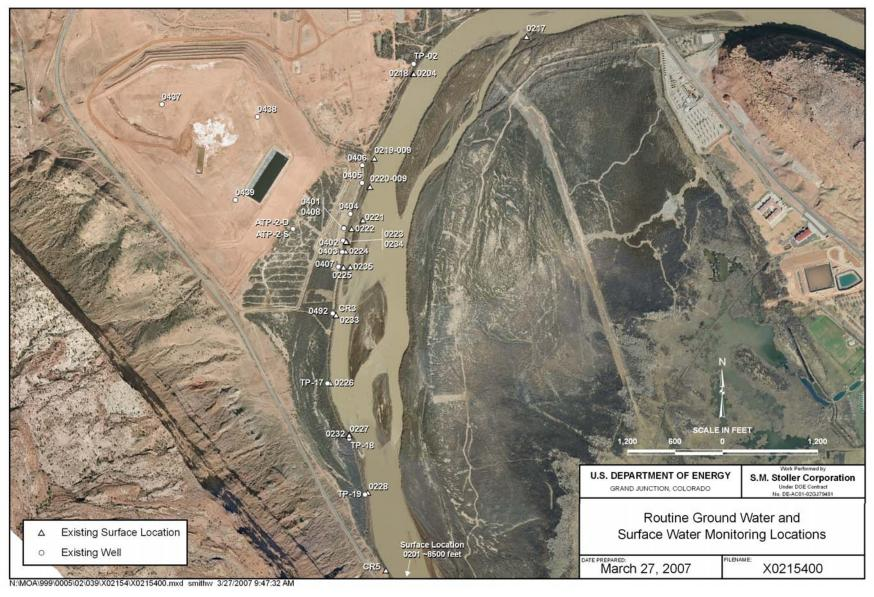


Figure 4–5. Routine Ground Water and Surface Water Monitoring Locations in 2007.

## 4.3 Sediment and Soil Characterization

In 2002, DOE initiated a radiological assessment of the surface soils at the Moab Site in accordance with the *Moab Project, Moab Mill site Radiological Assessment Plan* (DOE 2002a). These radiological assessment activities included land surveys, gamma scans, borehole logging, and exposure-rate surveys. A grid system was developed for the entire Moab Site to ensure a systematic and thorough assessment of the entire mill property. The purpose of the radiological surface assessment was to confirm known areas/quantities of contamination and to estimate total volumes of site contaminated soils that are yet to be remediated.

In CY 2007, approximately 62,800 cubic yards of contaminated soils were remediated at the Moab Site, resulting in a reduction of the contaminated footprint by 32 acres.

### 4.4 Waste Management

During 2007, DOE conducted operations consistent with the DOE waste management guidlines and the *Waste Management Plan for the Moab Project Site* (DOE 2005g). Training in the requirements of the *Waste Management Plan for the Moab Project Site* was also provided to onsite staff and subcontractors.

## 4.4.1 Residual Radioactive Materials

RRM, defined at 40 CFR 192.01(a), is waste that DOE determines as radioactive and related to the milling process. RRM generally refers to uranium mill tailings, but may also consist of contaminated soil and debris. Contaminated ground water beneath the Moab Site is also considered RRM. Requirements for the control and cleanup of RRM are provided in 40 CFR 192 Subparts A through C. RRM in the form of uranium mill tailings, contaminated soil and associated materials, and contaminated ground water were remediated at the Moab Site during 2007.

RRM may also be combined with hazardous or toxic components related to the milling process. DOE manages RRM that is combined with hazardous or toxic components in a manner that is protective of human health and the environment as a best management practice. For example, certain legacy chemicals and industrial products that were stored at the Moab Site in 2007 were considered RRM and were managed in a safe manner that protected site workers and the environment.

#### Legacy Chemicals and Industrial Products

Legacy chemicals and industrial products remained from pre-DOE site historical operations. All were considered RRM and were segregated in safe storage within the contaminated area. These included unknown materials, certain known materials, and used oil. Disposition of all legacy chemicals at the Moab Site has been completed.

In 2007 approximately eight 55-gallon containers of legacy used oil and a small amount of oil-contaminated soil were stored in a designated area; the used oil was burned onsite as needed during colder months using oil-burning shop heaters.

### Polychlorinated Biphenyls and Asbestos

No PCBs or asbestos-contaminated wastes were managed at the Moab Site in 2007. As a best management practice, DOE will continue to manage any PCBs or asbestos found at the site in a manner that is protective of human health and the environment.

The Crescent Junction Site has no history of RRM, legacy or industrial products including PCBs or asbestos.

## 4.4.2 Low-Level Waste Management

Low-level radioactive waste does not exist at the Moab or Crescent Junction sites. All radioactive waste at the Moab Site is classified as RRM and is regulated by UMTRCA and 40 CFR 192. The management of RRM is discussed in Sections 2.1.2 and 4.4.1.

## 4.4.3 Best Management Practice Area

The BMPA is a dedicated storage area constructed within the contaminated area approximately 300 feet east of the warehouse/shop building at the Moab Site.. It measures approximately 75 feet by 16 feet, is surrounded by a 2-foot high earthen berm, and is lined with 30-mil plastic sheeting. The BMPA is intended as a temporary storage area for wastes that require further characterization or for which a disposal strategy has not yet been selected. Once adequate characterization data are obtained and a disposal strategy is selected, wastes are removed from the BMPA. Crescent Junction will have a BMPA for future wastes.

Wastes stored in the BMPA may come from existing structures, equipment, soil, or uranium mill tailings found onsite. Wastes are stored in the BMPA in a manner that is protective of human health and the environment. Other BMPA storage areas may be constructed at the Moab and Crescent Junction sites to store additional wastes generated during remediation activities.

#### 4.5 Pollution Prevention

Pollution prevention is part of the waste management strategy for the Moab UMTRA Project. Operations are evaluated to identify technically and economically feasible opportunities for source reduction, recycling, decontamination, or treatment. Disposal is the final solution after other disposition options have been considered. Pollution prevention is also achieved through affirmative procurement and energy conservation.

## 4.5.1 Source Reduction

Source reduction generally means any change in products, services, or actions that reduces, eliminates, or prevents the amount or toxicity or waste being generated. The project primarily achieves source reduction by using work practices that minimize the amount of radioactive waste that is generated. The ALARA (as low as reasonably achievable) principle is emphasized to keep materials from becoming radioactively contaminated. Using administrative controls such as establishing radioactive materials

areas, limiting the use of materials in the contaminated area (especially hazardous materials such as chemicals), and surveying wastes to segregate radioactive waste from nonradioactive waste reduces the volume of radioactive waste generated. Certain materials that must be taken into the contaminated area can be protected from becoming radioactively contaminated. Decontamination is performed if warranted, feasible, and cost-effective.

An additional example of source reduction at the Moab Site during 2007 consisted of using a nonhazardous, environmentally friendly product to wash greasy engine parts and equipment instead of the hazardous chemical solvents that are typically used for such purposes.

## 4.5.2 Reuse and Recycling

Approximately 500 pounds of office paper, 200 pounds of plastic and 200 pounds of aluminum cans were generated at the Moab Site during 2007. These materials were recycled at a local recycling center. In addition, automotive batteries were recycled at a local auto parts store. All these recycled materials were nonradioactive.

During 2007, DOE generated approximately 75 gallons of used oil from the maintenance of onsite vehicles and equipment. Approximately 150 gallons of nonradioactive used oil, consisting of used oil generated during 2007 and legacy used oil remaining from pre-DOE site historical operations, were burned during colder months in onsite oil-burning space heaters.

#### 4.5.3 Affirmative Procurement

The affirmative procurement process favors the acquisition of environmentally friendly products and services. This may entail purchasing materials with recycled content or materials or services that have a less adverse or even beneficial effect on the environment. Procurement documents routinely has language tin contracts that specifies a preference for the use of recycled or otherwise recovered materials and removes language that prohibits the use of recycled materials.

## 4.5.4 Energy Conservation

During 2007, DOE supported the use of renewable energy by purchasing a portion of the Moab Site's electrical power through the Utah Power/PacifiCorp Blue Sky Program. This program enabled DOE to purchase electricity generated by wind turbines that operate within the western United States power grid. DOE also supported renewable energy using bio-based lubricants and grease during 2007.

The majority of site electrical power is used for pumping river water for dust control and pumping contaminated ground water for remediation purposes. In 2007, energy efficient electric pumps were purchased to replace pond pumps.

# 5.0 Air Monitoring Summary

This section presents a summary of the monitoring data collected as a result of DOE's environmental air monitoring (including atmospheric radon, direct gamma radiation, airborne radioparticulates, and meteorological conditions), and surface water sampling programs conducted at the Moab Site during 2007.

## 5.1 Environmental Air Monitoring

DOE continued its environmental air monitoring activities at the Moab and Crescent Junction sites during 2007 as described in the *Environmental Air Monitoring Sampling and Analysis Plan* (DOE 2007). This sampling and analysis plan was prepared to identify monitoring goals and objectives, and to document DOE's strategy for monitoring various airborne contaminants. This section presents a summary of the environmental air monitoring data that DOE collected at the sites and nearby communities of Moab and Thompson Springs during 2007.

There are no RRM at the Crescent Junction Site therefore data collected will provide baseline data before construction and disposal activities commence.

## 5.1.1 Atmospheric Radon

DOE derived a site-specific guideline for atmospheric radon concentration for the Moab Site of 3.7 pCi/L (see Section 4.1.1) as an indoor guideline. The annual average atmospheric radon concentration exceeded the site-specific standard at three onsite and one offsite locations (Table 5–1); however, the one offsite location was within 500 feet of the tailings pile and was a vacant lot where an indoor guideline was not applicable.

The elevated radon concentrations observed along the site boundary are consistent with the elevated radon levels that Atlas Corporation measured for many years. During the time it operated the mill, Atlas made several documented requests seeking a variance or an exemption from the radon limits that were specified by NRC in their operating permit. Although a temporary soil cover was placed over the tailings pile, it did little to attenuate radon emissions stemming from the radioactive decay of the buried uranium mill tailings. It should be noted, however, the tailings pile does not have an engineered radon barrier, nor is the existing cover designed to control radon flux. Consequently, it is not surprising that radon concentrations continue to be elevated at various locations within the Moab Site property and along the site perimeter.

Although radon levels are elevated along the site boundary, an important finding resulting from DOE's monitoring is that radon concentrations decrease rapidly within 0.5 miles of the mill site. Radon monitoring locations directly across the Colorado River within the boundaries of the Matheson Wetlands Preserve (i.e., monitoring locations MPS-0119, MPS-0124, and MPS-0125) and at the MEI location (adjacent to mill site's eastern property line) demonstrate that radon concentrations are below the applicable guideline.

Table 5–1. Summary of Environmental Radon and Gamma Monitoring Data for the Moab and Crescent Junction Sites for Calendar Year 2007

	1-10			scent Junct	-				2007	Annual
Moab Station	(01/04/	uarter 2007 07–04/04/07)	(04/04/0	uarter 2007 7–07/12/07)	(07/12/0	arter 2007 7-09/26/07)	(09/26/07	rter 2007 7-01/04/08)	Ave	Annual erage
Number	Radon pCi/L		Radon pCi/L	Gamma mrem/91 d <sup>3</sup>	Radon pCi/L	Gamma mrem/91 d <sup>3</sup>	Radon pCi/L	Gamma mrem/91 d <sup>3</sup>		Gamma mrem/yr
				On-	Site Locat	ions				
0101	2.5	39.0	1.4	37.5	1.8	31.5	2.3	31.0	2.0	139.0
0102	1.5	23.0	1.0	27.9	0.7	20.3	1.6	22.4	1.2	93.6
0103	1.3	21.5	0.6	26.3	1.3	19.6	2.0	21.9	1.3	89.3
0104	1.6	22.6	1.1	30.2	1.5	22.6	2.9	24.4	1.8	99.8
0105	2.5	40.4	1.7	50.1	2.0	42.6	3.8	42.1	2.5	175.2
0106	6.3	34.0	3.7	55.5	4.3	43.5	8.7	46.1	5.8	179.1
0107	5.8	45.6	3.5	41.9	3.8	31.0	8.9	35.8	5.5	154.3
0108	2.8	96.4	3.5	49.4	3.4	39.1	6.7	42.8	4.1	227.7
0109	7.8	46.0	2.2	68.6	1.3	51.9	2.4	55.0	3.4	221.5
0110	3.6	66.3	2.8	87.9	2.2	66.4	2.3	66.4	2.7	287.0
0111	1.0	55.5	8.0	72.7	1.1	56.5	1.1	55.6	1.0	240.3
0112	1.1	36.2	NDA	37.7	1.5	33.3	3.1	29.6	1.9	136.8
0113	2.5	31.1	1.7	36.6	2.0	26.9	3.2	28.6	2.4	123.2
	<u></u>	1		Off-	Site Locat	ions			1	
0117	<0.3	23.8	0.5	30.7	0.9	19.7	0.9	23.4	0.7	97.6
0118	0.6	21.1	0.5	26.6	8.0	18.2	1.2	20.4	8.0	86.3
0119	1.0	27.0	0.9	29.0	1.2	17.8	0.9	22.8	1.0	96.6
0120	8.0	21.7	0.5	23.2	0.7	15.5	1.0	18.2	8.0	78.6
0121	8.0	20.7	0.4	24.6	1.2	17.4	1.0	19.2	0.9	81.9
0122	0.4	17.5	0.5	22.8	8.0	16.9	0.7	17.4	0.6	74.6
0123	<0.3	15.2	0.5	22.6	0.5	16.7	8.0	16.5	0.5	71.0
0124	1.1	22.6	1.1	28.9	1.6	19.3	1.9	23.0	1.4	93.8
0125	1.7	23.4	1.3	30.7	1.6	22.2	2.1	24.7	1.7	101.0
0126	2.3	23.6	8.0	29.7	1.5	21.3	2.8	23.7	1.9	98.3
0127	1.1	22.6	0.7	29.2	1.0	19.3	1.7	23.7	1.1	94.8
0128	N/A	N/A	N/A	N/A	N/A	N/A	4.6	23.7	4.6	23.7
MEI	1.1	14.3	0.9	19.7	0.7	15.6	2.2	16.4	1.2	66.0
Crescent		arter 2007 7-04/04/07)		arter 2007 7–07/12/07)		arter 2007 7-09/26/07)		arter 2007 7-01/04/08)		Annual erage
Station	Radon	Gamma	Radon	Gamma	Radon	Gamma	Radon	Gamma		Gamma
Number		mrem/91 d <sup>1</sup>		mrem/91 d <sup>1</sup>	pCi/L	mrem/91 d <sup>1</sup>	pCi/L	mrem/91 d <sup>1</sup>		mrem/yr
0301	NDA	NDA	0.5	25.2	1.1	21.7	1.2	23.3	0.9	93.6
0302	1.3	23.9	0.5	26.5	0.9	20.4	1.3	23.8	1.0	94.6
0303	0.7	23.6	0.6	27.9	1.2	22.1	1.1	24.5	0.9	98.1
0304	1.0	25.8	0.5	23.5	0.7	21.4	1.1	21.2	0.8	91.9
0305	1.1	26.7	0.5	27.2	NDA	23.1	1.2	24.1	0.9	101.1
0306	0.6	24.2	0.7R	27.0	1.2	20.3	0.8	24.2	0.8	95.7
0307	0.8	25.8	0.3	27.3	0.8	21.2	0.8	24.3	0.7	98.6

<sup>1</sup>mrem value is prorated to a 91-day exposure period. NA = Not Applicable.

NDA = No Data Available.

Based on these data, it can be demonstrated that radon emissions from the mill tailings stored at the Moab Site are not affecting the general population of the city of Moab. However, unacceptable exposures to the public may result to individuals if they were to camp or reside for extended periods of time along the southern property line (between SR-279 and the Colorado River and within 0.5 miles of the DOE property boundary). As a result of this potential for public exposure, DOE (after having received permission from the property owner) remediated the property and fenced off and posted this area as being off limits to the public. To determine radon concentrations in this area that is frequented by the public, DOE initiated radon monitoring on this adjacent property and BLM property to the south at varying distances from the site boundary. Monitoring locations MPS-0126 and MPS-0127 indicate that the annual average radon concentrations observed in this area are below the DOE guideline; however, radon concentrations are elevated, and become elevated during the winter and early spring months. One offsite station near the tailings pile (MPS-0128) had elevated levels of radon. Therefore, to prevent unauthorized trespass within this area, and to minimize the potential for excessive public exposures to radon gas, DOE will continue (to the extent that is possible) to implement and enforce the institutional controls (e.g., warning signs, fences, and other physical barriers) that already exist.

The elevated radon emissions within and along the Moab Site boundary are expected to decrease once the contaminated materials have been removed. Radon monitoring data collected at both onsite and offsite locations are shown in Table 5–1.

#### 5.1.2 Direct Gamma Radiation

The DOE standard for direct gamma radiation at the site boundary (and at any offsite location) is 181 mrem/yr (see Section 4.1.2). As can be seen from Table 5–1, during 2007 direct gamma radiation measurements exceeded this limit at four of the onsite locations; however, the limit was not exceeded at any of the offsite locations.

Due to the large volume of uranium mill tailings stockpiled at the Moab Site and their gamma activity, it is expected that gamma radiation measurements will be elevated at and near the site boundary. However, as with DOE's findings with respect to radon emissions, the offsite monitoring locations show that gamma exposure rates are consistent with background values observed for the Moab region. Therefore, the gamma emanation or "shine" associated with the tailings at the Moab Site is not detected at any of the offsite monitoring locations.

Based on DOE's environmental monitoring data, it can be demonstrated that the levels of direct gamma radiation associated with the mill tailings stored at the Moab Site are not affecting the general population of the city of Moab. Unacceptable exposures may result to individuals who camp or reside for extended periods of time along the southern property line (between SR-279 and the Colorado River and within 0.5 miles of the DOE property boundary).

The elevated levels of direct gamma radiation observed within and along the Moab Site property boundary are expected to decrease once the contaminated materials have been removed. Direct gamma radiation monitoring data collected at both Moab and Crescent Junction locations are shown in Table 5–1.

#### **5.1.3** Air Particulates

Airborne radioparticulate matter is also sampled at specific locations near the Moab and Crescent Junction sites and throughout the surrounding community (sees Section 4.1.3). Radioparticulate data are of particular interest to DOE because it provides information relative to the dose that the public may be receiving from the inhalation of radioactive particulate matter. The radionuclides that are common constituents of uranium mill tailings and are of interest to DOE are Ra-226, Th-230, Po-210, and U-natural.

DOE has published DCG values for inhaled air for various radioisotopes. A DCG value represents the concentration from a specific radionuclide that would cause a member of the public, residing at the point of collection, to receive a dose of 100 mrem/yr. Exposures above this limit are considered unacceptable. The DCG values for the radionuclides included in the DOE monitoring program are shown in Table 5–2.

Table 5–2. Summary of Derived Concentration Guides for Inhaled Air Radionuclides Monitored at the Moab Site

Radionuclide	Derived Concentration Guides (μCi/mL) <sup>a</sup>
Ra-226	1.E-12
Th-230	4.E-14
Po-210	1.E-12
U-natural	2.E-12

<sup>&</sup>lt;sup>a</sup>µCi/mL = micro curies per milliliter

Radioparticulate data collected during 2007 are summarized in Table 5-3. As can be seen from Table 5-3, the annual averages for airborne radioparticulate concentrations do not exceed the DCG values for any of the onsite or offsite locations. These data demonstrate that emissions of airborne radioparticulate matter do not exceed levels or concentrations that would result in an unacceptable public exposure. To the contrary, the monitoring data show that actual airborne concentrations were consistently from two to four orders of magnitude below their respective DCG values. Radioparticulate monitoring data collected at both Moab and Crescent Junction locations are shown in Tables 5-3 and 5-4.

Table 5–3. Summary of Radioparticulate Air Monitoring Data for the Moab Site for Calendar Year 2007

			2007				
Moab Station Number	Isotope	1st Quarter 2007 (µCi/mL)⁵	2nd Quarter 2007 (μCi/mL)	3rd Quarter 2007 (μCi/mL)	4th Quarter 2007 (μCi/mL)	Annual Average (µCi/mL)	
On-Site Locations							
	Uranium <sup>1</sup>	1.5E-16	1.3E-16	1.1E-16	7.00E-17	1.3E-16	
	Thorium-230 <sup>2</sup>	3.7E-16	8.3E-17	7.4E-17	7.7E-17	1.8E-16	
0102-RP	Radium-226 <sup>3</sup>	1.1E-16	1.0E-16	1.1E-16	7.8E-17	1.1E-16	
	Polonium-210 <sup>4</sup>	8.8E-15	1.3E-15	2.2E-15	8.0E-15	4.1E-15	
	Uranium <sup>1</sup>	7.5E-16	5.7E-16	2.9E-16	2.1E-16	5.4E-16	
0407 DD	Thorium-230 <sup>2</sup>	1.1E-15	3.6E-16	1.7E-16	2.4E-16	5.4E-16	
0105-RP	Radium-226 <sup>3</sup>	3.4E-16	1.2E-16	1.6E-16	1.7E-16	2.1E-16	
	Polonium-210 <sup>4</sup>	1.3E-14	8.3E-16	1.7E-15	1.0E-14	5.0E-15	
Off-Site Locations							
	Uranium <sup>1</sup>	9.7E-17	9.8E-17	9.4E-17	3.9E-17	9.6E-17	
0447.00	Thorium-230 <sup>2</sup>	3.9E-16	5.2E-17	5.1E-17	9.8E-17	1.6E-16	
0117-RP	Radium-226 <sup>3</sup>	5.8E-17	8.1E-17	8.5E-17	1.1E-16	7.5E-17	
	Polonium-210 <sup>4</sup>	8.9E-15	9.5E-16	1.7E-15	7.8E-15	3.8E-15	
	Uranium <sup>1</sup>	1.2E-16	1.5E-16	1.4E-16	3.6E-17	1.4E-16	
0440 DD	Thorium-230 <sup>2</sup>	3.9E-16	7.6E-17	1.1E-16	1.4E-16	1.9E-16	
0118-RP	Radium-226 <sup>3</sup>	7.2E-17	1.4E-16	1.3E-16	5.1E-17	1.2E-16	
	Polonium-210 <sup>4</sup>	8.7E-15	1.6E-15	2.1E-15	1.0E-14	4.1E-15	
	Uranium <sup>1</sup>	9.6E-17	1.4E-16	9.3E-17	8.4E-17	1.1E-16	
0440 DD	Thorium-230 <sup>2</sup>	3.9E-16	8.4E-17	5.8E-17	2.0E-16	1.80E-16	
0119-RP	Radium-226 <sup>3</sup>	1.2E-16	1.1E-16	7.3E-17	1.4E-16	9.9E-17	
	Polonium-210 <sup>4</sup>	7.9E-15	9.1E-16	1.6E-15	8.8E-15	3.5E-15	
	Uranium <sup>1</sup>	1.1E-16	1.2E-16	1.0E-16	5.7E-17	1.1E-16	
0120-RP	Thorium-230 <sup>2</sup>	3.8E-16	9.5E-17	4.9E-17	1.1E-16	1.7E-16	
0120-RP	Radium-226 <sup>3</sup>	7.2E-17	7.9E-17	9.4E-17	8.1E-17	8.2E-17	
	Polonium-210 <sup>4</sup>	7.7E-15	1.1E-15	1.8E-15	9.8E-15	3.5E-15	
	Uranium <sup>1</sup>	1.1E-16	9.6E-17	8.9E-17	6.0E-17	9.7E-17	
0424 BB	Thorium-230 <sup>2</sup>	4.0E-16	3.8E-17	7.1E-17	8.4E-17	1.7E-16	
0121-RP	Radium-226 <sup>3</sup>	8.5E-17	1.7E-16	9.2E-17	4.5E-17	1.2E-16	
	Polonium-210 <sup>4</sup>	7.5E-15	1.0E-15	1.7E-15	6.9E-15	3.4E-15	
	Uranium <sup>1</sup>	9.6E-17	8.1E-17	9.3E-17	2.7E-17	9.0E-17	
0122-RP	Thorium-230 <sup>2</sup>	3.9E-16	5.2E-17	5.2E-17	3.5E-17	1.6E-16	
V 122-1\1	Radium-226 <sup>3</sup>	7.3E-17	8.6E-17	1.2E-16	4.6E-17	9.4E-17	
	Polonium-210 <sup>4</sup>	7.5E-15	9.3E-16	1.9E-15	8.1E-15	3.4E-15	
	Uranium <sup>1</sup>	8.8E-17	1.1E-16	8.9E-17	4.7E-17	9.4E-17	
0123-RP	Thorium-230 <sup>2</sup>	3.8E-16	7.3E-17	4.8E-17	1.1E-16	1.7E-16	
0.20-141	Radium-226 <sup>3</sup>	9.2E-17	1.0E-16	7.4E-17	8.6E-17	8.9E-17	
	Polonium-210 <sup>4</sup>	7.3E-15	1.3E-15	1.7E-15	7.4E-15	3.4E-15	

## 5.1.4 Public Radiological Dose/Exposure Summary

Radiological exposures to the public resulting from uranium mill tailings stored at the Moab Site consist of two components: direct gamma radiation and airborne emissions of radioparticulates. As provided in DOE Order 5400.5, *Radiation Protection of the Public and the Environment* (Chapter II: Requirements for Radiation Protection of the Public and Environment), radiation associated with radon exposures (and its decay products) is to be addressed independently and is not considered in the DOE public dose limit (see discussion in Section 5.1.1).

Table 5–4. Summary of Radioparticulate Air Monitoring Data for the Crescent Junction Site for Calendar Year 2007

Crescent Junction Station Number	Isotope	1st Quarter 2007 (μCi/mL) <sup>5</sup>	2nd Quarter 2007 (μCi/mL) <sup>5</sup>	3rd Quarter 2007 (μCi/mL) <sup>5</sup>	4th Quarter 2007 (μCi/mL)	Annual Average (μCi/mL)⁵
	Uranium <sup>1</sup>	7.7E-17	6.7E-17	8.1E-17	3.8E-17	6.6E-17
0306-RP	Thorium-230 <sup>2</sup>	3.8E-16	5.5E-17	7.9E-17	8.2E-17	1.5E-16
0300-111	Radium-226 <sup>3</sup>	6.2E-17	4.9E-17	7.5E-17	9.3E-17	7.0E-17
	Polonium-210 <sup>4</sup>	8.4E-15	1.2E-15	2.6E-15	8.4E-15	5.1E-15
	Uranium <sup>1</sup>	9.6E-17	1.0E-16	1.9E-16	4.6E-17	1.1E-16
0307-RP	Thorium-230 <sup>2</sup>	3.8E-16	4.7E-17	1.2E-16	8.1E-17	1.6E-16
0307-RP	Radium-226 <sup>3</sup>	1.8E-16	2.0E-16	1.0E-16	7.3E-17	1.4E-16
	Polonium-210 <sup>4</sup>	7.4E-15	9.8E-16	2.4E-15	8.1E-15	4.7E-15

<sup>&</sup>lt;sup>1</sup>DOE DCG for Total Uranium = 2.E-12

### **Direct Gamma Radiation**

The public dose limit for all exposure modes (100 mrem/yr above background) described in DOE Order 5400.5 applies to "... dose from exposures to radiation sources from routine activities including remedial actions and naturally occurring radionuclides released by DOE processes and operations."

As discussed in Section 5.1.2, elevated gamma exposure rates were measured at several locations along the Moab Site boundary; however, the annual average direct gamma radiation measurements for all offsite locations were below the DOE public dose limit that has been calculated for the Moab Site of 181 mrem/yr. Direct gamma radiation measurements were also collected at the MEI location (MPS-MEI) during 2007. The monitoring data collected at MPS-MEI indicate that the annual average gamma radiation dose at this location was 66 mrem/yr, well below the calculated site limit of 181 mrem/yr.

<sup>&</sup>lt;sup>3</sup>DOE DCG for Radium-226 = 1.E-12

<sup>&</sup>lt;sup>2</sup>DOE DCG for Thorium-230 = 4.E-14

<sup>&</sup>lt;sup>4</sup>DOE DCG for Polonium-210 = 1.E-12

<sup>&</sup>lt;sup>5</sup>μCi/mL = micro Curies per milliliter

#### Airborne Emissions

DOE Order 5400.5, *Radiation Protection of the Public and the Environment* (Chapter II: Requirements for Radiation Protection of the Public and Environment), also provides that "... the exposure of members of the public to radioactive materials released to the atmosphere as a consequence of routine DOE activities shall not cause members of the public to receive in a year, an effective dose equivalent greater than 10 mrem."

To demonstrate compliance with this airborne emissions standard, DOE conducts radioparticulate air monitoring at key onsite and offsite locations as discussed in Section 5.1.3. The DOE airborne emissions limit is 10 mrem/yr.

As shown in Tables 5–3 and 5–4, the annual average concentrations of radionuclides measured at both on and offsite locations were several orders of magnitude below their respective DCG values. A DCG value is that concentration from a specific radionuclide that would cause a member of the public, residing at the point of collection, to receive a dose of 100 mrem/yr. Therefore, air emissions for any single location cannot exceed one-tenth of the DCG value for any given radionuclide.

Radioparticulate data from monitoring location MPS-0102 are representative of the airborne concentrations received by the MEI. The monitoring data collected at MPS-0102 during CY 2007 indicate that the exposure for each radionuclide was less than one percent of its respective DCG value, well below the 10 mrem/yr emissions limit in DOE Order 5400.5.

In summary, environmental monitoring data collected for direct gamma radiation and radioparticulate air emissions during CY 2007 were well below the public dose limits applicable to the Moab and Crescent Junction sites.

#### Meteorology

Meteorological monitoring stations were installed at the Moab and Crescent Junction sites in 2002 and 2006 respectfully. The monitoring stations locations are shown on Figure 4-1 and Figure 4-3. Meteorological parameters monitored include average/maximum/minimum air temperature, relative humidity, average/maximum/minimum wind speed, wind direction, and total rainfall. Table 5–5 summarizes 2007 meteorological data for temperature, wind speed, and precipitation for Moab which is similar to Crescent Junction.

Table 5–5. Meteorological Data Summary for the Moab Site for Calendar Year 2007

Month	Tempe	erature	Wind S	Speed	Precipitation (inches)
	Max. Temp.	Min. Temp.	Avg.	Peak Gust	
January	58	11	3	31	0.6
February	68	4	3	43	0.1
March	83	20	3	43	0.3
April	87	30	4	47	1.5
May	92	40	4	52	0.8
June	105	46	4	62	0.0
July	106	63	4	53	1.7
August	103	63	4	39	1.2
September	99	41	4	49	1.2
October	86	33	3	46	0.2
November	72	21	2	38	0.5
December	55	12	3	35	1.9
			Total Adjuste	ed with Manual*	10.0

<sup>\*</sup>Manual V-Gauge reading used if mechanical gauge malfunctions.

# **6.0** Water Monitoring Program

## 6.1 Hydrogeology

A basin-fill aquifer (alluvial aquifer) directly underlies the Moab Site. This aquifer is divided into three hydrochemical facies (based on total dissolved solids data). A relatively thin zone at the top of the aquifer includes an upper fresh to moderately saline facies and an intermediate facies of very saline water. A thick briny facies dominates the aquifer. All three facies existed beneath the site prior to milling activities. The deeper brine water results mostly from dissolution of the underlying salt beds of the Paradox Formation present beneath most of the site.

Navajo Sandstone, Kayenta Formation, and Wingate Sandstone of the Glen Canyon Group comprise the principle bedrock aquifer in the region and are present up gradient at the site's northern boundary. While the high salinity nature of the ground water precludes beneficial use of the aquifer, it must still be protective of surface water quality where it discharges to the Colorado River. Data collected from the river adjacent to the Moab Site have indicated that site-related contaminants elevated in the ground water have had a local detrimental effect on surface water quality.

In general, water of the Colorado River near the Moab Site is characterized as very turbid and of considerable hardness, high suspended solids loading, fairly high salinity for a freshwater river (due to a large extent to high sulfate levels), and often wide fluctuations in the concentrations of all of these constituents. Historically, water quality standards for several constituents have been exceeded upstream of the site.

## **6.2** Surface Water Analytical Results

The alluvial aquifer beneath the Moab Site has been contaminated from former uranium milling operations. Ground water standards for a number of constituents, particularly molybdenum, nitrate, and uranium, have been routinely exceeded in the past in ground water at the site. Fluids in the tailings pile are elevated in constituents such as ammonia, nitrate, sulfate, and uranium, as evidenced by analysis of pore fluids during 2003. Results presented in the *Site Observational Work Plan for the Moab, Utah Site* (DOE 2003b) indicate that fluids from the pile continue to contaminate ground water beneath the site, which, in turn, can affect surface water quality. The standard analytical suite of constituents for surface water adjacent to the site includes ammonia, chloride, sulfate, total dissolved solids, and uranium. Maximum concentrations for these constituents observed in the Colorado River in 2007 are included in Table 6-1.

The site-related constituent of greatest concern at the site is ammonia because of its toxicity to aquatic life. Historic and recent sampling results indicate that ammonia is elevated in some areas immediately adjacent to the site. Areas that can serve as habitat for endangered fish are of particular concern. Surface water sampling conducted in 2007 was designed specifically to address areas that are potential fish habitat. During routine sampling events, efforts were made to sample locations judged to provide the best habitat at the time of sampling. Favorable habitat is characterized by fairly shallow, low velocity waters. Other samples were collected within the river channel ("compliance sampling") to assess the effect of ground water discharge on the overall quality of surface water.

Table 6–1. Comparison of State of Utah Water Quality Standards<sup>a</sup> with 2007

Maximum Concentrations in Colorado River<sup>b</sup>

Constituent	State Standard <sup>a,b</sup>	2007 Maximum <sup>c</sup> in River
Ammonia Total as N <sup>d</sup>	2-4 mg/L	20.8
Chloride	na <sup>e</sup>	698
Sulfate	na	1,740
Total dissolved solids	1,200 mg/L	4,440
Uranium	na	0.418

amg/L = milligrams per liter

Table 6-2 presents data for locations where the ammonia exceeded 2 times the detection limit during 2007 (background in 2007 was at or below the detection limit of 0.1 mg/L). The data provided in Table 6-2 show that ten samples exceeded the ambient water quality criteria (AWQC; EPA 1999) for ammonia (either acute, chronic or both) and that 70% these occurred in January-mid March a time of year when (most sensitive) young-of-year fish are not present. Only one of the samples exceeded the acute water quality criteria which is more pertinent for the Moab Site, and use of backwater habitat by aquatic species. Complete results for ammonia in surface water are presented in Appendix A. Compared with calendar year 2006; the number of samples which exceed ammonia water quality criteria increased, but were the same as 2005. However the maximum concentration decreased each year from 170 mg/l (2005) to 76 mg/l (2006) to 20.8 mg/l in 2007, and may reflect positive impact of the operation of the Interim Action ground water remediation systems.

In addition to water quality monitoring, visual monitoring of the riverbank was conducted during the summer months of 2007 to observe the effect, if any, of site-related contamination on fish in habitat areas. No stressed or dead fish were observed throughout the monitoring period.

bState of Utah Water Quality Standards for the Colorado River and its tributaries (U.A.C. Section R317-2-13). Not all state standards are listed in this table.

<sup>&</sup>lt;sup>c</sup>The values are in units shown under the State Standard column.

<sup>&</sup>lt;sup>d</sup>Ammonia Total as N "standard" is the Federal Ambient Water Quality Acute criterion. Criterion varies with sample pH and temperature; 2-4 mg/L is a typical range for conditions adjacent to the Moab Site.
<sup>e</sup>Not available

Table 6–2. Surface Locations with Ammonia Concentrations Exceeding 2 Times Background During 2007

Location	Date	Ammonia Total as N (mg/L)	State/Federal AWQC—Acute Total as N (mg/L)	State/Federal AWQC—Chronic Total as N (mg/L)
0216	02/05/2007	20.8	23.0	4.73
0236	06/12/2007	4.78	3.20	0.76
0274	02/05/2007	3.65	8.40	2.43
0216	01/08/2007	2.9	10.1	2.80
0245	01/08/2007	2.8	8.40	2.43
0275	05/08/2007	2.8	4.71	1.52
0275	05/08/2007	2.7	5.72	0.97
0274	03/14/2007	1.2	2.65	0.92
0243	05/01/2007	1.07	3.20	1.09
0243	02/07/2007	0.992	3.20	1.09
0239	03/13/2007	0.99	N/A	N/A
0259	02/06/2007	0.82	3.88	0.615
0274	11/27/2007	0.77	N/A	N/A
0243	08/23/2007	0.6	3.88	1.03
0216	11/20/2007	0.59	17.0	3.61
0259	03/13/2007	0.57	6.95	2.10
0258	05/02/2007	0.461	3.20	1.09
0239	02/06/2007	0.433	1.77	0.386
0274	01/08/2007	0.43	3.88	1.29
0243	07/10/2007	0.4	N/A	N/A
0245	02/05/2007	0.389	3.20	0.67
0216	11/20/2007	0.38	5.72	1.11
0259	07/12/2007	0.32	N/A	N/A
0216	07/12/2007	0.27	12.1	1.96
0245	11/20/2007	0.27	5.72	1.96
0239	09/18/2007	0.26	2.65	0.92
0216	09/23/2007	0.25	4.71	1.52
0259	01/10/2007	0.25	23.0	4.73
0243	03/13/2007	0.21	3.20	0.76

na = Temperature and pH not available

# 7.0 Quality Assurance

A QA Program providing a structured approach for the application of QA principles to work performed on the Moab UMTRA Project by DOE's RAC/TAC is implemented through the *Quality Assurance Plan for the Remedial Action Contractor* (MB-QA-PN-001) and the Quality Assurance Plan for the Technical Assistance Contractor (DOE-EM/GJ1525). The QA Program is based on DOE Order 414.1C, *Quality Assurance*, requirements and refers to documents that implement the QA Program. The *Moab Project Quality Assurance Plans* (QAPs) specify project-specific implementation of the QA program. Implementation of the QAPs ensures that environmental data are valid and traceable and that they fulfill the requirements of the QA program. All work for the Moab UMTRA Project is conducted under the QAPs.

## 7.1 Sampling

Strategies and objectives for effluent monitoring and environmental sampling at the Moab Site are described in the following planning documents:

- Environmental Management Program Implementation Manual (MB-EV-PG-001)
- Sampling and Analysis Plan for USDOE OLM Sites (DOE-EM/GJ1197-2006)
- Environmental Air Monitoring Sampling and Analysis Plan for the Moab Project Site and Crescent Junction Disposal Site, Utah (DOE-EM/GJ1434)

Procedures prepared by the organization responsible for the work address field quality control, sampling methods, sampling equipment decontamination, sample identification, chain-of-custody, sample protection, equipment calibration, and independent data verification.

## 7.2 Laboratory Analysis

The RAC/TAC ensures high-quality analytical data that meet environmental monitoring program requirements by subcontracting analytical services to qualified laboratories. The subcontract laboratories are qualified under the Environmental Management Consolidated Audit Program, Utah Certification, and participation in proficiency testing programs. Laboratories that implement a documented QA plan, employ technically competent staff, maintain suitable facilities and equipment, and follow written procedures are selected. The RAC/TAC continually evaluates the quality of the data received from the laboratories through a formal data validation process.

The Sample Coordinator ensures that the laboratory has all the pertinent information, the samples are shipped, the proper analyses requested, and that the report and electronic data are received as requested. Laboratory analytical results of environmental samples are received electronically into an Oracle database. These data are maintained, protected, and archived by Environmental Support Services. Data validation is performed by the sampling organization or by the sample coordinator.

# 7.3 Data and Records Management

Records are created both on paper and electronically in a retrievable format. They are protected against deterioration, damage, and loss. Records generated in support of environmental monitoring are subject to the requirements of 36 CFR 1220–1234. The *Records Management Manual* (DOE-EM/GJT1545) and the Moab working file index implement applicable records regulations.

## 8.0 References

- 10 CFR 1021. U.S. Department of Energy, "National Environmental Policy Act Implementing Procedures," *Code of Federal Regulations*, January 1, 2004.
- 10 CFR 1022. U.S. Department of Energy, "Compliance with Floodplain and Wetlands Environmental Review Requirements," *Code of Federal Regulations*.
- 36 CFR 1220–1234. National Archives and Records Administration, "Federal Records; General," *Code of Federal Regulations*, July 1, 2002.
- 40 CFR 61. U.S. Environmental Protection Agency, "National Emission Standards for Hazardous Air Pollutants," *Code of Federal Regulations*, July 1, 2004.
- 40 CFR 141. U.S. Environmental Protection Agency, "National Primary Drinking Water Regulations," *Code of Federal Regulations*.
- 40 CFR 192. U.S. Environmental Protection Agency, "Health and Environmental Protection Standards for Uranium and Thorium Mill Tailings," *Code of Federal Regulations*, July 1, 2004.
- 40 CFR 1500. Council on Environmental Quality, "Purpose, Policy, and Mandate," *Code of Federal Regulations*, July 1, 2004.
- 40 CFR 1507.3. Council on Environmental Quality, "Agency Procedures," 43 Federal Register 56002, November 29, 1978.
- 42 U.S.C. 4321, et seq., National Environmental Policy Act.
- 42 U.S.C. 7901 et seq., Uranium Mill Tailings Radiation Control Act.
- Atlas, 1996. Final Reclamation Plan, Atlas Corporation Uranium Mill and Tailings Disposal Area, Atlas Minerals Corporation.
- DOE (U.S. Department of Energy), 1996. *Programmatic Environmental Impact Statement for the Uranium Mill Tailings Remedial Action Ground Water Project*, DOE/EIS-0198, Grand Junction, Colorado, October.
- DOE (U.S. Department of Energy), 2002a. *Moab Project, Moab Mill site Radiological Assessment Plan*, Grand Junction, Colorado, March.
- DOE (U.S. Department of Energy), 2002b. *Moab Project Site Fugitive Dust Control Plan*, Grand Junction, Colorado, March.
- DOE (U.S. Department of Energy), 2002c. *Moab Project Site Storm Water Pollution Prevention Plan*, GJ-2002-305-TAR, Grand Junction, Colorado, May, in revision.
- DOE (U.S. Department of Energy), 2003b. *Site Observational Work Plan for the Moab, Utah, Site,* GJO-2003-424-TAC, Grand Junction, Colorado, December.
- DOE (U.S. Department of Energy), 2005a. Floodplain and Wetlands Assessment for Additional Interim Actions at the Moab Project Site, DOE-EM/GJ805-2005, January.

- DOE (U.S. Department of Energy), 2005b. *Ground Water/Surface Water Interaction*, Calc. No. Moab-01-03-2006-2-01, update, March.
- DOE (U.S. Department of Energy), 2005c. *Moab Project Quality Assurance Program Plan*, DOE-EM/GJ1042-2005, Grand Junction, Colorado, May.
- DOE (U.S. Department of Energy), 2005d. *Moab Project Site Health and Safety Plan*, Rev. 6, DOE-EM/GJ1038-2005, Grand Junction, Colorado, November.
- DOE (U.S. Department of Energy), 2005e. *Performance Assessment of Interim Action Pumping at the Moab, Utah, Project Site*, Grand Junction, Colorado, DOE-EM/GJ769-2004.
- DOE (U.S. Department of Energy), 2005f. Performance Assessment of the Ground Water Interim Action Injection Wells at the Moab, Utah, Project Site, Grand Junction, Colorado.
- DOE (U.S. Department of Energy), 2005g. Waste Management Plan for the Moab Project Site, Grand Junction, Colorado, DOE-EM/GJ836-2005, March.
- DOE (U.S. Department of Energy), 2006a. Fall 2006 Assessment of Matheson Wetlands Hydrogeology and Ground Water Chemistry, DOE-EM/GJ1377-2006, November.
- DOE (U.S. Department of Energy), 2006b. Sampling and Analysis Plan for U.S. Department of Energy Office of Legacy Management Sites, DOE-LM/GJ1197-2006, Grand Junction, Colorado, October 27.
- DOE (U.S. Department of Energy), 2006c. *Draft Remedial Action Plan and Site Design for Stabilization of Moab Title I Uranium Mill Tailings at the Crescent Junction, Utah, Disposal Site*, DOE-EM/GJ1270-2006.
- DOE (U.S. Department of Energy), 2006d. Crescent Junction Project Site Fugitive Dust Control Plan, DOE-EM/GJ 1235-2006, Grand Junction, Colorado, July.
- DOE (U.S. Department of Energy), 2006e. Crescent Junction Project Site Storm Water Pollution Prevention Plan, DOE-EM/GJ 1238-2006, Grand Junction, Colorado, July.
- DOE (U.S. Department of Energy), 2007a. Environmental Air Monitoring Sampling and Analysis Plan for the Moab Project Site and the Crescent Junction Disposal Site, Utah, DOE-EM/GJ1434-2007, Grand Junction, Colorado, March.
- DOE (U.S. Department of Energy), 2007b. *Environmental Management Program Implementation Manual*, DOE-ES-EV-PM-001, continuously updated, prepared by EnergySolutions, November 2007.
- DOE (U.S. Department of Energy), 2007c. 2006 Performance Assessment of the Ground Water Interim Action Well Field, DOE-EM/GJ1478-2007, June.
- DOE (U.S. Department of Energy), 2007d. *Quality Assurance Plan for the Technical Assistance Contractor*, DOE-EM/GJT1525, continuously updated, prepared by S&K Aerospace, Inc., 2007.

- DOE (U.S. Department of Energy), 2007e. *Quality Integration Plan*, DOE-EM/GJT1530., continuously updated, prepared by Energy*Solutions*, S&K Aerospace, Inc and DOE.
- DOE (U.S. Department of Energy), 2007f. *Health Physics Plan*, DOE-EM/GJT3003, continuously updated, prepared by Energy*Solutions*, 2007.
- DOE (U.S. Department of Energy). 2007g. *Emergency Response Plan*, DOE-EM/GJT1520-2008, continuously updated, prepared by Energy*Solutions* and S&K Aerospace, Inc., 2008.
- DOE (U.S. Department of Energy), 2007h. *Records Management Manual*, DOE-EM/GJT1545, prepared by Energy*Solutions*, 2007.
- DOE (U.S. Department of Energy), 2007i. *Quality Assurance Plan for the Remedial Action Contractor*, MB-QA-PN-001, prepared by Energy*Solutions*, 2007.
- DOE (U.S. Department of Energy), 2007j. *Health and Safety Plan*, DOE-EM/GJT1038, prepared by Energy*Solutions* and S&K Aerospace, Inc., 2007.
- DOE (U.S. Department of Energy), 2007k. *Quality Assurance Manual*, DOE-EM/GJ1524, prepared by Energy *Solutions*, 2007.
- DOE (U.S. Department of Energy), 2007l. *Site Radiological Control Manual*, DOE-EM/GJ610-2007, prepared by Energy*Solutions*, 2007.
- DOE (U.S. Department of Energy), 2007m. *Integrated Safety Management System Description with Embedded Worker Safety and Health Program*, DOE-EM/GJ3001-2007, prepared by Energy*Solutions*, 2007.
- DOE (U.S. Department of Energy), 2007n. *Integrated Safety Management System Program Description*, DOE-EM/GJT3001, prepared by Energy*Solutions* and S&K Aerospace, Inc., 2007.
- DOE (U.S. Department of Energy), 2007o. 851 Worker Safety and Health Program Description, DOE-EM/GJT3002, prepared by EnergySolutions and S&K Aerospace, Inc., 2007.
- DOE (U.S. Department of Energy) Orders:
  - 231.1A Environment, Safety, and Health Reporting, August 19, 2003.
  - 414.1C Quality Assurance, June 17, 2005.
  - 450.1A Environmental Protection Program, June 4, 2008.
  - 5400.5 Radiation Protection of the Public and the Environment, Chg. 2, January 7, 1993.
  - 450.1 Executive Order 13101, Greening the Government through Waste Prevention, Recycling, and Federal Acquisition, June 4, 2008.
  - Executive Order 13148, Greening the Government through Leadership in Environmental Management, June 4, 2008.

EPA (U.S. Environmental Protection Agency) Executive Orders:

11988 Floodplain Management Superfund Amendments and Reauthorization Act, Title III.

12856 Federal Compliance with Right-to-Know Laws and Pollution Prevention Requirements.

EPA (U.S. Environmental Protection Agency), 1999. *Update of Ambient Water Quality Criteria for Ammonia*, EPA-822-R-99-014.

NRC (U.S. Nuclear Regulatory Commission), 1999. Final Environmental Impact Statement Related to Reclamation of the Uranium Mill Tailings at the Atlas Site, Moab, Utah, NUREG-1531, Office of Nuclear Materials Safety and Safeguards, Washington, D.C., March.

Public Law, October 2001. Floyd D. Spence National Defense Authorization Account for Fiscal Year 2001, PL 106-398.

# U.A.C. (Utah Administrative Code) Sections:

R307-205	Emissions Standards: Fugitive Emissions and Fugitive Dust, Salt Lake City, Utah, September 2001.
R307-309-6	Fugitive Dust Control Plan, July 2005.
R313-15-301	Standards for Protection Against Radiation, Dose Limits for Individual Members of the Public, Salt Lake City, Utah, September 2001.
R317-2	Standard of Quality for Waters of the State, March 2004.
R317-8-3.9	Utah Pollutant Discharge Elimination System (UPDES), Storm Water Discharges, April 2004.
R655	Natural Resources, Water Rights, January 2006

U.S.C, The Federal Insecticide, Fungicide, and Rodenticide Act (FIFRA), 7 U.S.C. 136 et seq.

# Appendix A

2007 Ammonia Sampling Results for Surface Water

# SURFACE WATER QUALITY DATA BY PARAMETER (USEE800) FOR SITE MOA01, Moab Site REPORT DATE: 7/30/2008 9:42 am

PARAMETER	UNITS	LOCATIO ID	N SAMPL DATE	E: ID	RESULT		ALIFIEF DATA		ETECTION LIMIT	UN- CERTAINTY
Ammonia Total as N	mg/L	0201	05/07/2007	0001	0.1	U		#	0.1	-
	mg/L	0201	06/14/2007	0001	0.1		J	#	0.1	-
	mg/L	0204- 010	05/09/2007	0001	0.1	U		#	0.1	-
	mg/L	0216	01/08/2007	0001	2.9			#	0.1	-
	mg/L	0216	02/05/2007	0001	20.800			#	0.219	-
	mg/L	0216	04/03/2007	0001	0.1	U		#	0.1	-
	mg/L	0216	05/01/2007	0001	0.049	J	U	#	0.03	-
	mg/L	0216	06/19/2007	0001	0.1	U		#	0.1	-
	mg/L	0216	06/19/2007	0002	0.1	U		#	0.1	-
	mg/L	0216	07/12/2007	0001	0.27			#	0.1	-
	mg/L	0216	09/26/2007	0001	0.25			#	0.1	
	mg/L	0216	10/24/2007	0001	0.1	U		#	0.1	
	mg/L	0216	11/20/2007	0001	0.59			#	0.1	-
	mg/L	0216	11/20/2007	0002	0.38			#	0.1	-
	mg/L	0217	05/10/2007	0001	0.1	U		#	0.1	-
	mg/L	0218	06/13/2007	0001	0.1	U	J	#	0.1	-
	mg/L	0219- 010	05/09/2007	0001	0.1	U		#	0.1	-
	mg/L	0220- 010	05/09/2007	0001	0.1	U		#	0.1	-
	mg/L	0221- 010	05/10/2007	0001	0.1	U		#	0.1	-
	mg/L	0222- 010	05/10/2007	0001	0.1	U		#	0.1	-
	mg/L	0223- 010	05/08/2007	0001	0.1	U		#	0.1	-
	mg/L	0224- 010	05/10/2007	0001	0.1	U		#	0.1	-
	mg/L	0225- 010	05/08/2007	0001	0.1	U		#	0.1	-
	mg/L	0226- 010	05/08/2007	0001	0.1	U		#	0.1	-
	mg/L	0226- 010	06/14/2007	0001	0.1	U	J	#	0.1	-
	mg/L	0227- 010	05/08/2007	0001	0.1	U		#	0.1	-
	mg/L	0228- 010	05/08/2007	0001	0.1	U		#	0.1	-
	mg/L	0228- 010	06/14/2007	0001	0.1	U	J	#	0.1	-
	mg/L	0232- 010	05/08/2007	0001	0.1	U		#	0.1	-

# SURFACE WATER QUALITY DATA BY PARAMETER (USEE800) FOR SITE MOA01, Moab Site REPORT DATE: 7/30/2008 9:42 am

PARAMETER	UNITS	LOCATIO ID	N SAMPL DATE	E: ID	RESULT		ALIFIER DATA		ETECTION LIMIT	UN- CERTAINT
Ammonia Total as N	mg/L	0233- 010	05/08/2007	0001	0.1	U		#	0.1	-
	mg/L	0234- 010	05/08/2007	0001	0.1	U		#	0.1	-
	mg/L	0236	01/09/2007	0001	0.1	U		#	0.1	-
	mg/L	0236	04/02/2007	0001	0.1	U		#	0.1	-
	mg/L	0236	05/10/2007	0001	0.1	U		#	0.1	-
	mg/L	0236	05/10/2007	0002	0.1	U		#	0.1	-
	mg/L	0236	06/12/2007	0001	4.78	U		#	0.1	-
	mg/L	0239	01/09/2007	0001	0.12			#	0.1	-
	mg/L	0239	02/06/2007	0001	0.433			#	0.0055	-
	mg/L	0239	03/13/2007	0001	0.99			#	0.1	-
	mg/L	0239	04/02/2007	0001	0.1	U		#	0.1	-
	mg/L	0239	04/30/2007	0001	0.043	J	U	#	0.03	-
	mg/L	0239	06/12/2007	0001	0.1	U		#	0.1	-
	mg/L	0239	08/21/2007	0001	0.18			#	0.1	-
	mg/L	0239	09/18/2007	0001	0.26			#	0.1	-
	mg/L	0239	10/24/2007	0001	0.1	U	J	#	0.1	-
	mg/L	0239	11/19/2007	0001	0.11			#	0.1	-
	mg/L	0240	04/02/2007	0001	0.1	U		#	0.1	-
	mg/L	0240	05/02/2007	0001	0.03	U		#	0.03	-
	mg/L	0240	06/12/2007	0001	0.1	U		#	0.1	-
	mg/L	0240	07/11/2007	0001	0.14			#	0.1	-
	mg/L	0240	09/24/2007	0001	0.1	U		#	0.1	-
	mg/L	0243	01/11/2007	0001	0.1	U		#	0.1	-
	mg/L	0243	02/07/2007	0001	0.992			#	0.0219	-
	mg/L	0243	03/13/2007	0001	0.21			#	0.1	-
	mg/L	0243	04/02/2007	0001	0.1	U		#	0.1	-
	mg/L	0243	05/01/2007	0001	1.07		U	#	0.03	-
	mg/L	0243	06/11/2007	0001	0.1	U		#	0.1	-
	mg/L	0243	07/10/2007	0001	0.4			#	0.1	-
	mg/L	0243	08/23/2007	0001	0.6		J	#	0.1	-
	mg/L	0243	09/25/2007	0001	0.1	U	J	#	0.1	-
	mg/L	0243	10/25/2007	0001	0.1	U	J	#	0.1	-
	mg/L	0243	10/25/2007	0002	0.1	U	J	#	0.1	-
	mg/L	0243	11/13/2007	0001	0.11			#	0.1	-
	mg/L	0245	01/08/2007	0001	2.8			#	0.1	-
	mg/L	0245	02/05/2007	0001	0.389			#	0.0055	-
	mg/L	0245	03/14/2007	0001	0.18			#	0.1	-

# SURFACE WATER QUALITY DATA BY PARAMETER (USEE800) FOR SITE MOA01, Moab Site REPORT DATE: 7/30/2008 9:42 am

PARAMETER	UNITS	LOCATIO ID	N SAMPL DATE	E: ID	RESULT		ALIFIEF DATA		ETECTION LIMIT	UN- CERTAINT
Ammonia Total as N	mg/L	0245	04/03/2007	0001	0.11			#	0.1	-
	mg/L	0245	05/01/2007	0001	0.03	U		#	0.03	-
	mg/L	0245	07/12/2007	0001	0.19			#	0.1	-
	mg/L	0245	08/22/2007	0001	0.19			#	0.1	-
	mg/L	0245	10/24/2007	0001	0.1	U	J	#	0.1	-
	mg/L	0245	11/20/2007	0001	0.27			#	0.1	-
	mg/L	0250	05/17/2007	0001	0.1	U			0.1	-
	mg/L	0250	05/22/2007	0001	0.1	U			0.1	-
	mg/L	0250	05/23/2007	0001	0.1	U			0.1	-
	mg/L	0250	05/23/2007	0002	0.1	U			0.1	-
	mg/L	0253	05/17/2007	0001	0.1	U			0.1	-
	mg/L	0253	05/22/2007	0001	0.1	U			0.1	-
	mg/L	0253	05/23/2007	0001	0.1	U			0.1	-
	mg/L	0253	05/23/2007	0002	0.1	U			0.1	-
	mg/L	0258	05/02/2007	0001	0.035	J	U	#	0.03	-
	mg/L	0258	05/02/2007	0002	0.461			#	0.03	-
	mg/L	0259	01/10/2007	0001	0.25			#	0.1	-
	mg/L	0259	02/06/2007	0001	0.820			#	0.0055	-
	mg/L	0259	03/13/2007	0001	0.57			#	0.1	-
	mg/L	0259	04/02/2007	0001	0.1	U		#	0.1	-
	mg/L	0259	05/01/2007	0001	0.067	J	U	#	0.03	-
	mg/L	0259	06/11/2007	0001	0.1	U		#	0.1	-
	mg/L	0259	07/12/2007	0001	0.32			#	0.1	-
	mg/L	0259	08/29/2007	0001	0.1	UN	J	#	0.1	-
	mg/L	0259	09/18/2007	0001	0.1	U	J	#	0.1	-
	mg/L	0259	10/24/2007	0001	0.1	U	J	#	0.1	-
	mg/L	0259	11/14/2007	0001	0.1	U	J	#	0.1	-
	mg/L	0259	11/14/2007	0002	0.1	U	J	#	0.1	-
	mg/L	0274	01/08/2007	0001	0.43			#	0.1	-
	mg/L	0274	02/05/2007	0001	3.650			#	0.11	-
	mg/L	0274	03/14/2007	0001	1.2			#	0.1	-
	mg/L	0274	04/03/2007	0001	0.1	U		#	0.1	-
	mg/L	0274	05/01/2007	0001	0.074	J	U	#	0.03	-
	mg/L	0274	06/19/2007	0001	0.1	U		#	0.1	-
	mg/L	0274	07/11/2007	0001	0.19			#	0.1	-
	mg/L	0274	09/04/2007	0001	0.11			#	0.1	-
	mg/L	0274	09/05/2007	0001	0.2			#	0.1	-
	mg/L	0274	09/12/2007	0001	0.12			#	0.1	-
	mg/L	0274	10/23/2007	0001	0.1	U		#	0.1	-

REPORT DATE: 7/30/2008 9:42 am

PARAMETER	UNITS	LOCATION ID	N SAMPL DATE	E: ID	RESULT	QL LAB	JALIFIEF DATA		DETECTION LIMIT	UN- CERTAINTY
Ammonia Total as N	mg/L	0274	11/27/2007	0001	0.77		J	#	0.1	-
	mg/L	0275	02/14/2007	0001	24			#	0.5	-
	mg/L	0275	05/08/2007	0001	2.7			#	0.1	-
	mg/L	0275	05/08/2007	0002	2.8			#	0.1	-
	mg/L	CR1	05/07/2007	0001	0.1	U		#	0.1	-
	mg/L	CR1	06/14/2007	0001	0.1	U	J	#	0.1	-
	mg/L	CR3-010	05/08/2007	0001	0.1	U		#	0.1	-
	mg/L	CR3-010	06/14/2007	0001	0.1	U	J	#	0.1	-
	mg/L	CR5	05/07/2007	0001	0.1	U		#	0.1	-
	mg/L	CR5	05/07/2007	0002	0.1	U		#	0.1	-
	mg/L	CR5	06/14/2007	0001	0.1	U	J	#	0.1	-

RECORDS: SELECTED FROM USEE800 WHERE site\_code='MOA01' AND (data\_validation\_qualifiers IS NULL OR data\_validation\_qualifiers NOT LIKE '%N%' AND data\_validation\_qualifiers NOT LIKE '%R%' AND data\_validation\_qualifiers NOT LIKE '%X%') AND cas in('NH3+NH4-N') AND DATE\_SAMPLED between #1/1/2007# and #12/31/2007#

SAMPLE ID CODES: 000X = Filtered sample (0.45 µm). N00X = Unfiltered sample. X = replicate number.

#### LAB QUALIFIERS:

- Replicate analysis not within control limits.
- Correlation coefficient for MSA < 0.995.</li>
- Result above upper detection limit.
- A TIC is a suspected aldol-condensation product.
- B Inorganic: Result is between the IDL and CRDL. Organic & Radiochemistry: Analyte also found in method blank.
- C Pesticide result confirmed by GC-MS.
- D Analyte determined in diluted sample.
- E Inorganic: Estimate value because of interference, see case narrative. Organic: Analyte exceeded calibration range of the GC-MS.
- H Holding time expired, value suspect.
- Increased detection limit due to required dilution.
- J Estimated
- M GFAA duplicate injection precision not met.
- N Inorganic or radiochemical: Spike sample recovery not within control limits. Organic: Tentatively identified compund (TIC).
- P > 25% difference in detected pesticide or Arochlor concentrations between 2 columns.
- S Result determined by method of standard addition (MSA).
- U Analytical result below detection limit.
- W Post-digestion spike outside control limits while sample absorbance < 50% of analytical spike absorbance.
- X Laboratory defined (USEPA CLP organic) qualifier, see case narrative.
- Y Laboratory defined (USEPA CLP organic) qualifier, see case narrative.
- Z Laboratory defined (USEPA CLP organic) qualifier, see case narrative.

#### DATA QUALIFIERS:

- F Low flow sampling method used.
- J Estimated value.
- N Presumptive evidence that analyte is present. The analyte is "tentatively identified".
- R Unusable result.
- X Location is undefined.
- QA QUALIFIER: # = validated according to Quality Assurance guidelines.
- G Possible grout contamination, pH > 9.
- L Less than 3 bore volumes purged prior to sampling.
- Q Qualitative result due to sampling technique
- U Parameter analyzed for but was not detected.

Appendix B

Acronyms

## Acronyms

ACM asbestos-containing-material
ALARA as low as reasonably achievable
ASER Annual Site Environmental Report
ambient water quality criteria

BA Biological Assessment

BLM Bureau of Land Management BMPA best management practice area

BO Biological Opinion

CEQ Council on Environmental Quality
CFR Code of Federal Regulations

CY calendar year

DCG derived concentration guide
DOE U.S. Department of Energy
EIS Environmental Impact Statement

EM DOE Office of Environmental Management

EMS Environmental Management System

ESA Endangered Species Act

EPA U.S. Environmental Protection Agency

FIFRA Federal Insecticide, Fungicide, and Rodenticide Act

ISMS Integrated Safety Management System

MEI maximally exposed individual MOA Memorandum of Agreement micro curies per milliliter mg/l milligrams per liter

mg/l milligrams per lite mrem/yr millirem per year

NEPA National Environmental Policy Act

NESHAP National Emission Standards for Hazardous Air Pollutants

NPDES National Pollutant Discharge Elimination System

NRC U.S. Nuclear Regulatory Commission

PCB polychlorinated biphenyl pCi/L picocuries per liter

PEIS programmatic environmental impact statement

Po-210 polonium-210 QA quality assurance Ra-226 radium-226

RAP Remedial Action Plan

RCRA Resource Conservation and Recovery Act

ROD Record of Decision

RRM residual radioactive material

SARA Superfund Amendments and Reauthorization Act

SHPO State Historic Preservation Office SWP<sup>3</sup> Storm Water Pollution Prevention Plan TAC Technical Assistance Contractor

Th-230 thorium-230

TLD thermoluminscent dosimeter
TSCA Toxic Substances Control Act
U.A.C. Utah Administrative Code

UMTRA Uranium Mill Tailings Remedial Action
UMTRCA Uranium Mill Tailings Radiation Control Act
UPDES Utah Pollutant Discharge Elimination System

USACE U.S. Army Corps of Engineers

U.S.C. United States Code

USF&WS U.S. Fish and Wildlife Service