

David Adler

ORSSAB Meeting October 11, 2017

Vision



A Multi-Use Space Providing Jobs, Preserving History, and Protecting Greenspace

East Tennessee Technology Park

The Path to Reuse

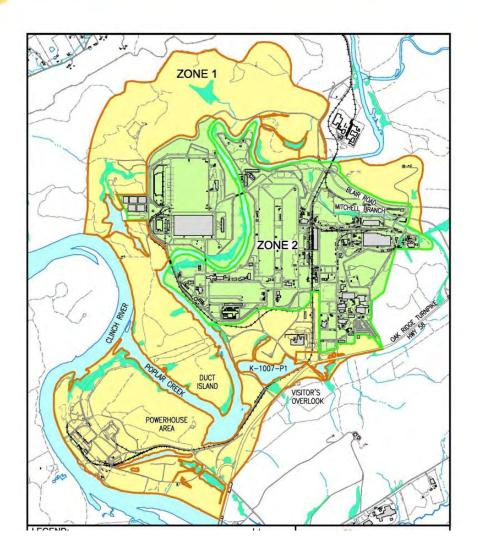


- Building demolition and waste disposal
- Soil and groundwater remedial actions
- Land and building transfers
- Infrastructure transfers
- Historic preservation
- Conservation and Recreation

Building Demolition Status

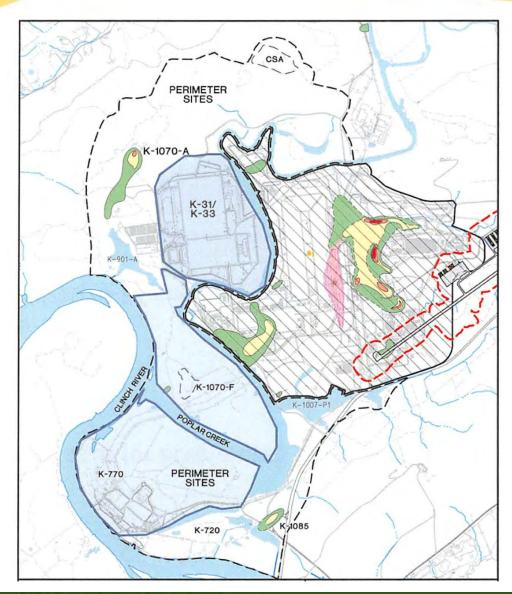


Soil Remedial Actions



- Complete open regulatory items in order to have Zone 1 Final Record of Decision (ROD) be approved
- Continue implementation of Zone 2 ROD for Soils, Buried Waste and Subsurface Structures
- Agree on scope of Perimeter Area Groundwater ROD
- Continue Treatability Study for Groundwater and other actions to support future Central Area & Surface Water ROD

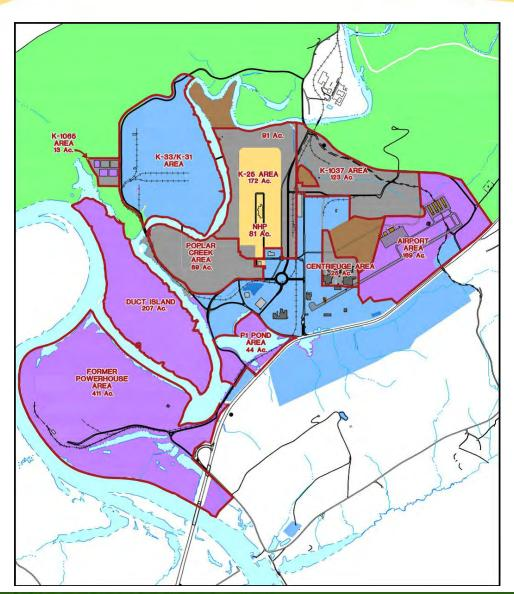
Groundwater Status



- DOE and regulators
 evaluating potential for early
 ROD for 3 large parcels,
 ~750 acres
- K-1401 treatability characterization initiated March 2017; fieldwork to be completed by December 2017

Reindustrialization Progress

Continues



- √ 577 acres transferred to date, including K-31/K-33 parcels
- Transfer of Duct Island and Former Powerhouse Area underway
- Continue to support integration of MKAA's airport planning with OREM's end-state planning for roads and infrastructure

Large parcels are now being transferred





Key infrastructure transfers continue

Fire Station



Water and Sewer Infrastructure



Electrical
Distribution
System and
Roads



History is being preserved and made accessible









Conservation and Recreation are being integrated into reuse planning







Vision



A Multi-Use Space Providing Jobs, Preserving History, and Protecting Greenspace