

Land Use Manager Application

Long-Term Stewardship Tracking and Reporting of Institutional and Engineering Controls at the Oak Ridge NPL Site

POINTS OF CONTACT
Pat Halsey (DOE) 576-4025
Steve Clemmons (DOE) 576-2938

Water Resources Restoration Program: Lynn Sims (RSI) 241-1158 Sally Brown (RSI) 241-6716



Implementing programs

- ✓ Water Resources Restoration Program (WRRP)
 - remedy effectiveness monitoring
 - verify and track controls
 - reporting (annual Remediation Effectiveness Report [RER], CERCLA Five-Year Review, RCRA post-closure annual reports)
- ✓ Other Implementing Programs:
 - ✓ Surveillance & Maintenance Programs (S&M)
 - implement controls
 - site inspections
 - maintenance
 - checksheets
 - ✓ Radiation Protection Programs (RADCON)
 - compliance with DOE orders







Land Use Manager Application

What

 Web-based tool to enable implementing programs and WRRP to implement, track, maintain, and verify controls

Why

- There are over 45 CERCLA sites at OR with engineering controls and/or institutional controls requiring over 200 inspections each year at various frequencies
- Tracking will continue to increase as actions are completed

▶ How

 Incorporates stewardship information from EM, SC, NNSA programs and multiple contractors:
















Land Use Manager Application

- Information in Land Use Manager
 - Engineered controlled sites (burial grounds, asphalt/soil covers)
 - ✓ CERCLA treatment systems
 - ✓ Groundwater monitoring wells requiring routine inspections.
 - ✓ Sites with access controls (fences, gates, signs, security patrols)
 - ✓ Site with advisory postings and dredging permits (TDEC)
 - ✓ Institutional controlled sites (deeds or license agreements)











System Features

 Efficient tracking and accountable record of regulatory requirements and compliance (Ensures nothing is missed!)

- Automatic email reminders of inspections and maintenance requests
- Configuration control, access is controlled (password protected)
- Documents and tracks deficiencies and corrective actions taken
- Easy access in field/paperless

System Benefits

Data repository – site info, types of controls, contaminant data, decision documents, deeds,

maps, as-builts, etc.

Metrics, trending

Integrated with GIS

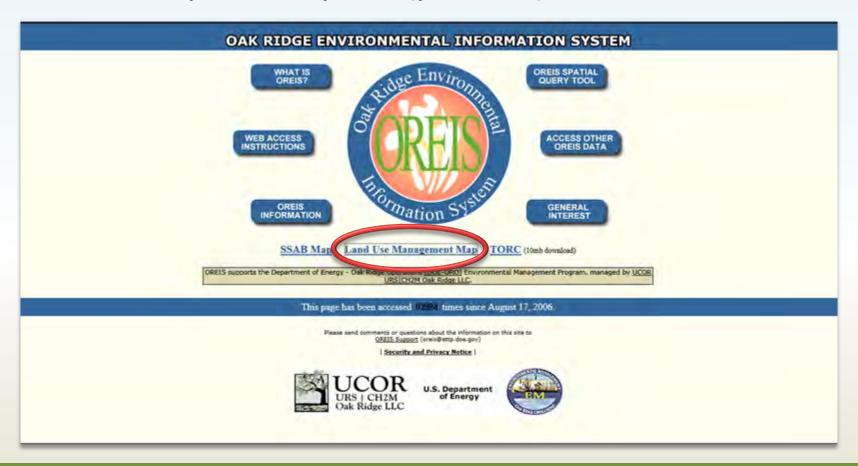
Standardized data content and reports

	Inspection Activity		
Item	Last 7	YTD<2014>	FY<2013:
Engineered	5	436	377
Institutional	4		-
Waste Management	0	113	85
Treatment System	0	69	23
Wells	0	132	118
Slab	0	0	0
Facility	0	176	0
SMR-Normal	0	66	33
SMR-Urgent	0	0	0
Events	0	6	4
Support Requests	0	149	6

in the spainting	Profession in the	
		\ \\\\\\\\\\\\\\\\\\\\\\\\\\\\\\\\\\\\
		\ \\\\\\\\\\\\\\\\\\\\\\\\\\\\\\\\\\\\
		\ \ <u>\</u> \\\\\\\\\\\\\\\\\\\\\\\\\\\\\\\\\
1	S. S	J=2/3
///		
<i>y</i>)=		
		公 上等
10 mg	Survey Sef, Co.	Selffelia, Bootlye, Seabad, USEA, USBS, G. Awageld, 1991, 1997, mobilet at a visit for
Site Map for Che	stnut Ridge Sedin	nent Disposal Basin
Sign - Other, General Sit		ï
Cap Drains Cap Drains	▲ Benchmark	25 27 2 0 75
DOOC Rep-Rap		

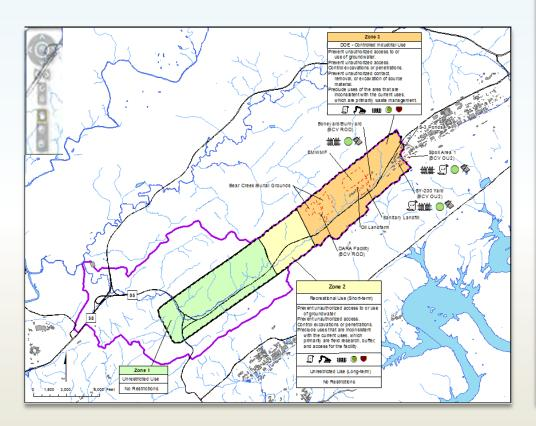


Public maps and reports (planned)



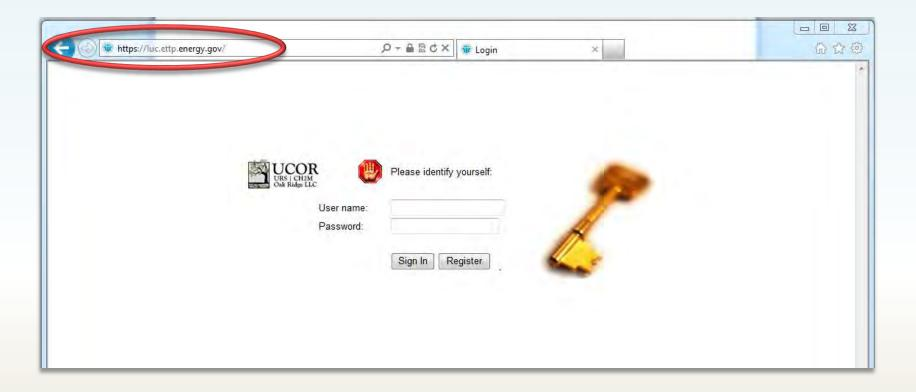


Interactive GIS maps that provide public information on controls



PLANT:	Y-12 National Security Complex
WATERSHED:	Bear Creek Valley
SITE:	Boneyard/Burnyard The Boneyard/Burnyard was one of the first areas established in Bear Creel Valley for disposal of wastes generated at the Y-12 Plant, The Boneyard/Burnyard consists of three former waste disposal sites; the Boneyard (used for nonembustible materials from 1943 to 1970), the Burnyard (used for commbustible materials in the 1960s), and the Hazardous Chemicals Disposal Area (HCDA, used for disposal of ignitable, reactive corrosive, and/or toxic wastes from 1975 to 1981), The HCDA was capped with a RCRA-type cap in 1989, but is not regulated as a closed RCRA treatment, storage, or disposal unit, Remedial actions at Boneyard/Burnyard (waste sexcayation, backfilling, and site and NT-3 channel restoration) were initiated in May 2002 and completed in July 2003.
	Signs and fencing along the boundary of Boneyard Burnyard site
CERCLA DECISION DOCUMENT:	Record of Decision for the Phase I Activities in Bear Creek Valley at the Oak Ridge T-12 Plant (DOE/OR/01-1750&D4) http://www.oro.doe.gov/PAODOEIC/Uploads/DOE-OR-01-1750&D4.pdf
REGULATORY DRIVERS:	CERCLA
INSPECTION/COMPLIANCE DETAILS:	2012 Remediation Effectiveness Report (DOE/OR/01-2544&D2) http://www.oakridge.doe.gov/PAODOE/CUpibad/A.0100064.2191.pdf
CONTAMINANTS OF CONCERN:	Uranium Mercury Volatile Organic Compounds (VOCs)
CONTROLS: • CERCLA	Signs Inspections Monitoring









UCOR URS CHUM Home GIS LUM Calendar Wiki Support Administrator



Todays Events: Tuesday, April 8, 2014

Quarterly Well Inspections (WELL INSPECTION) 04/01/2014 - 04/30/2014 Michael Quaill Request Info

In	spection Activity			Managed S	ites
Item	Last 7	YTD<2014>	FY<2013>	Item	Current
Engineered	1	275	369	Engineered	68
Institutional	0	7	+	Institutional	32
Waste Management	0	57	85	Waste Management	8
Treatment System	0	28	23	Treatment System	7
Wells	0	70	118	Well	1735
Slab	0	0	0	Slab	0
Facility	0	43	2	Facility	63
SMR-Normal	0	38	33		
SMR-Urgent	0	0	0		
Events	0	6	4		
Support Requests	4	75	6		

Metrics Inspections



Quick Start Guides

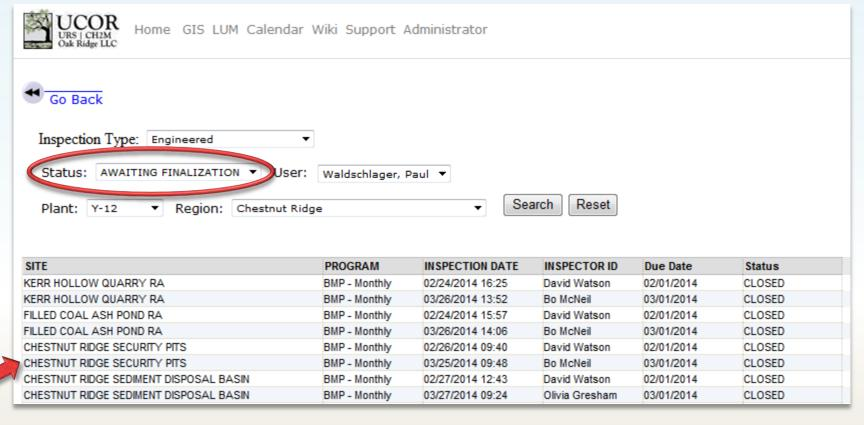


UCOR URS CH2M Oak Ridge LLC	Wiki Support Ad	ministrator			
Go Back Inspection Type: Engineered	1				
Inspection Type: Engineered Status: DUE User: Plant: Y-12 ▼ Region: Chestnut Ridge	Brown, Sally	▼ Sea	arch Reset		
SITE	PROGRAM	INSPECTION DATE			
		INST LCTION DATE	INSPECTOR ID	Due Date	Status
UNITED NUCLEAR CORPORATION DISPOSAL SITE RA	CERCLA - Twice per year		INSPECTOR ID	Due Date 04/01/2014	Status DUE
UNITED NUCLEAR CORPORATION DISPOSAL SITE RA UNITED NUCLEAR CORPORATION DISPOSAL SITE RA	CERCLA - Twice		INSPECTOR ID		
	CERCLA - Twice per year			04/01/2014	DUE
UNITED NUCLEAR CORPORATION DISPOSAL SITE RA	CERCLA - Twice per year BMP - Quarterly			04/01/2014 04/01/2014	DUE DUE
UNITED NUCLEAR CORPORATION DISPOSAL SITE RA KERR HOLLOW QUARRY RA	CERCLA - Twice per year BMP - Quarterly BMP - Monthly			04/01/2014 04/01/2014 04/01/2014	DUE DUE DUE
UNITED NUCLEAR CORPORATION DISPOSAL SITE RA KERR HOLLOW QUARRY RA KERR HOLLOW QUARRY RA	CERCLA - Twice per year BMP - Quarterly BMP - Monthly BMP - Annually			04/01/2014 04/01/2014 04/01/2014 04/01/2014	DUE DUE DUE DUE DUE
UNITED NUCLEAR CORPORATION DISPOSAL SITE RA KERR HOLLOW QUARRY RA KERR HOLLOW QUARRY RA FILLED COAL ASH POND RA	CERCLA - Twice per year BMP - Quarterly BMP - Monthly BMP - Annually BMP - Monthly			04/01/2014 04/01/2014 04/01/2014 04/01/2014 04/01/2014	DUE DUE DUE DUE DUE DUE
UNITED NUCLEAR CORPORATION DISPOSAL SITE RA KERR HOLLOW QUARRY RA KERR HOLLOW QUARRY RA FILLED COAL ASH POND RA FILLED COAL ASH POND RA	CERCLA - Twice per year BMP - Quarterly BMP - Monthly BMP - Annually BMP - Monthly CERCLA - Quarterly			04/01/2014 04/01/2014 04/01/2014 04/01/2014 04/01/2014 04/01/2014	DUE DUE DUE DUE DUE DUE DUE DUE



UCOR URS CH2M Oak Ridge LLC	IS LUM Calendar Wiki Support Administrator				
LAND USE MANAGER INS CHESTNUT RIDGE SECUR					
2014-APR-10-BMP-Monthly					
Type of Inspection:	BMP-Monthly				
Current Inspector:	Sally Brown				
This Inspection:	04/10/2014 14:51				
Report Status:	OPEN ▼				
Override Requirement:	BMP-MONTHLY ▼				
Comments::					
Submit Due Status Reset					
A: Inspection Checklist					
Inspection Item	Description	DUE_DATE	In Compliance	Existing Open SMR's	Open New SMR
CAP DRAIN(S)	No evidence of missing or damaged screens, broken piping on 18 cap drains.	04/01/2014	NOT INSPECTED	[SMR-2014-00037]	
DRAINAGE CONTROL SYSTEM	No evidence of settlement, ponding (> 25 square feet in area) or blockage or erosion of run-on or run-off drainage features		NOT INSPECTED	0	
RODENT DAMAGE	No evidence of burrowing and other damage from rodents.J	04/01/2014	NOT INSPECTED	0	
SIGNS	No evidence of missing, damaged, or deteriorated signs or incorrect contact information.	04/01/2014	NOT INSPECTED	0	
SUBSIDENCE OR SETTLEMENT	No evidence of visible subsidence or settlement of the cover over six inches deep and > 25 square feet in area.	04/01/2014	NOT INSPECTED	0	
UNAUTHORIZED MATERIALS	No evidence of unauthorized materials (e.g., debris, trash, or containers) placed within the area.	04/01/2014	NOT INSPECTED	0	
VEGETATIVE COVER	No evidence of dead spots > 25 square feet, gullies or rills around perimeter, excessive weeds, or deep-rooted vegetation.	04/01/2014	NOT INSPECTED	0	
BENCHMARKS	Five benchmarks not missing, damaged, or inaccessible.	04/01/2014	NOT INSPECTE ▼	1 0	
			COMPLIANT d		
B: Open SMR's for ENG AND INST R	REQUIREMENTS		DEFICIENT		
Inspection Iter	n Deficiency Description SMR ASS	IQNEU Siaros	NOT INSPECTED		
inspection iter	Date	.g.rou olaluo			
SMR-2014-00037	CAP DRAIN # 7 NEEDS REPLACING 03/25/201	4 NEW			







Type of Inspection: BMP-Monthly Current Inspector: Bo McNeil This Inspection: 03/25/2014 09:48 Report Status: CLOSED Override Requirement: BMP-MONTHLY Comments:: Submit Finalize Inspection	UCOR URS CH2M Oak Ridge LLC	S LUM Calendar Wiki Support Administrator				
Type of Inspection: BMP-Monthly Current Inspector: Bo McNell This Inspection: 03/25/2014 09-48 Report Status: CLOSED ▼ Override Requirement: BMP-MONTHLY ▼ Comments:: Submil Finalize inspection DUE_DATE In Compliance Existing Open Open New SMR SMRs CAP DRAIN(S) No evidence of missing or damaged screens, broken piping 03/01/2011 DEFICENT (SMR-2014-00037) Image of SMRs CAP DRAIN(S) No evidence of estellment, ponding (> 25 square feet in area) 03/01/2014 COMPLIANT [] or blockage or erosion of run-on or run-off drainage features. RODENT DAMAGE No evidence of thurrowing and derif drainage features. No evidence of burrowing and derif drainage features. SIGNS No evidence of missing, damaged, or deteriorated signs or 03/01/2014 COMPLIANT [] incorrect contact information. SUBSIDENCE OR SETTLEMENT No evidence of visible subsidence or settlement of the cover 03/01/2014 COMPLIANT [] incorrect contact information. No evidence of visible subsidence or settlement of the cover 03/01/2014 COMPLIANT [] incorrect contact information. No evidence of visible subsidence or settlement of the cover 03/01/2014 COMPLIANT [] incorrect contact information. No evidence of visible subsidence or settlement of the cover 03/01/2014 COMPLIANT [] incorrect contact information. No evidence of visible subsidence or settlement of the cover 03/01/2014 COMPLIANT [] incorrect contact information. No evidence of visible subsidence or settlement of the cover 03/01/2014 COMPLIANT [] incorrect contact information. BENCHMARKS For ENG AND NST REQUIREMENTS SMR # Inspection feet Deficiency Description SMR Assigned Status Date						
Current Inspection: 03/25/2014 09 48 Report Status: CLOSED Comments:: Submit Finalize inspection Description Description Description Description Description Description Description No evidence of missing or damaged screens, broken piping 03/01/2014 CAP DRAIN(S) No evidence of missing or damaged screens, broken piping 03/01/2014 DEFICENT [SMR-2014-00037] SMR RARNAGE CONTROL SYSTEM No evidence of settlement, ponding (> 25 square feet in area) 03/01/2014 COMPLIANT Or obbckage or erosion of run-on or run-off drainage features. No evidence of burnowing and other damage from ordents Jam 20/301/2014 COMPLIANT SIGNS No evidence of burnowing and other damage from ordents Jam 20/301/2014 COMPLIANT SUBSDENCE OR SETTLEMENT No evidence of visible subsidence or settlement of the cover 03/01/2014 COMPLIANT UNAUTHORIZED MATERIALS No evidence of orden description No evidence of orden description ordens Jam 20/01/2014 COMPLIANT UNAUTHORIZED MATERIALS No evidence of dead spots > 25 square feet in area. UNAUTHORIZED MATERIALS No evidence of dead spots > 25 square feet, guiles or rilis or orden description ordens Jam 20/01/2014 COMPLIANT Description BENCHMARKS Five benchmarks not missing, damaged, or inaccessible. Deficiency Description SMR # Inspection NST REQUIREMENTS	2014-MAR-25-BMP-Monthly					
This Inspection: 03/25/2014 09:48 Report Status: CLOSED Override Requirement: BMP-MONTHLY Comments:: Submit Finalize Inspection At Inspection Checklist Submit Finalize Inspection At Inspection Checklist Due_DATE In Compliance Existing Open Open New SMR SMRs CAP DRAIN(S) No evidence of missing or damaged screens, broken piping 03/01/201 DEFICENT ISMR-2014-00037] IsMR DRAINAGE CONTROL SYSTEM No evidence of settlement, ponding (> 25 square feet in area) 03/01/201 COMPLIANT IN Open SMRs Of the Complian or or blockage or erosion of run-on or run-off drainage features. On the Compliant Information. On the Compliant Information or run-off drainage features. On Open SMR Information Incorrect contact information. On the Compliant Information. On the Compliant Information. On the Compliant Information. On the Compliant Information. One evidence of visualize subsidence or settlement of the cover on 3/01/2014 COMPLIANT Information. One evidence of unauthorized materials (e.g., debris, trash, or 03/01/2014 COMPLIANT Information. One evidence of unauthorized materials (e.g., debris, trash, or 03/01/2014 COMPLIANT Information. One evidence of unauthorized materials (e.g., debris, trash, or 03/01/2014 COMPLIANT Information. One evidence of unauthorized materials (e.g., debris, trash, or 03/01/2014 COMPLIANT Information. One evidence of dead spots > 25 square feet in area. One of Union of the Compliant Information. One evidence of the Compliant Information. One evidence of the Open Information. Open In	Type of Inspection: B	MP-Monthly				
Override Requirement: BMP-MONTHLY ▼ Comments:: Submit Finalize Inspection A: Inspection Checklist Submit Finalize Inspection A: Inspection Rem Description Description No evidence of missing or damaged screens, broken piping 03/01/201 DEFICIENT [SMR-2014-00037]	Current Inspector: B	o McNeil				
Comments:: Submit Finalize Inspection Actinspection Actinspection Checklist	This Inspection: 0	3/25/2014 09:48				
Comments:: Submit Finalize Inspection	Report Status:	CLOSED ▼				
Submit Finalize Inspection Submit Finalize Inspection Provided Pr	Override Requirement:	BMP-MONTHLY ▼				
A: Inspection Checklist Inspection Item	Comments::					
A: Inspection Checklist Inspection Item						
Inspection Item Description	Submit Finalize Inspection					
CAP DRAIN(S) No evidence of missing or damaged screens, broken piping on 18 cap drains. DRAINAGE CONTROL SYSTEM No evidence of settlement, ponding (> 25 square feet in area) 03/01/20 4 COMPLIANT or blockage or erosion of run-on or run-off drainage features. RODENT DAMAGE No evidence of burrowing and other damage from rodents. To 03/01/2 14 COMPLIANT SIGNS No evidence of missing, damaged, or deteriorated signs or incorrect contact information. SUBSIDENCE OR SETTLEMENT No evidence of visible subsidence or settlement of the cover over six inches deep and > 25 square feet in area. UNAUTHORIZED MATERIALS No evidence of unauthorized materials (e.g., debris, trash, or 03/01/20 4 COMPLIANT UNAUTHORIZED MATERIALS No evidence of dead spots > 25 square feet, guillies or rills around perimeter, excessive weeds, or deep-rooted vegetation. BENCHMARKS Five benchmarks not missing, damaged, or inaccessible. Deficiency Description SMR Assigned Status Date	A: Inspection Checklist					
CAP DRAIN(S) No evidence of missing or damaged screens, broken piping on 18 cap drains. DRAINAGE CONTROL SYSTEM No evidence of settlement, ponding (> 25 square feet in area) 03/01/20 4 COMPLIANT or blockage or erosion of run-on or run-off drainage features. RODENT DAMAGE No evidence of burrowing and other damage from rodents. To 03/01/2 14 COMPLIANT SIGNS No evidence of missing, damaged, or deteriorated signs or incorrect contact information. SUBSIDENCE OR SETTLEMENT No evidence of visible subsidence or settlement of the cover over six inches deep and > 25 square feet in area. UNAUTHORIZED MATERIALS No evidence of unauthorized materials (e.g., debris, trash, or 03/01/20 4 COMPLIANT UNAUTHORIZED MATERIALS No evidence of dead spots > 25 square feet, guillies or rills around perimeter, excessive weeds, or deep-rooted vegetation. BENCHMARKS Five benchmarks not missing, damaged, or inaccessible. Deficiency Description SMR Assigned Status Date						
CAP DRAIN(S) No evidence of missing or damaged screens, broken piping on 18 cap drains. DRAINAGE CONTROL SYSTEM No evidence of settlement, ponding (> 25 square feet in area) 03/01/20 4 COMPLIANT or blockage or erosion of run-on or run-off drainage features. RODENT DAMAGE No evidence of burrowing and other damage from rodents.	Inspection Item	Description	DUE_DATE	In Compliance		Open New SMR
DRAINAGE CONTROL SYSTEM No evidence of settlement, ponding (> 25 square feet in area) 03/01/20 4 COMPLIANT RODENT DAMAGE No evidence of burrowing and other damage from rodents. 1 03/01/20 4 COMPLIANT SIGNS No evidence of missing, damaged, or deteriorated signs or incorrect contact information. SUBSIDENCE OR SETTLEMENT No evidence of visible subsidence or settlement of the cover over six inches deep and > 25 square feet in area. UNAUTHORIZED MATERIALS No evidence of unauthorized materials (e.g., debris, trash, or containers) placed within the area. VEGETATIVE COVER No evidence of dead spots > 25 square feet, guillies or rills around perimeter, excessive weeds, or deep-rooted vegetation. BENCHMARKS Five benchmarks not missing, damaged, or inaccessible. O3/01/2014 COMPLIANT COMPLIANT COMPLIANT COMPLIANT COMPLIANT COMPLIANT COMPLIANT COMPLIANT COMPLIANT SWR Assigned Status Date	CAP DRAIN(S)		ng 03/01/201	DEFICIENT		SMR
RODENT DAMAGE No evidence of burrowing and other damage from rodents 03/01/2014 SIGNS No evidence of missing, damaged, or deteriorated signs or 03/01/2014 COMPLIANT SUBSIDENCE OR SETTLEMENT No evidence of visible subsidence or settlement of the cover 03/01/2014 COMPLIANT UNAUTHORIZED MATERIALS No evidence of unauthorized materials (e.g., debris, trash, or 03/01/2014 VEGETATIVE COVER No evidence of dead spots > 25 square feet, guillies or rills around perimeter, excessive weeds, or deep-rooted vegetation. BENCHMARKS Five benchmarks not missing, damaged, or inaccessible. O3/01/2014 COMPLIANT	DRAINAGE CONTROL SYSTEM	No evidence of settlement, ponding (> 25 square feet in a		COMPLIANT	0	
incorrect contact information. SUBSIDENCE OR SETTLEMENT No evidence of visible subsidence or settlement of the cover of visible visible of visible subsidence or settlement of visible subsidence or settlement of the cover of visible visible of visible visible or visible of visible visible or visible of visible visible or visibl	RODENT DAMAGE			COMPLIANT	D	
over six inches deep and > 25 square feet in area. UNAUTHORIZED MATERIALS No evidence of unauthorized materials (e.g., debris, trash, or containers) placed within the area. VEGETATIVE COVER No evidence of dead spots > 25 square feet, guillies or rills around perimeter, excessive weeds, or deep-rooted vegetation. BENCHMARKS Five benchmarks not missing, damaged, or inaccessible. 03/01/2014 COMPLIANT BEOPEN SMR's for ENG AND INST REQUIREMENTS SMR # Inspection Item Deficiency Description SMR Assigned Status Date	SIGNS		r 03/01/2014	COMPLIANT	ן	
containers) placed within the area. VEGETATIVE COVER No evidence of dead spots > 25 square feet, gullies or rills around perimeter, excessive weeds, or deep-rooted vegetation. BENCHMARKS Five benchmarks not missing, damaged, or inaccessible. 03/01/2014 COMPLIANT BEOPEN SMR's for ENG AND INST REQUIREMENTS SMR # Inspection Item Deficiency Description SMR Assigned Status Date	SUBSIDENCE OR SETTLEMENT		ver 03/01/2014	COMPLIANT	JP	
around perimeter, excessive weeds, or deep-rooted vegetation. BENCHMARKS Five benchmarks not missing, damaged, or inaccessible. 03/01/2014 COMPLIANT [] B: Open SMR's for ENG AND INST REQUIREMENTS SMR # Inspection Item Deficiency Description SMR Assigned Status Date	UNAUTHORIZED MATERIALS		, or 03/01/20 4	COMPLIANT	0	
BENCHMARKS Five benchmarks not missing, damaged, or inaccessible. 03/01/2014 COMPLIANT B: Open SMR's for ENG AND INST REQUIREMENTS SMR # Inspection Item Deficiency Description SMR Assigned Status Date	VEGETATIVE COVER	around perimeter, excessive weeds, or deep-rooted	s 03/01/201	COMPLIANT	0	
SMR # Inspection Item Deficiency Description SMR Assigned Status Date	BENCHMARKS		03/01/2014	COMPLIANT	0	
Date	B: Open SMR's for ENG AND INST RE	QUIREMENTS				
	SMR # Inspection Item	· · · · · · · · · · · · · · · · · · ·	Assigned Status			
	SMR-2014-00037		/2014 NEW			



UCOR URS I CHEM Home GIS LUM Calendar Wiki Support Administrator



LAND USE MANAGER INSPECTION CHECKLIST CHESTNUT RIDGE SECURITY PITS

2014-MAR-25-BMP-Monthly

Type of Inspection: BMP-Monthly

Current Inspector: Bo McNeil

This Inspection: 03/25/2014 00:4

Report Status: FINALIZED on 04/15/2014 by Paul Waldschlager

Override Requirement:

Comments::

Close

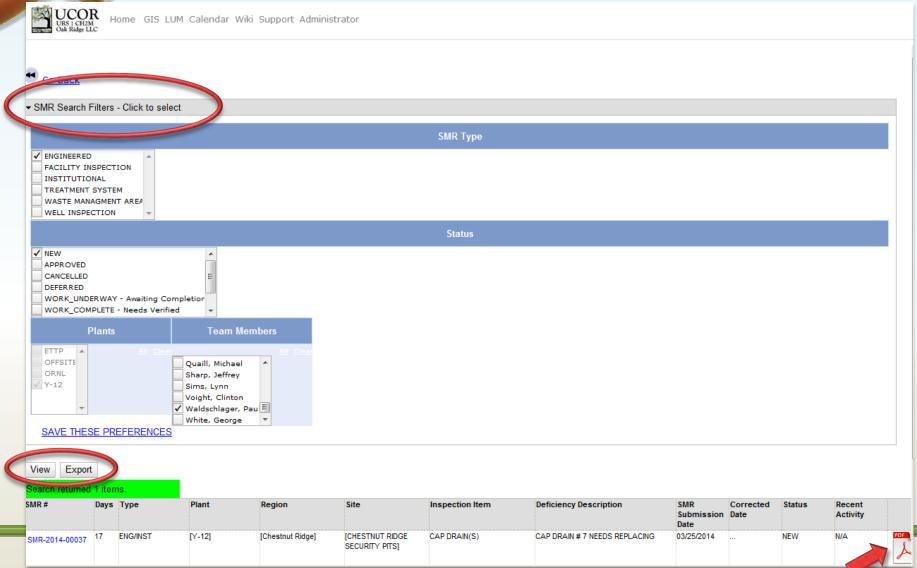
A: Inspection Checklist

Inspection Item	Description	DUE_DATE	In Compliance	Existing Open SMR's	Open New SMR
CAP DRAIN(S)	No evidence of missing or damaged screens, broken piping on 18 cap drains.	03/01/2014	DEFICIENT	[SMR-2014-00037]	
DRAINAGE CONTROL SYSTEM	No evidence of settlement, ponding (> 25 square feet in area) or blockage or erosion of run-on or run-off drainage features.		COMPLIANT	0	
RODENT DAMAGE	No evidence of burrowing and other damage from rodents. 🗷	03/01/2014	COMPLIANT	0	
SIGNS	No evidence of missing, damaged, or deteriorated signs or incorrect contact information.	03/01/2014	COMPLIANT	0	
SUBSIDENCE OR SETTLEMENT	No evidence of visible subsidence or settlement of the cover over six inches deep and > 25 square feet in area.	03/01/2014	COMPLIANT	0	
UNAUTHORIZED MATERIALS	No evidence of unauthorized materials (e.g., debris, trash, or containers) placed within the area.	03/01/2014	COMPLIANT	0	
VEGETATIVE COVER	No evidence of dead spots > 25 square feet, gullies or rills around perimeter, excessive weeds, or deep-rooted vegetation.	03/01/2014	COMPLIANT	0	
BENCHMARKS	Five benchmarks not missing, damaged, or inaccessible.	03/01/2014	COMPLIANT	П	

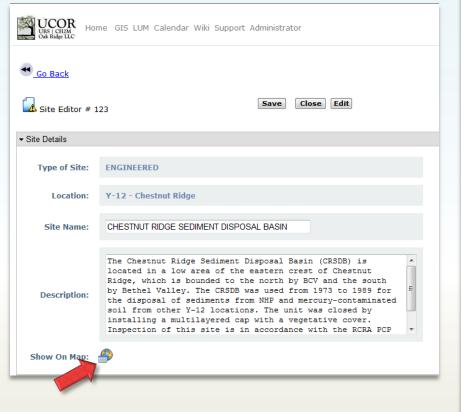
B: Open SMR's for ENG AND INST REQUIREMENTS

SMR#	Inspection Item	Deficiency Description	SMR Assigned	Status
			Date	
SMR-2014-00037		CAP DRAIN # 7 NEEDS REPLACING	03/25/2014	WORK_UNDER
				- Awaiting
				Completion





LUM Mapping and **GIS**







Land Use Manager streamlines LTS while providing documented approach

