Foundational Courses Renewable Energy Technologies GEOTHERMAL

Presented by the National Renewable Energy Laboratory





Course Outline

What we will cover...

- About the DOE Office of Indian Energy Education Initiative
- Course Introduction
- Resource Map & Project Scales
- Technology Overview(s):
 - Siting
 - Costs
- Successful Project Example(s)
- Policies Relevant to Project Development
- Additional Information & Resources





Introduction

The U.S. Department of Energy (DOE) Office of Indian Energy Policy & Programs is responsible for assisting Tribes with energy planning and development, infrastructure, energy costs, and electrification of Indian lands and homes.

As part of this commitment and on behalf of DOE, the Office of Indian Energy is leading *education* and *capacity building* efforts in Indian Country.



Training Program Objective & Approach

Foundational courses were created to give tribal leaders and professionals background information in renewable energy development that:

- Present foundational information on strategic energy planning, grid basics, and renewable energy technologies;
- Break down the components of the project development process on the commercial and community scale; and
- Explain how the various financing structures can be practical for projects on tribal lands.

NREL's Presenter on Geothermal Energy is

Kermit Witherbee

Kermit.Witherbee@nrel.gov

Kermit Witherbee is with the National Renewable Energy Laboratory (NREL) working as a Geothermal Energy Geologist and Analyst in the Geothermal Technologies Program. He is involved in a variety of projects, including: geothermal resource assessment, geothermal regulatory road mapping, policy analysis, and development of Web-based geothermal data and analysis applications. Prior to joining NREL, he served as the Bureau of Land Management's National Geothermal Program Manager where he was engaged in national level policy development, strategic planning, and budget. He has a Bachelor's and Master's degree in Geology from the State University of New York at Oneonta and is a registered Professional Geologist.



Course Outline

What we will cover...

- About the DOE Office of Indian Energy Education Initiative
- Course Introduction
- Resource Map & Project Scales
- Technology Overview(s):
 - Siting
 - Costs
- Successful Project Example(s)
- Policies Relevant to Project Development
- Additional Information & Resources



Key Knowledge Takeaways

- Geothermal Geology and Resources
- Geothermal Technology
- Environmental Impacts
- Successful Examples
- Geothermal Policies, Leasing, and Development



Greenhouse Heated by Geothermal, NREL/PIX 13981



Geothermal Binary Power Plant in Empire, Nevada, NREL/PIX 13093





Commercial or Community Scale?

COMMERCIAL SCALE PROJECT


COMMUNITY SCALE PROJECT

Influences Technology Choice



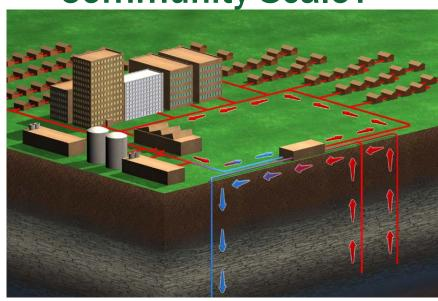


Commercial



Community Scale?

or



Electricity Generation

- Distributed Power
- Central Station Power

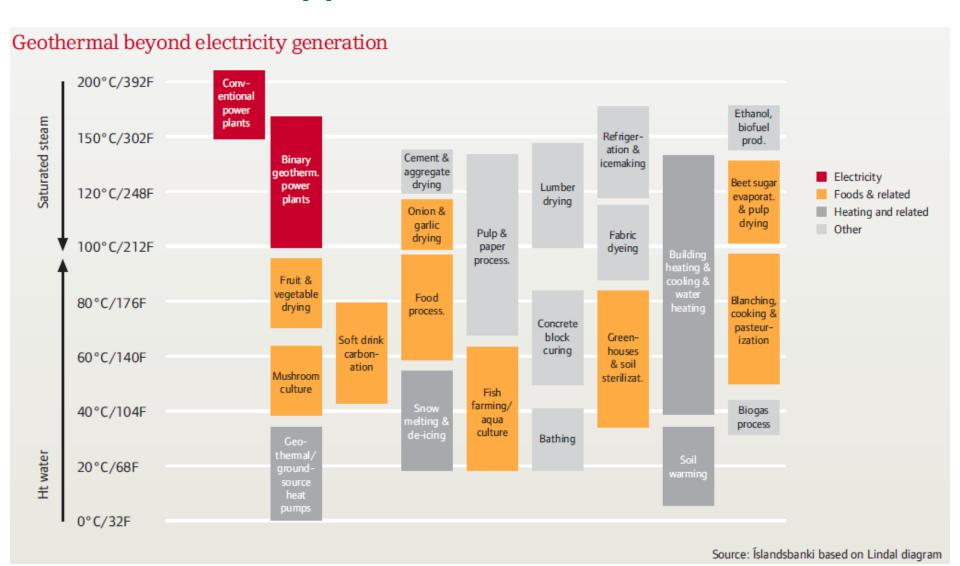
Direct Use

- District Heating
- Process Heat
- Agriculture
- Aquaculture





Geothermal Applications



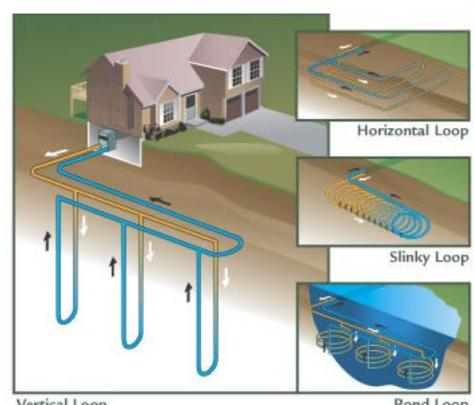
Source: Islandsbanki, 2011, U.S. Geothermal Industry Overview Islandsbanki Geothermal Research





Residential Scale Geothermal Heat Pumps

- Highly efficient method of providing heating and cooling
- Uses ground temperature as a renewable resource for pumping heat in winter and rejecting heat in summer
- Cost effective
- Economic and environmental benefits



Pond Loop

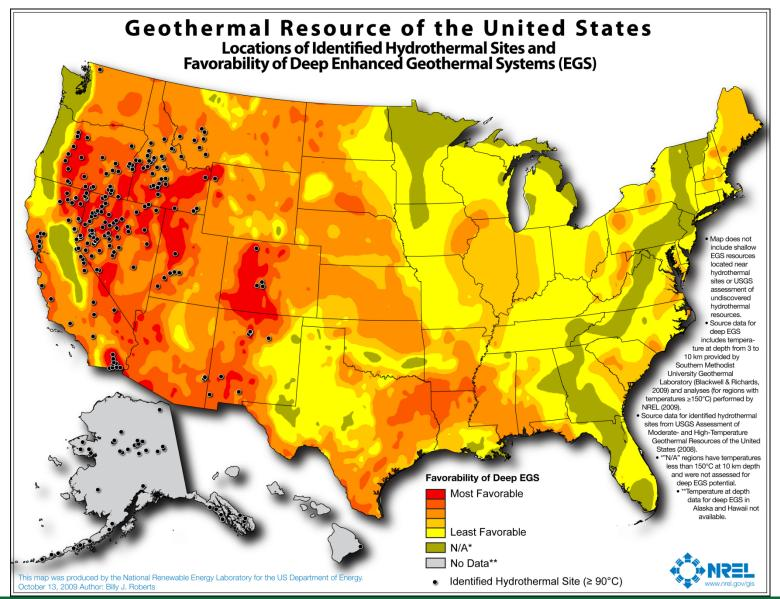


Resources & Maps

- NREL Geographic Information System (GIS) Maps: <u>http://www.nrel.gov/gis/maps.html</u>
- NREL Geothermal: http://www.nrel.gov/gis/geothermal.html
- DOE Geothermal Technologies Program: <u>http://www1.eere.energy.gov/geothermal/faqs.html</u>
- Western Area Power Administration:
 http://www.wapa.gov/es/pubs/fctsheet/GHP.pdf



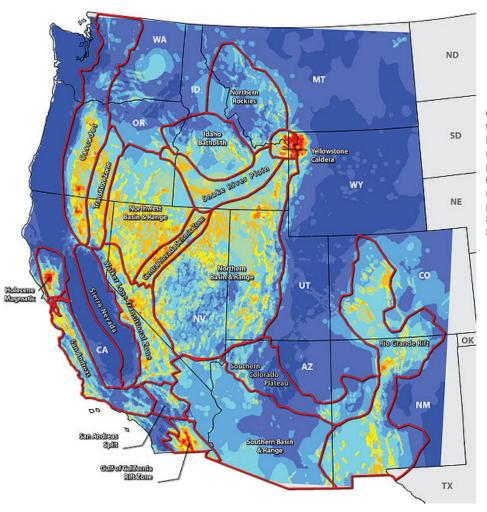
Geothermal Resource








Geothermal Resources



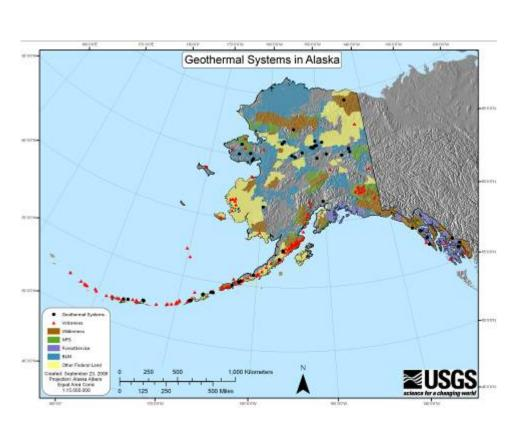
Geothermal Exploration Districts and Favorability

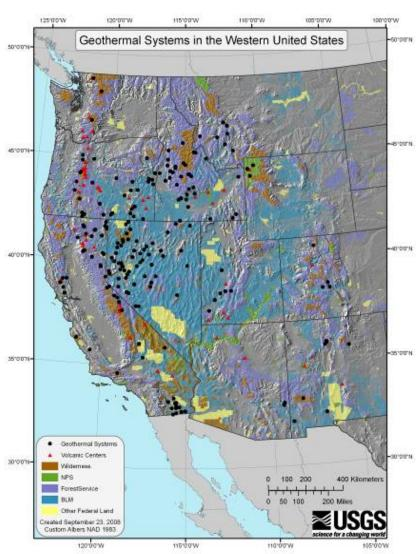
Geothermal favorability is a surface showing relative favorability for the presence of geothermal systems in the western United States. It is an average of 12 models that correlates different geological and geophysical factors to the known presence of moderate (90 - 150° C) to high (> 150° C) temperature geothermal systems. Exploration regions were derived from physiographic regions of the conterminous United States. Data sources: United States Geological Survey.





Geothermal Systems and Federal Lands







Geothermal Resources

State	Existing Systems	Identified Mean Megawatt Electrical (MWe)	Undiscovered Mean (MWe)	Engineered Geo Systems Mean (MWe)
Alaska	53	677	1,788	NA
Arizona	2	26	1,043	54,700
California	45	5,404	11,340	48,100
Colorado	4	30	1,105	52,600
Hawaii	1	181	2,435	NA
Idaho	36	333	1,872	67,900
Montana	7	59	771	16,900
Nevada	56	1,391	4,364	102,800
New Mexico	7	170	1,498	55,700
Oregon	29	540	1,893	62,400
Utah	6	184	1,464	47,200
Washington	1	23	300	6,500
Wyoming	1	39	174	3,000
Total	248	9,057	30,033	517,800

Source: U.S. Geological Survey (USGS) Fact Sheet 2008-3062





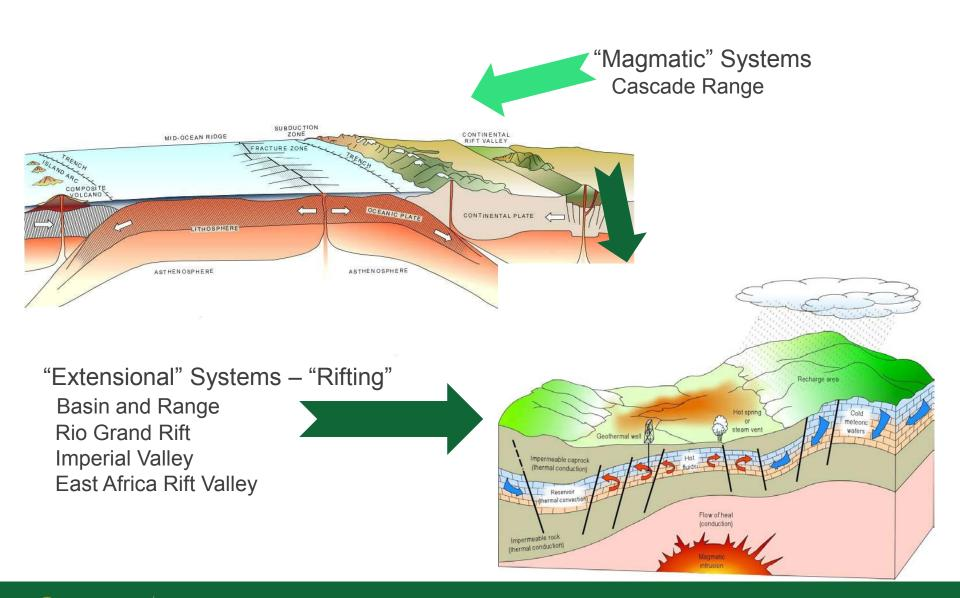
Course Outline

What we will cover...

- About the DOE Office of Indian Energy Education Initiative
- Course Introduction
- Resource Map & Project Scales
- Technology Overview(s):
 - Siting
 - Costs
- Successful Project Example(s)
- Policies Relevant to Project Development
- Additional Information & Resources



Plate Tectonic Processes Schematic Cross-Section





Geothermal Environments

- Hydrothermal Systems
 - High Temperature (>150°C, > 302°F)
 - Liquid- and Vapor-Dominated
 - Moderate Temperature (90° to 150°C, 194° to 302°F)
 - Liquid-Dominated
 - Low Temperature (<90°C, <194°F)
 - Liquid-Dominated
- Hot Dry Rock
 - Enhanced (Engineered) Geothermal System
- Cogeneration
 - Oil and Gas
 - Geopressure





Dry Steam Power Plant (>455°F)



Dry steam plants use steam as the primary geothermal fluid. The steam is produced from the reservoir, which directly turns the turbine, that drives the generator to produce electricity. This geothermal technology is the oldest and dates to 1904, with the first documented generation of electricity in Lardello, Italy.

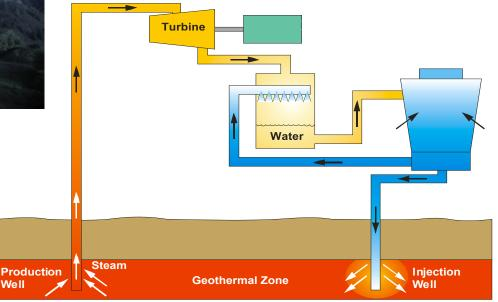
The Geysers Geothermal Area

World's largest dry-steam geothermal field, 22 power plants, total capacity of 750 MWe

Well Depth: 650-3350 meters (M) (2130-

8200 feet [ft])

Temperature: 240°- 250°C (460°-480°F)



Dry Steam Power Plant



Flash Power Plant (300°-700°F)

Net Capacity: 23 Megawatt



NREL/PIX 13984

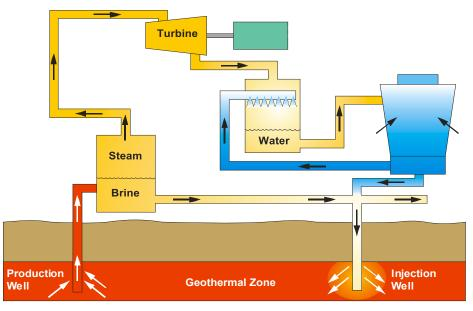
•Blundell Power Plant flash plant with binary bottom cycling unit

•Well Depth: 260-2,230 M (850-7300 ft)

•Temperature: 138°-267°C (280°-512°F)

Geothermally heated water under pressure is separated in a surface vessel (called a steam separator) into steam and hot water. The steam is delivered to the turbine, and the turbine powers a generator. The liquid is injected back into the reservoir. A dual flash cycle separates the steam at two different pressures and produces 20%-30% more power than a single flash cycle at the same fluid flow.

Flash Steam Power Plant





Binary Power Plant (250°-360°F)



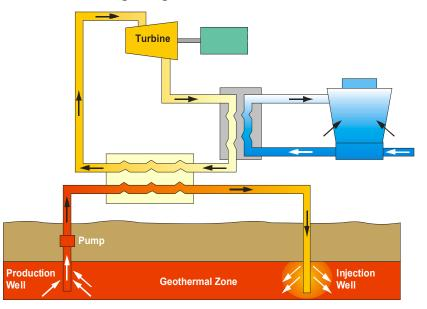
NREL/PIX 10991

Mammoth-Pacific Power Plants: two hydrothermal binary power plants generate enough power for approximately 40 MWe

Well depth: 150-750 M (490-2460 ft) Temperature: 150°-175°C (300°-350°F) Binary geothermal power plants use two closed loop systems:

- 1. The geothermal fluid is pumped from the reservoir circulated through a heat exchanger and re-injected into the reservoir.
- 2. A working fluid or refrigerant (i.e., isobutene or other organic fluid) is heated in the heat exchanger, which transfers the heat energy from the geothermal water to the working fluid. The secondary fluid expands into gaseous vapor. The force of the expanding vapor, like steam, turns the turbines that power the generators.

Binary Cycle Power Plant





Example Using Low-Temperature Geothermal

Chena Hot Springs Resort in Alaska



- Commissioned in 2006
- •Off grid sustainable geothermal power and heat for multiple applications
- •Commercial Power Production: Lowest in the world at 165° F



Photos courtesy of Chena Hot Spring Resort





Engineered Geothermal Systems (EGS)

The Energy Under Our Feet

EGS projects produce electricity using heat extracted with engineered fluid-flow paths in hot rocks. These pathways are developed by stimulating them with cold water injected into a well at high pressure

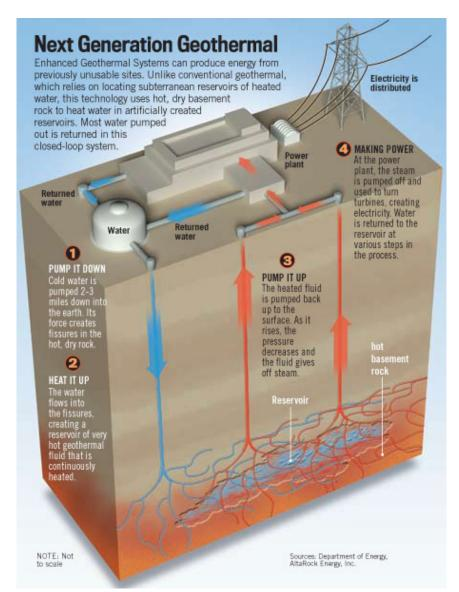



Illustration from U.S. Department of Energy; Alta Rock Energy, Inc.



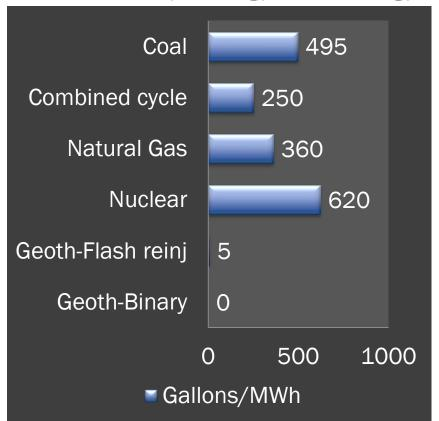


Foot Print and Water Consumption

Land Use by Energy Technology



Water Use by Energy Technology



Source: Geothermal Energy Association, 2009





Power Plant Comparison: Air Emissions

Plant Name	Year	Total MWh produced during specified year	Primary Fuel	NOx Emissions Rate (lbs/MWh)	SO ₂ Emissions Rate (lbs/MWh)	CO ₂ Emissions Rate (lbs/MWh)
Cherokee Station*	1997	4,362,809	Coal	6.64	7.23	2,077
Cherokee Station	2003	5,041,966	Coal	4.02	2.33	2,154
Sonoma County at The Geysers**	2003	5,076,925	Steam Geo.	.00104	.000215	88.8
Mammoth Pacific***	2004	210,000	Binary Geo.	0	0	0

^{*}Cherokee is a coal-fired, steam-electric generating station; data on Cherokee plant (Colorado) provided by Xcel Energy.

Source: Geothermal Energy Association



^{**}Values represent averages for 11 Sonoma County power plants at The Geysers. Data provided by Calpine Corporation as submitted to the Northern Sonoma County Air Pollution Control District for 2003 emissions inventory.

^{***}Data provided by Bob Sullivan, plant manager at Mammoth Pacific, LP

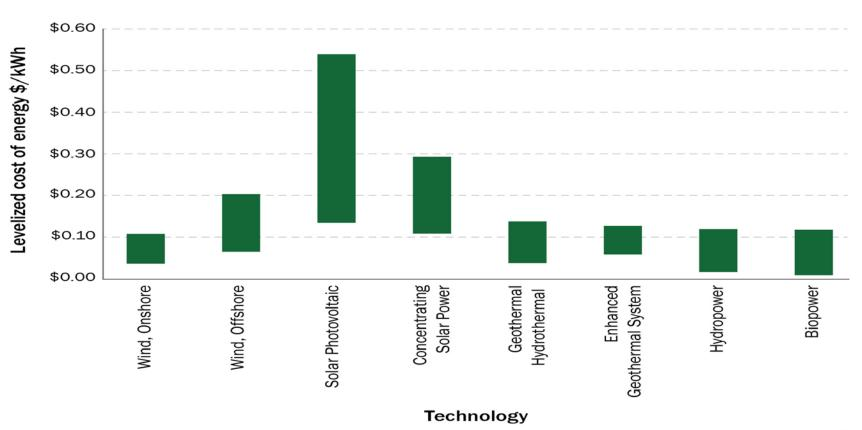
⁺ Represents average yearly output rather than specific output for 2004.



Cost Comparison of Renewable Energy

Lifetime or Levelized Costs of Renewables

Capital Costs of Renewables



September 2012





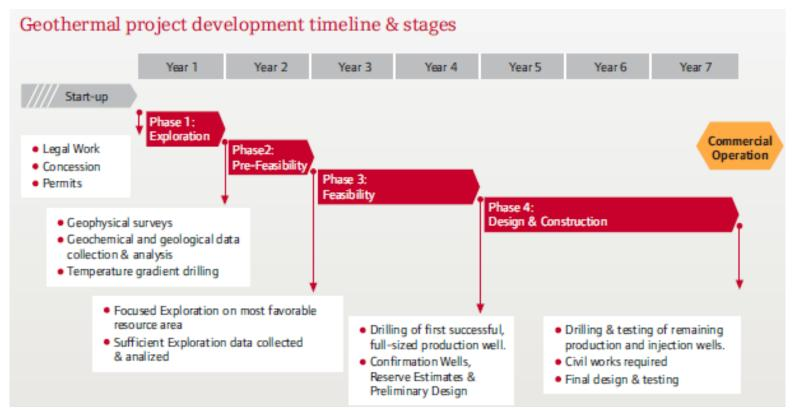
Geothermal Cost Effective? Yes!

	Electrical Generation	Geo Exchange Systems (Geothermal Heat Pumps)			
		Residential	Commercial	Schools	
Cost/Megawatt	\$2,000,000 \$3,000,000				
Building Size		3,000 square feet (ft²)	7,200 (ft ²)	55,000- 112,000 (ft ²)	
Install Cost		\$15,000 - \$20,000	\$408,000	\$240,000 - \$1,090,000	
Annual Savings		\$600-\$1,500	\$ 2,098,000	\$20,000- \$42,000	
Cost/Ton			\$1,500	\$1,500	





Geothermal Project Development and Timeline



		Drilling &		
(US\$ in millions)	Exploration	Design	Construction	Total
Well field preparation and Exploration	10.0			10.0
Drilling cost		81.0		81.0
Transmission - connection to grid			5.0	5.0
Power Plant and gathering systems			\$70.0	\$70.0
Total Cost Per Phase	10.0	81.0	75.0	166.0
% of Total Cost	6.0%	48.8%	45.2%	100.0%





Total Projects in Development

Table 2: Total Projects in Development Totals by State

State	Total Projects	PCA (MW)	Resource (MW)	Overall Total (MW)
Alaska	6	25.4	85	90
Arizona	1	2	0	2
California	31	1065.6-1110.6	1636.7-1765.7	1859.7-2008.7
Colorado	2	20-25	0	20-25
Hawaii	3	0	0	0
Idaho	11	33.2	589-664	589-664
Louisiana	1	0.05	0	0.05
Nevada	59	631.5-641.5	1915-2125	2030.15-2250.15
New Mexico	2	15	100	115
North Dakota	1	0.25	0	0.25
Oregon	16	107.5-109.5	285-330	319.5-364.5
Texas	1	0	0.8	0.8
Utah	11	60	170-195	190-215
Washington	1	0	100	100
Wyoming	1	0.28	0	0.28
Totals*	147	1961-2023	4882-5366	5317-5836

Source: GEA

^{*}PCA, Resource, and Overall totals have been rounded to the nearest megawatt. Also, PCA and Resource totals do not add up to Overall totals because they have been adjusted to avoid double counting. In cases where respondents gave both a PCA value and resource value, it was assumed that the PCA was already included in the stated resource total. In projects where PCA values but no Resource values were given the PCA value (being the planned capacity of the geothermal power plant) was used as the Resource value and added to the latter to get the Overall Total. As a result, the overall total is less than the sum of PCA and resource values.

Course Outline

What we will cover...

- About the DOE Office of Indian Energy Education Initiative
- Course Introduction
- Resource Map & Project Scales
- Technology Overview(s):
 - Siting
 - Costs
- Successful Project Example(s)
- Policies Relevant to Project Development
- Additional Information & Resources



Policy Drivers, Incentives, and Programs

DOE Geothermal Technologies Program

- Instrumental in the implementation of many incentives and subsidies that offset the risk and high upfront capital cost
- Database of State Incentives for Renewable Energy (DSIRE) website: http://www.dsireusa.org/

Production Tax Credit

Eligible power plants that are placed in service by 12/31/2013

Energy Policy Act of 2005

- Geothermal Leasing (Programmatic Geothermal Environmental Statement [PGEIS]- Lease Sales)
- Geothermal Revenue Sharing with Counties
- Section 1705 Loan Guarantees in Lieu of Production Tax Credit (PTC) (\$175.6 million)

American Recovery and Reinvestment Act

DOE Cost-Share Geothermal Investment (total \$666.4 million)

Renewable Energy Portfolio Standards



Geothermal Development Process

- Lease acquisition
 - Leasing: 25 Code of Federal Regulations (CFR) 211 leasing of tribal lands for mineral development
 - Indian Mineral Development Act (IMDA): 25 CFR 225 —
 Oil and gas, geothermal, and solid minerals agreements
- Exploration activities
- Drilling production and injection wells
- Utilization
 - Power plants
 - Direct use facilities
- Abandonment of wells and facilities
- Reclamation of surface



Geothermal Development Process











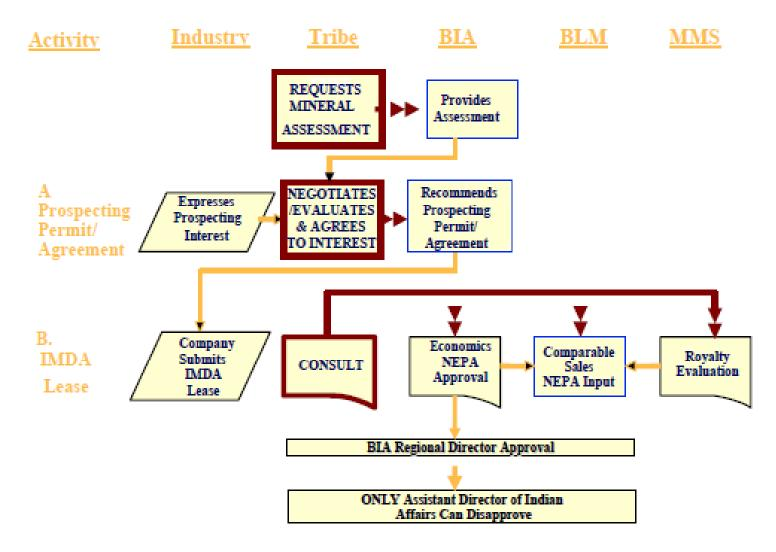


Sources (clockwise): NREL/PIX 13083, 17038, 13995, 17555, 16814, 13093





IMDA Process



Source: California Geothermal Energy Collaborative, 2006 California Tribal Workshop





What we covered...

•	About the DOE Office of Indian Energy Education Initiative	$\sqrt{}$
•	Course Introduction (Takeaways)	$\sqrt{}$
•	Resource Map & Project Scales	$\sqrt{}$
•	Technology Overview(s):	$\sqrt{}$
	- Siting	$\sqrt{}$
	- Costs	$\sqrt{}$
•	Successful Project Example(s)	$\sqrt{}$
	Policies Relevant to Project Development	$\sqrt{}$
•	Additional Information & Resources	



Useful Resources

RESOURCE

- NREL geographic information system (GIS) maps: <u>http://www.nrel.gov/gis/maps.html</u>
- NREL geothermal: http://www.nrel.gov/gis/geothermal.html

TECHNOLOGY

DOE Geothermal Technologies Program: http://www1.eere.energy.gov/geothermal/faqs.html

POLICY

- Western Area Power Administration: http://www.wapa.gov/es/pubs/fctsheet/GHP.pdf
- IMDA: 25 CFR 225 and Leasing: 25 CFR 211



Thank You & Contact Information

For Technical Assistance:

IndianEnergy@hq.doe.gov.

DOE Office of Indian Energy Website:

www.energy.gov/indianenergy


NREL Technology Websites:

www.nrel.gov/learning/re_basics.html

Kermit Witherbee

Geothermal Energy Geologist/Analyst

kermit.witherbee@nrel.gov



INFORMATION ON THE CURRICULUM PROGRAM & OFFERINGS



Curriculum Structure & Offerings

Foundational Courses

 Overview of foundational information on renewable energy technologies, strategic energy planning, and grid basics

Leadership & Professional Courses

 Covers the components of the project development process and existing project financing structures

Foundational Courses

Energy Basics

Assessing Energy Needs and Resources

Electricity Grid Basics

Strategic Energy Planning

Renewable Energy Technology Options

Biomass

Direct Use

Geothermal

Hydroelectric

Solar

Wind

All courses are presented as 40-minute Webinars online at www.energy.gov/indianenergy

