

U.S. Department of Energy Categorical Exclusion Determination Form

Submit by E-mail

Proposed Action Title: Herbicide Application at 2 Substations: Kayenta and Long House Valley located on the Navajo Nation during Fiscal Year 2014

Program or Field Office: Western Area Power Administration/ Desert Southwest Region

Location(s) (City/County/State): Navajo County, AZ

Proposed Action Description:

Western plans apply pre-emergent, post-emergent, UV !nhibitor herbicides, which will include spray marking dyes, at 2 substations: Kayenta and Long House Valley (see attached list for locational information). This work is needed to maintain the reliability and safety of the bulk electric system. For example, live or dead vegetation sticking up through a grounded work platform adjacent to energized equipment may circumvent the grounding protection resulting in an injury to a worker standing on the platform.

Western will apply herbicides either using either hand tools or vehicular-mounted equipment within the substation and extending 5 feet outside the perimeter fence where possible. Applications are expected to occur intermittently and may be repeated based on regrowth. Vegetation may be cut or pulled to achieve a bare earth standard. Pulled vegetation will be removed off-site and disposed of properly. Western plans to hire a licensed contractor to conduct the work under a performance-based work statement. Western plans to conduct this maintenance action between 8/1/2013 and 9/30/2014.

Special Conditions:

See attached continuation sheet for special conditions.

Categorical Exclusion(s) Applied:

B1.3 - Routine maintenance

For the complete DOE National Environmental Policy Act regulations regarding categorical exclusions, including the full text of each categorical exclusion, see Subpart D of 10 CFR Part 1021.

Regulatory Requirements in 10 CFR 1021.410(b): (See full text in regulation)

The proposal fits within a class of actions that is listed in Appendix A or B to 10 CFR Part 1021, Subpart D.

To fit within the classes of actions listed in 10 CFR Part 1021, Subpart D, Appendix B, a proposal must be one that would not: (1) threaten a violation of applicable statutory, regulatory, or permit requirements for environment, safety, and health, or similar requirements of DOE or Executive Orders; (2) require siting and construction or major expansion of waste storage, disposal, recovery, or treatment facilities (including incinerators), but the proposal may include categorically excluded waste storage, disposal, recovery, or treatment actions or facilities; (3) disturb hazardous substances, pollutants, contaminants, or CERCLA-excluded petroleum and natural gas products that preexist in the environment such that there would be uncontrolled or unpermitted releases; (4) have the potential to cause significant impacts on environmentally sensitive resources, including, but not limited to, those listed in paragraph B(4) of 10 CFR Part 1021, Subpart D, Appendix B; (5) involve genetically engineered organisms, synthetic biology, governmentally designated noxious weeds, or invasive species, unless the proposed activity would be contained or confined in a manner designed and operated to prevent unauthorized release into the environment and conducted in accordance with applicable requirements, such as those listed in paragraph B(5) of 10 CFR Part 1021, Subpart D, Appendix B.

There are no extraordinary circumstances related to the proposal that may affect the significance of the environmental effects of the proposal.

✓ The proposal has not been segmented to meet the definition of a categorical exclusion. This proposal is not connected to other actions with potentially significant impacts (40 CFR 1508.25(a)(1)), is not related to other actions with individually insignificant but cumulatively significant impacts (40 CFR 1508.27(b)(7)), and is not precluded by 40 CFR 1506.1 or 10 CFR 1021.211 concerning limitations on actions during preparation of an environmental impact statement.

Based on my review of the proposed action, as NEPA Compliance Officer (as authorized under DOE Order 451.1B), I have determined that the proposed action fits within the specified class(es) of action, the other regulatory requirements set forth above are met, and the proposed action is hereby categorically excluded from further NEPA review. 7.1.13

Marcont

NEPA Compliance Officer:

Date Determined:

Checklist for Categorical Exclusion Determination, revised Nov. 2011

Application of Categorical Exclusions (1021.410)	Disagree	Agree	Unknown
(b)(1) The proposal fits within a class of actions that is listed in		X	
appendix A or B to subpart D.			
(b)(2) There are no extraordinary circumstances related to the		X	
proposal that may affect the significance of the environmental effects			
of the proposal, including, but not limited to, scientific controversy			
about the environmental effects of the proposal; uncertain effects or			
effects involving unique or unknown risks; and unresolved conflicts			
concerting alternate uses of available resources			
(b)(3) The proposal has not been segmented to meet the definition of		X	
a categorical exclusion. Segmentation can occur when a proposal is			
broken down into small parts in order to avoid the appearance of			
significance of the total action. The scope of a proposal must include	-		
the consideration of connected and cumulative actions, that is, the			
proposal is not connected to other actions with potentially significant			
impacts (40 CFR 1508.25(a)(1), is not related to other actions with			
individually insignificant but cumulatively significant impacts (40			
CFR 1508.27(b)(7)), and is not precluded by 40 CFR 1506.1 or §			
1021.211 of this part concerning limitations on actions during EIS			
preparation.			
B. Conditions that are Integral Elements of the Classes of Actions	NO	YES	UNKNOWN
in Appendix B. :			
(1) Threaten a violation of applicable statutory, regulatory, or permit	X		
requirements for environment, safety and health, or similar			
requirements of DOE or Executive Orders.			
(2) Require siting and construction or major expansion of waste	X		
storage, disposal, recovery, or treatment facilities (including	1		
incinerators), but the proposal may include categorically excluded			
waste storage, disposal, recovery, or treatment actions or			
facilities;	37	-	
(3) Disturb hazardous substances, pollutants, contaminants, or	X		
CERCLA-excluded petroleum and natural gas products that			
preexist in the environment such that there would be uncontrolled			
or unpermitted releases;	37	1	
(4) Have the potential to cause significant impacts on	X		
environmentally sensitive resources. An environmentally			
sensitive resource is typically a resource that has been identified			
as needing protection through Executive Order, statue, or			
regulation by Federal, state, or local government, or a federally			
recognized Indian tribe. An action may be categorically excluded			
if, although sensitive resources are present, the action would not			
have the potential to cause significant impacts on those resources (such as construction of a building with its foundation well above			
a sole-source aquifer or upland surface soil removal on a site that has wetlands). Environmentally sensitive resources include, but			1
,			
are not limited to:		1	
are not limited to: (i) Property (such as sites, buildings, structures, and objects) of	X		

				7
	designated by a Federal, state, or local government, or			
	property determined to be eligible for listing on the National			
Z::N	Register of Historic Places;	X		
(ii)	Federally-listed threatened or endangered species or their habitat (including critical habitat) or Federally- proposed	^		
	or candidate species or their habitat (Endangered Species			
	Act); state-listed or state-proposed endangered or			
	threatened species or their habitat; Federally-protected			
	marine mammals and Essential Fish Habitat (Marine			III
	Mammal Protection Act; Magnuson-Stevens Fishery		i .	
	Conservation and Management Act); and otherwise		e.	
	Federally-protected species (such as under the Bald and			
	Golden Eagle Protection Act or the Migratory Bird Treaty			
	Act);			
(iii)	Floodplains and wetlands (as defined in 10 CFR 1022.4,	X		
	—Compliance with Floodplain and Wetland			
	Environmental Review Requirements: "Definitions," or its			
	successor);			
(iv)	Areas having a special designation such as Federally- and	X		
	state-designated wilderness areas, national parks, national			
	monuments, national natural landmarks, wild and scenic			
	rivers, state and Federal wildlife refuges, scenic areas			
	(such as National Scenic and Historic Trails or National			
(52)	Scenic Areas), and marine sanctuaries;	X		
(v)	Prime or unique farmland, or other farmland of statewide	^		
	or local importance, as defined at 7 CFR 658.2(a), —Farmland Protection Policy Act: Definitions, or its			
	successor;			
(vi)	Special sources of water (such as sole-source aquifers,	X		
(11)	wellhead protection areas, and other water sources that are	11		
	vital in a region); and		1	
(vii)	Tundra, coral reefs, or rain forests.; or	X		
	volve genetically engineered organisms, synthetic biology,	X		
go	vernmentally designated noxious weeds, or invasive species,			
un	less the proposed activity would be contained or confined in			
	nanner designed and operated to prevent unauthorized			
	ease into the environment and conducted in accordance with			
1 4 4	plicable requirements, such as those of the Department of			
	riculture, the Environmental Protection Agency, and the			
Na	tional Institutes of Health.			

Categorical Exclusion Determination Form – Continuation Sheet

Project Description:

Acreage	Legal Description (GSRBM)	County	State	Land Jurisdiction
±4.61	S18 T39N R20E	Navajo	AZ	Navajo Nation
±6.83	S21 T37N R17E	Navajo	AZ	Navajo Nation
	±4.61	Description (GSRBM)	Description (GSRBM) County	Description (GSRBM) County State

Notes: GSRBM – Gila and Salt River Baseline and Meridian. Land jurisdiction is based on a review of Western's GIS database; contact Western's Lands staff for more information if needed.

Special Conditions:

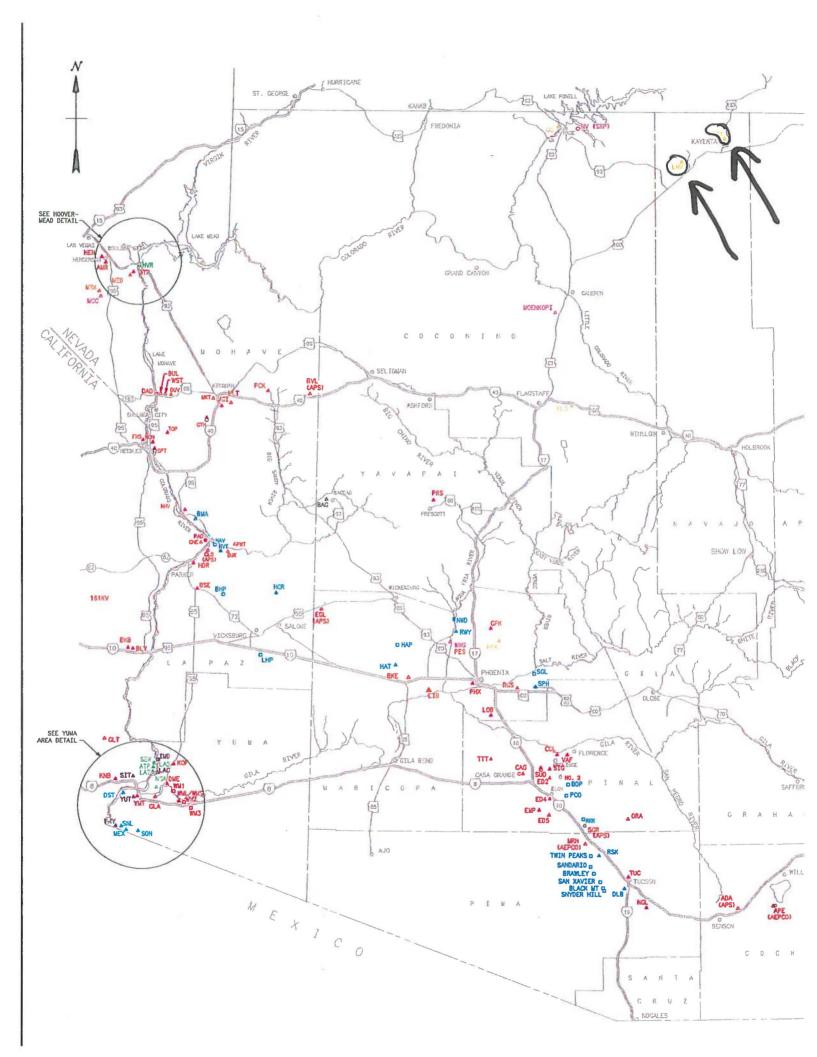
A. General

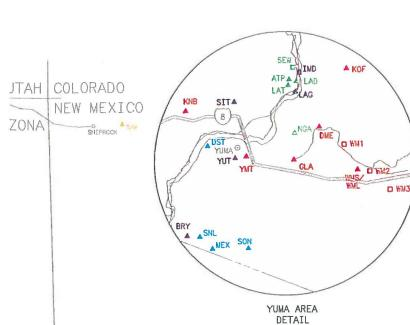
- 1. Workers applying the herbicides shall follow the manufacturer's instructions located on the label, and all Federal, State, Tribal and local codes and regulations.
- 2. Workers applying the herbicides shall be licensed or certified for such work by the appropriate jurisdiction.
- 3. Either Western or the herbicide application contractor shall obtain a Pesticide Use Permit before any applying herbicides at substations located on land managed by the U.S. Bureau of Land Management (BLM) (e.g., Nogales, North Havasu, Senator Wash, Sonora, Spook Hill) and follow any permit conditions.

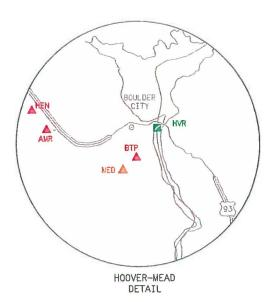
B. Biology

- Western's Contracting Officer's Representative (COR) for the herbicide application contract shall notify Western's Environmental Section at least 7 days prior to the start of on-site activities in any location to coordinate biological survey and monitoring activities. Using the schedule, the Environmental Section will provide the COR with available biological information for upcoming substations.
- 2. Due to their known adverse effects to some wildlife, Western or the contractor shall <u>not</u> use 2,4-D or 2,4,5-T herbicides at any substations located in California or Nevada; or at Adams, Harcuvar, Nogales, and Sonora substations in Arizona.
- 3. Western's Environmental Section shall provide environmental awareness training to the Contractor's field personnel at a kickoff meeting or a training session at the start of each contract year. The environmental awareness training shall include information on desert tortoise, Pima pineapple cactus (PPC), migratory birds, and other special status species.
- 4. The Contractor shall <u>not</u> conduct on-site activities prior to attending the environmental awareness training (#3, above). All new contract field personnel starting after the initial training session shall attend a make-up training session prior to conducting on-site activities.

- 5. Per Western's communication with the U.S. Fish and Wildlife Service (USFWS), a qualified biologist shall be present for project activities occurring at substations with the potential to impact listed or sensitive species (#6 and #7, below). The duties of the qualified biologist shall include the following:
 - a) Conduct a survey of all work areas for tortoises, nesting birds, and other sensitive species prior to the start of on-site project activities;
 - b) Inspection and monitoring of any tortoises, burrows, active nests, or other sensitive species that were located during the on-site survey ([a], above);
 - c) Regular inspection of the work areas, including access routes and other areas related to project activities, for desert tortoise;
 - d) Regular inspection beneath vehicles and equipment to ensure that they do not present potential hazards to wildlife, including desert tortoises.
- 6. A qualified biologist shall be present for the following:
 - a) All on-site project activities occurring at Mead substation, at any time of the year;
 - b) On-site project activities occurring at Boulder City, Harcuvar, Knob, and Parker substations between April 1 and May 31, and between September 1 and October 31.
- 7. Western's Environmental Section shall conduct an annual survey for Pima Pineapple Cactus (PPC) at Nogales substation. If PPC are observed within 50 feet of the substation fencing, a qualified biologist shall monitor all project activities at Nogales substation.
- 8. The Contractor shall not cause injury or death to nesting birds, active nests, eggs, or nestlings. In general, breeding birds and active nests are likely to be encountered between February 15 and August 1. If evidence of a nesting bird is discovered in the project area:
 - a) The Contractor shall immediately stop work within 40 feet of the nest and notify the COR with the location and nature of the findings. The Contractor shall not continue work in the avoidance area until directed to do so by the COR;
 - b) The COR shall coordinate with Western's Environmental Section relative to active nest discoveries and any recommended actions; the COR shall provide notice to proceed to the Contractor after Western's internal coordination is complete.







FACILITY IDENTIFICATION DESIGNATION

AMR_AMARGOSA APE._APACHE ATP ARMY TAP BAG__BAGDAD BMA_BLACK MESA BLY_BLYTHE BTP_BOULDER CITY TAP BRY_BOUNDARY BSE__BOUSE BHP ... BOUSE HILLS PUMP PLANT BDP_BRADY TAP PUMP PLANT BKB_BUCK BOULEVARD BKE_BUCKEYE BUK__BUCKSKIN BUL._BULLHEAD CAG__CASA GRANDE CLO._COLORADO COL_COOLIDGE DAD__DAVIS DLB__DEL_BAC DST__DESALTER DME__DOME DUV_DUVAL TAP EGL_EAGLE EYE ED2_ELECTRICAL DISTRICT 2 ED4_ELECTRICAL DISTRICT 4 ED5_ELECTRICAL DISTRICT 5 FHS_FIREHOUSE GPK ... GAVILAN PEAK GNE__GENE GLA_GILA GLT__GOLD MINE TAP GTH__GRIFFITH HCR__HARCUVAR HAP_HASSAYAMPA PUMP PLANT HAT_HASSAYAMPA TAP HAV__HAVASU PUMP PLANT HVT__HAVASU TAP HDR__HEADGATE ROCK HEN_HENDERSON HLT__HILLTOP HVR__HOOVER IMD__IMPERIAL DAM KNB__KNOB KOF__KOFA LAG__LAGUNA LAD_LAGUNA DREDGE LAT_LAGUNA DREDGE TAP LIB .. LIBERTY LHP._LITTLE HARQUAUALA PUMP PLANT

LOB_LONE BUTTE

REENLEE

(10)

CLIFTO

MRK__MARKETPLACE
MCC__McCULLOUGH MCI__McCONNICO MED_MEAD MKT_MEC KINGMAN TAP MEX__MEXICO TAP NV___NAVAJO (SRP) NWD...NEW WADDELL NON_NO NAME NHV_NORTH HAVASU ORA__ORACLE PAD __PARKER PCK__PEACOCK PES__PERKINS PHX__PHOENIX
PCO__PICACHO PUMP PLANT PNT_PLANET PRS_PRESCOTT RWY__RACEWAY RSK__RATTLESNAKE RRK_RED ROCK PUMP PLANT RGS_ROGERS RVL__ROUND VALLEY SGR__SAGUARO SGL_SALT GILA PUMP PLANT SNL__SAN LUIS SEW__SENATOR WASH SIG_SIGNAL SIT_SIPHON DROP IMPERIAL TAP SON_SONORA SPT_SOUTHPOINT SPH_SPOOK HILL SUD__SUNDANCE TTT__TEST TRACK TOP_TOPOCK
TUC_TUCSON VAF __ VALLEY FARMS WM1__WELLTON MOHAWK PP1 WM2__WELLTON MOHAWK PP2 WM3._WELLTON MOHAWK PP3 WML_WELLTON-MOHAWK-LIGURTA WMS__WELLTON-MOHAWA WST...WARM SPRINGS TAP YMT_YUMA MESA TAP



EXPLANATION

LEGEND

PARKER-DAVIS PROJECT

CENTRAL ARIZONA PROJECT

CENTRAL ARIZONA PROJECT/TAVAJO PROJECT

COLORADO RNER STORAGE PROJECT (SOUTHERN DAVISION-LESS

PACIFIC NORTHWEST/SOUTHWEST INTERNS PROJECT (INTERNS)

COLORADO RIVER FROIT WORK AND LEVEE SYSTEM

GILA PROJECT

BOULDER CANYON PROJECT

COLORADO RIVER BASIN SALINITY CONTROL PROJECT

PUBLIC — NON FEDERAL OR DSW COMM SITE

OFFICIAL USE ONLY

MAY BE EXEMPT FROM PUBLIC RELEASE UNDER THE FREEDOM OF INFORMATION ACT (5 U.S.C. 552) EXEMPTION 2 CATEGORY CIRCUMVENTION OF STATUE.

WESTERN REVIEW REQUIRED BEFORE PUBLIC RELEASE.

WESTERN REVIEW NEQUIRED BEFORE PUBLIC RELEASE.

NAME/ORG: RONALD E. MOULTON - J7000.PH DATE: 7-27-10

D	7-27-10 J7-RM	MINOR REVISIONS
С	1-1-09 G4-RM	ADDED FIREHOUSE AND NO NAME
B 11-7-06 G4-RM		ADDED YUMA MESA TAP
Α	4-22-05 G4-RM	ADDED GAVILAN PEAK AND TEST TRACK
		UNITED STATES DEPARTMENT OF ENERGY

WESTERN AREA POWER ADMINISTRATION
DESERT SOUTHWEST REGION - PHOENIX, ARIZONA

DESERT SOUTHWEST

ARIZONA - CALIFORNIA - NEVADA - NEW MEXICO

CUSTOMER SERVICE REGION

POWER SYSTEM PROJECTS

DESIGNED WAPA APPROVED JAMES H. CHARTERS TRANSMISSION SYSTEM PLANNING MANAGER

CA. SEPTEMBER 5. 2003 MAP G 0002