APPENDIX B

Historical Winter Elevations of Lake Pend Oreille

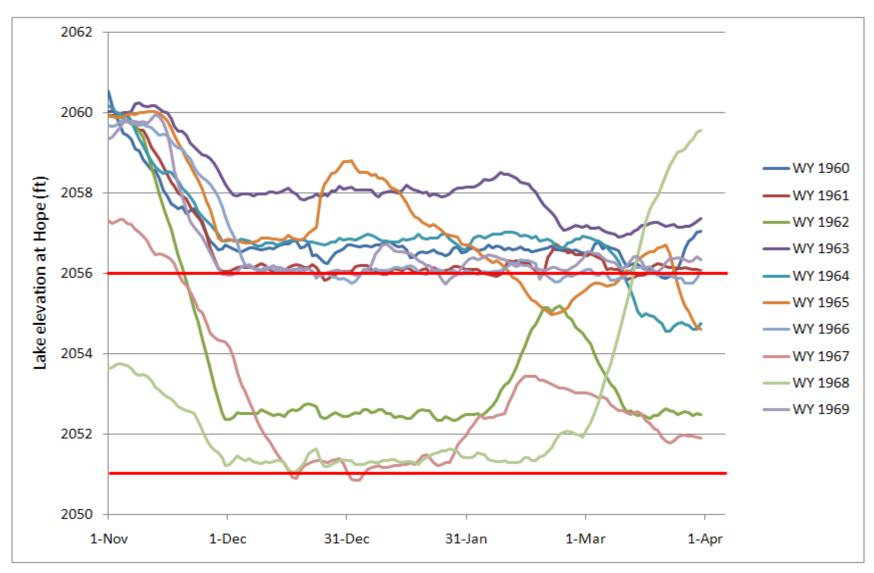


Figure B-1. Winter Elevation of Lake Pend Oreille, Water Years 1960–1969 (Water Year is from October 1 to September 30. Red lines denote the FWPO operating range.)

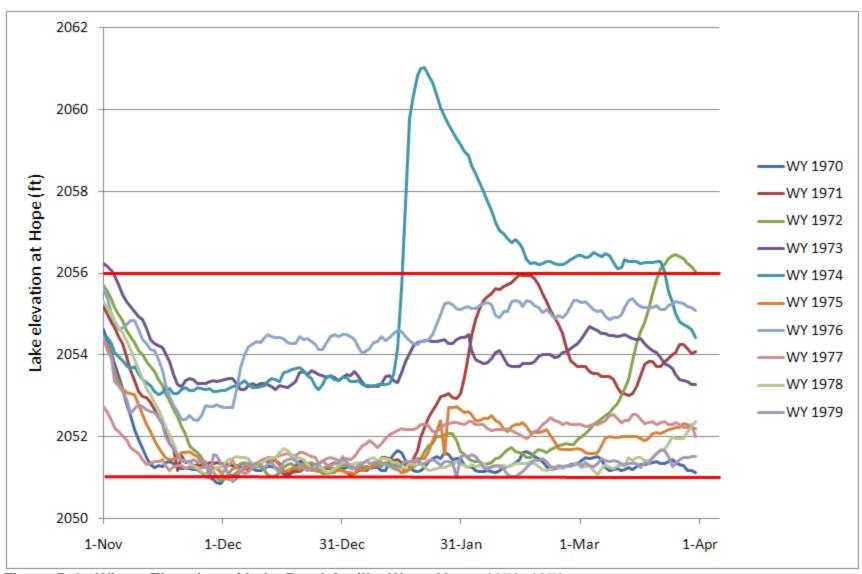


Figure B-2. Winter Elevation of Lake Pend Oreille, Water Years 1970–1979 (Water year is from October 1 to September 30. Red lines denote the FWPO operating range.)

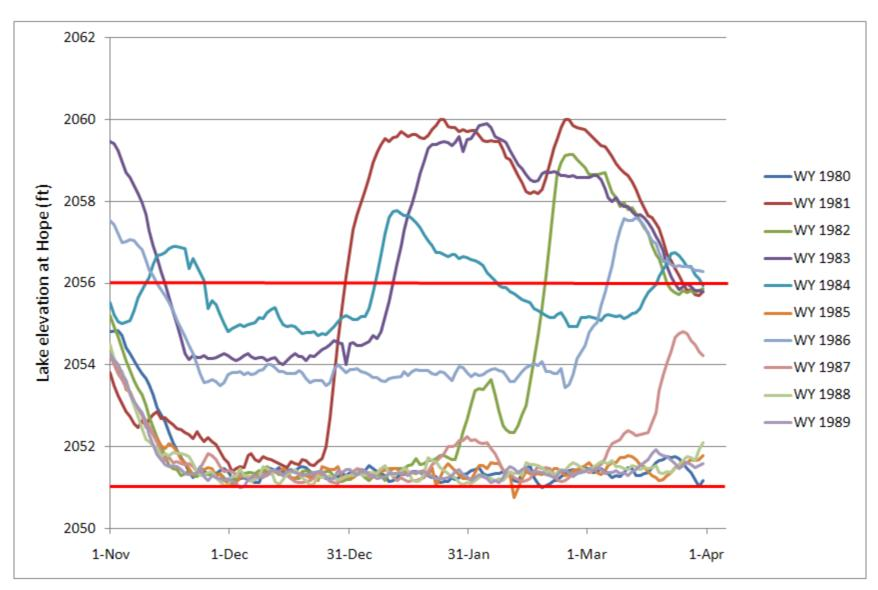


Figure B-3. Winter Elevation of Lake Pend Oreille, Water Years 1980–1989 (Water year is from October 1 to September 30. Red lines denote FWPO operating range.)

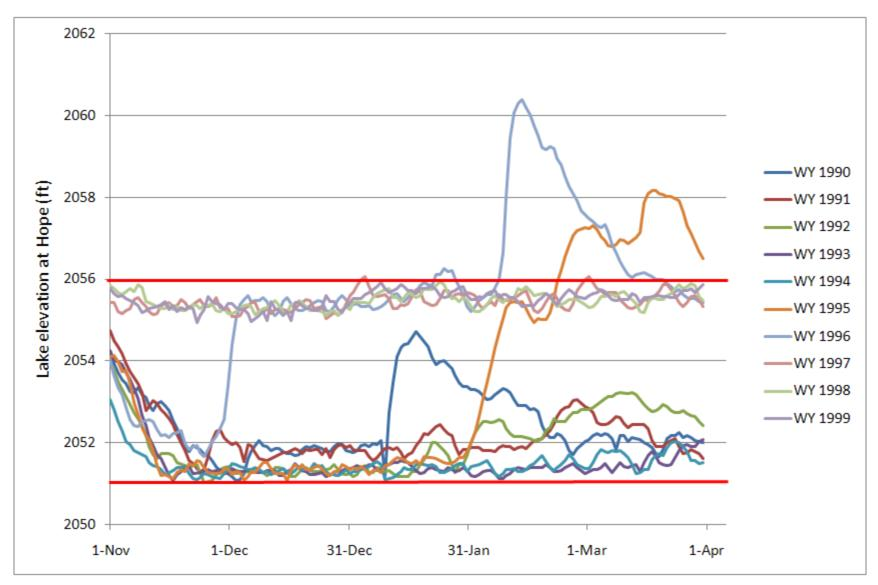


Figure B-4. Winter Elevation of Lake Pend Oreille, Water Years 1990–1999 (Water year is from October 1 to September 30. Red lines denote FWPO operating range.)

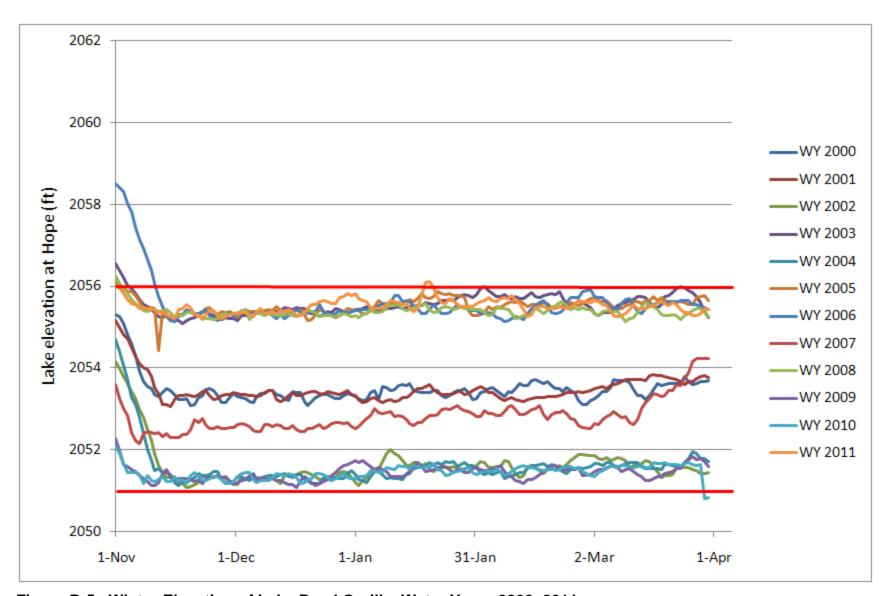


Figure B-5. Winter Elevation of Lake Pend Oreille, Water Years 2000–2011 (Water year is from October 1 to September 30. Red lines denote FWPO operating range.)