Geothermal Data Repository ENERGY

Fueling Innovation and Adoption by Sharing Data on the DOE Geothermal Data Repository



Lava Butte in Newberry National Volcanic Monument, Oregon 9/15/2005, courtesy WikiMedia Commons

Jon Weers
National Renewable Energy Laboratory

Arlene Anderson (DOE)
U.S. Department of Energy

GTO 2013 Program Peer Review April 22, 2013





Sharing data on the National Geothermal Data System is important to:

- "reduce the inherent risk in early stages of development and encourage an independent investment market"
- "provide developers and investors with a much-needed framework for investment evaluation"

- Deloitte LLP, Geothermal Risk Mitigation Strategies (2008)

The DOE-GDR is currently being developed by the National Renewable Energy Lab as part of the OpenEI platform.

OpenEI OPENENERGYINFO

It is already collecting data from DOE GTO funds recipients. This data will be publicly accessible in a variety of formats.

Plans are in place to register the DOE-GDR as a node on the NGDS.









Why OpenEI?

OpenEI OPENENERGYINFO

OpenEI is a free and open knowledge sharing platform created to facilitate access to energy-related data, models, tools, and information.

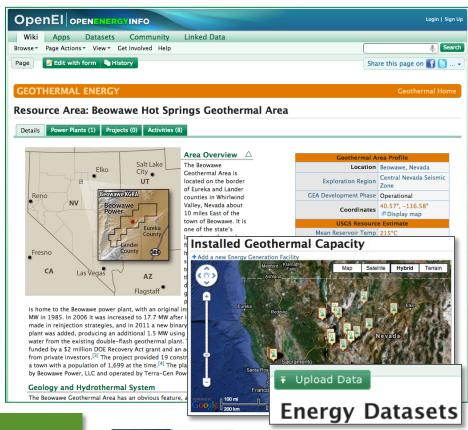
- Leveraging Existing Infrastructure and Outreach
- Use of Linked Open Data
- Integration with existing data models
 - Geothermal Areas
 - Exploration techniques

✓ OpenEl Statistics *

- 1,239,000+ visitors from 200+ countries
- Over 840 datasets
- Creation of over 56,000 content pages
- Upload of over 7,500 images and files
- More than 620,000 contributor actions

- Over 939,000 unique visitors
- More than 5,000 registered users
- Over 8,000 Twitter followers
- More than 600 Facebook likes
- Over 19 million RDF triples

*per Google Analytics as of March 5, 2013



OPEN GOV

Open Government Initiative

OpenEI supports the U.S. Department of Energy's fulfillment of open government standards: transparency, public participation, and collaboration.



What kinds of data does DOE want?

- Maps, charts, photos, logs, reports, etc.
- "All data generated from projects funded by the GTO"
 - "DOE Geothermal Data Repository" OpenEI: Open Energy Information. NREL. 1-15-2013 Web.
- Including raw data



What kinds of data does DOE want?



- Maps, charts, photos, logs, reports, etc.
- "All data generated from projects funded by the GTO"
 - "DOE Geothermal Data Repository" OpenEI: Open Energy Information. NREL. 1-15-2013 Web.
- Including raw data

The Value of Raw Data



- Raw data can aid the understanding of aggregate findings and summaries
 - Summary information can be filtered
- Raw data is re-useful
 - Remains free to be used in any context, including topics unrelated
- Raw data can be used again and again in unforeseen ways
 - Fuels innovation



What kinds of data does DOE *not* want?

- Personally Identifiable Information (PII)
 - Social security numbers
 - Bank account numbers
 - Home phone numbers and personal addresses of individuals not involved directly in the authoring of the data
 - "Any piece of information or combination of pieces that could be used to compromise the identity of an individual"
 - "DOE Geothermal Data Repository" OpenEI: Open Energy Information. NREL. 1-15-2013 Web.
- Data not suitable for eventual public release
 - Precautionary Measures have been taken for protected data







DOE-GDR Data Submission

Submitting data is a 3 Step Process:

Register for an account on OpenEl

Create an OpenEl account or login to submit data.

Submit data using one of the 3 options



Questions?

Check out our FAQ

- http://gdr.openei.org/faq

Contact your DOE Project Officer

- For individual submission requirements

Email GDRHelp@ee.doe.gov

For assistance with the submission site



(Optionally) Modify or Cancel and Resubmit:

 These options allow submitters a chance to alter or rescind their submissions



The 3 Data Submission Options



Upload files individually using a web form to describe each file

- Limited to 1GB* per file.
- No limit on number of files.

View Tutorial

Upload Individual Files



Upload an archive of files and a metadata file describing each archived file

- Archive file must be smaller than 1GB*. Supports .zip, .gz, and .tar.
- A GDR Metadata File must accompany this submission.
- Requires ability to compress and archive files.

View Tutorial

Upload an Archive



Mail us a DVD or hard drive and upload a metadata file describing each file

- A GDR Metadata File must accompany this submission.
- No limit on number of files or size.

View Tutorial

Mail Your Data



What is Metadata?

- Metadata is "data about data"
- Typical metadata includes:
 - Author or Contributor
 - Contact Info
 - Publication Date
 - Location
 - Description
 - Keywords

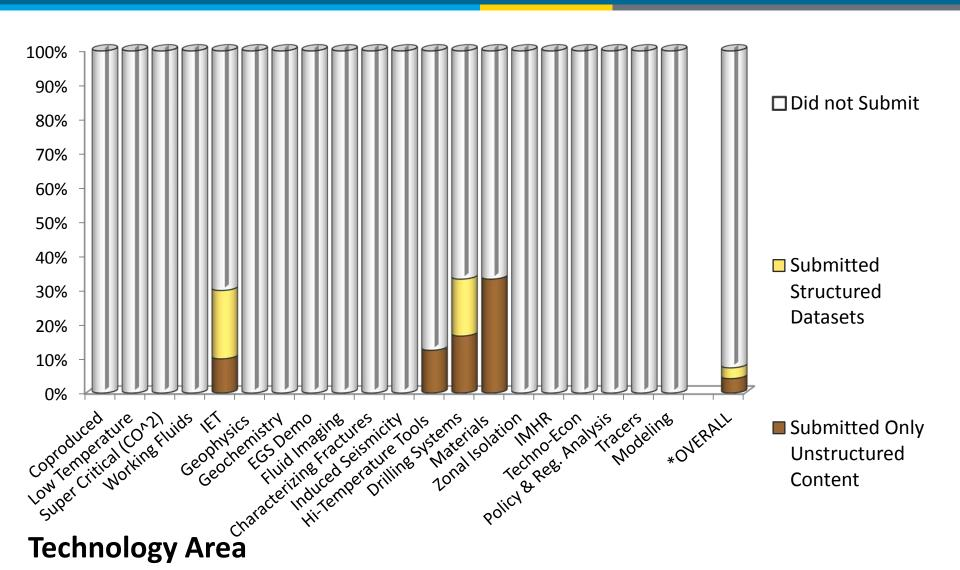
Why is it necessary?

- Metadata is used primarily for enabling data discovery
 - Searching keywords can be matched to search terms
 - Browsing location can be used to display data on a map
 - Associating like data recommendation engines



GDR Data Submitters 2013 Peer Reviewed Projects

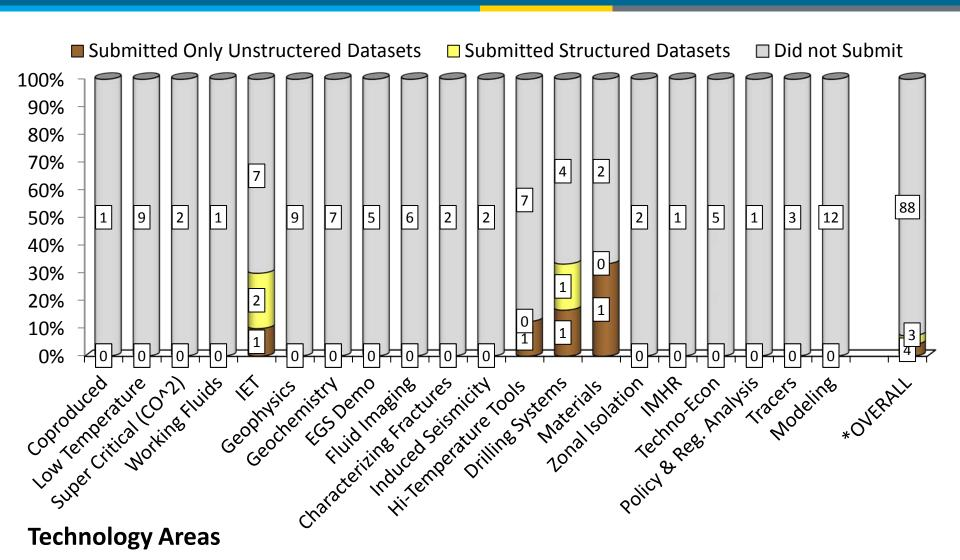




*OVERALL total number of submitters (95) in all technology areas compared to structured & unstructured datasets.

GDR Data Submitters 2013 Peer Reviewed Projects





^{*}OVERALL total number of submitters (95) in all technology areas compared to structured & unstructured datasets.



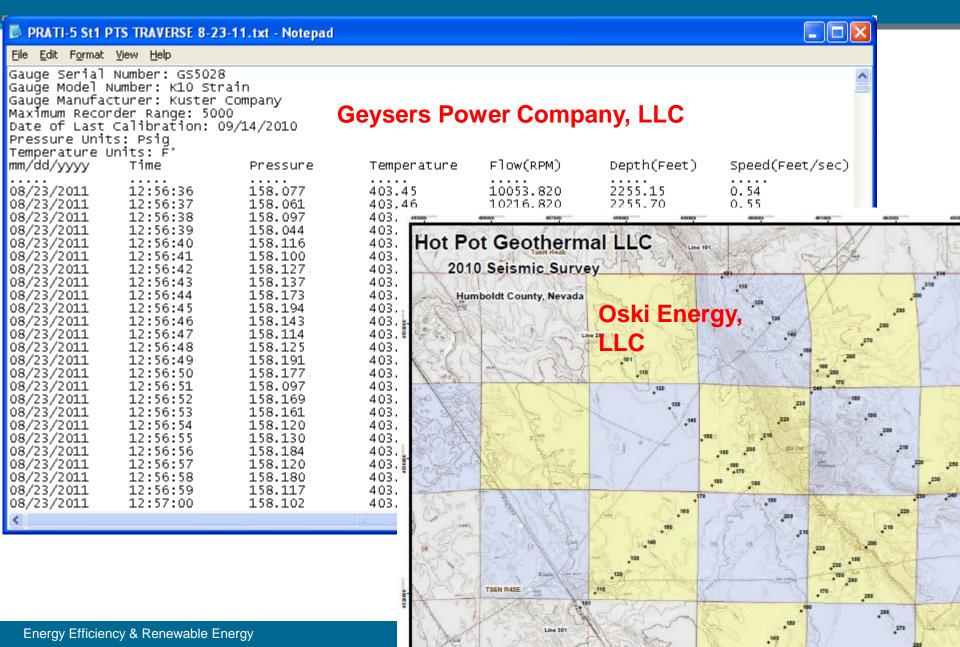
Structured Data Submitters



	20	A G H			1		J		K		L			N						
	1	ID drill	_method	loop_type		borehole_ft		dominant_geo		price	e_ft	price_includes		CC						
							0	A			d	Irill/	trench, loo	p test,						
				Rop	Law	re	nce &	AS	sociate	s, Ir	1C.	оор	ing, groutin	g,						
		4					150		3	۸.	13.00 h	nead	lering, head	ering						
		1 mud		Vertical			1501	naro	rock A		13.001			В	8	C	D	E		
							9	CI	ear Lake CA	20,000	ft EG	SW	/ell							
	2	1-5					2	2			_			\ .						
											P	1. J	I. (Chip	o) Mar	1SUß	enths:	Length	Но	ole	Ca
							3	Ca	sing Schedu	ıle				terial		(ft)	(ft)	(ir	n)	1000
		22.00		225 1526 \$51		1,423		4 Conductor Dino				ine pipe	50			48	3.00) 4		
		5 hamr	mer	Vertical			400 5	Su	ırface Casing			Х	-56, Line Pi	pe		500	500	36	6.00	8
24	60	A	В		С		D	E	F	G	-	Н	00 070 0		K	- 000			00.6	
1	Mot	or Torque		od Air D				1770							IN.		-	_	7.50	
2	IVIOL	0.811691	-0.4611		0.134572		Sandia	a N	lational	Lab	ora	to	ries		1			- <u> </u>	2.25	
3		0.771868	-0.0818		0.134572														3.50	
4		0.771868	-0.1450	100	0.134572									Moto	r Sno	204		18	3.38	- 55
5		0.771808	-0.1430		0.134572	d	А		В		С		D	E	3116	F			G	A
6		0.771868	-0.018		0.134572	1	Source - H	latte	nburg Dilley &	Linnell	l - Rock	c Sar	mpling and	Fluid Inclu	sion Ga	s Anal	vsis			T
7		0.763904	-0.1450	2000	0.138093	_	Date: 5/15										•			Ŧ
8		0.763904	-0.0818						0/13		Hatte		burg.	Dilley	ey, and L		nnell			T
9		0.755939	-0.0818		0.138093	-				- 1	LC									Ť
10		0.755939	-0.1450		0.138093		Type		Geothermal Pr	ovince	Stat		Field	Well ID		Samp	le ID	Dept	h (ft	9
11		0.771868	-0.1430		0.138093		Sedimentar		Imperial Valley		California		El Centro NAFEC 3		11-USNGPO				120	
12		0.771868	-0.0818		0.136901		Sediment		Imperial Va		Califor		El Centro	NAFEC 3			0 01-002	100	40	
13		0.763904	-0.1450		0.136901		Sediment	- 10	Imperial Va	- 25	Califor		El Centro	NAFEC 3			O 01-003	1.00	60	+
		0.763904	-0.0818	100	0.136901		Sediment		Imperial Va	200	Califor		El Centro	NAFEC 3			0 01-004	1 300	80	+
14									***								O 01-004		00	+
15		0.779833	-0.0818	1000 Table	0.136901		Sediment		Imperial Va		Califor			NAFEC 3	C104-100-0			0.00		+
16		0.755939	-0.1450		0.136901	0.002022	Sediment		Imperial Va		Califor		El Centro	NAFEC 3			O 01-006	1	20	+
17		0.779833	-0.018		0.139099		Sediment		Imperial Va		Califor		El Centro	NAFEC 3			O 01-007		40	-
18		0.763904	-0.1450		0.139099	13	Sediment	ary	Imperial Va	lley	Califor	rnia	El Centro	NAFEC 3	11-U	SNGP	0 01-008	2	60	



Structured Data Submitters (cont.)





This work was funded by the Department of Energy Geothermal Technologies Program.

Thank You!

Jon Weers jon.weers@nrel.gov 303.275.3701 Arlene Anderson @ee.doe.gov 202.431.2875

Sources

- 1. Deloitte LLP, Geothermal Risk Mitigation Strategies Report. 2008.
- 2. "DOE Geothermal Data Repository." *OpenEl: Open Energy Information.* National Renewable Energy Laboratory, 15 Jan. 2013. Web. https://gdr.openei.org.
- 3. "Frequently Asked Questions." *DOE Geothermal Data Repository on OpenEl.* National Renewable Energy Laboratory, 15 Jan. 2013. Web. https://gdr.openei.org/faq.